Commissioners Court June 30, 2020 NOTICE OF A MEETING OF THE COMMISSIONERS COURT OF HAYS COUNTY, TEXAS



This Notice is posted pursuant to the Texas Open Meetings Act. (VERNONS TEXAS CODES ANN. GOV. CODE CH.551). The Hays County Commissioners Court will hold a meeting at **9:00 A.M.** on the **30th day of June 2020**, in the Hays County Courthouse, Room 301, San Marcos, Texas. An Open Meeting will be held concerning the following subjects:

CALL TO ORDER
INVOCATION
PLEDGE OF ALLEGIANCE - Pledge of Allegiance to the American Flag & Pledge of Allegiance to the Texas Flag
ROLL CALL

PUBLIC COMMENTS

At this time <u>3-MINUTE</u> comments will be taken from the audience on Non-Agenda related topics. To address the Court, please submit a Public Participation/ Witness Form to the County Clerk. <u>Please Complete the Public Participation/ Witness Form in its Entirety</u>.

NO ACTION MAY BE TAKEN BY THE COURT DURING PUBLIC COMMENTS.

		PRESENTATIONS & PROCLAMATIONS
1	4	Update from the County Judge and staff regarding the Local Disaster Declaration and COVID-19. Possible discussion and action may follow. BECERRA
2	5-6	Adopt a proclamation declaring July 2020 as Parks and Recreation Month in Hays County. SHELL/T.CRUMLEY

		CONSENT ITEMS		
		The following may be acted upon in one motion.		
		Commissioner, the County Judge, or a Citizen may request items be pulled for separate discussion and/or action.		
3	7	Approve payments of County invoices. VILLARREAL-ALONZO		
4	8	Approve the payment of United Healthcare claims. VILLARREAL-ALONZO		
5	9-18	Approve Commissioners Court Minutes of June 23, 2020. BECERRA/CARDENAS		
6	19	Approve the payment of the June 30, 2020 payroll disbursements in an amount not to exceed \$3,850,000.00 effective June 30, 2020 and post totals for wages, withholdings, deductions and benefits on the Hays County website once finalized. BECERRA/RICHEY		
7	Authorize the Local Health Department to purchase two portable BioSpray machines utilizing the Department of State Health Services COVID-19 Crisis CoAg Grant award. INGALSBE/T.CRUMLEY			
8	24	Authorize On-Site Sewage Facility for the Havenwood Nature School at 1000 Hays Country Acres, Dripping Springs, TX. SMITH/STRICKLAND		
9	25	Authorize On-Site Sewage Facility Permit for a Duplex located at 316 Green Pastures Dr, Kyle, TX 78640. JONES/STRICKLAND		
Authorize the Hays County Constable, Pct. 5 Office to enter into a State Plan of Operation Agreement with the State of Texas to receive certain excess Department of Defense (DOD) property under the Law Enforcement Support Office (1033/LESO) Program administered by the Defense Logistics Agency (DLA). JONES/ELLEN				
11	49	Authorize payment of \$890.00 to Interstate Towing and Recovery from the Sheriff's Office Criminal Investigations Division where no purchase order was in place as per County Policy. INGALSBE/CUTLER		
12	50-81	Authorize the execution of an Interlocal Agreement with Travis County for the FY 2021 Sheriff's Combined Auto Theft Task Force (SCATT) grant award. INGALSBE/CUTLER		
13	82-203	Authorize the purchase of the Furniture, Fixture, & Equipment (FFE) purchases for the new Public Safety Building and amend the budget accordingly. INGALSBE		
14	204-225	Receive Annual Road Reports for each Precinct as required by the Texas Transportation Code Sect 251.005. JONES/BORCHERDING		
15	226-231	Authorize the Historical Commission to purchase outdoor furniture for the Kyle Depot utilizing donated funds and amend the budget accordingly. JONES/K.JOHNSON		
16	232-237	Authorize the Justice of the Peace Pct. 4 Office to purchase one replacement Dell Latitude 5400 Laptop valued at \$1,050.16 utilizing the Justice Court Technology Fund and amend the budget accordingly. SMITH/BURNS		

		Authorize the Justice of the Peace Pct. 1-1 Office to purchase two replacement Dell Latitude 5400 Laptops valued at \$2,100.32 utilizing the Justice Court Technology Fund and amend the budget accordingly. INGALSBE/PRADO		
18	Authorize the acceptance of a grant award from the Texas Veterans Commission for funding of the Superior Services - Veterans Treatment Court in the amount of \$300,000. INGALSBE/C.JOHNSON			
19	248-251	Authorize the execution of a renewal Letter Agreement with the Community Supervision and Corrections Department (CSCD) related to the FY2021 Veterans' Services - Veterans' Treatment Court grant for Adult Probation Services. INGALSBE/C.JOHNSON		

ACTION ITEMS

		ROADS
20	252	Discussion and possible action to consider the release of the maintenance bond #1045245 in the amount of \$2,184,747.25, and the acceptance of roads into the county road maintenance system for Sunfield subdivision, Phase 2, Section 4. JONES/BORCHERDING
21	253-311	Discussion and possible action to authorize the County Judge to execute a Professional Services Agreement/Contract between Hays County and Pape-Dawson Engineers, Inc to provide construction engineering, inspection & testing (CE&I) services related to Hays County Road Improvement Projects on an as-needed basis. SMITH/BORCHERDING
22	312-314	Discussion and possible action to authorize the County Judge to execute Change Order No.4 M&S Engineering, LLC on the Low Water Crossings, Precinct 4 (Bear Creek Pass/Sycamore Creek Road) project as part of the 2016 Road Bond Program. SMITH/BORCHERDING
23	315-322	Discussion and possible action to authorize the County Judge to execute Contract Amendment No. 2 for Doucet & Associates, Inc. for the Old Bastrop Road (Centerpoint Rd to Rattler Rd)/CR 266 project as part of the 2016 Road Bond Program. INGALSBE/BORCHERDING
24	323-336	Discussion and possible action to approve Advance Funding Agreement Amendment No. 4 between Hays County and the Texas Department of Transportation (TxDOT) for the Hays County-TxDOT Partnership Program and authorize the County Judge to execute Amendment No. 4 on behalf of Hays County. JONES/BORCHERDING
25	337-343	Discussion and possible action to authorize the County Judge to execute Change Order #2 to a Professional Services Agreement (PSA) between Hays County and LJA Engineering, Inc. for right of way services on Old Bastrop Rd (CR 266), from Centerpoint Road to Rattler Road, Precinct 1 as part of the Road Bond Program. INGALSBE/BORCHERDING

		SUBDIVISIONS
26	344-363	PLN-1490-PC; Woodcreek, Section 11, Lots 79 & 80, Amended (2 Lots). Discussion and possible action to consider a variance from Table 705.05.01 of the Hays County Development Regulations. SHELL/PACHECO

		MISCELLANEOUS
27	364-372	Discussion and possible action to authorize the County Judge to execute a modified Facility Use Agreement between Hays County and Texas State University regarding a location to quarantine Hays County First Responders related to COVID-19 response & recovery; and to identify the source of funding for the Agreement. BECERRA/VILLALOBOS
28	373	Discussion and possible action to accept the initial 20% (\$966,152) Coronavirus Relief Funds (CRF) for COVID-19 Response and Recovery efforts and amend the budget accordingly. BECERRA/VILLALOBOS
29	374-381	Discussion and possible action to accept a grant award under the 2020 Help America Vote Act (HAVA) Cares Act Elections Security Sub-grant to Texas Counties and amend the budget accordingly. BECERRA/ANDERSON
30	382-388	Discussion and possible action to authorize On-Site Sewage System Permit for the Barton Springs Mill and grant a variance to Section 10. W. 1. of the Hays County Rules for On-Site Sewage Facilities at 16604 Fitzhugh Road, Dripping Springs, Texas 78620. SMITH/STRICKLAND
31	389-395	Discussion and possible action regarding the Emergency Cash Assistance Program (ECAP), also known as Project Recoil, including but not limited to, the appointment of Award Committee members, funding of the program, and the consideration of program guidelines. SHELL
32	396-406	Discussion and possible action to authorize the submittal of a nomination form for appointment of Walt Smith to the Texas Water Development Board's (TWDB) Regional Flood Planning Group (RFPG), Region 10, to develop Texas' first regional flood plans for this region. JONES

22	407	Discussion and possible action related to utilizing County funds, Federal or State Grants or
33	407	Contributions for materials or items with a Seal or Logo other than the official Hays County Seal or
		Hays County Law Enforcement Shield. VILLARREAL-ALONZO
		Discussion and possible action to execute a Master Services and Purchasing Agreement with Axon
34	408-477	Enterprise, Inc. related to the Law Enforcement In-Car Camera System and Body Worn Camera-
		Taser Program for all Constable Offices. JONES/SMITH

EXECUTIVE SESSIONS

The Commissioners Court will announce it will go into Executive Session, if necessary, pursuant to Chapter 551 of the Texas Government Code, to receive advice from Legal Counsel to discuss matters of land acquisition, litigation, and personnel matters as specifically listed on this agenda. The Commissioners Court may also announce it will go into Executive Session, if necessary, to receive advice from Legal Counsel regarding any other item on this agenda.

35	478	Executive Session pursuant to Sections 551.071 and 551.074 of the Texas Government Code: consultation with counsel and deliberation regarding all individual positions in the Hays County Office of Emergency Services. Possible discussion and/or action may follow in open Court. SHELL
36	479	Executive Session pursuant to Sections 551.071, 551.074, and 551.076 of the Texas Government Code: consultation with counsel and deliberation regarding the security of the Hays County historic courthouse and each individual position within the Constables Office for Precinct 1 as it relates to such security. Possible discussion and/or action may follow in open Court. BECERRA

STANDING AGENDA ITEMS

The Commissioners Court utilizes Standing Agenda Items to address issues that are frequently or periodically discussed in court. This section allows the Court to open the item when a need for discussion arises.

37	Discussion and possible action related to the burn ban and/or disaster declaration. BECERRA
38	Discussion related to the Hays County inmate population, to include current population counts and costs.
30	BECERRA
39	Discussion of issues related to the Hays County Jail, and the planning of projects pertaining to the public safety
39	facilities needs within the County. Possible action may follow. INGALSBE/CUTLER
40	Discussion of issues related to Electro Purification including updates on the filed application. Possible action may
40	follow SHELL

ADJOURNMENT

Posted by 5:00 o'clock P.M. on the 26th day of June, 2020
COMMISSIONERS COURT, HAYS COUNTY, TEXAS
OLEDIK OF THE COURT
CLERK OF THE COURT

Hays County encourages compliance with the Americans with Disabilities Act (ADA) in the conduct of all public meetings. To that end, persons with disabilities who plan to attend this meeting and who may need auxiliary aids such as an interpreter for a person who is hearing impaired are requested to contact the Hays County Judge's Office at (512) 393-2205 as soon as the meeting is posted (72 hours before the meeting) or as soon as practical so that appropriate arrangements can be made. While it would be helpful to receive as much advance notice as possible, Hays County will make every reasonable effort to accommodate any valid request regardless of when it is received. Braille is not available.

Hays County Commissioners Court Tuesdays at 9:00 AM

Request forms are due in Microsoft Word Format via email by 2:00 p.m. on Wednesday.

AGENDA ITEM

Update from the County Judge and staff regarding the Local Disaster Declaration and COVID-19. Possible discussion and action may follow.

ITEM TYPE	MEETING DATE	AMOUNT	REQUIRED
PROCLAMATIONS/PRESENTATIONS	June 30, 2020		
LINE ITEM NUMBER			
	AUDITOR USE ONLY		
AUDITOR COMMENTS:			
PURCHASING GUIDELINES FOLLOWED:	N/A AUDITOR REV	VIEW: N/A	
REQUESTED BY		SPONSOR	CO-SPONSOR
		BECERRA	N/A
SUMMARY			
Information will be presented during Court.			

Hays County Commissioners Court Tuesdays at 9:00 AM

Request forms are due in Microsoft Word Format via email by 2:00 p.m. on Wednesday.

AGENDA ITEM

		T REQUIRED
June 30, 2020	N/A	
AUDITOR USE ONLY		
N/A AUDITOR REVIEW	: N/A	
	SPONSOR	CO-SPONSOR
	SHELL	N/A
	AUDITOR USE ONLY	AUDITOR USE ONLY N/A AUDITOR REVIEW: N/A SPONSOR



PROCLAMATION DECLARING JULY 20 AS PARK AND RECREATION MONTH IN HAYS COUNTY

WHEREAS parks and recreation programs are an integral part of communities throughout this country, including Hays County; and

WHEREAS our parks and recreation are vitally important to establishing and maintaining the quality of life in our communities, ensuring the health of all citizens, and contributing to the economic and environmental well-being of a community and region; and

WHEREAS parks and recreation programs build healthy, active communities that aid in the prevention of chronic disease, provide therapeutic recreation services for those who are mentally or physically disabled, and improve the mental and emotional health of all citizens; and

WHEREAS parks and recreation programs increase a community's economic prosperity through increased property values, expansion of the local tax base, increased tourism, the attraction and retention of businesses, and crime reduction; and

WHEREAS parks and recreation areas are fundamental to the environmental well-being of our community; and

WHEREAS parks and natural recreation areas improve water quality, protect groundwater, prevent flooding, improve the quality of the air we breathe, provide vegetative buffers to development, and produce habitat for wildlife; and

WHEREAS our parks and natural recreation areas ensure the ecological beauty of our community and provide a place for children and adults to connect with nature and recreate outdoors; and

WHEREAS the U.S. House of Representatives has designated July as Parks and Recreation Month; and

WHEREAS Hays County recognizes the benefits derived from parks and recreation resources

NOW THEREFORE, BE IT RESOLVED that the Hays County Commissioners Court does hereby proclaim July as:

PARK AND RECREATION MONTH IN HAYS COUNTY ADOPTED THIS THE 30^{TH} DAY OF JUNE 2020

Mark Jones Commissioner, Pct. 2
Walt Smith Commissioner, Pct. 4

Hays County Commissioners Court Tuesdays at 9:00 AM

Request forms are due in Microsoft Word Format via email by 2:00 p.m. on Wednesday.

AGENDA ITEM

Approve payment of County invoices.					
ITEM TYPE		MEETING DATE	_	AMOUNT	REQUIRED
CONSENT		June 30, 2020			
LINE ITEM NUMBER					
AUDITOR COMMENTS:		AUDITOR USE ONLY			
PURCHASING GUIDELINES FOLLOWED:	N/A		1	AUDITOR APPROVAL	: N/A
REQUESTED BY				SPONSOR	CO-SPONSOR
Auditor's Office				VILLARREAL- ALONZO	N/A
SUMMARY					

Hays County Commissioners Court

Tuesdays at 9:00 AM

Request forms are due in Microsoft Word Format via email by 2:00 p.m. on Wednesday.

AGENDA ITEM Approve the payment of United Healthcare claims. **MEETING DATE ITEM TYPE AMOUNT REQUIRED** June 30, 2020 CONSENT **LINE ITEM NUMBER AUDITOR COMMENTS: PURCHASING GUIDELINES FOLLOWED:** N/A **AUDITOR APPROVAL:** N/A **REQUESTED BY SPONSOR CO-SPONSOR** VILLARREAL-Auditor's Office N/A **ALONZO SUMMARY**

Hays County Commissioners Court Tuesdays at 9:00 AM

Request forms are due in Microsoft Word Format via email by 2:00 p.m. on Wednesday.

AGENDA ITEM Approve Commissioners Court Minutes of June 23, 2020. **MEETING DATE ITEM TYPE AMOUNT REQUIRED** June 30, 2020 CONSENT **LINE ITEM NUMBER AUDITOR COMMENTS: PURCHASING GUIDELINES FOLLOWED:** N/A **AUDITOR REVIEW:** N/A **REQUESTED BY SPONSOR CO-SPONSOR CARDENAS BECERRA** N/A **SUMMARY**

HAYS COUNTY COMMISSIONERS' COURT MINUTES



JUNE 23, 2020

STATE OF TEXAS * COUNTY OF HAYS *

ON THIS THE 23rd DAY OF JUNE A.D., 2020, IN THE HAYS COUNTY COURTHOUSE, 111 E. SAN ANTONIO ST., SUITE 301, SAN MARCOS, TEXAS, THE COMMISSIONERS' COURT OF HAYS COUNTY, TEXAS, MET IN REGULAR MEETING. THE FOLLOWING MEMBERS WERE PRESENT, TO-WIT:

RUBEN BECERRA

DEBBIE GONZALES INGALSBE

LON A. SHELL

WALT SMITH

ELAINE H. CÁRDENAS

COUNTY JUDGE

COMMISSIONER, PCT. 1

COMMISSIONER, PCT. 3

COUNTY CLERK

Clerk's Note: For complete transcript go to Hays County Website https://hayscountytx.com/commissioners-court/court-video/Transcript can be translated into any language through Google.com.

WITH COMMISSIONER PCT. 2 MARK JONES BEING ABSENT AND THE FOLLOWING PROCEEDINGS WERE HAD, THAT IS:

Chaplain Javier Maldonado, of 7th Day Adventist Church, read a letter submitted by Lisa Strauss of Buda United Methodist Church. Judge Becerra led the court in the Pledge of Allegiance to the United States and Texas flags. Judge Becerra called the meeting to order.

PUBLIC COMMENTS

Dan Lyon, Hays County resident, made public comments regarding financial trouble for Hays County citizens and he read the County disbursements. Rodrigo Amaya, Hays County resident, made public comments expressing concerns about County Judges.

UPDATE FROM THE COUNTY JUDGE AND STAFF REGARDING THE LOCAL DISASTER DECLARATION AND COVID-19. POSSIBLE DISCUSSION AND ACTION MAY FOLLOW.

Alex Villalobos, Emergency Management Coordinator and Chief of Staff, spoke to the Court regarding testing sites and future testing locations. Discussion was had about coordination between Hays County and surrounding municipalities to conduct testing, preparation for returning college students, and CARES Act funding. Tammy Crumley, County Wide Operations Director, and the Court discussed Covid-19 testing sites regarding wait times and space needed for testing. The Court also discussed communicating to the public which County offices are reopened. Captain Julie Villalpando, Sheriff's office, stated there are 36 inmates and 9 Corrections officers that have tested positive for Covid-19 despite their best efforts to keep the facility clean and sanitized. Captain Villalpando spoke about the difficulties to maintain social distancing within the jail. Discussion was had about the outsourcing of inmates since other counties are experiencing positive cases and are not allowing additional inmates. **No action was taken**.

35275 UPDATE FROM THE HAYS COUNTY PARKS AND OPEN SPACE ADVISORY COMMISSION ("POSAC"), REGARDING THEIR PROGRESS PURSUANT TO THE CHARTER ADOPTED BY THE COMMISSIONERS COURT. POSSIBLE ACTION MAY FOLLOW TO MODIFY TIMELINES WITHIN THE CHARTER.

Scott Wade and Karen Ford presented to the Court regarding many of the project that POSAC has worked on. They stated the deadline to determine if they will be added to the bond is August 17,2020. At that time, they will present their recommendations to the Court. Discussion was had about possibly postponing the bond election due to economic impact of Covid-19. Mark Kennedy, General Counsel, noted the motion made will need to be modified in Section 7 in the Charter and would then allow POSAC to modify their bylaws adopted. A motion was made by Commissioner Shell, seconded by Commissioner Ingalsbe to extend the deadline for the final report within the charter from the POSAC from July 14th to July 28th. All present voted "Aye." MOTION PASSED.

Clerk's Note: Judge Becerra called for a break that began at 11:52 a.m. and resumed back into open court at 12:03 p.m.



35276 APPROVE PAYMENTS OF COUNTY INVOICES.

A motion was made by Commissioner Shell, seconded by Commissioner Smith to approve payments of County invoices. All present voted "Aye." MOTION PASSED.

35277 APPROVE THE PAYMENT OF UNITED HEALTHCARE CLAIMS.

A motion was made by Commissioner Shell, seconded by Commissioner Smith to approve the payment of United Healthcare claims. All present voted "Aye." MOTION PASSED.

35278 APPROVE COMMISSIONERS COURT MINUTES OF JUNE 9, 2020.

A motion was made by Commissioner Shell, seconded by Commissioner Smith to approve Commissioners Court Minutes of June 9, 2020. All present voted "Aye." MOTION PASSED.

35279 AUTHORIZE ON-SITE SEWAGE FACILITY PERMIT FOR AN AUTOMOTIVE DETAILING SHOP LOCATED AT 970 N. SUNSET CANYON DR., DRIPPING SPRINGS, TX 78620.

A motion was made by Commissioner Shell, seconded by Commissioner Smith to authorize On-Site Sewage Facility Permit for an Automotive Detailing Shop located at 970 N. Sunset Canyon Dr., Dripping Springs, TX 78620. All present voted "Aye." MOTION PASSED.

35280 AUTHORIZE THE COUNTY AND DISTRICT CLERK'S OFFICE TO ENTER INTO A PARTICIPATION AGREEMENT WITH TYLER TECHNOLOGIES AND RE:SEARCHTX TO USE THE DOCUMENT SEARCH/RETRIEVAL PORTAL.

Beverly Crumley, District Clerk, spoke to the Court regarding the re:SearchTX portal and the public use of the document search. She explained the different access tiers for the documents, as well as the revenue to the County for the sale of the documents. A motion was made by Commissioner Ingalsbe, seconded by Commissioner Shell to authorize the County and District Clerk's office to enter into a Participation Agreement with Tyler Technologies and re:SearchTX to use the document search/retrieval portal. All present voted "Aye." MOTION PASSED.

35281 AUTHORIZE ON-SITE SEWAGE FACILITY FOR THE HOWARD RANCH STARDUST LOCATED AT 529 CYPRESS DRIVE, DRIFTWOOD, TEXAS 78619.

A motion was made by Commissioner Ingalsbe, seconded by Commissioner Shell to authorize On-Site Sewage Facility for the Howard Ranch Stardust located at 529 Cypress Drive, Driftwood, Texas 78619. All present voted "Aye." MOTION PASSED.

Clerk's Note Agenda Item #9 RE: AUTHORIZE THE BUILDING MAINTENANCE DEPARTMENT TO HAVE CHAMBERLIN ROOFING & WATERPROOFING REPAIR TWO EXTERIOR WALLS OF THE JACOBS WELL NATURE CENTER THAT WERE DAMAGED IN RECENT FLOODING. - WAS PULLED.

35282 AUTHORIZE ON-SITE SEWAGE FACILITY FOR ORENDER COMPANY INC./DITCH WITCH OF CENTRAL TEXAS, 14951 N IH-35, BUDA, TEXAS 78610.

A motion was made by Commissioner Ingalsbe, seconded by Commissioner Shell to authorize On-Site Sewage Facility for Orender Company Inc./Ditch Witch of Central Texas, 14951 N IH-35, Buda, Texas 78610. All present voted "Aye." MOTION PASSED.

35283 AUTHORIZE THE BUILDING MAINTENANCE DEPARTMENT TO PURCHASE AND HAVE INSTALLED A REPLACEMENT COMMERCIAL GRADE GAS WATER HEATER LOCATED AT THE GOVERNMENT CENTER AND AMEND THE BUDGET ACCORDINGLY.

A motion was made by Commissioner Ingalsbe, seconded by Commissioner Shell to authorize the Building Maintenance Department to purchase and have installed a replacement commercial grade gas water heater located at the Government Center and amend the budget accordingly. All present voted "Aye." MOTION PASSED.

35284 AUTHORIZE A BUDGET AMENDMENT FOR THE BUILDING MAINTENANCE DEPARTMENT TO COVER ADDITIONAL EXPENSES RELATED TO THE PCT 3 AIR HANDLER UNIT REPLACEMENT.

A motion was made by Commissioner Ingalsbe, seconded by Commissioner Shell to authorize a budget amendment for the Building Maintenance Department to cover additional expenses related to the PCT 3 Air Handler Unit replacement. All present voted "Aye." MOTION PASSED.

35285 AUTHORIZE THE COUNTY JUDGE TO EXECUTE THREE TEXAS WORKFORCE COMMISSION DATA EXCHANGE REQUESTS AND SAFEGUARD PLANS RELATED TO THE COUNTY'S INFORMATION RELEASE CONTRACT.

A motion was made by Commissioner Ingalsbe, seconded by Commissioner Shell to authorize the County Judge to execute three Texas Workforce Commission Data Exchange Requests and Safeguard Plans related to the County's Information Release Contract. All present voted "Aye." MOTION PASSED.

35286 AUTHORIZE THE PURCHASE OF 10 SURVEILLANCE CAMERAS UTILIZING THE DEPARTMENT OF STATE HEALTH SERVICES (DSHS) PUBLIC HEALTH EMERGENCY PREPAREDNESS (PHEP) HAZARD GRANT FUNDS AND AMEND THE BUDGET ACCORDINGLY.

A motion was made by Commissioner Ingalsbe, seconded by Commissioner Shell to authorize the purchase of 10 Surveillance Cameras utilizing the Department of State Health Services (DSHS) Public Health Emergency Preparedness (PHEP) Hazard grant funds and amend the budget accordingly. All present voted "Aye." MOTION PASSED.

35287 RATIFY THE ACCEPTANCE OF A SKYDIO 2 PRO KIT - NO BEACON DRONE TO THE SHERIFF'S OFFICE HURT PROGRAM (HAYS UNMANNED ROBOTICS TEAM) AND AMEND THE BUDGET ACCORDINGLY.

A motion was made by Commissioner Ingalsbe, seconded by Commissioner Shell to ratify the acceptance of a Skydio 2 Pro Kit - No Beacon Drone to the Sheriff's Office HURT Program (Hays Unmanned Robotics Team) and amend the budget accordingly. All present voted "Aye." MOTION PASSED.

35288 RATIFY THE ACCEPTANCE OF A DONATION OF \$500.00 TO THE SHERIFF'S OFFICE COMMUNITY OUTREACH DIVISION AND AMEND THE BUDGET ACCORDINGLY.

Commissioner Smith thanked the organizations for their donations to the Sheriff's office. A motion was made by Commissioner Ingalsbe, seconded by Commissioner Shell to ratify the acceptance of a donation of \$500.00 to the Sheriff's Office Community Outreach Division and amend the budget accordingly. All present voted "Aye." MOTION PASSED.

35289 RATIFY THE ACCEPTANCE OF HOSPITAL GRADE DISINFECTING WIPES TO THE HAYS COUNTY SHERIFF'S OFFICE PATROL DIVISION, VALUED AT \$2,880.00 AND AMEND THE BUDGET ACCORDINGLY.

A motion was made by Commissioner Ingalsbe, seconded by Commissioner Shell to ratify the acceptance of hospital grade disinfecting wipes to the Hays County Sheriff's Office Patrol Division, valued at \$2,880.00 and amend the budget accordingly. All present voted "Aye." MOTION PASSED.

35290 AUTHORIZE THE ACCEPTANCE OF A GRANT AWARD FROM THE OFFICE OF THE ATTORNEY GENERAL TO THE SHERIFF'S OFFICE CRIMINAL INVESTIGATION DIVISION FOR THE INVESTIGATIONS OF INTERNET CRIMES AGAINST CHILDREN (ICAC) AND AMEND THE BUDGET ACCORDINGLY.



A motion was made by Commissioner Ingalsbe, seconded by Commissioner Shell to authorize the acceptance of a grant award from The Office of the Attorney General to the Sheriff's Office Criminal Investigation Division for the investigations of Internet Crimes Against Children (ICAC) and amend the budget accordingly. All present voted "Aye." MOTION PASSED.

35291 AUTHORIZE THE EXECUTION OF THE FY 2020 GRANT AGREEMENT WITH THE U.S. DEPARTMENT OF JUSTICE, DRUG ENFORCEMENT ADMINISTRATION FOR OVERTIME REIMBURSEMENTS RELATED TO THE SHERIFF'S OFFICE ORGANIZED CRIME DRUG ENFORCEMENT TASK FORCE (OCDETF) AND AMEND THE BUDGET ACCORDINGLY.

A motion was made by Commissioner Ingalsbe, seconded by Commissioner Shell to authorize the execution of the FY 2020 Grant Agreement with the U.S. Department of Justice, Drug Enforcement Administration for overtime reimbursements related to the Sheriff's Office Organized Crime Drug Enforcement Task Force (OCDETF) and amend the budget accordingly. All present voted "Aye." MOTION PASSED.

35292 APPROVE SPECIFICATIONS FOR RFP 2020-P01 HVAC - MAINTENANCE AND REPAIR SERVICES COUNTYWIDE AND AUTHORIZE PURCHASING TO SOLICIT FOR PROPOSALS AND ADVERTISE.

Judge Becerra stated this is a chance to open to a more universal AC repair. A motion was made by Commissioner Ingalsbe, seconded by Commissioner Shell to approve specifications for RFP 2020-P01 HVAC - Maintenance and Repair Services Countywide and authorize Purchasing to solicit for proposals and advertise. All present voted "Aye." MOTION PASSED.

35293 APPROVE SPECIFICATIONS FOR RFP 2020-P13 ELECTION FORM PRINTING SERVICES AND AUTHORIZE PURCHASING TO SOLICIT FOR PROPOSALS AND ADVERTISE.

Judge Becerra thanked Jennifer Anderson for her effort in putting together this agenda item. A motion was made by Commissioner Ingalsbe, seconded by Commissioner Shell to approve specifications for RFP 2020-P13 Election Form Printing Services and authorize Purchasing to solicit for proposals and advertise. All present voted "Aye." MOTION PASSED.

35294 AUTHORIZE THE VETERAN'S ADMINISTRATION OFFICE TO PURCHASE ONE NEW DELL LATITUDE 5400 LAPTOP VALUED AT \$1,050.16 AND AMEND THE BUDGET ACCORDINGLY.

A motion was made by Commissioner Ingalsbe, seconded by Commissioner Shell to authorize the Veteran's Administration Office to purchase one new Dell Latitude 5400 Laptop valued at \$1,050.16 and amend the budget accordingly. All present voted "Aye." MOTION PASSED.

35295 APPROVE UTILITY PERMITS.

A motion was made by Commissioner Ingalsbe, seconded by Commissioner Shell to approve Utility Permits. All present voted "Aye." MOTION PASSED.

35296 RATIFY THE SUBMISSION OF A GRANT APPLICATION TO THE OFFICE OF JUSTICE PROGRAMS FOR THE BULLETPROOF VEST PARTNERSHIP (BVP) FY2020 IN THE AMOUNT OF \$40,959.12 TO ASSIST WITH THE PURCHASE OF BULLETPROOF VESTS.

A motion was made by Commissioner Ingalsbe, seconded by Commissioner Shell to ratify the submission of a grant application to the Office of Justice Programs for the Bulletproof Vest Partnership (BVP) FY2020 in the amount of \$40,959.12 to assist with the purchase of bulletproof vests. All present voted "Aye." MOTION PASSED.



35297 AUTHORIZE THE COUNTY JUDGE TO EXECUTE PROPOSALS WITH LCRA FOR THE PURCHASE OF (12) NEW DISPATCH CONSOLES, DESKTOP RADIOS AND RELATED EQUIPMENT AND TO MOVE (6) EXISTING DISPATCH CONSOLES AND RELATED EQUIPMENT FOR THE PUBLIC SAFETY BOND PROJECTS.

A motion was made by Commissioner Ingalsbe, seconded by Commissioner Shell to authorize the County Judge to execute Proposals with LCRA for the purchase of (12) new dispatch consoles, desktop radios and related equipment and to move (6) existing dispatch consoles and related equipment for the Public Safety Bond projects. All present voted "Aye." MOTION PASSED.

35298 AUTHORIZE THE COUNTY JUDGE TO EXECUTE ADDITIONAL SERVICE REQUESTS #01 WITH LACKEY DE CARVAJAL FOR COMMISSIONING AND TEST AND BALANCE SERVICES FOR THE PUBLIC SAFETY BOND PROJECTS.

Commissioner Ingalsbe noted this item is related to the smoke evacuation system. A motion was made by Commissioner Ingalsbe, seconded by Commissioner Shell to authorize the County Judge to execute Additional Service Requests #01 with Lackey de Carvajal for Commissioning and Test and Balance services for the Public Safety Bond projects. All present voted "Aye." MOTION PASSED.

35299 AUTHORIZE THE COUNTY JUDGE TO EXECUTE PROPOSALS WITH MARATHON FITNESS FOR TRAINING EQUIPMENT FOR THE PUBLIC SAFETY BOND PROJECTS AND AMEND THE BUDGET ACCORDINGLY.

A motion was made by Commissioner Ingalsbe, seconded by Commissioner Shell to authorize the County Judge to execute Proposals with Marathon Fitness for training equipment for the Public Safety Bond projects and amend the budget accordingly. All present voted "Aye." MOTION PASSED.

35300 AUTHORIZE THE COUNTY JUDGE TO EXECUTE A CHANGE ORDER NO. 3
TO THE PROFESSIONAL SERVICES AGREEMENT BETWEEN HAYS
COUNTY AND K FRIESE & ASSOCIATES, INC. ON THE LIME KILN ROAD
SAFETY AND DRAINAGE IMPROVEMENTS PROJECT AS PART OF THE
2016 ROAD BOND PROGRAM AND AMEND THE BUDGET ACCORDINGLY.

Commissioner Smith stated this is part of the 2016 road bond project. Mark Kennedy, General Counsel noted that the Auditor office the Court to add a finding under exemption per Local Government Code 262.04 (a)(4) for Professional Services Agreement. A motion was made by Commissioner Smith, seconded by Commissioner Shell to authorize the County Judge to execute a Change Order No. 3 to the Professional Services Agreement between Hays County and K Friese & Associates, Inc. on the Lime Kiln Road Safety and Drainage Improvements project as part of the 2016 Road Bond Program and amend the budget accordingly. All present voted "Aye." MOTION PASSED.

35301 ESTABLISH A "NO PARKING" ZONE ON EACH SIDE OF G W HASCHKE LANE FOR BOTH SIDES OF THE BLANCO RIVER.

Dan Lyon, Hays County resident, made public comments against the "No Parking" zone. Judge Becerra opened the public hearing at 10:58 a.m. Dan Lyon, Hays County resident, spoke during the public hearing. He asked for clarification on the credit earned by the County and to inquire the ownership of the County for the mentioned property. Judge Becerra closed the public hearing at 11:01 a.m. Mark Kennedy stated the County owns 30 feet of right of way on that roadway. A motion was made by Commissioner Shell, seconded by Commissioner Smith to establish a "No Parking" zone on each side of G W Haschke Lane for both sides of the Blanco River. All present voted "Aye." MOTION PASSED.

35302 RELEASE THE MAINTENANCE BOND #CA2370398 IN THE AMOUNT OF \$74,231.70, AND THE ACCEPTANCE OF ROADS INTO THE COUNTY ROAD MAINTENANCE SYSTEM FOR WINDY HILL 24 AC SUBDIVISION.

A motion was made by Commissioner Smith, seconded by Commissioner Shell to release the maintenance bond #CA2370398 in the amount of \$74,231.70, and the acceptance of roads into the county road maintenance system for Windy Hill 24 AC subdivision. All present voted "Aye." MOTION PASSED.

35303 ACCEPT THE MAINTENANCE BOND EXTENSION #1848963 FOR TWO MONTHS FOR SHADOW CREEK SUBD., PHASE 9, SECTION 2.

A motion was made by Commissioner Ingalsbe, seconded by Commissioner Shell to accept the maintenance bond extension #1848963 for two months for Shadow Creek Subd., Phase 9, Section 2. All present voted "Aye." MOTION PASSED.

35304 ACCEPT THE ROAD CONSTRUCTION & DRAINAGE IMPROVEMENTS, RELEASE OF THE SUBDIVISION BOND #80171662 FOR \$1,127,372.10, AND ACCEPT THE 2-YEAR MAINTENANCE BOND #064819K IN THE AMOUNT OF \$130,086.89 FOR THE TRAILS AT WINDY HILL SUBD., PHASE 1.

A motion was made by Commissioner Ingalsbe, seconded by Commissioner Shell to accept the road construction & drainage improvements, release of the subdivision bond #80171662 for \$1,127,372.10, and accept the 2-year maintenance bond #064819K in the amount of \$130,086.89 for the Trails at Windy Hill subd., Phase 1. All present voted "Aye." MOTION PASSED.

35305 SELECT DOUCET & ASSOCIATES FOR CIVIL ENGINEERING DESIGN SERVICES, BINKLEY & BARFIELD INC. FOR UTILITY COORDINATION, AND LJA FOR ROW ACQUISITION SERVICES FOR THE DARDEN HILL/SAWYER RANCH ROAD INTERSECTION ROUND-ABOUT PROJECT AND AUTHORIZE STAFF AND COUNSEL TO NEGOTIATE A CONTRACT.

Commissioner Smith this project is needed as this a dangerous area for the new school. A motion was made by Commissioner Smith, seconded by Commissioner Shell to select Doucet & Associates for Civil Engineering Design Services, Binkley & Barfield Inc. for Utility Coordination, and LJA for ROW Acquisition Services for the Darden Hill/Sawyer Ranch Road Intersection Round-About project and authorize staff and counsel to negotiate a contract. All present voted "Aye." MOTION PASSED.

SELECT COBB, FENDLEY & ASSOCIATES, INC. TO PROVIDE UTILITY COORDINATION SERVICES FOR RM 967 SAFETY TURN LANES (BUDA SPORTS COMPLEX DRIVE, HAYS CISD HIGH SCHOOL NO. 3, AND OAK FOREST DRIVE INTERSECTIONS) IN PRECINCT 2; AND TO AUTHORIZE STAFF AND COUNSEL TO NEGOTIATE A CONTRACT.

A motion was made by Commissioner Ingalsbe, seconded by Commissioner Shell to select Cobb, Fendley & Associates, Inc. to provide utility coordination services for RM 967 Safety Turn Lanes (Buda Sports Complex Drive, Hays CISD High School No. 3, and Oak Forest Drive Intersections) in Precinct 2; and to authorize staff and counsel to negotiate a contract. All present voted "Aye." MOTION PASSED.

35307 AWARD CONTRACT IFB 2020-B10 METAL BEAM GUARD FENCE (MBGF) MATERIALS TO TEXAS CORRUGATORS.

A motion was made by Commissioner Ingalsbe, seconded by Commissioner Shell to award contract IFB 2020-B10 Metal Beam Guard Fence (MBGF) Materials to Texas Corrugators. All present voted "Aye." MOTION PASSED.

35308 AMEND THE JANITORIAL SERVICE AGREEMENT BETWEEN HAYS COUNTY AND PBS OF TEXAS FOR ADDITIONAL SERVICES RELATED TO ELECTROSTATIC SPRAYING DUE TO THE COVID-19 RESPONSE.

Tammy Crumley, County Wide Operations Director, stated this service will allow for the janitorial staff to come into an office to disinfect using a machine that sprays a fine mist in a few minutes through the office. A motion was made by Commissioner Ingalsbe, seconded by Commissioner Shell to amend the Janitorial Service Agreement between Hays County and PBS of Texas for additional services related to Electrostatic Spraying due to the COVID-19 response. All present voted "Aye." MOTION PASSED.

AUTHORIZE THE COUNTY JUDGE TO EXECUTE A FACILITY USE AGREEMENT BETWEEN HAYS COUNTY AND TEXAS STATE UNIVERSITY REGARDING A LOCATION TO QUARANTINE HAYS COUNTY FIRST RESPONDERS RELATED TO COVID-19 RESPONSE & RECOVERY.



Alex Villalobos, Chief of Staff and Emergency Management Coordinator, and Mark Kennedy, General Counsel, explained this agreement to the Court. Isolation locations have been arranged for first responders and negotiated cost for rooms only when used, so there are no upfront costs to the County. Staff approved this agreement. A motion was made by Commissioner Ingalsbe, seconded by Commissioner Shell to authorize the County Judge to execute a Facility Use Agreement between Hays County and Texas State University regarding a location to quarantine Hays County First Responders related to COVID-19 response & recovery. All present voted "Aye." MOTION PASSED.

35310 AUTHORIZE THE COUNTY JUDGE TO EXECUTE A MEMORANDUM OF UNDERSTANDING BETWEEN HAYS COUNTY AND VERA INSTITUTE OF JUSTICE, INC., RELATED TO PROCESSING AND ANALYSIS OF JAIL POPULATION DATA IN HAYS COUNTY.

Commissioner Shell noted that this item was recommended by the Criminal Justice Coordinating Commission. A motion was made by Commissioner Ingalsbe, seconded by Commissioner Shell to authorize the County Judge to execute a Memorandum of Understanding between Hays County and Vera Institute of Justice, Inc., related to processing and analysis of jail population data in Hays County. All present voted "Aye." MOTION PASSED.

35311 ACCEPT THE HAYS COUNTY ASSISTANCE TO VETERANS GRANT AWARD IN THE AMOUNT OF \$100,000 FROM THE TEXAS VETERANS COMMISSION; ESTABLISH ONE NEW FULL-TIME VETERANS SERVICES CASEWORKER, GRADE 110 AND AMEND THE BUDGET ACCORDINGLY.

Jude Prather, Veterans Services Officer, spoke to the Court about the qualifications of Michael Hernandez, a new Veterans Service Officer. The Court thanked Jude Prather for his work and welcomed the new officer. A motion was made by Commissioner Ingalsbe, seconded by Commissioner Shell to accept the Hays County Assistance to Veterans grant award in the amount of \$100,000 from the Texas Veterans Commission; establish one new full-time Veterans Services Caseworker, grade 110 and amend the budget accordingly. All present voted "Aye." MOTION PASSED.

35312 AUTHORIZE THE COUNTY JUDGE TO EXECUTE CHANGE ORDER 003 OF THE AGREEMENT BETWEEN HAYS COUNTY AND TURNER CONSTRUCTION COMPANY FOR WORK RELATED TO THE HAYS COUNTY PUBLIC SAFETY BOND PROJECT.

Terri Whitman, ECM, Brenda Jenkins, ECM, Everett Willis, Turner Construction, and Codi Newsom, ECM, presented to the Court an update of the construction as well as information regarding the additional cost for the change order. Discussion was had between ECM, Mark Kennedy, General Counsel, and the Court regarding the additional cost, issues related to the costs, and the finalization of the project. A motion was made by Commissioner Ingalsbe, seconded by Commissioner Shell to authorize the County Judge to execute Change Order 003 of the Agreement between Hays County and Turner Construction Company for work related to the Hays County Public Safety Bond project. All present voted "Aye." MOTION PASSED.

35313 AUTHORIZE THE ADDITIONAL EXPENSE OF INSTALLING LVT (LUXURY VINYL TILE) INSTEAD OF CARPET IN THE PCT 4 BUILDING AS PART OF THE REPAIRS AND REMODEL WORK DUE TO THE RECENT WATER DAMAGE FROM A PIPE BREAK AND AMEND THE BUDGET ACCORDINGLY.

Commissioner Smith stated the carpet was in bad shape having been through two previous floods. The tile is a low-cost alternative. A motion was made by Commissioner Ingalsbe, seconded by Commissioner Shell to authorize the additional expense of installing LVT (Luxury Vinyl Tile) instead of carpet in the PCT 4 building as part of the repairs and remodel work due to the recent water damage from a pipe break and amend the budget accordingly. All present voted "Aye." MOTION PASSED.

DISCUSSION AND POSSIBLE ACTION REGARDING THE EMERGENCY CASH ASSISTANCE PROGRAM (ECAP), ALSO KNOWN AS PROJECT RECOIL, INCLUDING BUT NOT LIMITED TO, THE APPOINTMENT OF AWARD COMMITTEE MEMBERS, FUNDING OF THE PROGRAM, AND THE CONSIDERATION OF PROGRAM GUIDELINES.

Mark Kennedy, General Counsel, gave the Court an update on the surrounding municipalities that will participate with the recoil project. The Court discussed bring appointments back to court at the next meeting. **No action taken.**



AUTHORIZE THE SUBMITTAL OF A NOMINATION FORM FOR APPOINTMENT OF LON SHELL TO THE TEXAS WATER DEVELOPMENT BOARD'S (TWDB) REGIONAL FLOOD PLANNING GROUP (RFPG), REGION 11, TO DEVELOP TEXAS' FIRST REGIONAL FLOOD PLANS FOR THIS REGION.

Commissioner Ingalsbe stated that Commissioner Shell would serve Hays County well in this role. She also noted a one-time transfer of \$793 million from the state's economic stabilization fund to help fund the implementation of drainage and flood projects for Texas communities. A motion was made by Commissioner Ingalsbe, seconded by Commissioner Smith to authorize the submittal of a nomination form for appointment of Lon Shell to the Texas Water Development Board's (TWDB) Regional Flood Planning Group (RFPG), Region 11, to develop Texas' first regional flood plans for this region. All present voted "Aye." MOTION PASSED.

DISCUSSION AND POSSIBLE ACTION TO APPOINT A COMMITTEE TO REVIEW AND RECOMMEND EDITS TO THE CURRENT HAYS COUNTY PURCHASING POLICY, TO INCLUDE SELECTION AND AWARD FOR PROFESSIONAL SERVICE AGREEMENTS.

The Court and Marisol Villarreal-Alonzo, Auditor, discussed updating the purchasing policy, possibly appointing members to a committee, and starting this project after the budget has been completed. **No action taken.**

Clerk's Note: Executive Session began at 12:30 p.m. and resumed back into open court at 1:32 p.m.

EXECUTIVE SESSION PURSUANT TO SECTIONS 551.071 AND 551.074 OF THE TEXAS GOVERNMENT CODE: CONSULTATION WITH COUNSEL AND DELIBERATION REGARDING ALL INDIVIDUAL POSITIONS IN THE HAYS COUNTY OFFICE OF EMERGENCY SERVICES. POSSIBLE DISCUSSION AND/OR ACTION MAY FOLLOW IN OPEN COURT.

No action taken.

EXECUTIVE SESSION PURSUANT TO SECTION 551.071 OF THE TEXAS GOVERNMENT CODE: CONSULTATION WITH COUNSEL REGARDING PENDING AND/OR CONTEMPLATED LITIGATION INVOLVING HAYS COUNTY. POSSIBLE ACTION MAY FOLLOW IN OPEN COURT.

No action taken.

35315 EXECUTIVE SESSION PURSUANT TO SECTIONS 551.071 AND 551.074 OF THE TEXAS GOVERNMENT CODE: CONSULTATION WITH COUNSEL AND DELIBERATION REGARDING ALL INDIVIDUAL POSITIONS IN OR SUPERVISED BY THE HAYS COUNTY OFFICE OF COUNTYWIDE OPERATIONS. ALL OR A PORTION OF THIS ITEM MAY BE HELD IN OPEN COURT. POSSIBLE ACTION IN OPEN COURT.

A motion was made by Commissioner Ingalsbe, seconded by Commissioner Shell to authorize modification of the start date reflected on the payroll change notice for slot #0240-001, moving it from June 11, 2020 to May 13, 2020. All present voted "Aye." MOTION PASSED.

EXECUTIVE SESSION PURSUANT TO SECTIONS 551.071, 551.074, AND 551.076 OF THE TEXAS GOVERNMENT CODE: CONSULTATION WITH COUNSEL AND DELIBERATION REGARDING THE SECURITY OF THE HAYS COUNTY HISTORIC COURTHOUSE AND EACH INDIVIDUAL POSITION WITHIN THE CONSTABLES OFFICE FOR PRECINCT 1 AS IT RELATES TO SUCH SECURITY. POSSIBLE DISCUSSION AND/OR ACTION MAY FOLLOW IN OPEN COURT.

No action taken.

Clerk's Note Agenda Item #49 RE: DISCUSSION AND POSSIBLE ACTION RELATED TO THE BURN BAN AND/OR DISASTER DECLARATION. - WAS PULLED.



DISCUSSION RELATED TO THE HAYS COUNTY INMATE POPULATION, TO INCLUDE CURRENT POPULATION COUNTS AND COSTS.

Judge Becerra read the Sheriff's update of the inmate population for the current week and previous week. The estimated cost for outsourcing was \$61,912 for the week of June 7 – June 13, 2020. The number of arrest made by agency are as follows; Buda Police Department - 5, Department of Public Safety – 1, Hays County Sheriff's Department – 42, this includes court ordered commitments, warrant pick-ups from all agencies, and self-surrender warrants from all agencies, Kyle Police Department – 31, San Marcos Police Department - 23, Texas State Police Department – 2. The estimated cost for outsourcing was \$62,112 for the week of June 14 – June 20, 2020. The number of outsourced males was 167 inmates and females were 13 inmates. The number of arrest made by agency are as follows; Buda Police Department - 1, Department of Public Safety – 1, Hays County Sheriff's Department – 44, this includes court ordered commitments, warrant pick-ups from all agencies, and self-surrender warrants from all agencies, Kyle Police Department – 25, San Marcos Police Department - 21, Texas State Police Department – 0. **No action taken.**

Clerk's Note Agenda Item #51 RE: DISCUSSION OF ISSUES RELATED TO THE HAYS COUNTY CENSUS PROGRAM INCLUDING UPDATES FROM JESSICA MEJIA. – WAS PULLED.

Clerk's Note Agenda Item #52 RE: DISCUSSION OF ISSUES RELATED TO THE HAYS COUNTY JAIL, AND THE PLANNING OF PROJECTS PERTAINING TO THE PUBLIC SAFETY FACILITIES NEEDS WITHIN THE COUNTY. POSSIBLE ACTION MAY FOLLOW. – WAS PULLED.

Clerk's Note Agenda Item #53 RE: DISCUSSION OF ISSUES RELATED TO ELECTRO PURIFICATION INCLUDING UPDATES ON THE FILED APPLICATION. POSSIBLE ACTION MAY FOLLOW. - WAS PULLED.

ADJOURNMENT

A motion was made by Judge Becerra, seconded by Commissioner Shell to adjourn court at 1:38 p.m.

I, ELAINE H. CÁRDENAS, COUNTY CLERK and EXOFFICIO CLERK OF THE COMMISSIONERS' COURT, do hereby certify that the foregoing contains a true and accurate record of the proceedings had by the Hays County Commissioners' Court on June 23, 2020.



ELAINE H. CÁRDENAS, COUNTY CLERK AND EXOFFICIO CLERK OF THE COMMISSIONERS' COURT OF HAYS COUNTY, TEXAS



Hays County Commissioners Court Tuesdays at 9:00 AM

Request forms are due in Microsoft Word Format via email by 2:00 p.m. on Wednesday.

AGENDA ITEM

Approve the payment of the June 30, 2020 payroll disbursements in an amount not to exceed \$3,850,000.00 effective June 30, 2020 and post totals for wages, withholdings, deductions and benefits on the Hays County website once finalized.

ITEM TYPE	MEETING DATE	AMOUI	NT REQUIRED
CONSENT	June 30, 2020		N/A
LINE ITEM NUMBER			
N/A			
AUDITOR COMMENTS:	AUDITOR USE ONLY		
Addition downleave.			
PURCHASING GUIDELINES FOLLOWED:	N/A AUDITOR R	EVIEW: N/A	
REQUESTED BY		SPONSOR	CO-SPONSOR
Britney Richey, Hays County	/ Treasurer	BECERRA	N/A
SUMMARY			
Approve the June end of month payroll di	sbursements not to exceed	\$3,850,000.00.	

Hays County Commissioners Court Tuesdays at 9:00 AM

Request forms are due in Microsoft Word Format via email by 2:00 p.m. on Wednesday.

AGENDA ITEM

Authorize the Local Health Department to purchase two portable BioSpray machines utilizing the Department of State Health Services COVID-19 Crisis CoAg Grant award.

ITEM TYPE	MEETING DATE	AMOUNT	REQUIRED
CONSENT	June 30, 2020	\$10	,915
LINE ITEM NUMBER			
120-675-99-132.5719_700			
	AUDITOR USE ONLY		
AUDITOR COMMENTS:			
PURCHASING GUIDELINES FOLLOWED:	YES AUDITOR REV	IEW: MARISOL VILLA	ARREAL-ALONZO
REQUESTED BY		SPONSOR	CO-SPONSOR
T. CRUMLEY		INGALSBE	N/A
SUMMARY			
Under Amendment 1 to the original COVID- purchase two BioSprayers and required sal purchase. The plan is to purchase two (2) E (3) D2 Chemical 5 Gallon Continers. Fund	nitizing solutions. We have BioSpray Systems, two (2) E Jing for this purchase has be	received a quote from Go BioSpray D2 Chemical 12	oodWay for this 2 pk cases, and three

budget under the COVID-19 Crisis CoAg Grant.

Attachment:

GoodWay Quotes

GoodWay BioSprayer Spec Sheet





Quotation

Goodway Technologies Corporation

420 West Avenue STAMFORD, CT 06902

To: Stephanie Hunt

Hays County Emergency Services 712 S Stage Coach Trail SUITE 1071

SAN MARCOS, TX 78666

Phone: (203) 359-4708 x6318

Fax: (203) 359-9601

Email: jmartinez@goodway.com Website: www.goodway.com

Quotation #: 164079 Date: 6/19/2020

Quoted By: Josh Martinez

BIOSPRAY Sanitizing Spraying System

Quantity	Item	Description		Unit Price	Total
1	BIO-SPRAY-10	SPRAYING SYSTEM FOR 10 L CYLINDER	.B	\$4995.00	\$4995.00
1	SANI-D2-12	BioSpray D2 Chemical, Case of Liter Bottles	f 12 One-	\$170.00	\$170.00
				Ouote Total	\$5165.00



Features

- Compact & portable sprayer to sanitize & disinfect using patented CO2 atomizing technology.
- Cordless, no electricity needed, safe power spraying system
- Sprays SANI-D2 alcohol-based chemical
- Fast drying, no wipe needed.



NSF listed & EPA registered (Kosher, Pareve & Halal)

BioSpray SANI-D2 is a rapid kill, norinse, highly evaporative surface sanitizer and disinfectant. A combination of isopropyl alcohol (IPA) and a powerful hospital-grade quaternary ammonium compound, BioSpray D2™ kills 99.999% of detectable pathogens.

As a leader in sanitizing and disinfectant products, we must be clear that under no circumstance should our sanitizing and disinfectant products be administered into the human body (through injection, ingestion or any other route). As with all products, our sanitizing and disinfectant products should only be used as intended and in line with usage guidelines.











Page:

1 of 1

420 West Avenue STAMFORD, CT 06902 **UNITED STATES**

Phone: (203) 359-4708 x6318

Quote Number: 164081 Fax: (203) 359-9601

Quote To: Date: 6/19/2020

Stephanie Hunt Expires: 9/17/2020 Hays County Emergency Services

Sales Person: Josh Martinez 712 S Stage Coach Trail SUITE 1071

SAN MARCOS, TX 78666 Email: jmartinez@goodway.com **UNITED STATES** Phone: (203) 359-4708 x6318

Fax: (203) 359-9601

Quantity	Item	Description		Unit Price	Total
1	SANI-D2-05	D2 CHEMICAL, 5 GALLON CO	\$195.00	\$195.00	
			(Quote Total	\$195.00

^{*} Freight not included unless noted in above quote NOTE: Quote good for 90 days.

BIOSPRAY®-5 ULTRA PORTABLE SURFACE SANITATION & DISINFECTION



BioSpray®-5 and D2 Surface Cleaner - Portable System for Sanitation

BioSpray surface sanitation system from Goodway Technologies are patented, portable system for faster, safer and more efficient surface sanitation. The cordless BioSpray-5 system use an advanced CO2 delivery technology and lab-calibrated spray gun to apply BIOSPRAY-D2 surface sanitizer with better coverage than traditional pump sprayers and it's all packed into an ultra portable hand-pulled package.

		BIOSPRAY-5
S)	Input Power	None. Uses internal CO2 cylinder
SPECIFICATIONS	Hose Length	10'
₹	Operating Pressure	25 PSI
<u> </u>	Tank	5lb CO2
SP	Dimensions	22" high x 16" wide x 9" deep
	Weight	18 lbs w/o tank , 30lbs with full tank. 33lbs with full tank and 2 D2 bottles

FOR APPLICATIONS IN:

Restaurants

coverage

- Office Buildings
- Retail Environments
- Nursing Homes
- Gymnasiums

Classrooms

configurations

• Hospitals Food Preparation

Heavy-duty case can be

used in rolling, or hand-held

- Rehabilitation Centers
- Manufacturing
- And more

BIOSPRAY-5: Portable, cordless system with one (1) 5lb tank, for the application of BIOSPRAY-D2 sanitizer....





Call 1-800-333-7467

Goodway Technologies Corporation

420 West Avenue, Stamford, CT 06902-6384 U.S.A. Phone: 203-359-4708 • Fax: 203-359-9601 • goodway@goodway.com

www.goodway.com

Hays County Commissioners Court Tuesdays at 9:00 AM

Request forms are due in Microsoft Word Format via email by 2:00 p.m. on Wednesday.

AGENDA ITEM

students, five days a week.

Authorize On-Site Sewage Facility for the Springs, TX.	Havenwood Nature School a	t 1000 Hays Country A	.cres, Dripping
ITEM TYPE	MEETING DATE	AMOUN	required
CONSENT	June 30, 2020		
LINE ITEM NUMBER			
	ALIDITOD LIGE ONLY		
AUDITOR COMMENTS:	AUDITOR USE ONLY		
PURCHASING GUIDELINES FOLLOWED:	N/A AUDITOR REVI	EW: N/A	
REQUESTED BY		SPONSOR	CO-SPONSOR
Caitlyn Strickland, Director of Develo	opment Services	SMITH	N/A
SUMMARY Cody Roberts of Spanco Properties is pro-	againg an OSSE to source of	overs and a kitch as t	2 conto un to 175

Hays County Commissioners Court Tuesdays at 9:00 AM

Request forms are due in Microsoft Word Format via email by 2:00 p.m. on Wednesday.

AGENDA ITEM

Authorize On-Site Sewage Facility Permit	for a Duplex located at 3	16 C	Green Pastures Dr, Ky	/le, TX 78640.
ITEM TYPE	MEETING DATE		AMOU	NT REQUIRED
CONSENT	June 30, 2020			
LINE ITEM NUMBER				
	AUDITOR USE ONL	Y.		
AUDITOR COMMENTS:				
PURCHASING GUIDELINES FOLLOWED:	N/A AUDITOR	REVI	IEW: N/A	
REQUESTED BY		_	SPONSOR	CO-SPONSOR
Caitlyn Strickland, Director of Development Services			JONES	N/A

SUMMARY

Armando Garcia is proposing an OSSF to serve a Duplex. This 0.90-acre tract of land is Lot 5 in Block 11 of Section 4 in the Green Pastures subdivision and will be served by a public water system. The system designer, Stan Burrier, P.E., has designed a standard treatment system. After treatment, the effluent will be dispersed via Evapotranspiration Beds for a maximum daily rate of 480 gallons.

Hays County Commissioners Court Tuesdays at 9:00 AM

Request forms are due in Microsoft Word Format via email by 2:00 p.m. on Wednesday.

AGENDA ITEM

Authorize the Hays County Constable, Pct. 5 Office to enter into a State Plan of Operation Agreement with the State of Texas to receive certain excess Department of Defense (DOD) property under the Law Enforcement Support Office (1033/LESO) Program administered by the Defense Logistics Agency (DLA).

ITEM TYPE	MEETING DATE	AMOUNT REQUIRED		
CONSENT	June 30, 2020		\$0.00	
LINE ITEM NUMBER				
	AUDITOR USE ONLY			
AUDITOR COMMENTS:				
PURCHASING GUIDELINES FOLLOWED:	N/A AUDITOR REV	/IEW: N/A		
REQUESTED BY		SPONSOR	CO-SPONSOR	
Constable John Elle	en	JONES	N/A	
SUMMARY				
Agreement between Hays County and the	e Defense Logistics Agency is	s included as back-up.		

STATE PLAN OF

OPERATION BETWEEN THE

STATE OF TEXAS

AND THE Hays County Constable's Office, Precinct 5

I. PURPOSE

This State Plan of Operation (SPO) is entered into between the State of Texas and the Hays County Constable's Office, to set forth the terms and conditions which will be binding on the parties with respect to excess Department of Defense (DoD) personal property transferred under 10 U.S.C. § 2576a in order to promote the efficient and expeditious transfer of property and to ensure accountability of the same.

II. AUTHORITY

The Secretary of Defense is authorized by 10 U.S.C. § 2576a to transfer to Federal and State/Territory Law Enforcement Agencies (LEAs), personal property that is excess to the needs of the DoD, including small arms and ammunition, that the Secretary determines is suitable to be used by such agencies in law enforcement activities, with preferences for counter-drug/counter-terrorism or border security activities, under such terms prescribed by the Secretary. The Secretary of Defense has delegated authority for management of this Program to the Defense Logistics Agency (DLA). DLA defines law enforcement activities as activities performed by governmental agencies whose primary function is the enforcement of applicable Federal, State/Territory, and local laws and whose compensated law enforcement officers have powers of arrest and apprehension. This program is known as the Law Enforcement Support Program and commonly referred to as the "LESO Program" or "1033 Program" and is administered by DLA Disposition Services, Law Enforcement Support Office (LESO).

III. GENERAL TERMS AND CONDITIONS

A. Operational Authority

The Governor of the State of Texas has designated in writing with an effective date of August 31, 2018 to implement this program statewide as well as conduct management and oversight of this program. Funding / Budgeting to administer this program is provided by the Department of Public Safety of the State of Texas.

The provided funding is used to support assistance to the LEAs with customer service to include computer / telephone assistance and physical visits to the LEAs to assist with acquiring access to the LESO Program. The staffing to provide the support to the LEAs within the State of Texas is as follows:

State Coordinator (SC): Mike Lesko

State Point of Contact (SPOC): Rolando Ayala

1

State Point of Contact (SPOC): Laurie Patterson

State Point of Contact (SPOC): John Riddick

The following is the facility / physical location and business hours to provide customer service to those LEAs currently enrolled, as well as interested participants of the LESO Program:

Agency Address / Location: 5805 N. Lamar Blvd, Austin, Texas 78752

E-Mail / Contact Phone Numbers: txlesoprogram@dps.texas.gov (512) 424-7590

Hours of Operation: 7:00 am - 5:00 pm

- B. All property is transferred and the recipient (*LEA name*) Hays County Constable's Office agrees to accept property on an as-is, where-is basis. The DLA has final authority to determine the type, quantity, and allocation of excess DoD personal property suitable for law enforcement activities.
- C. This agreement creates no entitlement to the State or Territory to receive excess DoD personal property. DLA retains the right to recall any property during the period that it is conditionally transferred.
- D. The (LEA name) Hays County Constable's Office understands that property made available under this agreement is for the use of authorized program participants only. Authorized participants who receive property from the LESO Program will not loan, donate, or otherwise provide property to other groups or entities that are not otherwise authorized to participate in the Program. Authorized participating agencies may, with prior approval from the State/Territory on a temporary basis, conditionally loan property to another participating agency as their mission requires, utilizing an Equipment Custody Receipt (ECR). Property temporarily loaned will be returned to the LEA responsible for the accountability. All requests for property will be based on bona fide law enforcement requirements.
- E. Controlled property (equipment) includes any property that has a Demilitarization (DEMIL) Code of B, C, D, E, F, G, and Q3.

To receive such property, on an annual basis the LEA will certify (Ref: 10 U.S. Code § 2576a):

- 1) That it has obtained the authorization of the relevant Civilian Governing Body Official (city council, mayor etc.) to participate in the program.
- 2) That it has adopted publicly available protocols for the appropriate use of controlled property, the supervision of such use, and the evaluation of the effectiveness of such use, including auditing and accountability policies.
- 3) That it provides annual training to relevant personnel on the maintenance, sustainment, and appropriate use of controlled property.
- F. The (LEA name) Hays County Constable's Office will maintain and enforce regulations designed to impose adequate security and accountability measures for controlled property to mitigate the risk of loss

Version; July 2018

or theft.

- G. Upon approval of written requests, cannibalization may be performed on approved aircraft, armored vehicles, and High Mobility Multipurpose Wheeled Vehicles (HMMWVs). Requests will be submitted in writing to the State and approved by the LESO for approval. The cannibalized end item must be returned to DLA Disposition Services within the allotted timeframes determined by the LESO.
- H. The LESO conditionally transfers all excess DoD property to States/Territories/LEAs enrolled in the LESO Program. Title or ownership of controlled property will remain with the DoD in perpetuity and will not be relinquished to the States/Territories/LEAs. When the States/Territories/LEAs no longer have a legitimate law enforcement use for controlled property, the States/Territories/LEAs will notify the LESO and the controlled property must either be transferred to another enrolled LEA (via standard transfer process) or returned to DLA Disposition Services for disposal. The LESO reserves the right to recall controlled and non-controlled property issued through the DLA at any time.
- I. Property with a DEMIL Code of "A" and "Q" with an Integrity Code of "6" (Q6) is also conditionally transferred to the State/LEA, yet controlled for one year from the ship date. However, after one year from the ship date, the DLA will relinquish ownership and title to the State/Territory/LEA. Prior to this date, the State/Territory/LEA remains responsible for the accountability and physical control of the item(s) and the Program retains the right to recall the property.
 - 1) Property with DEMIL Codes of "A" and "Q6" will be placed in a closed status on the LEA's LESO inventory upon meeting the one year mark.
 - Once closed, the property is no longer subject to the annual inventory requirements and will not be inventoried during a LESO Program Compliance Review (PCR).
 - 3) Ownership and title of DEMIL "A" and "Q6" items that have been closed will pass from the DoD to the LEA one year from the ship date, without issuance of any further documentation.
 - 4) LEAs receive title and ownership of DEMIL "A" and "Q6" items as governmental entities. Title and ownership of DEMIL "A" and "Q6" property does not pass from DoD to any private individual or LEA official in their private capacity. Accordingly, such property should be maintained and ultimately disposed of in accordance with provisions in State/Territory and local laws that govern public property. Sales or gifting of DEMIL"A" and "Q6" property after one year from the ship date in a manner inconsistent with State/Territory or local law may constitute grounds to deny future participation in the LESO Program.
 - 5) An SF 97 form will be provided upon physical transfer for vehicles. Recipients are authorized to make upgrades to vehicles during the one year conditional period. Full title to DEMIL "A" and "Q6" property, including vehicles, will vest in the recipient after one year if all other requirements of this agreement have been met. After the one year period DEMIL "A" and "Q6" items may be transferred, cannibalized for usable parts, sold, donated or scrapped.
- J. LEAs are not authorized to transfer any property on their inventory without State and LESO notification and approval. Property will not physically move until the LESO approval process is

complete.

- K. Certain controlled equipment will have a documented chain of custody (e.g., Equipment Custody Receipt [ECR] or equivalent), including a signature of the recipient. Controlled equipment requiring a chain of custody are: small arms, aircraft, high profile vehicles, optics, robots, and small arm's parts/accessories. It is encouraged to utilize ECRs for all controlled equipment. Regarding ECRs during a LESO PCR, see section VI, A, 4.
- L. Sale or transfer of DEMIL Codes "A" or "Q6" property after the one year conditional holding and utilization period to non-LEA participants will be executed in compliance with U.S. Export Control Regulations.
 - 1) Excess personal property may be export-controlled, regardless of the assigned DEMIL Code and regardless of the Department or Agency that donates the property.
 - 2) DEMIL Codes are not a substitute for export controls. They do not provide information on the export control requirements for an item.
 - 3) The Transferee is responsible for complying with U.S. Export Control Laws and Regulations, including the Export Administration Regulations (EAR) (15 C.F.R. Pts. 730-774) and the International Traffic in Arms Regulations (ITAR) (22 C.F.R. Pts. 120-130).
 - a) This responsibility exists independent of, and is not established or limited by, the information provided in this statement of compliance.
 - b) The responsibility includes, but is not limited to, determining the subsequent transferee's eligibility to receive such items in accordance with U.S. Export Control Laws and Regulations.
 - c) Information on the EAR and ITAR are at: https://www.pmddtc.state.gov/index.html.
 - d) Tips:
 - i. If Transferee has doubts about which regulation governs control of the item, they may submit a commodity jurisdiction request to the Department of State, Directorate of Defense Trade Controls to determine whether it is subject to the ITAR or EAR. Information on commodity jurisdiction requests can be found at: http://www.pmddtc.state.gov/commodity_jurisdiction/index.html.
 - ii. If Transferee is sure the item is subject to the EAR, but needs help determining the correct Export Control Classification Number (ECCIN), they may submit a commodity classification request to the Department of Commerce, Bureau of Industry and Security (BIS). Information on classification requests can be found at: https://www.bis.doc.gov/index.php/licensing/commerce-control-list-classification/classification-request-guidelines

- iii. For items subject to the EAR: Transferee is cautioned that prior to sale or transfer of items they should be familiar with their customer and intended end use of the items. Transferees must check prospective Transferees/buyers to ensure they are not on the Department of Commerce List of Parties of Concern (https://www.bis.doc.gov/index.php/policy-guidance/lists-of-parties-of-concern) and the transfer/sale complies with the EAR, including 15 C.F.R. Prt. 736. BIS Export Compliance Guidelines are at: https://www.bis.doc.gov/index.php/forms-documents/pdfs/1641-ecp/file
- 4) The Transferee must notify all subsequent buyers or Transferees in writing, of their responsibility to comply with U.S. Export Control Laws and Regulations.
- 5) Definition. "Export-controlled items," as used in this statement of compliance, means items subject to the Export Administration Regulations (EAR) (15 C.F.R. Pts. 730-774) or the International Traffic in Arms Regulations (ITAR) (22 C.F.R. Pts. 120-130). The term includes:
 - a) "Items," defined in the EAR 15 C.F.R. Pt.772.1. as "commodities", "software", and "technology."
 - b) "Defense Articles, Defense Services, and related Technical Data defined in the ITAR, 22 C.F.R. Pt. 120.

IV. ENROLLMENT

- A. An LEA will have at least one full-time law enforcement officer in order to enroll and/or receive property via the LESO Program. Only full-time and part-time law enforcement officers are authorized to receive property. Non-compensated reserve officers are not authorized to receive property. State law enforcement training facilities/academies may be authorized to participate in the program given the primary function is the training of bona fide State/Territory and Local law enforcement officers. Law enforcement training facilities/academies will be reviewed and approved for participation on a case-by-case basis via concurrence of DLA Disposition Services, DLA General Counsel, and DLA J349.
 - The LEA will submit an updated Application Packet to the State Coordinator's office no later than June 15 each year and/or any time there is a change in personnel or LEA contact information. Failure to do so may result in suspension and/or termination from the program.
 - 2) Once approved for participation in the program, at least one of the LEA's authorized screeners must attend a mandatory training class prior to any requests for property being approved. The class will be conducted free of charge to the LEA and will be held at a location determined by the State Coordinator's office. Screeners who may have been previously employed by and screeners for other LEAs, might still be required to attend training as this training qualifies the agency, not the individual.
 - 3) LEA transfer of responsibility program property assigned to the LEA. A change in the Chief Law Enforcement Official (CLEO), due to any reason, will not relinquish responsibility from the LEA for properly maintaining existing program property in the LEA's possession. If the new CLEO does not wish to be responsible for existing property, they will notify the State Coordinator's office in writing that they wish to return the

property to their assigned Disposition Site and/or transfer it to a qualifying LEA. The new CLEO remains responsible for existing property until the property is officially transferred or returned.

B. Unauthorized Participants. Nongovernmental law enforcement entities such as private railroad police, private security, private academies, correctional departments and prisons, or security police at private schools or colleges. Fire departments, by definition, are ineligible for the Law Enforcement Support Program.

C. The State will:

- Establish and implement the LESO Program eligibility criteria in accordance with 10 U.S.C. § 2576a, DLA Instructions and Manuals regarding the LESO Program, and this SPO.
- 2) Receive and process applications for participation from eligible LEAs within their state.
- 3) Collect originating agency identifier code for all new, reactivation (whether voluntary separation or termination), and otherwise suspicious applications. Originating agency identifier will be coordinated with DLA Office of the Inspector General (OIG) for validation against the Federal Bureau of Investigation's National Crime Information Center database.
- 4) Ensure only authorized LEA applications for participation are submitted to the Program for approval. Applications are required by the LESO Standard Operating Procedures (SOP) to be submitted within 30 days of both the CLEO's and the State's/Territory's approved signature and date.
- 5) Validate the authenticity of the LEAs within their State/Territory that are applying for participation. If the State/Territory forwards an unauthorized participant application, this may result in a formal suspension of the State/Territory.
- 6) Determine the qualifications of a full-time law enforcement officer.
- 7) Have sole discretion to disapprove LEA applications on behalf of the Governor of their State/Territory. The LESO should be notified of any applications disapproved at the State/Territory level. The State/Territory will only forward and recommend/certify LEAs to the LESO that are government agencies whose primary function is the enforcement of applicable Federal, State/Territory, and local laws and whose compensated officers have the powers of arrest and apprehension. The LESO retains final approval/disapproval authority for all LEA applications forwarded by the States/Territories.
- 8) Ensure LEAs enrolled in the Program update the LEA's account information annually, or as needed. This may require the LEA to submit an updated application. Updated applications are required to be submitted for, but are not limited to, the following reasons: a change in CLEO, the addition or removal of a screener, and/or a change in the LEA's address or contact information.
- 9) Provide a comprehensive overview of the Program to all LEAs once they are approved for enrollment. This comprehensive overview will be done within 30 days of an LEA

receiving the LESO's approval to participate.

- 10) Ensure that screeners of property are employees of the LEA. A screener may only screen property for two Law Enforcement Agencies. Contractors may not conduct screening on behalf of the LEA.
- 11) Ensure at least one person per LEA maintains access to the Federal Excess Property Management Information System (FEPMIS), or current property accounting system. Account holders will be employees of the LEA.

V. ANNUAL INVENTORY REQUIREMENTS

- A. Per the DLA Instructions and Manuals regarding the LESO Program and this SPO, each State/Territory is required to conduct an annual physical inventory certification of all property on the inventory.

 Annual inventories start on July 1 of each year and end August 31 of each year.
 - 1) DEMIL "A" and "Q6" property records will not be closed during the annual inventory.

B. The State will:

- Receive and validate incoming certified inventories and reconcile inventories from the LEAs.
- 2) Ensure LEAs validate and provide serial numbers and photos identified during the annual inventory process for inclusion in the LESO property accounting system for all aircraft, armored vehicles, small arms and other unique items, as required.
- 3) Suspend a LEA as a result of the LEA's failure to properly submit certified inventories, according to the aforementioned requirements.

C. The LEA will:

- Complete and certify the annual physical inventory as required for continued participation in the program.
- 2) Adhere to additional annual certification requirements as identified by the LESO. All inventories and certification statements will be maintained on file indefinitely.
 - a) The State requires each LEA to submit certified inventories for their agency by August 31 of each year. Inventory certification in FEPMIS will begin July 1 of each year. This gives the LEA two (2) months to physically inventory DLA LES() Program property in their possession and submit their certified inventories to their State Coordinator.
 - b) In addition to the certified inventories, the LESO requires photographs for all High-profile commodities identified as aircraft, armored vehicles, small arms, and other unique items as required, received through the Program.

- i. The LESO requires a side and data plate photo for aircraft and vehicles that are serial number controlled, received through the Program.
- ii. The LESO requires serial number photos for each small arm received through the Program.
- c) LEAs that fail to submit the certified annual inventory by August 31 may be suspended from operations within the Program. When a LEA is suspended, a Corrective Action Plan (CAP) will need to be submitted to the State and LESO identifying all actions taken to correct the deficiencies. Further failure to submit the certified annual inventory may result in a LEA's termination.
- 3) Be aware that High-profile commodities (aircraft, armored vehicles and small arms) and other property may be subject to additional controls.
- 4) Ensure that an approved current SPO is uploaded in FEPMIS.

VI. PROGRAM COMPLIANCE REVIEWS

- A. The LESO conducts a PCR for each State/Territory that is enrolled in the LESO Program every two (2) years. The Program reserves the right to conduct no notice PCRs, or require an annual review, or similar inspection, on a more frequent basis for any State/Territory. LESO PCRs are performed in order to ensure that State Coordinators, SPOCs, and all LEAs within a State/Territory are compliant with the terms and conditions of the LESO Program as required by 10 USC § 2576a, DLA Instruction and Manuals regarding the LESO Program, and this SPO.
 - If a State/Territory and/or LEA fails a PCR, the LESO will immediately suspend their
 operations and will subsequently issue corrective actions (with suspense dates) to the
 State Coordinator, which will identify what is needed to rectify the identified
 deficiencies within his/her State/Territory.
 - If a State/Territory and/or LEA fails to correct identified deficiencies by the given suspense dates, the LESO will move to terminate the Program operations within the State/Territory and/or LEA.
 - 3) States/Territories and/or LEAs which fail a program compliance review will be suspended for a minimum of 60 days and will not be reinstated until DLA conducts a re-inspection on the State/Territory and the State/Territory and/or LEA successfully passes the inspection.
 - 4) During a LESO PCR, it is the Program's intent to physically inventory 100% of property selected for review at each LEA. The use of ECRs in lieu of physical inspection is discouraged during PCRs.

B. The State/Territory will:

1) Support the LESO PCR process by:

- a) Coordinating and forwarding completed PCR daily events schedule to the selected LEAs to be reviewed.
- b) Contacting LEAs selected for review via phone and email to ensure they are aware of the PCR schedule and prepared for review.
- c) Receiving inventory selections from the LESO and forwarding them to the selected LEAs.
- d) Ensuring the LEA Points of Contact (POCs) gather the selected items in a central location to ensure the LESO can efficiently inventory the items.
- e) Providing additional assistance to the LESO as required, prior to, during, and upon completion of the PCR.
- 2) Conduct internal PCRs of LEAs participating in the Program in order to ensure accountability, program compliance, program eligibility and validate annual inventory submissions are accurate. The State/Territory will ensure an internal PCR of at least 5% of LEAs that have a property book from the LESO Program within his/her State/Territory is completed annually. Results of internal PCRs will be kept on file at the State Coordinator's Office.
 - a) The internal PCR will include, at minimum:
 - A review of the SPO signed by both parties, ensuring that the SPO is uploaded into the Station Management Utility within FEPMIS.
 - ii. A review of the LEA's application/screener letter.
 - iii. A physical inventory of DLA LESO Program property selected for review at each LEA.
 - iv. A specific review of each selected LEA's files for the following: DD Form 1348-1A for each item currently on inventory, small arms documentation, transfer documents, turn-in documents, inventory adjustment documents, exception to policy letters (if any), approved cannibalization requests (if any), or other pertinent documentation as required.
 - v. Review and confirm authenticity and eligibility of the LEA.
 - b) For uniformity purposes, the State/Territory will utilize a PCR checklist provided by the LESO, or equivalent.
 - c) In cases that require a repossession or turn-in of property, the State/Territory and/or LEA will bear all expenses related to the repossession and/or turnin/transfer of DLA LESO Program property to the appropriate DLA Disposition Services site.

VII. REPORTING REQUIREMENTS FOR LOST, STOLEN, OR DESTROYED DLA LESO PROGRAM PROPERTY

- A. All property Lost, Stolen or Destroyed (LSD), carried on a LEAs current inventory, must be reported to the LESO.
 - 1) LSD controlled property must be reported to the LESO within 24 hours. The LEA may be required to provide the following:
 - a) A comprehensive police report
 - b) A National Crime Information Center (NCIC) report/entry
 - 2) The State/Territory will provide the contact information for the Civilian Governing Body over the LEA involved, to include: Title, Name, Email and mailing address.
 - 3) LSD property with a DEMIL Code of "A" and "Q6" must be reported to the LESO within seven days.
 - 4) All LEAs participating in the program will agree to cooperate with investigations into LSD by the DLA OIG.
 - 5) A DD 200 Form, Financial Liability Investigation for Property Loss (FLIPL) will be required to be submitted to the LESO for all unaccounted for property.
- B. LESO may grant extensions to the reporting requirements listed above on a case-by-case basis.

VIII. AIRCRAFT AND SMALL ARMS

- A. All aircraft are considered controlled property, regardless of DEMIL Code. The SPO will ensure that all LEAs and all subsequent users are aware of, and agree to provide, all required controls and documentation in accordance with applicable laws and regulations for these items.
- B. LEAs no longer requiring small arms issued through the LESO Program will request authorization to transfer or turn-in small arms. Transfers and turn-ins will be forwarded and endorsed by the State/Territory, and approved by the LESO. Small arms will not physically move until the LESO provides official notification that the approval process is complete.

When returning small arms to Anniston Army Depot, LEAs are required to:

- 1) Provide the 1348-1A turn in document that has been approved through the LESO.
- 2) Provide an appointment letter signed by the CLEO, or their designee, appointing the certifier and verifier to that position (found on the LESO website).
- 3) Provide the inert certificate that has been signed by a qualified certifier and verifier.

- 4) Insert a flag safety or chamber flag into the chamber for visual verification that the small arm is clear of ammunition.
- 5) The aforementioned documentation will be placed in a packing slip affixed to the outside of the shipping container. A duplicate set of documents will be placed inside the shipping container.
- C. Small arms that are issued must have a documented chain of custody, with the chain of custody including a signature of the receiving officer indicating that he/she has received the appropriate small arm(s) with the correct, specified serial number(s). Small arms that are issued to an officer will be issued utilizing an Equipment Custody Receipt; this Custody Receipt obtains the signature of the officer/deputy responsible for the small arm.
- D. Modifications to small arms are authorized. All parts are to be retained and accounted for in a secured location under the original serial number for the small arm until final disposal. If the modified small arm is transferred to another LEA, all parts must accompany the small arm to the receiving LEA.
- E. Weapon Accountability. Law enforcement agencies that have multiple instances of a missing, lost, or stolen LESO Program small arm within a five year window will be assessed by DLA Disposition Services to determine if a systemic problem exists.
 - 1) First Instance of Loss/theft: Will result in a 60 day minimum suspension.
 - 2) Second Instance of Loss/theft: Will result in a 180 day minimum suspension.
 - 3) Third Instance of Loss/theft: Will result in a 240 day minimum suspension. DLA Disposition Services will submit a formal assessment presenting all the facts of the instances of loss, relevant data, and evidence as to whether a systemic problem exists to DLA J34 for review and coordination. DLA Disposition Services will recommend potential disciplinary actions which could include recalling the agency's loaned small arms or termination from the Program.
- F. Aircraft and small arms will not be obtained by any authorized participant for the purpose of sale, lease, loan, personal use, rent, exchange, barter, transfer, or to secure a loan and will be returned to the LESO at the end of their useful life.

IX. RECORDS MANAGEMENT

- A. The LESO, State Coordinator, and LEAs enrolled in the LESO Program must maintain all records in accordance with the DLA Records Schedule. Records for property acquired through the LESO Program have retention controls based on the DEMIL Codes. All documents concerning property record will be retained.
 - Property records for items with DEMIL Codes of "A" and "Q6" will be retained for two
 calendar years from the date the property is removed from the LEA's property book
 before being destroyed.

- Property records for controlled property will be retained for five calendar years from the date the property is removed from the LEA's property book before being destroyed.
- 3) Environmental Property records will be retained for 50 years, regardless of DEMIL Code (Chemicals, Batteries, Hazardous Material/Hazardous Waste).
- 4) LESO Program files will be segregated from all other records.
- 5) All property records will be filed, retained, and destroyed in accordance with DLA Records Schedule. These records include, but are not limited to, the following: DD Form 1348-1A for approved requests for transfers, turn-ins, requisitions, and any other pertinent documentation and/or records associated with the LESO Program (e.g., approved Bureau of Alcohol, Tobacco, Firearms and Explosives (BATFE) Forms 10 and 5, Certificate of Aircraft Registration (AC Form 8050-3), Aircraft Registration Application (AC 8050-1).

X. LESO PROGRAM ANNUAL TRAINING

- A. 10 U.S.C. § 280 provides that the Secretary of Defense, in cooperation with the U.S. Attorney General, will conduct an annual briefing of law enforcement personnel of each State/Territory (including law enforcement personnel of the political subdivisions of each State/Territory). The briefing will include information on training, technical support, equipment, and facilities that are available to civilian law enforcement personnel from the Department of Defense.
- B. The State will organize and conduct training pertaining to information, equipment, technical support and training available to LEAs via the LESO Program.
- C. The State/Territory will ensure at least one representative (such as the State Coordinator or SPOC) attend the annual training that LESO conducts.

XI. PROPERTY ALLOCATION

A. The State Will:

- I) Upon receipt of a valid LEA request for property through the DLA Disposition Services RTD Website, give a preference to those requisitions indicating that the transferred property will be used in the counter-drug/counter-terrorism or border security activities of the recipient agency. Additionally, to the greatest extent possible, the State will ensure fair and equitable distribution of property based on current LEA inventory and LEA justifications for property.
- 2) The State and the LESO reserves the right to determine and/or adjust allocation limits. Generally, no more than one of any item per officer will be allocated. Quantity exceptions may be granted on a case-by-case basis by the LESO based on the justification provided by the LEA. Currently, the following allocation limits apply:
 - a) Small Arms; one of each type for every qualified officer, full-time/part-time;

- b) HMMWVs/Up-Armored HMMWVs: one vehicle for every three officers;
- c) MRAPs/Armored Vehicles: two vehicles per LEA;
- d) Robots: one of each type for every 25 officers
- Additional justification may be required for small arms and armored vehicles. The LESO
 reserves final authority on determining the approval and/or disapproval for requests of
 specific types and quantities of excess DoD property.
- Access the DLA Disposition Services RTD Website at a minimum of once daily (Monday -Friday) to review/process LEAs' requests for excess DoD property.

B. The LEA will:

- Ensure an appropriate justification is submitted when requesting excess DoD property via the DLA Disposition Services RTD Website.
- 2) Access the Texas LESO website for timely and accurate guidance, information, and links concerning the LESO Program and ensure that all relevant information is reviewed.
- 3) When requesting property for counter-drug/counter-terrorism or border security activities, provide a justification that specifies that the property will be used for such activities.
- 4) Maintain access to FEPMIS to ensure the LEA is properly maintaining their property books, to include, but not limited to, transfers, turn-ins, and disposal requests.
 - a) FEPMIS account holders must be employees of the LEA.

XII. PROGRAM SUSPENSION & TERMINATION

- A. The State/Territory/LEA is required to abide by the terms and conditions of the DLA MOA and SPO in order to maintain active status.
- B. If a State Coordinator or LEA fails to comply with any terms of the DLA MOA, Federal statute or regulation, SPO, or a State MOA, the State and/or LEA may be placed on restricted status, suspended, and/or terminated from the Program. All suspension or termination notifications will be in writing and will identify remedial measures required for reinstatement, if applicable.
 - Suspension: A specified period of time in which an entire State/Territory or identified LEA(s) is prohibited from requesting and receiving additional property through the Program. Additional requirements for remedial action may also be placed on suspended activities, to include return of all or specifically identified controlled property. Suspensions will be for a minimum of 60 days.
 - 2) Termination: Removal of a LEA or State from participating in the Program. The State Coordinator and/or identified LEAs will transfer or turn-in all controlled property previously received through the Law Enforcement Support Program at the expense of

the State and/or the LEAs.

3) Restricted Status: A specified period of time in which a State/Territory or LEA is restricted from receiving an item or commodity due to isolated issues with the identified commodity. Restricted status may also include restricting an agency from all controlled property. Restricted status is commonly used for agencies that have active consent decrees from the Department of Justice.

C. The State will:

- Suspend LEAs for a minimum of 60 days in all situations relating to the suspected or actual abuse of DLA LESO Program property or requirements and/or repeated failure to meet the terms and conditions of this SPO. Suspension may lead to termination.
- Coordinate with the LESO, who will have final discretion on reinstatement requests. Reinstatement to full participation from a suspension and/or termination is not automatic.
- Issue corrective action guidance in coordination with LESO and the LEA with suspense dates to rectify issues and/or discrepancies that caused suspension and/or termination.
- 4) Require the LEA to submit results regarding all completed police investigations and/or reports regarding LSD DLA LESO Program property to include the LEA's CAP.
- 5) Suspend or terminate a LEA from the LESO Program if a LEA fails to comply with any terms of the SPO, the DLA Instruction and Manuals regarding the LESO Program, any Federal statute or regulation, or this State Plan of Operation.
- 6) In the event of a LEA termination, make every attempt to transfer the DLA LESO Program property of the terminated LEA to an authorized State/Territory or LEA, as applicable, prior to requesting a turn-in of the property to the appropriate DLA Disposition Services location.
 - a) In cases relating to an LEA termination, the LEA will have 90 days to complete the transfer or turn-in of all DLA LESO Program property in their possession.
- 7) Notify the LESO and initiate an investigation into any questionable activity or action involving DLA LESO Program property issued to an LEA that comes to the attention of the State/Territory, and is otherwise within the authority of the Governor/State/Territory to investigate. Upon conclusion of any such investigation, take appropriate action and/or make appropriate recommendations on suspension or termination of the LEA to the LESO. States/Territories, acting on behalf of their Governor, may revoke or terminate their concurrence for LEA participation in the LESO Program at any time and for any reason.
- 8) Request that the LESO suspend or terminate a LEA from the LESO Program if a LEA fails to comply with any term of this SPO, the DLA Instructions and Manuals regarding the LESO Program, any Federal statute or regulation, or the SPO.

- 9) Implement State level LEA suspensions and notify the LESO if a LEA fails to comply with any term of this SPO, the DLA Instructions and Manuals regarding the LESO Program, any Federal statute or regulation, or the SPO.
- 10) Initiate corrective action to rectify suspensions and/or terminations placed upon the State for failure to meet the terms and conditions of the LESO Program.
- 11) Make contact (until resolved) with suspended LEA(s) within his/her State to ensure corrective actions are rectified by the timeframe provided by the LESO.
- 12) Require the LEAs to complete and submit results regarding all completed police investigations and/or reports regarding LEA DLA LESO Program property. The State/Territory must submit all documentation to the LESO upon receipt.
- 13) Provide documentation to the LESO when actionable items are rectified for the State and/or LEA(s).
- 14) Provide a written request to the LESO for reinstatement of an LEA via the State Coordinator or SPOC(s) for full participation status at the conclusion of a suspension period.
- 15) Provide a written request to the LESO for reinstatement of the State via the Governor for full participation status at the conclusion of a suspension period.

D. The LEA will:

- 1) In the event of the LEA termination, make every attempt to transfer the DLA LESO Program property to an authorized participating LEA, as applicable, prior to requesting a turn-in of the property to the approved DLA Disposition Services location.
 - a) In cases of a State termination, the State will have 120 days to complete the transfer or turn-in of all DLA LESO Program property in their State.
 - b) In cases relating to an LEA termination, the LEA will have 90 days to complete the transfer or turn-in of all DLA LESO Program property in their possession.

XIII. AMMUNTION

- A. DLA in support of the United States Army will aid in allocating ammunition to LEAs.
 - U.S. Army will issue approved transfers directly to the LEA. LEAs are responsible for funding all costs associated with the packing and shipping of ammunition and will make reimbursements directly to the U.S. Army.
 - 2) All ammunition obtained via the Law Enforcement Support Program will be for training purposes only. At the time of request, LEAs will certify in writing that the ammunition will

be used for training purposes only. Ammunition will not be obtained for the purpose of sale, lease, loan, personal use, rent, exchange, barter, transfer, or to secure a loan. Ammunition obtained through the Program will not be sold.

- 3) Ammunition will be treated as a consumable item and not tracked in any DLA inventory system or inspected during compliance reviews.
- 4) DLA Disposition Services will track and preserve necessary records of ammunition transferred to a LEA and will post all agency requests, approvals, and denials on the public web-page.

XIV. COSTS & FEES

All costs associated with the transportation, turn-in, transfer, repair, maintenance, insurance, disposal, repossession or other expenses related to property obtained through the LESO Program are the sole responsibility of the LEA. In the event a LEA is dissolved or disbanded and no civilian governing body exists, the State Coordinator's office will, on a case-by-case basis, coordinate the transfer or turn-in of all assigned property.

XV. NOTICES

Any notices, communications, or correspondence related to this agreement will be provided by E-mail, the United States Postal Service, express service, or facsimile to the appropriate DLA office. The LESO may, from time to time, make unilateral modifications or amendments to the provisions of this SPO. Notice of these changes will be provided to State Coordinators in writing. Unless State Coordinators take immediate action to terminate this SPO in accordance with Section XVIII, such modifications or amendments will become binding. In such cases, reasonable opportunity will, insofar as practicable, be afforded the State Coordinator to conform changes affecting their operations.

XVI. ANTI-DISCRIMINATION

- A. By signing this SPO, or accepting excess DOD personal property under this SPO, the State pledges that it and each LEA agrees to comply with applicable provisions of the following national policies prohibiting discrimination:
 - 1) On the basis of race, color, or national origin, in Title VI of the Civil Rights Act of 1964 (42 U.S.C. 2000d et seq.) as implemented by DOD regulations 32 C.F.R. Pt. 195.
 - On the basis of age, in the Age Discrimination Act of 1975 (42 USC 6101, et seq) as implemented by Department of Health and Human Services regulations in 45 C.F.R. Pt. 90.
 - 3) On the basis of handicap, in Section 504 of the Rehabilitation Act of 1973, P.L. 93-112, as amended by the Rehabilitation Act Amendments of 1974, P.L. 93-516 (29 U.S.C. 794), as implemented by Department of Justice regulations in 28 C.F.R. Pt. 41 and DOD regulations at 32 C.F.R. Pt. 56.
- B. These elements are considered the minimum essential ingredients for establishment of a satisfactory

Version; July 2018

business agreement between the State and the DOD.

XVII. INDEMNIFICATION CLAUSE

- A. The State/LEA is required to maintain adequate liability insurance to cover damages or injuries to persons or property relating to the use of property issued under the LESO Program. Self-insurance by the State/LEA is considered acceptable. The U.S. Government assumes no liability for damages or injuries to any person(s) or property arising from the use of property issued under the LESO Program. It is recognized that State and local law generally limit or preclude State Coordinators/LEAs from agreeing to open ended indemnity provisions. However, to the extent permitted by State and local laws, the State/LEA will indemnify and hold the U.S. Government harmless from any and all actions, claims, debts, demands, judgments, liabilities, cost, and attorney's fees arising out of, claimed on account of, or in any manner predicated upon loss of, or damage to property and injuries, illness or disabilities to, or death of any and all persons whatsoever, including members of the general public, or to the property of any legal or political entity including states, local and interstate bodies, in any manner caused by or contributed to by the State/LEA, its agents, servants, employees, or any person subject to its control while the property is in the possession of, used by, or subject to the control of the State/LEA, its agents, servants, or employees after the property has been removed from U.S. Government control.
- B. LEAs are not required to maintain insurance on controlled property, aircraft or other items with special handling requirements that remain titled to DoD. However, LEAs must be advised that if they elect to carry insurance and the insured property is on the LESO inventory at the time of loss or damage, the recipient must submit a check made payable to DLA for any insurance proceeds received in excess of their actual costs of acquiring and rehabilitating the property prior to its loss, damage, or destruction.

XVIII. TERMINATION

- A. This SPO may be terminated by either party, provided the other party receives 30 days' notice, in writing, or as otherwise stipulated by Public Law.
- B. The undersigned State Coordinator, CLEO and Civilian Governing Body official hereby agree to comply with all provisions set forth herein and acknowledge that any violation of the terms and conditions of this SPO maybe grounds for immediate termination and possible legal consequences, to include pursuit of criminal prosecution if so warranted.

XIX. The authorized signatories of the parties have executed this agreement as of the last date written below.

John Ellen	
Type / Print Chief Law Enforcement Official (Specify title: Chief, Sheriff, Constable, Con	
Chief Law Enforcement Official Signature	06-03-2020 Date (MM/DD/YYYY)
Type/Print Civilian Governing Body Official (Specify title: Mayor, City Mgr, County Judg	re, Ruben Becerra
Civilian Governing Body Official Signature	Date (MM/DD/YYYY)
Mike Lesko Type / Print State Coordinator Name	
State Coordinator Signature	Date (MM/DD/YYYY)

TEXAS DEPARTMENT OF PUBLIC SAFETY

5805 N LAMAR BLVD • BOX 4087 • AUSTIN, TEXAS 78773-0001 512/424-2000

www.dps.texas.gov





Date: 06-03-2020

MEMORANDUM FOR TEXAS LAW ENFORCEMENT SUPPORT OFFICE (LESO) PROGRAM PARTICIPANTS

SUBJECT: State Plan of Operation (SPO) Dated July 2018, LESO Program changes:

This memorandum amends the Law Enforcement Agency's (LEA) responsibilities within the existing SPO between the State of Texas and the

Hays County Constable's Office

This addendum establishes the understanding regarding the requirement of two levels of security and financial liability for negligent lost/stolen/destroyed small arms.

- a. LESO small arms not carried on an officer's person or in the officer's immediate physical vicinity will be secured using two levels of security. Two levels of security means two distinct lockable barriers, each specifically designed to render a weapon inaccessible and unusable to unauthorized persons. Lockable barriers meeting this description may be either manual or electronic.
- b. DLA OIG investigations may be initiated when small arms are improperly disposed of or becomes lost, stolen or otherwise destroyed while maintained in the program inventory. Law Enforcement Agencies may be required to reimburse DLA the fair market value of the small arm when negligence or willful conduct is confirmed at the conclusion of the Financial Liability Investigation of Property Loss (FLIPL) investigation. Reimbursement will be within sixty (60) days of the completion of the FLIPL investigation.
 - (1) Title will never transfer to the recipient regardless of the status of the small arm.
- (2) Payments due to DLA Disposition Services, based upon the findings of the FLIPL investigation, may be paid by one of the following three methods:
 - (a) Credit card payments via pay.gov
 - (b) Cashier/business checks
 - (c) Wire transfers

EQUAL OPPORTUNITY EMPLOYER
COURTESY • SERVICE • PROTECTION

The provision on two levels of security for small arms is effective June 9, 2020. Any request for an extension must be submitted before that date. The provision on financial liability for negligent or willful loss of small arms that are improperly disposed of or become lost, stolen or otherwise destroyed while maintained in the program inventory, applies to all small arms accounted for on an agency's LESO Program property book on the date this addendum is signed. This addendum to the State Plan of Operation must be signed by the current Chief Law Enforcement Official (CLEO) or designee of each LEA by June 9, 2020. Failure to sign by this date will require that all weapons be returned.

The aforementioned changes to the State Plan of Operation (SPO) are acknowledged and accepted by the following individuals:

CLEO Name (Print): John Ellen
CLEO Signature:
Date: 06-03-2020
CGB Name (Print): Ruben Becerra
CGB Signature:
Date:
State Coordinator (Print): MIKE LESKO
State Coordinator Signature:
Date:



DEFENSE LOGISTICS AGENCY DISPOSITION SERVICES 74 WASHINGTON AVENUE NORTH BATTLE CREEK, MICHIGAN 49037-3092

Law Enforcement Support Office (LESO) Application for Participation / Authorized Screeners Letter

* Indicates Required Fields

(This form is for State/Local Law Enforcement Agencies only)

Orig	ION 1:			
	inating Agency Identifier (ORI) Number (if applic	able) TX1050600		
*A	gency Name: Hays County Constable's	Office, Precinct 5		
*A	gency Physical Address: 500 Jack C. Hays	Trail	*City	Buda
*1	CIC P.O. Box or address (if different than above i	.e. Terminal Location): NA		
	*Phone #: 512-295	5-3030 Fax #: 5	512-295-4213	
	*State: TX	john.ellen@∞.	hays.tx.us	Note: Email is needed for automated system notifications.
	ncy MUST have at least 1 full-time officer to parti		e the number of compensa	ted officers with arrest and
ppi	ehension authority. Part-time field <u>MUST</u> be fille		Part-time:	
		run-time.	rait-time.	
	Canatable	loba	E	lon
	Constable	John		len
1	*Official Title / Rank	*First Na		*Last Name
	john.ellen@co.hays.tx.us		512-295-3030	
	*Email		*Phone Number	POC (Aircraft/Small Arms/Vehicle)
	*Email Deputy Constable	Cody		POC (Aircraft/Small Arms/Vehicle)
		Cody *First Na	Fe	
2	Deputy Constable		Fe	eagan
2	Deputy Constable *Official Title / Rank		me Fe	eagan
2	Deputy Constable *official Title / Rank cody.feagan@co.hays.tx.us		The me 512-295-3030 *Phone Number	eagan *Last Name
	Deputy Constable *official Title / Rank cody.feagan@co.hays.tx.us *Email	*First Na	F6 me 512-295-3030 *Phone Number	*Last Name POC (Aircraft/Small Arms/Vehicle)
	Deputy Constable *official Title / Rank cody.feagan@co.hays.tx.us *Email Deputy Constable	*First Na Allen *First Na	F6 me 512-295-3030 *Phone Number	*Last Name *Last Name POC (Aircraft/Small Arms/Vehicle) ridges
2	Deputy Constable *official Title / Rank cody.feagan@co.hays.tx.us *Email Deputy Constable *Official Title / Rank	*First Na Allen *First Na	*Phone Number	*Last Name *Last Name POC (Aircraft/Small Arms/Vehicle) ridges
	Deputy Constable *official Title / Rank cody.feagan@co.hays.tx.us *Email Deputy Constable *Official Title / Rank allen.bridges@co.hays.tx.us	*First Na Allen *First Na	Feme 512-295-3030 *Phone Number BI me 512-295-3030	POC (Aircraft/Small Arms/Vehicle) ridges - *Last Name
	Deputy Constable *official Title / Rank cody.feagan@co.hays.tx.us *Email Deputy Constable *Official Title / Rank allen.bridges@co.hays.tx.us	*First Na Allen *First Na	#Phone Number 512-295-3030	POC (Aircraft/Small Arms/Vehicle) ridges - *Last Name
3	Deputy Constable *official Title / Rank cody.feagan@co.hays.tx.us *Email Deputy Constable *Official Title / Rank allen.bridges@co.hays.tx.us *Email	*First Na Allen *First Na	#Phone Number 512-295-3030	POC (Aircraft/Small Arms/Vehicle) ridges - *Last Name POC (Aircraft/Small Arms/Vehicle)

SECTION 2:			
	RESERVED FOR LAW ENFORCE	MENT AGENCY USE ONLY	
Law Enforcement Agency/Activity - The applicable Federal, State and Local laws			
contained in this application	the following information changes: 1. C	nat I must provide my State Coord	above. I certify that all information inator an application to update my agency EO) changes, 2. Agency physical address
✓ I am signing th	is document as the CLEO of this law enf	forcement agency.	
If checked, ple	osition or as Acting/Interim, I am autho ase provide current department policy ing that official position.		
By signing this application, I certify that authorization of the relevant local goven appropriate use of controlled property, auditing and accountability policies; an appropriate use of controlled property, statement may result in judicial actions	erning body or authority, that my agen the supervision of such use, and the e od that it provides annual training to re I certify under penalty of perjury that	cy has adopted publically availab valuation of the effectiveness of s elevant personnel on the mainten	ole protocols for the such use, including ance, sustainment, and
Constable	John Ellen		
*TITLE		NAME: FIRST & LAST	*SIGNATURE
	@co.hays.tx.us		06-03-2020
joini.ener	*EMAIL		*DATE
Agency/Activity" as de	RESERVED FOR STATE COORD tate Point of Contact it has been detern escribed in section 2. I certify that all info	nined that the agency meets the d	

SECTION 4:	TED NAME FIRST & LAST	*SIGNATURE	*DATE
	RESERVED FOR L	ESO USE ONLY	
NOTICE FOR DLA DISPOSITION SERVICES accordance with DOD 4160.21-M, Volume individuals identified in Section 1 of this force of the supersedes all previously is authorized LESO signatory. Only two individuals approved for transfer.	e 3, Enclosure 5, Section 3 (k). In accorda orm to screen excess property at your fa ssued screener letters for this Law Enfor	nce with the aforementioned refer cilities as authorized participants in cement Agency/Activity and is valid	ence, the LESO Program authorizes the the LESO Program. This authorized
*This agency is authorized to screen item	s via the LESO Program under authorized	d Agency DODAAC:	_
LESO Authorized Signatory:		*Screener letter is valid of	one year from this date:
	*SIGNATURE	a new screener letter (L	r letter has expired, agency can request ESO AUTHORIZATION SCREENER only through their SC/SPOC.
LESO Notes:			

AGENDA ITEM REQUEST FORM

Hays County Commissioners Court

Tuesdays at 9:00 AM

Request forms are due in Microsoft Word Format via email by 2:00 p.m. on Wednesday.

AGENDA ITEM

Authorize payment of \$890.00 to Interstate Towing and Recovery from the Sheriff's Office Criminal Investigations Division where no purchase order was in place as per County Policy.

ITEM TYPE	M	EETING DATE		AMOUN	IT REQUIRED
CONSENT	J	une 30, 2020		\$	890.00
LINE ITEM NUMBER 001-618-00.5362					
AUDITOR COMMENTS:	AU	DITOR USE ONLY			
PURCHASING GUIDELINES FOLLOWED:	NO	AUDITOR RE	VIEW:	MARISOL VII	LARREAL-ALONZO
REQUESTED BY			s	PONSOR	CO-SPONSOR
Sheriff Gary Cutle	r		IN	IGALSBE	N/A
SUMMARY On 5-28-2020 the Sheriff's Office Crimina	ıl Investiga	ations Division regi	uested t	towing services	from Interstate Towing

On 5-28-2020 the Sheriff's Office Criminal Investigations Division requested towing services from Interstate Towing & Recovery of a Ford Econoline. The vehicle was towed to the S.O. for evidentiary purposes and a purchase order was not in place for the service. The S.O. is requesting approval of payment to the vendor, funding is available in the S.O. Criminal Investigation general ledger.

Attachment: Interstate Towing & Recovery Invoice

AGENDA ITEM REQUEST FORM

Hays County Commissioners Court Tuesdays at 9:00 AM

Request forms are due in Microsoft Word Format via email by 2:00 p.m. on Wednesday.

AGENDA ITEM

Authorize the execution of an Interlocal Agreement with Travis County for the FY 2021 Sheriff's Combined Auto Theft Task Force (SCATT) grant award.

ITEM TYPE	MEETING DATE	AMOUN	T REQUIRED
CONSENT	June 30, 2020		
LINE ITEM NUMBER			
001-618-99-005			
	AUDITOR USE ONLY		
AUDITOR COMMENTS:			
PURCHASING GUIDELINES FOLLOWED:	N/A AUDITOR RE V	VIEW: MARISOL VIL	LARREAL-ALONZO
REQUESTED BY		SPONSOR	CO-SPONSOR
Sheriff Gary Cutler		INGALSBE	N/A
SUMMARY			
The SCATTF is comprised of an 18-county activity. The Task Force works with police reduce auto theft and auto burglary.			

The renewal grant period is September 1, 2020 through August 31, 2021 and will reimburse the base salary associated with the officer assigned to these duties.

Attachment: Travis County ILA



ANTHONY JOHNSON Chief Deputy

SALLY HERNANDEZ

TRAVIS COUNTY SHERIFF

P.O. Box 1748 Austin, Texas 78767 (512) 854-9770 www.tcsheriff.org NELDA "SALLY" PENA Major - Corrections

WES PRIDDY Major - Administration & Support

CRAIG SMITH Major - Law Enforcement

June 11, 2020

Sheriff Gary Cutler Hays County 1307 Uhland Rd San Marcos, TX 78666-5686

Certified Mail Receipt: 7018 0360 0001 9024 0900

Dear Sheriff Cutler:

The Travis County Commissioners Court approved acceptance of the Sheriffs Combined Auto Theft Task Force's FY2021 Grant renewal on Tuesday, June 9, 2020 with the Motor Vehicle Crime Prevention Authority (MVCPA) for \$631,137; which will begin September 1.

Enclosed you will find:

- A copy of the FY2021 Grant Application, for your files;
- Two Interlocal Assistance Agreements, which needs to be signed by your County Judge and returned to me;
- Two District Attorney Contracts; which needs to be signed by either your District OR County Attorney and returned to me;
- The Non-Supplanting Certification, which needs to be signed by your County Auditor, and returned to me;
- A Cooperative Working Agreement; which needs to be signed by you and returned to me;
- An envelope so you can return all the signed documents to me directly

Please make a copy for your files of the Inter-Local, District Attorney contract and Cooperative Working Agreement before you return the originals to me; all originals must be returned to the MVCPA. The MVCPA requires that they have all agreements prior to expending grant funds so they need to be returned as soon as possible, but no later than August 14, 2020.

If you have any questions you can reach me at 512.854.6923 or via email at tracy.miller@traviscountytx.gov. Thank you very much for your cooperation, we look forward to having another successful grant year.

Sincerely,

Tracy J Miller, Senior Planner

Enclosures



Safety, Integrity, Tradition of Service

District Attorney Contract

WHEREAS, the	office of the	Crimi	nal
		Texas and the Sheriff's Combin ween the parties regulating th	
and monies (as defined by	v law) seized by th	e Task Force pursuant to the o	civil and criminal statutes
of the State of Texas; and			
WHEREAS, the pa	rties in this contra	ct are identified as the	Attorney of
Hays County, Texas (herea	after referred to as	the District Attorney) and the	Sheriff's Combined Auto
Theft Task Force, being th	at group organized	d pursuant to a grant by and th	rough the Motor Vehicle
Crime Prevention Authori	ty (hereinafter ref	erred to as the Task Force); an	ıd,
WHEREAS, the _		_ Attorney of Hays County,	Texas has the duty to
represent the State of Tex	as regarding forfe	itures of property pursuant to	various civil and criminal
statutes; and,			
WHEREAS, the T	ask Force has the	e duty to provide the law er	nforcement service with
particular emphasis on au			
NOW, THEREFOR	E, it is mutually ag	reed by and between the	Attorney
and the Task Force, as foll	ows:		
1. The	Attorney	shall diligently pursue all forfe	eiture actions which arise
from operations	initiated and inve	stigated by the	Attorney and the
Task Force, as foll			
a. Upon s	eizure of funds or	property by the Task Force und	der provisions of law, the
Task Forc	e shall provide for	the custody of the seized fun	ds or property until final
dispositio	n of the forfeiture	action.	
b. Upon	final disposition	of the Forfeiture action, all	
		f the Task Force shall be awar	
		to the Task Force under for	
		Application). Up to the grant	
		to the project in accordance	
	ndards, Subpart C	c, Section 25, Paragraph (g) (2). Any Program Income
(forfeiture, etc.)			

in excess of the total grant award amount may be retained by the grantee with MVCPA approval and must be used for purposes that further the objectives of the project.

(c) This agreement shall be in effect for the term of the Task Force grant awards dates, **September 1, 2020 to August 31, 2021**. It is Agreed and Noted.

Witness our hands on this day of , 2020.

Hays District / County Attorney	 Date
Will fool	4/8/2020
Grant Project Director, Task Force	Date

District Attorney Contract

WHEREAS, the	office of t	he	Criminal	
(District/County) Attorney are desirous of entering in				
and monies (as defined by	/ law) seized by	the Task Force pursuan	t to the civil and c	riminal statutes
of the State of Texas; and				
WHEREAS, the pa	rties in this con	tract are identified as th	ie	Attorney of
Hays County, Texas (herea	fter referred to	as the District Attorney) and the Sheriff's	Combined Auto
Theft Task Force, being th	at group organi	zed pursuant to a grant	by and through the	e Motor Vehicle
Crime Prevention Authori	ty (hereinafter	referred to as the Task F	orce); and,	
WHEREAS, the _		Attorney of Hays	County, Texas h	as the duty to
represent the State of Tex	as regarding fo	rfeitures of property pur	suant to various c	ivil and criminal
statutes; and,				
WHEREAS, the T	ask Force has	the duty to provide th	e law enforceme	nt service with
particular emphasis on au				di castilea silao
NOW TUEDEROD	- 111	The The		
and the Task Force, as foll		agreed by and between	the	Attorney
	* ald 800			
		ey shall diligently pursue		
from operations i Task Force, as foll		vestigated by the	At	torney and the
a. Upon se	eizure of funds	or property by the Task F	orce under provis	sions of law, the
Task Force		for the custody of the se		
		n of the Forfeiture ac	tion all funds ar	ad all property
		s of the Task Force shall		
2. All property ar	id funds award	ed to the Task Force u	nder forfeiture a	ction represent
Program Income (see MVCPA Gra	nt Application). Up to th	ie grant amount th	nese funds shall
be added to the	funds committe	ed to the project in acc	ordance with the	Uniform Grant
Management Star	ndards, Subpart	t C, Section 25, Paragra	iph (g) (2). Any Pi	rogram Income
(forfeiture, etc.)				

in excess of the total grant award amount may be retained by the grantee with MVCPA approval and must be used for purposes that further the objectives of the project.

(c) This agreement shall be in effect for the term of the Task Force grant awards dates, **September 1, 2020 to August 31, 2021**. It is Agreed and Noted.

Witness our hands on this	day of	, 2020.
Hays District / County Attorney		Date
Will fool		6/8/2020
Grant Project Director, Task Force	6.	Date

State of Texas

This Agreement is entered into by and between **Travis County**, a political subdivision of the State of Texas, and **Hays County**, a political subdivision of the State of Texas, pursuant to the Interlocal Cooperation Act, Texas Government Code, Chapter 791.

WITNESSETH

WHEREAS, Travis County and all participating Task Force agencies have the objective to file a collaborative grant application with the Motor Vehicle Crime Prevention Authority of the State of Texas (MVCPA) grant for funding in the amount of \$631,137, and,

WHEREAS, **Travis County** and **Hays County** have agreed to contribute to the total of \$28,713 in the matching funds if their MVCPA grant application is approved; and,

WHEREAS, the source of the funds would not normally be used for this purposes; and,

WHEREAS, Travis County and Hays County have the authority and it is in their best interests to join in the application to develop a regional or multi-jurisdictional MVCPA Task Force; and

WHEREAS, **Travis County** and **Hays County** agree to each accept the responsibility for their respective commitments and to adhere to all applicable federal, state and local laws or regulations, as well as grant rules and conditions.

NOW THEREFORE, IT IS HEREBY AGREED AS FOLLOWS:

ARTICLE I. PURPOSE

1.01 The purpose of this Agreement is to allow **Travis County** and **Hays County** to operate a multi-agency Task Force, operate as grantee and sub-grantee, file a collaborative grant application with the MVCPA of the State of Texas, which application is attached hereto as Exhibit "A" and made a part of hereof for all purposes.

ARTICLE II. TERM

2.01 The term of this Agreement is to commence on the execution by all parties to this Agreement and to the end: August 30, 2021.

ARTICLE III. CONSIDERATION

3.01 As consideration for this Agreement, **Travis County** and **Hays County** agree to contribute matching funds for the enhancement of the funded grant program in the amounts and methods as follows:

Item Description	Amount	Method (Cash Paid / In Lieu of / In Kind)
Investigator	\$74,736	Grant Cash paid to Hays County for salary
Investigator	\$28,713	Fringe paid by Hays County in lieu of match

ARTICLE IV. ALLOCATION OF FUNDS

4.01 The specific allocation of the **Travis County** and **Hays County** fund is set out in the attachments to this Agreement, marked as Exhibits "B" through "E" inclusive, and made a part hereof for all purposes.

ARTICLE V. EQUIPMENT

5.01 Upon termination of this Agreement, equipment including vehicles, hardware, and other non-expendable items will revert back to the applicant. The MCVPA of the State of Texas will be notified and inventory records will be updated.

ARTICLE VI. AMENDMENTS

6.01 This Agreement may be amended by the mutual agreement of the parties hereto in writing to be attached to and incorporated into this agreement.

ARTICLE VII. LEGAL CONSTRUCTION

7.01 In the event any one or more of the provisions contained in this Agreement shall be held to be invalid, illegal, or unenforceable in any respect such invalidity, illegality, or unenforceability shall not affect any other provision thereof and this Agreement shall be construed as if such invalid, illegal, or unenforceable provision had never been contained herein.

ARTICLE VIII. ENTIRE AGREEMENT

8.01 This Agreement supersedes any and all other agreements, either oral or in writing, between the parties hereto with respect to the subject matter hereof, and no other agreement, statement, or promise relating to the subject matter of this Agreement which is not contained herein shall be valid or binding upon all parties.

EXECUTED IN DUPLICATE ORIGINAL	S, EACH OF WHICH SHALL HAVE THE FULL	FORCE AND EFFECT OF AN
ORIGINAL, ON THIS	DAY OF	, 2020.
Samuel T. Broc	90	
Travis County Judge	Havs County Iu	dge

State of Texas

This Agreement is entered into by and between **Travis County**, a political subdivision of the State of Texas, and **Hays County**, a political subdivision of the State of Texas, pursuant to the Interlocal Cooperation Act, Texas Government Code, Chapter 791.

WITNESSETH

WHEREAS, Travis County and all participating Task Force agencies have the objective to file a collaborative grant application with the Motor Vehicle Crime Prevention Authority of the State of Texas (MVCPA) grant for funding in the amount of \$631,137, and,

WHEREAS, Travis County and Hays County have agreed to contribute to the total of \$28,713 in the matching funds if their MVCPA grant application is approved; and,

WHEREAS, the source of the funds would not normally be used for this purposes; and,

WHEREAS, **Travis County** and **Hays County** have the authority and it is in their best interests to join in the application to develop a regional or multi-jurisdictional MVCPA Task Force; and

WHEREAS, **Travis County** and **Hays County** agree to each accept the responsibility for their respective commitments and to adhere to all applicable federal, state and local laws or regulations, as well as grant rules and conditions.

NOW THEREFORE, IT IS HEREBY AGREED AS FOLLOWS:

ARTICLE I. PURPOSE

1.01 The purpose of this Agreement is to allow **Travis County** and **Hays County** to operate a multi-agency Task Force, operate as grantee and sub-grantee, file a collaborative grant application with the MVCPA of the State of Texas, which application is attached hereto as Exhibit "A" and made a part of hereof for all purposes.

ARTICLE II. TERM

2.01 The term of this Agreement is to commence on the execution by all parties to this Agreement and to the end: August 30, 2021.

ARTICLE III. CONSIDERATION

3.01 As consideration for this Agreement, **Travis County** and **Hays County** agree to contribute matching funds for the enhancement of the funded grant program in the amounts and methods as follows:

Item Description	Amount	Method (Cash Paid / In Lieu of / In Kind)
Investigator	\$74,736	Grant Cash paid to Hays County for salary
Investigator	\$28,713	Fringe paid by Hays County in lieu of match

ARTICLE IV. ALLOCATION OF FUNDS

4.01 The specific allocation of the **Travis County** and **Hays County** fund is set out in the attachments to this Agreement, marked as Exhibits "B" through "E" inclusive, and made a part hereof for all purposes.

ARTICLE V. EQUIPMENT

5.01 Upon termination of this Agreement, equipment including vehicles, hardware, and other non-expendable items will revert back to the applicant. The MCVPA of the State of Texas will be notified and inventory records will be updated.

ARTICLE VI. AMENDMENTS

6.01 This Agreement may be amended by the mutual agreement of the parties hereto in writing to be attached to and incorporated into this agreement.

ARTICLE VII. LEGAL CONSTRUCTION

7.01 In the event any one or more of the provisions contained in this Agreement shall be held to be invalid, illegal, or unenforceable in any respect such invalidity, illegality, or unenforceability shall not affect any other provision thereof and this Agreement shall be construed as if such invalid, illegal, or unenforceable provision had never been contained herein.

ARTICLE VIII. ENTIRE AGREEMENT

8.01 This Agreement supersedes any and all other agreements, either oral or in writing, between the parties hereto with respect to the subject matter hereof, and no other agreement, statement, or promise relating to the subject matter of this Agreement which is not contained herein shall be valid or binding upon all parties.

EXECUTED IN DUPLICATE ORIGINA	ALS, EACH OF WHICH SHALL HAVE THE FULL	FORCE AND EFFECT OF AN
ORIGINAL, ON THIS	DAY OF	, 2020.
0 0-0	1	
2	col	
Travis County Judge	Havs County Ju	dge

State of Texas

This Agreement is entered into by and between **Travis County**, a political subdivision of the State of Texas, and **Hays County**, a political subdivision of the State of Texas, pursuant to the Interlocal Cooperation Act, Texas Government Code, Chapter 791.

WITNESSETH

WHEREAS, Travis County and all participating Task Force agencies have the objective to file a collaborative grant application with the Motor Vehicle Crime Prevention Authority of the State of Texas (MVCPA) grant for funding in the amount of \$631,137, and,

WHEREAS, Travis County and Hays County have agreed to contribute to the total of \$28,713 in the matching funds if their MVCPA grant application is approved; and,

WHEREAS, the source of the funds would not normally be used for this purposes; and,

WHEREAS, Travis County and Hays County have the authority and it is in their best interests to join in the application to develop a regional or multi-jurisdictional MVCPA Task Force; and

WHEREAS, **Travis County** and **Hays County** agree to each accept the responsibility for their respective commitments and to adhere to all applicable federal, state and local laws or regulations, as well as grant rules and conditions.

NOW THEREFORE, IT IS HEREBY AGREED AS FOLLOWS:

ARTICLE I. PURPOSE

1.01 The purpose of this Agreement is to allow **Travis County** and **Hays County** to operate a multiagency Task Force, operate as grantee and sub-grantee, file a collaborative grant application with the MVCPA of the State of Texas, which application is attached hereto as Exhibit "A" and made a part of hereof for all purposes.

ARTICLE II. TERM

2.01 The term of this Agreement is to commence on the execution by all parties to this Agreement and to the end: August 30, 2021.

ARTICLE III. CONSIDERATION

3.01 As consideration for this Agreement, **Travis County** and **Hays County** agree to contribute matching funds for the enhancement of the funded grant program in the amounts and methods as follows:

Item Description	Amount	Method (Cash Paid / In Lieu of / In Kind)
Investigator	\$74,736	Grant Cash paid to Hays County for salary
Investigator	\$28,713	Fringe paid by Hays County in lieu of match

ARTICLE IV. ALLOCATION OF FUNDS

4.01 The specific allocation of the **Travis County** and **Hays County** fund is set out in the attachments to this Agreement, marked as Exhibits "B" through "E" inclusive, and made a part hereof for all purposes.

ARTICLE V. EQUIPMENT

5.01 Upon termination of this Agreement, equipment including vehicles, hardware, and other non-expendable items will revert back to the applicant. The MCVPA of the State of Texas will be notified and inventory records will be updated.

ARTICLE VI. AMENDMENTS

6.01 This Agreement may be amended by the mutual agreement of the parties hereto in writing to be attached to and incorporated into this agreement.

ARTICLE VII. LEGAL CONSTRUCTION

7.01 In the event any one or more of the provisions contained in this Agreement shall be held to be invalid, illegal, or unenforceable in any respect such invalidity, illegality, or unenforceability shall not affect any other provision thereof and this Agreement shall be construed as if such invalid, illegal, or unenforceable provision had never been contained herein.

ARTICLE VIII. ENTIRE AGREEMENT

8.01 This Agreement supersedes any and all other agreements, either oral or in writing, between the parties hereto with respect to the subject matter hereof, and no other agreement, statement, or promise relating to the subject matter of this Agreement which is not contained herein shall be valid or binding upon all parties.

EXECUTED IN DUPLICATE ORIGINA	LS, EACH OF WHICH SHALL HAVE THE FULI	FORCE AND EFFECT OF AN
ORIGINAL, ON THIS	DAY OF	, 2020.
Samuel T. Busi	2.50	
Travis County Judge	Havs County Ju	ıdge

MVCPA GRANT ADMINISTRATIVE GUIDE | FINANCIAL AND ADMINISTRATIVE REQUIREMENTS

MOTOR VEHICLE CRIME PREVENTION AUTHORITY

Non Supplanting Certification

TRAVIS COUNTY MCVPA GRANT APPLICATION FOR FISCAL YEAR 09/01/2020 - 08/31/2021

I certify that the MVCPA funds will not be used to replace state or local funds that would have been available in the absence of ABTPA funds. The certification shall be incorporated in each grantee's (Travis County's) report of expenditures and status of funds referred to under §57.3(6) of this title (relating to Adoption by Reference).

PROGRAM Budget Request from County of: Hays C	ounty
Description of budget request: FY2021 Auto Task For	ce Budget Certification
County Official Printed Name	Date
County Official Signature	

Sheriff's Combined Auto Theft Task Force Cooperative Working Agreement

This is to certify that the objectives of the Sheriff's Combined Auto Theft Task Force grant application for fiscal year 2021 funding by the Motor Vehicle Crime Prevention Authority (MVCPA) have been reviewed and that it is mutually agreed to cooperate to whatever extent is necessary in carrying out the work plan described in that application.

Additionally, **Hays County Sheriff's Office** is cognizant of the rules and regulations governing the operation of the grant and agrees to abide by any and all such rules or special conditions relating to the application.

Sally Hernandez	Sally I bernandez	6-5-20
Name	Signature	Date
Sheriff, Travis County		
Applicant Organization		
Name	Signature	Date
Sheriff, Hays County		
Evternal		

Travis County Grant Application for Fiscal Year 2021

Program Title Please enter a short description of the proposed program that can be used as the title. Sheriff's Combined Auto Theft Task Force

Which type of grant are you applying for?

Continued Grant - Only available to agencies that have a 2020 grant. These are annual competitive grants for the program described in the application. The program must be submitted for substantially the same program as the previous year. The requested funds, match funds, and in-kind match must be within 5% of the previous year but in any event may not go below the 20% minimum cash match requirement. The number of staff positions must be within 5% of the total positions. Awarded activities are funded on a reimbursement basis.

To be eligible for consideration for funding, a program must be designed to support one or more of the following **MVCPA program** categories.

- Law Enforcement, Detection and Apprehension
- Prevention, Anti-Theft Devices and Motor Vehicle Registration
- · Reduction of the Sale of Stolen Vehicles or Parts
- Education Programs and Marketing

Grant Participation and Coverage Area

- Other Coverage (Describe): Assist Gillespie, Lavaca, Matagorda, and Victoria Counties with 68-A Inspections when requested.
- Law Enforcement Grant

Participating and coverage agencies below.

Participating Agencies: agencies that will materially participate in the grant application through the use of interlocal agreements. The agencies selected in this list only includes agencies that will receive or provide funding and/or resources. The interlocal agreements do not need to be submitted with the application. Interlocal agreements will need to be executed prior to the first payment being made if selected for a grant. Letters of support with the application from the participating agencies are strongly recommended.

Coverage Agencies: agencies that will be covered by the grant but not materially participating in the grant application. These agencies will not be covered by a grant interlocal agreement but as law enforcement agencies may have jurisdictional coverage agreements unrelated to the grant. The agencies selected in this list only includes agencies that will be covered or where the chief of police or county sheriff indicates that their agency will coordinate or call upon the taskforce. These will not directly receive or provide funding and/or resources. Letters of support with the application from the participating agencies are strongly recommended.

Participating Agencies	Coverage Agencies
TX0460000 COMAL CO SO	TX0140000 BELL CO SO
TX0940000 GUADALUPE CO SO	TX0160000 BLANCO CO SO (AE)
TX1050000 HAYS CO SO	TX0280000 CALDWELL CO SO
TX1200000 JACKSON CO SO (IBR)	TX0450000 COLORADO CO SO
TX2270000 TRAVIS CO SO (MIP) (ÁE)	TX0750000 FAYETTE CO SO
TX2410000 WHARTON CO SO (IBR)	TX0890000 GONZALES CO SO
	TX1440000 LEE CO SO
	TX1500000 LLANO CO SO
	TX1660000 MILAM CO SO
	TX2460000 WILLIAMSON CO SO (MIP)
	TX2470000 WILSON CO SO

	Grant Bud	dget Summary					
	Budget Category	MVCPA Expenditures 8	Cash Match Expendit	1	Total enditures	In-Kind Match	
Personnel		\$315,142		,721	\$401,863		
Fringe		\$0	\$174		\$174,760		
Overtime		\$0		6400	\$400		
Professiona	I and Contract Services	\$315,995	\$126	,144	\$442,139		
Travel Equipment		\$0	3	\$100	\$100		
Supplies an	d Direct Operating Expenses (DOE)	\$0	\$29	,200	\$29,200		
Total		\$631,137	\$417	,325 \$	1,048,462		
			66.	12%			
Description	Subcategory			MVCPA Funds	Cash Match	Total	In-Kind Match
	Personne	el					
ergeant	Investigator/LEO	100	.00%	\$101,524	\$	0 \$101,524	
ublic Awareness oordinator	Administrative / Support		.00%	\$57,769	-	0 \$57,769	

Description	Subcategory	Pct Time	MVCPA Funds	Cash Match	Total	In-Kind Match
Agent	Investigator/LEO	100.00%	\$67,739	\$0	\$67,739	
Agent	Investigator/LEO	100.00%	\$88,110	\$0	\$88,110	
Agent	Investigator/LEO	100.00%	\$0	\$86,721	\$86,721	
	Total Personnel		\$315,142	\$86,721	\$401,863	
	Fringe					
Agent	Investigator/LEO	91	\$0	\$36,537	\$36,537	
Sergeant	Investigator/LEO		\$0	\$41,646	\$41,646	
Public Awareness Coordinator	Administrative / Support		\$0	\$27,907	\$27,907	
Agent	Investigator/LEO		\$0	\$31,158	\$31,158	
Agent	Investigator/LEO		\$0	\$37,512	\$37,512	
	Total Fringe		\$0	\$174,760	\$174,760	
	Overtime					
Sergeant	Investigator/LEO		\$0	\$100	\$100	
Agent	Investigator/LEO		\$0	\$100	\$100	
Agent	Investigator/LEO		\$0	\$100	\$100	
Agent	Investigator/LEO		\$0	\$100	\$100	
	Total Overtime		\$0	\$400	\$400	
	Professional and Contract	Services				
Comal County Agent - Salary	Investigator/LEO - personnel	100.00%	\$61,693	\$0	\$61,693	
Comal County Agent - Fringe	Investigator/LEO - fringe	100.00%	\$0	\$24,379	\$24,379	
Comal County Agent - Overtime	Investigator/LEO - overtime	100.00%	\$0	\$100	\$100	
Guadalupe County - Salary	Investigator/LEO - personnel	100.00%	\$64,628	\$0	\$64,628	
Guadalupe County - Fringe	Investigator/LEO - fringe	100.00%	\$0	\$23,751	\$23,751	
Guadalupe County - Overtime	Investigator/LEO - overtime	100.00%	\$0	\$100	\$100	

Description	Subcategory	Pct Time	MVCPA Funds	Cash Match	Total	In-Kind Match
Guadalupe County - Salary	Investigator/LEO - personnel	50.00%	\$28,100	\$0	\$28,100	
Guadalupe County - Fringe	Investigator/LEO - fringe	50.00%	\$0	\$10,880	\$10,880	
Guadalupe County - Overtime	Investigator/LEO - overtime	50.00%	\$0	\$100	\$100	
Hays County Agent - Salary	Investigator/LEO - personnel	100.00%	\$74,736	\$0	\$74,736	
Hays County Agent - Fringe	Investigator/LEO - fringe	100.00%	\$0	\$28,713	\$28,713	
Hays County Agent - Overtime	Investigator/LEO - overtime	100.00%	\$0	\$100	\$100	
Jackson County Agent - Salary	Investigator/LEO - personnel	50.00%	\$28,040	\$0	\$28,040	
Jackson County Agent - Fringe	Investigator/LEO - fringe	50.00%	\$0	\$11,510	\$11,510	
Jackson County Agent - Overtime	Investigator/LEO - overtime	50.00%	\$0	\$100	\$100	
Wharton County Agent - Salary	Investigator/LEO - personnel	100.00%	\$58,798	\$0	\$58,798	
Wharton County Agent - Fringe	Investigator/LEO - fringe	100.00%	\$0	\$26,311	\$26,311	
Wharton County Agent - Overtime	Investigator/LEO - overtime	100.00%	\$0	\$100	\$100	
	Total Professional and Contract Services		\$315,995	\$126,144	\$442,139	
	Travel					
Training	Training In-State		\$0	\$100	\$100	
	Total Travel		\$0	\$100	\$100	
	Equipment					
	Total Equipment					
	Supplies and Direct Operating Expe	nses (DOE)				
Fuel and Maintenance			\$0	\$4,300	\$4,300	
Cellular Service			\$0	\$7,160	\$7,160	
LPR Maintenance Renewal	67		\$0	\$11,800	\$11,800	

Description	Subcategory	Pct Time	MVCPA Funds	Match (Total	Match
Tracker Renewals			\$0	\$5,940	\$5,940	
	Total Supplies and Direct Operating Expenses (DOE)		\$0	\$29,200	\$29,200	

Budget Narrative

Personnel: All PERSONS of the TASK FORCE with the exception of the Jackson County and one Guadalupe County Agent work 40 hours a week 100% of their time on the Grant. The Jackson County Agent and one Guadalupe County Agent will work 20 hours / 50% of his / her time on the Grant.

Task Force Sergeant: Oversees the daily operations and management of the Task Force. Oversees all Field Operations, which includes seizures and forfeitures by the Task Force. Maintains the CI files, supports operations; scheduling assignments; planning and training. Makes official visits to agent offices. Provides guidance to all Task Force members and maintains evaluations. Reviews all search warrants; assists in all cover and overt operations; intel and information sharing. Works closely with the other Auto Theft Task Forces within the State. Is actively involved with the ABTPA and TAVTI.

Field Agents: Investigates criminal activity related to Auto Theft primarily, but not limited to their geographical area. Performs Salvage Inspections; Bait Vehicle Operations; locates Chop Shops; conducts training classes for Law Enforcement and for the public; perform covert and overt interdiction's; plan and conduct surveillance operations for Burglary of Vehicles (BOV); writes search warrants. Aids in the Public Awareness presentations and events.

Public Awareness Coordinator: Works directly with the Task Force, specifically with public awareness and education related to auto theft and auto burglary. This position is responsible for developing and maintaining strong community relations throughout the 18-county region. Develop and implement public education programs and campaigns that aid in accomplishing predetermined goals. Coordinate with local media outlets to ensure coverage of public awareness events and noteworthy vehicle crime articles. Coordinate and represent the agencies with neighborhood associations, groups, community members, clubs, schools and other community organizations within the geographical area. Coordinate public information plans and strategies. Participate in developing materials used in publications and promotional projects. Create, design and maintain all marketing communications. Coordinate with local print and electronic media for distribution of announcements. Assist in strategic planning, facilitating program development, project fundraising and grant proposals.

Civil Service or Collective Bargaining: Travis County is a Civil Service Agency.

Fringe: Fringe benefits are various benefits received by an employee in addition to his or regular pay. Fringe Benefits for the SCATTF are paid by the county in which the agent / employee works. These benefits are calculated and placed in the 'cash match' section of the grant. The benefits include: retirement, medical (to include vision) and dental insurance, life insurance, Medicare, FICA, workers compensation, certification and longevity. The total for each employee is listed above.

Budget Narrative

Overtime: For all persons assigned to the grant. Burglary of Vehicle and Auto Theft Surveillance Operations; After-hour call outs for Auto Theft and Burglary of Vehicle; Late calls and hold-overs for investigators; Public Awareness Events to include those held after normal business hours and on weekends; Bait Vehicle operations for call-back or on-call hours related to bait vehicle operations; other vehicle theft and burglary related instances where overtime is needed.

Professional and Contract Services: Field Agents: Investigates criminal activity related to Auto Theft primarily, but not limited to their geographical area. Performs Salvage Inspections; Bait Vehicle Operations; locates Chop Shops; conducts training classes for Law Enforcement and for the public; perform covert and overt interdiction's; plan and conduct surveillance operations for Burglary of Vehicles (BOV); writes search warrants. Aids in the Public Awareness presentations and events.

The 'cash match' section of this detail is the total for that agents Fringe Benefits. Fringe benefits are various benefits received by an employee in addition to his or regular pay. Fringe Benefits for the SCATTF are paid by the county in which the agent / employee works. These benefits are calculated and placed in the 'cash match' section of the grant. The benefits include: retirement, medical and dental insurance, life insurance, Medicare, FICA and workers compensation. The total for each employee is listed above.

Civil Service or Collective Bargaining: Only Hays County participates in Collective Bargaining, the other counties do not at this time. **Travel**: Any and all training, conferences or meetings that give the agents or staff new or updated information that supports the mission of ABTPA. If these meetings are not local, necessary travel expenses will be reimbursed such as lodging, per diem, transportation expenses and other travel related expenses. This includes training, TAVTI meetings, ABTPA Meetings and Board of Governor's Meetings.

Any and all personnel active, on our Task Force, which includes personnel not include as match or in-kind on the current application, will be eligible to attend any and all training, conferences and meetings.

All travel will be within the guidelines of the Travis County Policy and Rules. A copy of the Travis County Travel Policy and Rules are available upon request.

Supplies and Direct Operating Expenses (DOE): Fuel and maintenance fees for any and all vehicles listed on ABTPA Inventory, such as the Public Awareness Vehicle and Bait Vehicles; to include, but not limited to: tires, fuel, oil changes, inspection fees, parts and repairs. This includes Task Force vehicles that require repairs.

Cellular service for the phones, laptops; to include, but not limited to: maintenance, equipment, services or any other related communication expense.

LPR Maintenance Renewal - to renew the software agreements on the cameras for each of the License Plate Readers assigned to each Agent assigned a unit. There are three cameras per unit, with a total of nine units for a total of 27 cameras.

The Task Force attends the annual TAVTI Conference and funds will be needed to pay registration costs.

Tracker renewals service for the individual trackers used for bait vehicles, bait operations, to include, but not limited to: maintenance, equipment, services or any other related communication expense.

Revenue

Indicate Source of Cash and In-Kind Matches for the proposed program.

Cash Match

Source of Cash Match

Direct Operating Expenses	Program Income	\$29,200
Fringe	Grantee	\$174,760
Professional and Contract Fringe	Subgrantee	\$126,144
TCSO Agent	Grantee	\$86,721
Travel	Program Income	\$100
Overtime	Program Income	\$400
Total Cash Match		\$417,325

In-Kind Match

Statistics to Support Grant Problem Statement

Use UCR data	2016	2017	2018	
Larceny from a motor vehicle	6865	7281	6191	
Larceny from a motor vehicle - Parts	806	722	699	
Jurisdictions included in totals	Statistics for Area of Jurisdiction			
Theft of a motor vehicle	2327	2532	1769	
Recoveries of Motor Vehicles	1215	1561	1068	
Jurisdictions included in totals	Statistics	Statistics for Area of Jurisdiction		

Provide any additional information or limitations about the data provide above

We obtained the UCR numbers above directly from TxDPS. The UCR data for the City of Austin is not included in the above totals, as they operate their own grant separate from SCATTF.

Application Narrative Grant Introduction (Executive Summary)

1.1 Briefly describe the organization and program operation. Provide a high level summary to the intent of the application and how it will affect the local community. (500 words or less)

The Sheriff's Combined Auto Theft Task Force (SCATTF) is comprised of an 17-county hub of Highways and routes leading north of the Mexican Border into the interior of the United States. Primary travel corridors within our 17-county area of operation

include large portions of IH-35, US Hwy 59, IH-10 and U.S. Hwy 290.

The Sheriff's Combined Auto Theft Task Force has been a grant recipient for the past 21 years. The Auto Burglary and Theft Prevention Authority Grant initiated the first regional effort to combat vehicle related criminal activity and has continued to focus on those efforts. The geographical area covered by the 17-county Task Force is 15,756 square miles and is comprised of the following Counties: Bell, Blanco, Caldwell, Colorado, Comal, Fayette, Gonzales, Guadalupe, Hays, Jackson, Lee, Llano, Milam, Travis, Wharton, Williamson and Wilson. The SCATTF work with police agencies and municipalities within their respective counties to help reduce the incidents of Auto Theft and Auto Burglary by providing invaluable experience, knowledge, proactive operations and training to those partner police departments. The members of the Task Force provide continuous education to the citizens and Law Enforcement Personnel of the SCATTF jurisdictional area. Education is the most effective tool in the prevention and recovery of Vehicle Thefts and Vehicle Burglaries. Additionally, Agents offer assistance to all of the task force areas within the State. Without this plan of operation the citizens of the Texas would suffer untold economic losses which would have a dramatic statewide impact.

Grant Problem Statement

2.1 Provide an assessment of the motor vehicle burglary (including theft of parts) problem in the coverage area of this application. In CY 2016 UCR reported 7,671 incidents of vehicle burglary and theft of parts within the Task Force region. CY 2017 saw an increase in those incidents to 8,003. UCR data for 2018 shows a decline of 13.9% to 6,890. It is believed that public education and media awareness have assisted in establishing this slight decline. The total economic loss of the combined years noted above is \$21,151,577. The decrease in this grant problem is directly related to the PSA campaign and the distribution of materials that educate the public on basic crime prevention steps they can take to avoid becoming a victim. Additionally bait operation and personnel to be available would produce a greater possibility for future reduction.

Agents of the SCATTF are skilled in the apprehension of criminals and criminal organizations, suppression of Motor Vehicle Theft crimes and working with the community in the prevention of those crimes. Some of the methods used to accomplish these strategies include highway/roadway interdiction (patrolling the roadways and conducting traffic stops on vehicles), salvage yard inspections, undercover surveillance, working with informants, utilizing undercover equipment, intelligence gathering & sharing with partner agencies, use of Automatic License Plate Reader technology (ALPR), bait vehicle operations, 68-A inspections, deployment of community safety message lighted sign boards, news stories with local media (both print and television) and education classes for both Law Enforcement personnel and the public. The SCATTF has a Community Liaison who works alongside Agents and Law Enforcement from other agencies to educate the public and provide services to the public; such as VIN etchings.

Only with proactive enforcement, by specially trained investigators, and improved community education will these numbers be lowered. The ever increasing population and increasing opportunities for criminal enterprise, coupled with a stagnant number of resources makes combatting and reducing automobile crimes a challenging goal.

Most if not all of the BMV are crimes of opportunity. Juveniles are a large percentage of the BMV crimes. Analysis of crimes committed by both juveniles and adults are contributed to gang activity or purely economic/profit driven for those individuals who commit BMV. The economic loss alone for CY 2018 exceeded \$6,123,504.

There are many reasons as to why people commit property crime. Most offenders make their own choice and act upon it, regardless of the consequences. Most crimes are committed as a result of one's rational choice, thus they are aware of their crime. In the 17-county area the age of offenders committing thefts from a vehicle is between 14 and 19 years of age. BMV are also committed from outside a vehicle. Offenders say they commit such offences because they are bored, for the buzz, or to show off for friends. For more experienced and prolific offenders, it is possible to be more specific in the types of interventions, targeting known BMV offenders with a view to finding ways to offer prevention and mentoring. When utilizing the above listed proactive approach to actively pursue criminal offenders only then will the economic loss and consequences see a reduction. When utilizing the above listed proactive approach to actively pursue criminal offenders only then will the economic loss and consequences see a reduction.

2.2 Provide an assessment of the motor vehicle theft problem in the coverage area of this application

In CY 2016 UCR reported 2,327 incidents of vehicle theft within the Task Force region. CY 2017 saw an increase in those incidents to 2,532. Data from CY 2018 UCR shows a 30% reduction with 1,769 vehicle thefts being reported. It is believed the decline is attributable to the highly skilled investigative actions performed by the SCATTF Agents in identifying and targeting prolific auto theft offenders as well as public education and outreaching being effective. The total economic loss from auto theft over the preceding three years is \$71,602,994. The reduction on MVT is related to the type of investigations being conducted by the SCATTF agents. Having additional agents would greatly enhance the abilities of the task force agents to target organized crime and prolific auto theft offenders.

Agents of the SCATTF are skilled in the apprehension of criminals and criminal organizations, suppression of Motor Vehicle Theft crimes and working with the community in the prevention of those crimes. Some of the methods used to accomplish these strategies include highway/roadway interdiction (patrolling the roadways and conducting traffic stops on vehicles), salvage yard inspections, undercover surveillance, working with informants, utilizing undercover equipment, intelligence gathering & sharing with partner agencies, use of ALPR technology, bait vehicle operations, VTR 68-A inspections, deployment of community safety message lighted sign boards, news stories with local media (both print and television) and education classes for both Law Enforcement personnel and the public. The SCATTF has a Community Liaison employee who works alongside Agents and LE from other agencies to educate the public and provide services to the public such as VIN etchings at community sponsored events.

Only with proactive enforcement, by specially trained investigators, and improved community education will these numbers be lowered. The ever increasing population and increasing opportunities for criminal enterprise, coupled with a stagnant number of resources makes combatting and reducing automobile crimes a challenging goal.

Most if not all of the MVT are crimes of opportunity. Juveniles and adults are a large percentage of the MVT crimes. Analysis of crimes committed by both juveniles and adults are contributed to gang activity or purely economic/profit driven for those individuals who commit MVT. Current trends indicate that MVT are being committed to further other crimes. The economic loss alone for CY 2018 exceeded \$20,492,160.

MVT thefts in the 17-county area show that vehicles are being stolen and moved to other jurisdictions both in and out of the 17-

county area. MVT offenders will often take these vehicles to chop shops or sell them on social media. For more experienced and prolific offenders, it is possible to be more specific in the types of interventions, targeting known MVT offenders with a view to finding ways to conduct proactive operations to help prevent MVT. When utilizing the above listed proactive approach to actively pursue criminal offenders only then will the economic loss and consequences see a reduction. When analyzing MVT, prolific offenders tend to be male, associate with an offending peer group, lack supervision, drug use escalation, have low socioeconomic status and have had prior involvement with Law Enforcement at an early age.

2.3 Describe the geographical target area intended for this application. Include information about the taskforce governing and command structure. Include a description of the coverage area(s) and the nature of support and agreements supporting this application.

The SCATTF is a 17-county collaborative effort whose focus is to eliminate motor vehicle theft crimes and is comprised of the following counties: Bell, Blanco, Caldwell, Colorado, Comal, Fayette, Gonzales, Guadalupe, Hays, Jackson, Lee, Llano, Milam, Travis, Wharton, Williamson and Wilson.

All counties are required to complete the Cooperative Working Agreement. Those counties with paid agents are required to sign an Inter-Local Agreement, District Attorney Agreement; and Vehicle User Agreement (if a vehicle is provided by the Task Force). Those counties without paid agents are provided the same paperwork to complete and submit; but it is not mandatory.

The Task Force also has a Board of Governor's; which is comprised of the sitting Sheriff from each county. The current Sheriff for Travis County presides over the Board. The Executive Board members include the Travis County Sheriff and the Sheriff from each of the counties which have a paid agent.

2.4 Will the program described in the application cover the community(ies) at large or will all or any part of this program be directed to serve a specific target population? If No or Both, please describe the problem supporting the need for a special target population.

The program described within this application will cover not only the communities within our coverage area at large, but will be directed at specific populations as well. As data is continually received and analyzed, resources will be utilized to address and combat any negative trends. An example of when this may occur includes statistics showing an increase of motor vehicle crimes within a specific public area or targeting of any particular populace. The program would determine an appropriate response to that issue, which could include relocating the public awareness sign board, conducting vehicle report card initiatives, and/or conducting covert surveillance techniques, among other possibilities.

By remaining flexible in our approach, we can help ensure we curtail not only the overall issues of motor vehicle theft and motor vehicle burglary within our region, but target hot spot areas within our communities as they occur, to prevent them from growing.

Grant Goals and Activities

There are two parts to this section: 1) Functions of Proposed Program and Goals Strategies and Activities (GSA). In the following boxes, describe the functions of the proposed program and then complete a fillable form called GSA.

MVCPA programs must completely describe the functions they will perform in implementing the program. If Awarded, funds expended towards activities not described in this section will result in the reimbursement being denied.

Part 1

3.1 Functions of the Proposed Program Related to Burglary of a Motor Vehicle

The geographical area covered by the 17-county Task Force is 15,756 square miles. The Task Force is comprised of the following Counties: Bell, Blanco, Caldwell, Colorado, Comal, Fayette, Gonzales, Guadalupe, Hays, Jackson, Lee, Llano, Milam, Travis, Wharton, Williamson and Wilson.

The Task Force will utilize current technology to proactively approach a plan of operation to reduce the incidents of Burglary of a Motor Vehicle by planning covert and overt operations to apprehend offenders who commit this crime.

Agents utilize ALPR Camera Systems that will allow agents to conduct Interdiction's throughout the task force operating areas. Agents assigned will assist other task forces with collaborative ALPR operations upon request or when a trend is observed that requires the use of our resources. Agents deploy bait car camera systems to allow operation of bait car initiatives. The Task Force goals include locating and recovering stolen property and identifying burglary of motor vehicle theft offenders. The Task Force is committed to using evolving technologies to support this role for future burglary of motor vehicle trends.

Agents will utilize informants to penetrate the criminal elements related to BMV by conducting in depth investigations into crimes organizations by debriefing those arrests for BMV to gain intelligence information and follow up on investigative leads. Agents will utilize tracking devices to follow individuals who have committed BMV to locate the stolen property and also to recover any additional stolen property located at the suspected location. Conducting surveillance of know juvenile location will assist in identifying potential offenders. Most if not all of these types of follow up investigations involve coordination with other agencies in our area of operation.

3.2 Functions of the Proposed Program Related to Theft of a Motor Vehicle

The Task Force will utilize current technology to proactively approach a plan of operation to reduce the incidents of Theft of a Motor Vehicle by planning covert and overt operations to apprehend offenders who commit this crime.

Agents utilize ALPR Camera Systems that will allow agents to conduct Interdiction's throughout the task force operating areas. Agents assigned will assist other task forces with collaborative ALPR operations upon request or when a trend is observed that requires the use of our resources. Agents deploy bait car camera systems to allow operation of bait car initiatives. The task force goals include locating and recovering stolen vehicles and identifying theft of motor vehicle offenders. The Task Force is committed to using evolving technologies to support this role for future motor vehicle theft and identifying theft of motor vehicle trends.

Agents will utilize bait vehicles to actively track and arrest MVT offenders. Patrol procedures have been implemented to safely locate and arrest those individuals who commit MVT. Agents have the option to allow the bait vehicle to continue to another location to attempt to recover additional stolen vehicles as part part this plan of operation. Most if not all of these types of

operations involve coordination with other agencies in our area of operation. Interviews with known MVT offenders will assist the agents in gaining intelligence information. Checking social media accounts of known MVT offenders also produces leads for follow up.

3.3 Functions of the Proposed Program Related to Motor Vehicle Burglary and Theft Prevention

The SCATTF has a Community Liaison employee who works alongside Agents. The liaison performs many duties, including but not limited to, the deployment of community safety message lighted sign boards, news stories with local media, social media (both print and television) and educational classes, for both Law Enforcement and the public. The liaison provides services to the public, such as VIN etchings at community sponsored events as well as other cities within the Task Force areas of operation.

The SCATTF Community Liaison often conducts media outreach; including PSA's and interviews, operates at trade shows, community events, conducts VIN etchings and utilizes social media outlets. These activities are conducted throughout the area of operation on a consistent basis. Most if not all of the target areas consist of rural counties that do not have the resources to conduct these types of events on their own. In addition, these activities are also conducted in large metro areas to maximize the exposure of the Community Liaison activities to the public. The Community Liaison will provide youth mentoring to middle schools throughout the 17-county area of operation to conduct public awareness, provide youth intervention and reinforce community partnerships.

Additionally, the Community Liaison partners with all of the 17 counties Community Outreach Programs and businesses to distribute PSA materials on how to prevent these crimes from occurring. Utilizing this type of collaboration with many small town agencies provides a multiplier that allows the information to reach a larger target audience.

MVCPA Task Forces are required to collaborate across judicial boundaries and to develop regional strategies to implement funded activities. Describe how the applicant staff and jurisdiction will coordinate with other agencies and jurisdictions in the implementation of this program.

3.4 Collaboration Effort

In addition to the 17-counties within this programs jurisdiction, agents routinely collaborate with the Laredo Task Force and the Austin Police Department as well as various other Counties and cities within the State. These collaborations include conducting VTR-68-A vehicle inspections, sharing knowledge and skills in providing research and investigation on automobile crimes when requested, and assisting with guidance on complex cases, and offering assistance on potential gateway crimes.

Most of the collaborative efforts are done by email, BOLO's or in meetings. The SCATTF unit works with the Austin Police Department on a weekly basis. This accomplished by sharing intelligence and proactive investigations. The SCATTF units hold quarterly meetings to discuss Auto Theft and Burglary of Motor vehicle issues. The participating grant funded agents are often the conduit between the cities within their respective jurisdictions. When a common problem is identified SCATTF will deploy our assets to the problem areas. Realizing the SCATTF unit comprises the IH 35 corridor, efforts to conduct conference calls between the Austin Police Department and San Antonio Police Department will be implemented in FY2020.

Using data from the preceding three years for GSA's 2.2.1 (Provide Agency Assistance), 2.2.2 (Collaborate with Other Units or Divisions), and 2.2.3 (Collaborate with Other LE Agencies Outside of Participating Agencies), we determined our average number of assistance and collaborative efforts to be 199 times per year. This yearly average shows the extent the highly trained and skilled Agents within the SCATTF go to, ensuring we can provide our resources to all who may need them to accomplish the mutual goal of achieving a reduction of MVT and BMV.

It is vital that our program be available to collaborate and provide assistance to jurisdictions outside of our region, since many times only a properly trained auto theft and auto burglary investigator can help solve a motor vehicle crime. Our program believes firmly in reaching out and working jointly with other jurisdictions to not only reduce, but help solve motor vehicle crimes. Our program plans to continue effective collaborative relationships with other jurisdictions during the upcoming grant year.

3.5 Functions of the proposed program for other motor vehicle crimes investigations related to motor vehicle burglary or theft such as motor vehicle fraud related crime, insurance fraud, preventing stolen vehicles from entering Mexico, bridge/port crime, cartel or organized criminal enterprises etc...

If any title fraud or odometer roll back cases present themselves, task force personnel will endeavor to investigate these cases in the same manner other cases are investigated.

Part II

Goals, Strategies, and Activities

Select Goals, Strategies, and Activity Targets for the proposed program.

Click on the link above and select the method by which statutory measures will be collected. Law Enforcement programs must also estimate targets for the MVCPA predetermined activities. The MVCPA board has determined that grants programs must document specific activities that are appropriate under each of the three goals. Applicants are allowed to write a limited number of user defined activities.

ID	Activity	Measure	Target
	Mandatory Motor Vehicle	Theft Measures Required for all Grantees.	
1.1.15 Increase th	ne recovery rate of stolen motor vehicles	Report the number of vehicles recovered	Mandatory. Reporting for Task Force Only
1.1.16 Increase th	ne clearance rate of motor vehicle thefts	Report the number of motor vehicle theft cases cleared	Mandatory. Reporting for Task Force Only

ID	Activity	Measure	Target
1.1.17 In Ve	crease the number of persons arrested for motor ehicle theft	Report the number of persons arrested for motor vehicles	
	Mandatory Burglary of a Motor	Vehicle Measures Required for all Grantees	
	crease the clearance rate of motor vehicle burglaries	Report the number of burglary cases cleared	Mandatory. Reporting for Task Force Only
2.1.13 In ve	crease the number of persons arrested for motor ehicle burglary	Report the number of persons arrested for burglary	Mandatory. Reporting for Task Force Only
	Measures for Grantees. Add Ta	arget values for those that you will measure.	
1	Goal 1: Reduce the Incidence of Mo	tor Vehicle Theft through Enforcement Strategies	
1.1	Strategy 1: Conduct Activities that Result in the	ne Arrest, Clearance, and Recoveries of Motor Vehic	le Theft
int	entify groups of auto theft offenders through telligence gathering, crime analysis and the use of formants	Number of groups identified	25
the	entify and document/record prolific motor vehicle eft offenders [Prolific is defined as "linked to MVT fenses three or more times"]	Number identified/documented offenders	45
1.1.3 Co se	ollaborate with the District Attorneys' offices regarding entencing, case packets or addressing repeat fenders	Report the total number of cases where LEOs collaborated with prosecutors	
ve co rep de oth the	conduct inspections of local businesses related to whicle enterprise (transportation code or occupation ode authorized companies such as salvage yard, pair shop, parts recycling center, used car ealership, salvage rebuilder, title service company, ner). (see 1.3 for number of vehicles inspected in esee businesses)	Number of businesses inspected	20
1.1.6 Co ve	onduct bait vehicle operations that target motor hicle theft offenders	Number of bait vehicle deployments	100
1.1.8 De	eploy license plate readers (LPR)	Number of times LPR deployed	900

ID	Activity	Measure	Target
1.1.9	Respond to license plate reader (LPR) alert notifications	Number of times investigators responded to LPR alert notifications	175
1.1.12	Conduct covert operations targeting motor vehicle theft offenders	Number of covert operations	35
1.1.13	Conduct warrant "round-up" operations targeting auto crimes offenders, including those wanted for motor vehicle thefts, vehicle burglaries and the theft of vehicle parts	Number of operations	
1.2	Strategy 2: Conduct Collaborative Efforts that	at Result In Reduction of Incidents of Motor Vehicle Th	neft
1.2.1	Provide Agency Assists	Number of agency assists	1000
1.2.2	Collaborate with other units or divisions (i.e. homicide, vice, narcotics, etc.) where a motor vehicle was used in the commission of the crime (includes identification of vehicle).	Number of times collaborated within departments or SOs participating in taskforce	125
1.2.3	Collaborate with LE agencies and other organizations that assist in the reduction of motor vehicle thefts	Number of times collaborated with coverage area agencies or other law enforcement agencies	150
1.2.4	Collaborate on investigations regarding stolen parts and other property	Number of cases investigated	
1.2.5	Conduct intelligence information-sharing	Number of intelligence meetings attended	30
1.2.6	Conduct intelligence information-sharing	Crime analysis bulletins disseminated	10
1.3	Strategy 3: Prevent and Reduce the Ir	ncidence of Motor Vehicle Related Fraud Activities	
1.3.1	Collaborate with agencies relating to investigation and enforcement of vehicle insurance fraud	Number of collaborations	8
1.3.2	2 Conduct 68(A) inspections (for TxDMV assignment or reassignment of VIN)	Number of vehicles inspected to complete a serialized 68A inspection form per TxDMV (VIN assignment, reassignment, bonded title)	1500
1.3.3	B Conduct VIN verification inspections. (All other reasons except bridge or port)	Number of vehicles inspected	8000
1.3.4	Coordinate with TxDMV/Tax Offices relating to investigation and enforcement of fraudulent titles and registration of stolen vehicles	Number of collaborations related to MVT	30
1.3.5	Persons arrested for Insurance Fraud		
1.3.6	Persons arrested for Title Fraud		
1.3.7	Persons arrested for Registration Fraud		
1.3.8	Persons arrested for Plate Fraud		

1220			
ID	Activity	Measure	Target
	Persons arrested for Salvage or Dealer fraud		
1.3.10	Persons arrested for Odometer Fraud		
2	Goal 2: Reduce the Incidence of Theft f	rom Motor Vehicles through Enforcement Strategies	
2.1	Strategy 1: Conduct Activities that Result in the A	arrest, Clearance, and Recoveries of Burglary of Motor whicle Parts and Accessories	Vehicles
2.1.1	Conduct bait vehicle operations that target vehicle burglary offenders	Number of bait vehicle burglary deployments	60
	Identify "prolific BMV offenders" through informants and intelligence [Prolific is defined as "linked to BMV and theft of vehicle parts and accessories offenses three or more times"]		15
	Collaborate with the District Attorneys' offices regarding sentencing, case packets or addressing repeat offenders	Report the total number of cases where LEOs collaborated with prosecutors	
1	Conduct inspections of local businesses related to vehicle enterprise (transportation code or occupation code authorized companies such as salvage yard, repair shop, parts recycling center, used car dealership, salvage rebuilder, title service company, other).	Number of businesses inspected (see Goal 5 for number and value of parts recovered)	20
1	Conduct warrant "round-up" operations targeting auto crimes offenders, including those wanted for motor vehicle thefts, vehicle burglaries and the theft of vehicle parts	Number of "round up" operations	
	BMV related cases presented to prosecutor	Report the total number of BMV related cases presented to prosecutor(s) where there was an incidence of theft from motor vehicles (includes criminal complaints for BMV, Theft, theft of parts or other cases directly tied to ABTPA statute of motor vehicle burglary and economic motor vehicle theft as defined in ABTPA statute)	10
2.2	Strategy 2: Conduct Collaborative Efforts that Res	ult in the Reduction of Incidents of Theft From a Motor	Vehicle
2.2.1 F	Provide Agency Assists	Number of agency assists	230
t	the commission of the crime (includes identification of	Number of times collaborated within departments or	40
V	vehicle).	79	

.

ID	Activity	Measure	Target
th	collaborate with LE agencies and other organizations nat assist in the reduction of thefts from a motor ehicle	Number of times collaborated with coverage area agencies or other law enforcement agencies.	40
	nvestigate cases regarding stolen parts and other roperty	Number of cases investigated	
3		ersonnel in Detection and Prevention of Motor Vehic and Theft of Vehicle Parts and Accessories	le Theft,
3.1	Strategy 1: Conduct Public Aware	ness Related Activities Used to Educate Citizens	
sh	conduct educational outreach events (include trade how, exhibits, booths at community events, vehicle isplays, brochures, etc.)	Number of outreaches	15
3.1.2 C	conduct educational presentations to citizens	Number of presentations	10
3.1.4 C	conduct vehicle identification number (VIN) etchings	Number of etching events	5
3.1.5 Pi	urchase advertisements in local outlets	Number of advertisements purchased	
3.1.6 C	conduct vehicle report card initiatives.	Number report cards issued	250
	ltilize social media outlets (FaceBook, Twitter, instagram, etc.)	Number of postings in social media outlets	125
3.1.8 D	eploy outdoor public notification signage	Number of deployments per month (if sign remains several months, count as 1 deployment per month)	100
	conduct media outreach, including, public service nnouncements, press releases, and interviews	Number of outreaches	5
3.2 S		tivities to Educate Officers on Recognition and Appr Vehicles and Property	ehension of
3.2.1 C	onduct law enforcement training (TCOLE)	Number of classes	5
3.2.2 C	onduct law enforcement training (TCOLE)	Number of participants	50
	onduct vehicle crimes presentations to law nforcement agencies (non TCOLE)	Number of classes	10
	onduct vehicle crimes presentations to law nforcement agencies (non TCOLE)	Number of participants	20

Grant Evaluation

4.1 Describe the method and practice of evaluating the program activities. Including management and staff participation and systems (forms and software) used to ensure reliable and accurate data is collected and reported.

Grants funds expended in FY 2017 to FY 2018 YTD indicated there was a need to review the GSA target numbers. FY 2020 will reflect the new GSA target numbers.

The task force utilizes crime analysis based on data derived from recent area crime reports and trends to identify target areas for bait deployment. The various agencies within the task force all use different CAD systems, however those systems provide the most accurate crime data. Data from the LPR systems and the LEARN application will be utilized to cross reference and verify the information provided in the statistics provided by the agents. The task force Commander will make periodic visits to the participating agent's offices to review the process of compiling statistical data that is being submitted by the area agents on the monthly stat sheets. Monthly Task Force statistics are utilized to evaluate interim progress toward the goals and annual GSA target goals. Many VIN inspections are the result of LPR hits that are then cross referenced through ISO to determine the validity of the license plate compared to the vehicle displaying the plate.

4.2 Provide suggested measures that your think would better reflect the law enforcement or prevention work that your grant will perform. If the suggested measure fits into one of the goals 1-3 in the goals list above please indicate. If the suggested measure is a new kind of goal please suggest what best fits your measure.

Certifications

The certifying official is the authorized official, Samuel Biscoe, County Judge.

By submitting this application I certify that I have been designated by my jurisdiction as the authorized official to accept the terms and conditions of the grant. The statements herein are true, complete, and accurate to the best of my knowledge. I am aware that any false, fictitious, or fraudulent statements or claims may subject me to criminal, civil, or administrative penalties.

By submitting this application I certify that my jurisdiction agrees to comply with all terms and conditions if the grant is awarded and accepted. I further certify that my jurisdiction will comply with all applicable state and federal laws, rules and regulations in the application, acceptance, administration and operation of this grant.

AGENDA ITEM REQUEST FORM

Hays County Commissioners Court Tuesdays at 9:00 AM

Request forms are due in Microsoft Word Format via email by 2:00 p.m. on Wednesday.

AGENDA ITEM

Authorize the purchase of the Furniture, Fixture, & Equipment (FFE) purchases for the new Public Safety Building and amend the budget accordingly.

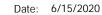
ITEM ·	ТҮРЕ	MEETING DATE		AMOUNT	REQUIRED		
CONS	SENT	June 9, 2020		\$89	91,472		
LINE ITEM NUMBER							
006-852-94-201							
		ALIDITAD HAE ANII)	,				
AUDITOR COMMENT	'S:	AUDITOR USE ONLY	ľ				
PURCHASING GUIDE	ELINES FOLLOWED:	YES AUDITOR R	EVIEW:	MARISOL VILL	ARREAL-ALONZO		
	REQUESTED BY			SPONSOR	CO-SPONSOR		
	Sheriff Gary Cutler			INGALSBE N/A			
			L				
	taining to the Public S	ttee, Project Managemen afety Bond FFE for the Po					
-\$370,620.00 Co -\$207,876.06 Co	ommercial Furniture W ommercial Furniture W	orkplace Resources Quo orkplace Resources Quo orkplace Resources Quo orkplace Resources Quo	te #011 te #011	90497-2 dated 6/10 90497-3 dated 6/19	0/2020 0/2020		
Total cost for items I	isted above is \$891,4	17.59. All noted purchase	es will b	e funded by the Pul	blic Safety Bond.		
Procurement is met through state and cooperative purchasing contracts with US Communities, Buy Board, TIPS, NCPA & Omnia.							
Increase PBS - 006-	Budget Amendment: Increase PBS - 006-852-94-201.5711_400 Decrease Jail - 006-852-94-200.5711_400						





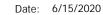
	/. Product				Unit	Extended
Alias 1:						
1 8	AER1B23AW			List : Sell :	\$1,740.00 \$817.80	\$13,920.0 \$6,542.4
			td-Hgt Range Adj,Tlt Lim and Seat Angle,Hgt	20,, 1	Sell Discount %:	53.00
	Adj Plus Pivot Arms, Non-		•			
	Back Support Option Frame Finish	ALP G1	+adjustable posturefit SL +graphite			
	Chassis Finish	G1	+ graphite + graphite			
	Base Finish	G1	+ graphite			
	Casters/Glides	BB	+2 1/2" hard caster, black yoke, carpet only			
	Armpad Finish 8Z Pellicle	BK 231	+ black +8Z Pellicle-Pr Cat 1			
	231_Colors	03	+8Z Pellicle graphite			
			Sub	total:	<i>List :</i> Sell :	\$13,920.0 \$6,542.4
Alias 1:	CH-14A					, , ,
2 16	AER1C23AW			List : Sell ;	\$1,740.00 \$817.80	\$27,840.00 \$13,084.80
	+Work Chair,New Aeron	n,C Size,S	td-Hgt Range Adj,Tlt Lim and Seat Angle,Hgt	547.	Sell Discount %:	53.00
	Adj Plus Pivot Arms, Non-					
	Back Support Option	ALP	+adjustable posturefit SL			
	Frame Finish Chassis Finish	G1 G1	+graphite +graphite			
	Base Finish	G1	+ graphite			
	Casters/Glides	BB	+2 1/2" hard caster, black yoke, carpet only			
	Armpad Finish 8Z Pellicle	BK 231	+ black +8Z Pellicle-Pr Cat 1			
	231_Colors	03	+8Z Pellicle graphite			
			Sub	total:	<i>∐st∶</i> Sell∶	\$27,840.00 \$13,084.80
Alias 1:						
3 1	1B4L92-			List : Sell :	\$17.00 \$4.93	\$17.0 \$4.9
	Brush-On			<i>3ell</i> .	\$4.93 Sell Discount %;	71.00
	Brasii on					
		MT	medium tone			
4 1	1B4L92-			List : Sell :	\$17.00 \$4.93	\$17.0 \$4.9
	Brush-On			<i>3eii .</i>	\$4.93 Sell Discount %:	71.00
	Diagn on					
		WN	warm grey neutral			
5 1	1B4L94-			List : Sell :	\$17.00 \$4.93	\$17.0 \$4.9
				Sei .	Sell Discount %:	71.00
	Brush-On					
	Brush-On					
4 2		CN	metallic champagne	l ict :		¢20.0
6 3		CN	metallic champagne	List : Sell :	\$13.00 \$3.77	
6 3				List: Sell:	\$13.00	\$39.00 \$11.3 71.00
6 3	U1B42N6-		vice	List: Sell:	\$13.00 \$3.77	\$11.3
6 3	U1B42N6-	Edge, Ser	vice classic linen	List: Sell:	\$13.00 \$3.77 Sell Discount %: List:	\$11.3 71.00 \$90.0
6 3 Alias 1:	U1B42N6- Vivo Worksurface Vinyl E	Edge, Ser	vice classic linen	Sell :	\$13.00 \$3.77 Sell Discount %:	\$11.3 71.00
Alias 1:	U1B42N6- Vivo Worksurface Vinyl E	Edge, Ser	vice classic linen	Sell :	\$13.00 \$3.77 Sell Discount %: List:	\$11.3 71.00 \$90.0

Page 1 of 64





Item	Qty.	Product					Unit	Extended
		@Meridian Stor	age Surro	und Supp	ort Legs, Square 37H		Sell Discount %:	54.00
8	2	Paint/Stee Surface FT167.48A	Finish	XS G1	@textured paint on smooth steel @graphite	List : Sell :	\$152.00 \$44.08	\$304.00 \$88.16
		+Tile Trim,Wall	Strip,top/	'mid-leve	llwr tile trim, 48W		Sell Discount %:	71.00
9	8	FT175.1148W	Finish '	91	+white	List: Sell:	\$261.00 \$75.69	\$2,088.00 \$605.52
		+Rail Tile,Wall S	Strip 11H	48W			Sell Discount %:	71.00
10	3	Surface Horizontal Bead FT191.79		WN WN	@warm grey neutral +warm grey neutral	List: Sell;	\$80.00 \$23.20	\$240.00 \$69.60
		+Wall Strip,No	Wall Faste	ner 79H		Sei .	Sell Discount %:	71.00
11	8	FT192.11	Finish	BU	+black umber	List: Sell:	\$25.00 \$7.25 Sell Discount %:	\$200.00 \$58.00 71.00
		+Tile Adapter,V	vali Strip,	1111			Sen Discount 70.	71.00
12	1	FT197.79A +Vertical Trim,\	Wall Strip	79W		List : Sell :	\$95.00 \$27.55 <i>Sell Discount %:</i>	\$95.00 \$27.55 71.00
13	1	FT290.24R	Finish	WN	+warm grey neutral	List: Sell:	\$31.00 \$8.99	\$31.00 \$8.99
		+Surface Cantil	ever, for 2	20"-or 24'	deep surface,rt-hnd		Sell Discount %:	71.00
14	2	FT29A.	Finish	RS	+ironstone	List: Sell:	\$201.00 \$58.29	\$402.00 \$116.58
		+Peninsula Sup	port Brack	æt			Sell Discount %:	71.00
15	1	SA354144	Finish	G1	+graphite	List : Sell :	\$231.00 \$66.99	\$231.00 \$66.99
		Surface Cantilev	ers/				Sell Discount %:	71.00
16	1	SA806208 Rectangular Sur	face		Standard Product Reference:FT290.24LRS Modified Product Reference::FT290.***** Deviation::Length, position, & paired Surface Depth:**:14" deep cantilevers. Set of two ca Position:L & R:This includes one left-hand and one rig Finish:RS:ironstone Application 1:**:Can be used with SQUARE edge spe Application 2:**:Can be used with THIN or EASED ed NOTE:**:Work surfaces 60 " and wider must use 3 c	ght-han ecial dep dge spe	d cantilever. oth Ethospace or Canvicial depth Ethospace	vas surfaces that
					Standard Product Reference:FTS10.2096LFLBNLBN			



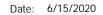


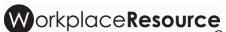
tem	Qty.	Product				Unit	Extended
				Modified Product Reference::FTS10.**96LFLBNLBN Deviation::Depth Edge:S10.:squared-edge Depth:**:18" deep with standard 1" gap. No center width:96:96" wide Surface Material:L:laminate top/thermoplastic edge Attachment Bracket:F:Canvas frame attached surface Top Finish:LBN:classic linen Edge Finish:LBN:classic linen		included. Surface pre	-drilled for a pa
17	75	Y7216.10			List: Sell:	\$36.00 \$14.97	\$2,700.00 \$1,122.75
		+Paper Tray 10W			Sai .	Sell Discount %:	58.43
		Surface Finish	WN	+warm grey neutral			
				Subto	otal:	List : Sell :	\$7,775.00 \$2,743.42
Alias	s 1:	STR-1					, ,
18	5	SA804556			List: Sell:	\$1,306.00 \$404.86	\$6,530.00 \$2,024.30
		Bookcase			Sui.	Sell Discount %:	69.00
				Standard Product Reference:LG500.3664XSWN Modified Product Reference::LG500.3664XSWN Deviation::Depth - Height Depth:**:16" deep exact Width:36:36" wide Height:**:72" high Paint/Steel Type:XS:textured paint on smooth steel Surface Finish:WN:warm grey neutral			
				Subto	otal:	List : Sell :	\$6,530.00 \$2,024.30
		STR-3			lint.	#2.570.00	
19	13	LW200.365 +Lat File,W-Pull Freestd	Flip Dr V	V/Pullout Shf,4 Dwr 36W	List : Sell :	\$2,570.00 \$771.00 <i>Sell Discount %:</i>	\$33,410.00 \$10,023.00 70.00
		Paint/Steel Type Surface Finish Lock Counterweight Drawer Interior	XS WN KC CB 3R	 + textured paint on smooth steel + warm grey neutral + keyed differently, chrome + counterweight (recommended) + front-to-back filing rail and dividers in flipper 			
				Subto	otal:	List : Sell :	\$33,410.00 \$10,023.00
Alias	s 1:	TB-10				oen i	ψ10,023.00
20	10	DT1BS.3636LS			List: Sell:	\$984.00 \$295.20	\$9,840.00 \$2,952.00
		@Everywhere Square Ta Base 36D 36W	ible,Squa	red Edge,Lam Top/Thermo Edge,Single-Column	con .	Sell Discount %:	70.00
		Top Finish Edge Finish Leg Finish Casters/Glides	WN WN G2 57	+warm grey neutral +warm grey neutral +graphite satin +glides			
				Subto	atal:	List :	\$9,840.00





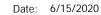
Item	Qty	. Product					Unit	Extended
21	3	DT1AS.2	460LT			List : Sell :	\$1,255.00 \$376.50	\$3,765.00 \$1,129.50
		+Everywł 60W	nere Rectangul	ar Table,S	Squared Edge,Lam Top/Thermo Edge,T-Leg		Sell Discount %:	70.00
			Top Finish	LBN	+ classic linen			
			Edge Finish Leg Finish	LBN G2	+classic linen +graphite satin			
		(Casters/Glides Grommets	20 NTG	+casters +no grommet			
			Grommets	1110		ubtotal:	List:	\$3,765.00
Aliac	1.	TB-13					Sell:	\$1,129.50
22		FG2B1.				List :	\$574.00	\$4,592.00
	Ü					Sell :	\$166.46	\$1,331.68
		+Surf Sup	port, A-Leg				Sell Discount %:	71.00
			Finish	G1	+ graphite			
23	4	FTS34.3	060LS			List : Sell :	\$432.00 \$125.28	\$1,728.00 \$501.12
		+Peninsu Brkts	la Surf ,Rectanç	gular End	Sq-Edge, Lam Top/Thermo Edge, 30D 60W		Sell Discount %:	71.00
			Top Finish	LBN	+classic linen			
24	8	FV692.	Edge Finish	LBN	+classic linen	List :	\$76.00	\$608.00
			/\/\all \++aabma	nt Drook		Sell :	\$22.04 Sell Discount %:	\$176.32
		+Cabinet	/Wall Attachme	ent Bracke	et .		Sell Discourt %;	71.00
25	4	FV696.4	3			List:	\$75.00	\$300.00
		+Stiffene	r, 43 1/4W			Sell :	\$21.75 Sell Discount %:	\$87.00 71.00
						ubtotal:		\$7,228.00
						ubtotai.	Sell:	\$2,096.12
		TB-13A				1:-1	¢574.00	#2.444.00
26	6	FG2B1.				List : Sell :	\$574.00 \$166.46	\$3,444.00 \$998.76
		+Surf Sup	port, A-Leg				Sell Discount %:	71.00
			Finish	G1	+graphite			
27	2	FTS34.3			J .	List :	\$432.00	\$864.00
		+Peninsu Brkts	la Surf,Rectanç	gular End	Sq-Edge, Lam Top/Thermo Edge, 30D 60W	<i>Sell :</i> , No	\$125.28 Sell Discount %:	\$250.56 71.00
		21110	Top Finish	LBN	+classic linen			
28	1	FTS34.3	Edge Finish	LBN	+classic linen	List :	\$545.00	\$545.00
20						Sell :	\$158.05	\$158.05
		+Peninsu Brkts	ia Surt,Rectanç	gular End,	Sq-Edge, Lam Top/Thermo Edge, 30D 72W	, NO	Sell Discount %:	71.00
		DIKO	Top Finish	LBN	+classic linen			
29	6	FV692.	Edge Finish	LBN	+classic linen	List :	\$76.00	\$456.00
27	O			_		Sell :	\$22.04	\$132.24
		+Cabinet	/Wall Attachme	ent Bracke	t		Sell Discount %:	71.00





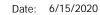
Item	Qty	. Product		Unit	Extended
30	2	FV696.43	List : Sell :	\$75.00 \$21.75	\$150.00 \$43.50
		+Stiffener, 43 1/4W	Sei .	Sell Discount %:	71.00
31	1	FV696.57	List:	\$75.00	\$75.00
		+Stiffener, 57 3/8W	Sell :	\$21.75 Sell Discount %:	\$21.75 71.00
		Sub	total:	List : Sell :	\$5,534.00 \$1,604.86
Alias	31:	TB-15			\$17001100
32	2	DT1AS.2436LT	List :	\$1,013.00	\$2,026.00
		+Everywhere Rectangular Table, Squared Edge, Lam Top/Thermo Edge, T-Leg 24E 36W	Sell :	\$303.90 Sell Discount %:	\$607.80 70.00
		Top Finish LBN + classic linen			
		Edge Finish LBN + classic linen Leg Finish G2 + graphite satin			
		Casters/Glides 20 + casters			
		Grommets NTG +no grommet			
		Sub ⁻	total:	List : Sell :	\$2,026.00 \$607.80
Alias	31:	TB-2			
33	1	GN1351.06L	List: Sell:	\$139.00 \$64.90	\$139.00 \$64.90
		+Power Entry, 4-Circuit, Liquid Tight Conduit 6L	Sell.	Sell Discount %:	53.31
34	5	GN1353.66A	List:	\$119.00	\$595.00
		+Junction Block-to-Junction Block Jumper, Adj Jumper 66W	Sell :	\$55.56 Sell Discount %:	\$277.80 53.31
35	6	GN1355.151	List:	\$21.00 \$9.80	\$126.00
		+Duplex Receptacle, 4-Circuit, 15 Amp, circuit I	Sell :	\$9.80 Sell Discount %;	\$58.80 53.31
36	6	GN1355.152	List : Sell :	\$21.00 \$9.80	\$126.00 \$58.80
		+Duplex Receptacle, 4-Circuit, 15 Amp, circuit II	<i>5011</i> .	Sell Discount %:	53.31
37	6	GN1358.2SR	List : Sell :	\$79.00 \$36.89	\$474.00 \$221.34
		+Junction Block, 4-Circuit, 2 Duplex, Single-Sided Application, Performance Rail Attached	<i>56,71</i>	Sell Discount %:	53.31
38	6	GNBR.72	List :	\$174.00	\$1,044.00
		+Beams, Rectangular Primary 72W	Sell :	\$81.24 Sell Discount %;	\$487.44 53.31
		Finish G1 + graphite			
39	6		List:	\$238.00	\$1,428.00
		@Beams, Rectangular Primary 78W	Sell :	\$111.12 Sell Discount %:	\$666.72 53.31
		Finish G1 +graphite			
40	6	GNBR.84	List : Sell :	\$249.00 \$116.26	\$1,494.00 \$697.56

Page 5 of 64



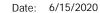


Item	Qty.	Product		Unit	Extended
		@Beams, Rectangular Primary 84W		Sell Discount %:	53.31
41	18	Finish G1 + graphite GNHPF. +Hardware Pack, Fixed Surfaces, Rect Primary	List : Sell :	\$52.00 \$24.28 Sell Discount %:	\$936.00 \$437.04 53.31
42	1	GNLFEL.R30 @Engage Leg, Desk End, Single, Fixed Hgt, Left Hand for Perf Rail, 30D	List: Sell:	\$286.00 \$133.53 Sell Discount %:	\$286.00 \$133.53 53.31
43	6	Leg Finish G1 @graphite GNLFEN.60 +Engage Leg, Desk End, Double, Fixed Hgt 60D	List : Sell :	\$397.00 \$185.36 Sell Discount %:	\$2,382.00 \$1,112.16 53.31
44	1	Leg Finish G1 + graphite GNLFER.R30 @Engage Leg, Desk End, Single, Fixed Hgt, Right Hand for Perf Rail, 30D	List : Sell :	\$286.00 \$133.53 Sell Discount %:	\$286.00 \$133.53 53.31
45	3	Leg Finish G1 @graphite GNLFSN.60 +Engage Leg, Intermediate Desk, Fixed Hgt 60D	List : Sell :	\$408.00 \$190.50 Sell Discount %:	\$1,224.00 \$571.50 53.31
46	5	Leg Finish G1 +graphite GNLFSN.R30 @Engage Leg, Intermediate Desk for Perf Rail, Fixed Hgt, 30D	List : Sell :	\$311.00 \$145.21 Sell Discount %:	\$1,555.00 \$726.05 53.31
47	6	Leg Finish G1 @graphite GNMRF.0978 @Modesty Panel, Performance Rail Attached, Full Module, 9H 78W	List : Sell :	\$240.00 \$112.06 Sell Discount %:	\$1,440.00 \$672.36 53.31
48	6	Surface Finish G1 @graphite GNPA.RS @Junction Block Attachment Brkt, Performance Rail Attached, Single-Sided	List : Sell :	\$12.00 \$5.60 Sell Discount %:	\$72.00 \$33.60 53.31
49	6	Application GNPD.A @Access Door, Edge Mounted	List : Sell :	\$147.00 \$68.63 Sell Discount %:	\$882.00 \$411.78 53.31
50	1	Finish MS @metallic silver GNRC.02 @End Cap for Perf Rail, Pkg Qty 2	List : Sell :	\$14.00 \$6.54 Sell Discount %:	\$14.00 \$6.54 53.31
51	6	GNRS.78 @Perf Rail, Single-Sided Application, 78W	List : Sell :	\$414.00 \$193.30 Sell Discount %:	\$2,484.00 \$1,159.80 53.31
52	6	GNRT.78	List : Sell :	\$99.00 \$46.22	\$594.00 \$277.32





		Sub	total:	List : Sell :	\$37,730.00 \$17,115.63
		Finish MS @metallic silver			
		@Logic G1000 Grommet Mounted Elec Dist,4 Simplex Recep,2 Pwrd USB,Pwr Cord w/Plug End,10' Cord/Conduit	2011	Sell Discount %:	58.43
62	6	Finish MS @metallic silver Y1425.CA10	List : Sell :	\$821.00 \$341.29	\$4,926.00 \$2,047.74
		@Logic G1000 Grommet Mounted Elec Dist,4 Simplex Recep,2 Pwrd USB,Pwr Cord w/Plug End,6' Cord/Conduit		Sell Discount %:	58.43
61	6	Finish G1 @graphite Y1425.CA06	List : Sell :	\$808.00 \$335.89	\$4,848.00 \$2,015.34
		@Wire Management Tray, Single, Performance Rail, 78W	Sei .	Sell Discount %:	53.31
60	6	GNWS.R78	List : Sell :	\$205.00 \$95.71	\$1,230.00 \$574.26
		@Data Module	Sell :	\$13.07 Sell Discount %:	\$78.42 53.31
59	6	Finish G1 + graphite GNWM.	List:	\$28.00	\$168.00
		+Umbilical Riser, Fixed Seated Height, Tray Attachment	Sell :	\$34.08 Sell Discount %:	\$238.56 53.31
58	7	Finish G1 + graphite GNWF.T	List:	\$73.00	\$511.00
		+Wire Management Tray, Double 84W	Sell :	\$95.71 Sell Discount %:	\$287.13 53.31
57	3	Finish G1 + graphite GNWD.84	List:	\$205.00	\$615.00
		+Wire Management Tray, Double 72W	Sell :	\$84.98 Sell Discount %:	\$254.94 53.31
56	3	Edge Finish LBN @classic linen GNWD.72	List:	\$182.00	\$546.00
		@Primary Wksurf, Rect, Perf Rail, Centered Access Cut-out, Lam Top/Thermo Edge, 30D 78W Surface Finish LBN @classic linen		Sell Discount %:	53.31
55	6	Edge Finish LBN + classic linen GNTRR.3078CL	List: Sell:	\$392.00 \$183.02	\$2,352.00 \$1,098.12
		84W Surface Finish LBN +classic linen			
54	3	GNTPA.6084FL +Project Table, Rect, Access Cut-out, Non-Sliding, Lam Top/Thermo Edge 60D	List : Sell :	\$944.00 \$440.75 <i>Sell Discount %:</i>	\$2,832.00 \$1,322.25 53.31
		Surface Finish LBN +classic linen Edge Finish LBN +classic linen			
		+Project Table, Rect, Access Cut-out, Non-Sliding, Lam Top/Thermo Edge 60D 72W	seir;	\$330.10 Sell Discount %:	\$990.30 53.31
53	3	GNTPA.6072FL	List : Sell :	\$707.00	\$2,121.00
	,	@Trim Strip, Performance Rail Center Channel, 78W		Sell Discount %:	53.31
Item	Qty.	Product		Unit	Extended






Item	Qty	Product				Unit	Extended
Alias	s 1:	TB-2A					_
63	2	FT29B.1			List :	\$24.00	\$48.00
		+Surface Ganging Bracke	et,single		Sell :	\$6.96 Sell Discount %:	\$13.92 71.00
64	3	FTS10.3678LS			List : Sell :	\$707.00 \$205.03	\$2,121.00 \$615.09
		@Rectangular Surface,So	q-Edge, I	Lam Top/Thermo Edge, 36D 78W, No Brkts		Sell Discount %:	71.00
65	2	Top Finish Edge Finish FV2A2.2BFS	LBN LBN	+ classic linen + classic linen	List : Sell :	\$451.00	\$902.00
		+Open Support Leg,Arch	Sell :	\$130.79 Sell Discount %:	\$261.58 71.00		
66	1	Surface Finish FV2A2.36FL	G1	+graphite	List :	\$497.00	\$497.00
		+Open Support Leg,Arch	trl Foot,	Sell :	\$144.13 Sell Discount %;	\$144.13 71.00	
67	1	Surface Finish FV2A2.36FR	G1	+ graphite	List:	\$497.00	\$497.00
07		+Open Support Leg,Arch	trl Foot,	Fxd Hght,Rt 36D	Sell :	\$144.13 Sell Discount %;	\$144.13 71.00
	0	Surface Finish	G1	+graphite	l inte	¢75.00	\$225.00
68	3	*Stiffener, 62 1/8W			List : Sell :	\$75.00 \$21.75 <i>Sell Discount %;</i>	\$225.00 \$65.25 71.00
69	3	Y1300.30			List :	\$213.00	\$639.00
		@Hinged Cable Trough,	30D		Sell :	\$88.54 Sell Discount %;	\$265.62 58.43
70	2	Finish	8Q	@folkstone grey	List:	\$490.00	\$1,470.00
70	3	Y1423.AA03 @Logic C1000 Univ Clam	p Mount	Dist,2 Simplex Recep,2 Pwrd USB,Pwr Cord	Sell :	\$490.00 \$203.69 Sell Discount %:	\$611.07 \$613
		w/Plug End,3' Cord/Cond Finish		@metallic silver			
71	3	Y1500.606			List : Sell :	\$70.00 \$30.80	\$210.00 \$92.40
		+Pwr Plug Strip,6 AC out	lets,6' l			Sell Discount %;	56.00
				Sub	total:	List : Sell :	\$6,609.00 \$2,213.19
	s 1:	TB-3					
72	50	DT1AS.2466LT1T9197 +Everywhere Rectangula		Squared Edge,Lam Top/Thermo Edge,T-Leg 24	<i>List:</i> <i>Sell:</i> D	\$1,370.00 \$452.10 <i>Sell Discount %:</i>	\$68,500.00 \$22,605.00 67.00
		66W	,				
		Top Finish Edge Finish Leg Finish	LBN LBN G2	+ classic linen + classic linen + graphite satin			
		Casters/Glides Grommets	20 C	+ casters Grommet Center			
							Page 9 of 6/1

Page 8 of 64





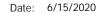
Item	Qty	Product			Unit	Extended
73	50	SA804418		List: Sell:	\$322.00 \$135.24	\$16,100.00 \$6,762.00
		Modesty Panel		Sai.	Sell Discount %:	58.00
			Standard Product Reference:Y1113.66NL9191 Modified Product Reference::Y1113.66NL9191 Deviation::Surface Material - Finish Width:66:66" wide Cable Trough:N:without added cable trough Surface Material:**:Metal Finish:MS:metallic silver NOTE:**:Will install on DT1AS.2466LT(purchased se			
74	25	Y1338.		List : Sell :	\$83.00 \$34.86	\$2,075.00 \$871.50
		+Connect Ganging Bracket Kit			Sell Discount %:	58.00
			Subto	otal:	List : Sell :	\$86,675.00 \$30,238.50
Alias	s 1:	TB-3A				
75	4	DT1AS.2436LT1T919120C		List : Sell :	\$1,039.00 \$342.87	\$4,156.00 \$1,371.48
		+Everywhere Rectangular Table,S 36W	quared Edge,Lam Top/Thermo Edge,T-Leg 24D		Sell Discount %:	67.00
76	4	Top Finish LBN Edge Finish LBN Leg Finish G2 Casters/Glides 20 Grommets C SA804400	+classic linen +classic linen +graphite satin +casters Grommet Center	List: Sell:	\$242.00 \$101.64	\$968.00 \$406.56
		Modesty Panel	Standard Product Reference:Y1113.36NL9191 Modified Product Reference::Y1113.36N* Deviation::Surface Material - Finish Width:36:36" wide Cable Trough:N:without added cable trough Surface Material:**:Metal Finish:MS:metallic silver		Sell Discount %:	58.00
77	2	Y1338.	NOTE:**:To Install on DT1AS.2436 (purchased Sep)	List:	\$83.00	\$166.00
		+Connect Ganging Bracket Kit		Sell :	\$34.86 Sell Discount %:	\$69.72 58.00
			Subto	otal:	List : Sell :	\$5,290.00 \$1,847.76
		TB-4			<u></u>	#0.0F2.25
	Remo	d,84" w,lam top/thermoplastic edg Integration for Cutout #1 C7 Top Finish LBU Edge Finish LBU ovable Cabinet Door Finish LBU Cabinet Door Edge Finish LBU	net-Base, Seated Ht Table,sq-edge,28.5" h,42" ge,lam dr material/thermoplastic edge,1 +cutout for 7" x 3.25" technology unity @medium matte walnut +medium matte walnut + medium matte walnut + medium matte walnut + medium matte walnut	List: Sell:	\$4,429.00 \$1,372.99 <i>Sell Discount %:</i>	\$8,858.00 \$2,745.98 69.00
		Inner Cabinet Leg Finish G1	+graphite			
						Dago 0 of 64





Item Qty. Product		Unit	Extended
Technology Mounting Panel in Leg P +technology panels in bases Undersurface Wire Management T +trough			
Su	ıbtotal:	List : Sell :	\$8,858.00 \$2,745.98
Alias 1: TB-4A			, ,
79 3 DP1ACS.24284LLN	List : Sell :	\$3,684.00 \$1,142.04	\$11,052.00 \$3,426.12
+Headway Rectangle Shape, Cabinet-Base, Seated Ht Table,sq-edge,28.5" h,4 d,84" w,Iam top/thermoplastic edge,Iam dr material/thermoplastic edge,no cut		Sell Discount %:	69.00
Top Finish LBU @medium matte walnut	L		
Edge Finish LBU + medium matte walnut			
Removable Cabinet Door Finish LBU + medium matte walnut Removable Cabinet Door Edge Finish LBU + medium matte walnut			
Inner Cabinet Leg Finish G1 +graphite			
Technology Mounting Panel in Leg N +no panel in bases Undersurface Wire Management N +no undersurface wire management			
	ıbtotal:	List:	\$11,052.00
Alias 1: TB-5		Sell:	\$3,426.12
80 4 DP1ACS.24896LLAC	List :	\$4,581.00	\$18,324.00
00 4 DFTACS.24090LLAC	Sell :	\$1,420.11	\$5,680.44
+Headway Rectangle Shape, Cabinet-Base, Seated Ht Table,sq-edge,28.5" h,4	.8"	Sell Discount %:	69.00
d,96" w,lam top/thermoplastic edge,lam dr material/thermoplastic edge,1 Technology Integration for Cutout #1 C7 +cutout for 7" x 3.25" technology unity			
Technology Integration for Cutout #1 C7 +cutout for 7" x 3.25" technology unity Top Finish LBU @medium matte walnut			
Edge Finish LBU + medium matte walnut			
Removable Cabinet Door Finish LBU + medium matte walnut Removable Cabinet Door Edge Finish LBU + medium matte walnut			
Inner Cabinet Leg Finish G1 +graphite			
Technology Mounting Panel in Leg P +technology panels in bases			
Undersurface Wire Management T +trough			
	ıbtotal:	∐st∶ Sell∶	\$18,324.00 \$5,680.44
Alias 1: TB-6			
81 1 DP1ACS.254120LLBST	List : Sell :	\$7,766.00 \$2,407.46	\$7,766.00 \$2,407.46
+Headway Rectangle Shape, Cabinet-Base, Seated Ht Table,sq-edge,28.5" h,5		Sell Discount %:	69.00
d,120" w,lam top/thermoplastic edge,lam dr material/thermoplastic edge,2 cut	,lf		
Technology Integration for Cutout #1 C7 +cutout for 7" x 3.25" technology unity Technology Integration for Cutout #2 C7 +cutout for 7" x 3.25" technology unity			
Technology Integration for Cutout #2 C7 +cutout for 7" x 3.25" technology unity Top Finish LBU @medium matte walnut			
Edge Finish LBU + medium matte walnut			
Removable Cabinet Door Finish LBU + medium matte walnut Removable Cabinet Door Edge Finish LBU + medium matte walnut			
Removable Cabinet Door Edge Finish LBU + medium matte walnut Inner Cabinet Leg Finish G1 + graphite			
Technology Mounting Panel in Leg P +technology panels in bases			
Undersurface Wire Management T +trough			
	ıbtotal:	List : Sell :	\$7,766.00 \$2,407.46
Alias 1: TB-6A			
82 1 DP1ACS.254240LLCCST	List: Sell:	\$11,677.00 \$3,619.87	\$11,677.00 \$3,619.87
+Headway Rectangle Shape, Cabinet-Base, Seated Ht Table,sq-edge,28.5" h,5	4"	Sell Discount %;	69.00
d,240" w,lam top/thermoplastic edge,lam dr material/thermoplastic edge,3			
Technology Integration for Cutout #1 C7 +cutout for 7" x 3.25" technology unity Technology Integration for Cutout #2 C7 +cutout for 7" x 3.25" technology unity			

Page 10 of 64





Item Qty.	Product				Unit	Extended
Remov Removable (ntegration for Cutout #3 Top Finish Edge Finish Vable Cabinet Door Finish Cabinet Door Edge Finish Inner Cabinet Leg Finish gy Mounting Panel in Leg urface Wire Management	C7 LBU LBU LBU LBU G1 P	+cutout for 7" x 3.25" technology unity @medium matte walnut +medium matte walnut +medium matte walnut + medium matte walnut + graphite + technology panels in bases + trough			
				ototal:	List : Sell :	\$11,677.00 \$3,619.87
Alias 1: T	ГВ-6В					
	DP1ACS.254120WWB @Headway Rectangle S		oinet-Base, Seated Ht Table,sq-edge,28.5" h,5	<i>List :</i> <i>Sell :</i> 4"	\$11,011.00 \$3,413.41 <i>Sell Discount %:</i>	\$11,011.00 \$3,413.41 69.00
Technology I Technology I Remov Technolog			en dr material/veneer edge,2 cut,If cut over cb +cutout for 7" x 3.25" technology unity +cutout for 7" x 3.25" technology unity +walnut +walnut +graphite +technology panels in bases +trough			
			Su	ototal:	List : Sell :	\$11,011.00 \$3,413.41
Alias 1: T	「B-7					
		nape, Cab	inet-Base, Seated Ht Table,sq-edge,28.5" h,60 dge,lam dr material/thermoplastic edge,2 cut,		\$8,330.00 \$2,582.30 Sell Discount %:	\$8,330.00 \$2,582.30 69.00
Technology I Remov Removable (Technology	ntegration for Cutout #1 ntegration for Cutout #2 Top Finish Edge Finish Vable Cabinet Door Finish Cabinet Door Edge Finish Inner Cabinet Leg Finish gy Mounting Panel in Leg urface Wire Management	C7 C7 LBU LBU LBU LBU G1 P	+cutout for 7" x 3.25" technology unity +cutout for 7" x 3.25" technology unity @medium matte walnut +medium matte walnut +medium matte walnut +medium matte walnut +graphite +technology panels in bases +trough			
			Su	ototal:	List : Sell :	\$8,330.00 \$2,582.30
Alias 1: V	WS-10					
	1B2JK7- +Lock Plug and Key,Chr	ome UM	Series	List : Sell :	\$10.00 \$2.90 <i>Sell Discount %:</i>	\$40.00 \$11.60 71.00
86 4	Key Number 1B2JK7-	227	+key number 227	List : Sell :	\$10.00 \$2.90	\$40.00 \$11.60
	+Lock Plug and Key,Chr	ome UM	Series		Sell Discount %:	71.00
87 4	Key Number FT110.4230N	228	+key number 228	List : Sell :	\$213.00 \$61.77	\$852.00 \$247.08
	+Frame,Base Covers, no knockouts 42H 30W			'	Sell Discount %:	71.00
	Base Finish	CN	+ metallic champagne			






Item	Qty.	Product				Unit	Extended
88	2	FT110.4248J			List : Sell :	\$269.00 \$78.01	\$538.00 \$156.02
		+Frame,Base Covers, Pv	vr/Data k	nockouts 42H 48W	Sei .	Sell Discount %:	71.00
		Base Finish	CN	+ metallic champagne			
89	4	FT112.30AP			List : Sell :	\$34.00 \$9.86	\$136.00 \$39.44
		+Frame Top Cap,Standa	rd Ptd 30)W	SCII .	Sell Discount %;	71.00
		Surface Finish	CN	+ metallic champagne			
90	1	FT112.48AP			List : Sell :	\$46.00 \$13.34	\$46.00 \$13.34
		+Frame Top Cap,Standa	rd Ptd 48	3W	Sai.	Sell Discount %;	71.00
		Surface Finish	CN	+ metallic champagne			
91	1	FT121.246			List : Sell :	\$65.00 \$18.85	\$65.00 \$18.85
		+Conn 90,Universal,2wa	ıy,90 deg	-for 46H frames and lower	56,7	Sell Discount %;	71.00
92	1	FT123.242BP			List :	\$59.00	\$59.00
		+Conn Cover 90-Deg, 2	Sides Co	vered,Base Cover Ptd 42H	Sell :	\$17.11 Sell Discount %:	\$17.11 71.00
		· ·					
93	1	Surface Finish FT126.2AP	CN	+metallic champagne	List :	\$33.00	\$33.00
73	'				Sell :	\$9.57	\$9.57
		+Top Cap, Conn 90-Deg	, Connec	ts-2 Frame Top Caps, 90-Deg Ptd		Sell Discount %:	71.00
0.4	2	Surface Finish	CN	+ metallic champagne	l int s	\$26.00	\$78.00
94	3	FT128.42			List : Sell :	\$20.00 \$7.54	\$78.00 \$22.62
		+Connection Hardware,	Frame-to	o-Frame 42H		Sell Discount %:	71.00
95	2	FT160.42BP			List:	\$62.00 \$17.98	\$124.00
		+Finished End,Base Cov	er Ptd 42	Н	Sell :	Sell Discount %;	\$35.96 71.00
		Surface Finish	CN	+ metallic champagne			
96	4	FT170.3030T			List: Sell:	\$150.00 \$43.50	\$600.00 \$174.00
		+Lower Tile, Tackable Fa	abric 30H	I 30W	Sai .	Sell Discount %:	71.00
		Horizontal Bead Finish	CN	+metallic champagne			
		Surface Finish	21	+grasscloth-Pr Cat 1			
97	2	2I_Colors FT170.3048T	07	+grasscloth lea	List:	\$182.00	\$364.00
		+Lower Tile, Tackable Fa	I 48W	Sell :	\$52.78 Sell Discount %:	\$105.56 71.00	
		Horizontal Bead Finish	CN	+ metallic champagne			
		Surface Finish	21	+grasscloth-Pr Cat 1			
98	4	2I_Colors FT180.3730T	07	+grasscloth lea	List :	\$153.00	\$612.00
70	4		J. E. L.	2711 2014	Sell :	\$44.37	\$177.48
		+Tile,Full-Height,Tackal	oie Fabric	37H 3UW		Sell Discount %:	71.00
		Horizontal Bead Finish	CN	+ metallic champagne			
				<u> </u>			





Item	Qty.	Product				Unit	Extended
99	2	Fabric 1WS_Colors FT180.3748T	1WS 15	+ whisper-Pr Cat 1 + whisper blueberry	List : Sell ;	\$211.00 \$61.19	\$422.00 \$122.38
		+Tile,Full-Height,Tacka	ble Fabric	37H 48W		Sell Discount %:	71.00
100	4	Horizontal Bead Finish Fabric 1WS_Colors FT181.0730T	CN 1WS 15	+ metallic champagne + whisper-Pr Cat 1 + whisper blueberry	List:	\$75.00	\$300.00
		+Upper Tile, Tackable F	abric 07H	30W	Sell :	\$21.75 Sell Discount %:	\$87.00 71.00
101	2	Horizontal Bead Finish Surface Finish 2I_Colors FT181.0748T	CN 2I 07	+metallic champagne +grasscloth-Pr Cat 1 +grasscloth lea	List : Sell :	\$88.00 \$25.52	\$176.00 \$51.04
		+Upper Tile, Tackable F	abric 07H	48W	<i>56,, .</i>	Sell Discount %:	71.00
100	2	Horizontal Bead Finish Surface Finish 2I_Colors	CN 21 07	+ metallic champagne + grasscloth-Pr Cat 1 + grasscloth lea	List :	\$70.00	\$140.00
102	2	FT190.42			Sell :	\$70.00 \$20.30 Sell Discount %:	\$40.60 \$40.60 71.00
		+Wall Start 42H				Seli Discouric 70.	71.00
103	2	FT199.			List : Sell :	\$73.00 \$21.17	\$146.00 \$42.34
		+Cable Management Tr	ough			Sell Discount %:	71.00
104	1	FT280.48LP +Trans Surf, Sq-Edge La	am Top/T	hermo Edge Surf, Ptd Stndrd Top Cap 48W	List : Sell :	\$710.00 \$205.90 <i>Sell Discount %:</i>	\$710.00 \$205.90 71.00
		Top Finish Edge Finish Top Cap Finish Stanchion Finish Application	LBN LBN CN CN JL	+ classic linen + classic linen + metallic champagne + metallic champagne + stacking on 42"-high base frame		****	****
105	2	FT295.30			List : Sell :	\$108.00 \$31.32	\$216.00 \$62.64
		+Rail,Surface Support, f	rame 30V	V		Sell Discount %:	71.00
106	2	Finish FT29B.2	CN	+ metallic champagne	List :	\$45.00	\$90.00
		+Surface Ganging Brack	et,pair		Sell :	\$13.05 Sell Discount %:	\$26.10 71.00
107	2	FTS10.2496LS			List:	\$531.00	\$1,062.00
	_		g-Edge, L	am Top/Thermo Edge, 24D 96W, No Brkts	Sell :	\$153.99 Sell Discount %:	\$307.98 71.00
		Top Finish	LBN	+classic linen			
108	1	Edge Finish FTS10.3072LF	LBN	+ classic linen	List : Sell :	\$611.00 \$177.19	\$611.00 \$177.19

Page 13 of 64






Item	Qty.	Product		Unit	Extended
		+Rectangular Surface, Sq-Edge, Lam Top/Thermo Edge, 30D 72W, Frame Atch		Sell Discount %:	71.00
109	1	Top Finish LBN +classic linen Edge Finish LBN +classic linen FTS10.3072LS +Rectangular Surface, Sq-Edge, Lam Top/Thermo Edge, 30D 72W, No Brkts	List: Sell:	\$555.00 \$160.95 Sell Discount %:	\$555.00 \$160.95 71.00
110	1	Top Finish LBN + classic linen Edge Finish LBN + classic linen FV2A2.24FL + Open Support Leg, Archtrl Foot, Fxd Hght, Lft 24D	List: Sell:	\$451.00 \$130.79 Sell Discount %:	\$451.00 \$130.79 71.00
111	1	Surface Finish CN + metallic champagne FV2A2.24FR +Open Support Leg, Archtrl Foot, Fxd Hght, Rt 24D	List: Sell:	\$451.00 \$130.79 Sell Discount %:	\$451.00 \$130.79 71.00
112	2	Surface Finish CN + metallic champagne FV2E2.S30FL +Closed Support Leg,for Sq-Edge Surface, 30"D,Fxd Hght, Lam	List: Sell:	\$303.00 \$87.87 Sell Discount %:	\$606.00 \$175.74 71.00
113	4	Surface Finish LBN +classic linen FV43H.WM1548LWTL @Ovhd Stg Cab, Hinged Doors, Wall Mount, Lam Case/Doors, Finished Case Top,	List: Sell:	\$1,401.00 \$406.29 Sell Discount %:	\$5,604.00 \$1,625.16 71.00
114	4	Lock , 15H 48W Lock Option KA @keyed alike Case/Edge Finish WN @warm grey neutral Door/Edge Finish WN @warm grey neutral FV696.48 +Stiffener, 48W	List: Sell:	\$75.00 \$21.75 Sell Discount %:	\$300.00 \$87.00 71.00
115	1	FV696.57 +Stiffener, 57 3/8W	List: Sell:	\$75.00 \$21.75 Sell Discount %:	\$75.00 \$21.75 71.00
116	4	FV980.WM2948R +Tackboard,wall mntd,Tckble Fabric,Hrzntl 28 1/2H 48W	List: Sell:	\$473.00 \$137.17 Sell Discount %:	\$1,892.00 \$548.68 71.00
117	2	Fabric 1WS + whisper-Pr Cat 1 1WS_Colors 15 + whisper blueberry G6160.BB +Twist LED Task Light,Starter unit,Brkt Att	List : Sell :	\$530.00 \$153.70 Sell Discount %:	\$1,060.00 \$307.40 71.00
118	2	G6160.CB +Twist LED Task Light,Add-on unit,Brkt Att	List: Sell:	\$381.00 \$110.49 <i>Sell Discount %:</i>	\$762.00 \$220.98 71.00
119	2	LK14D.24BBF	List: Sell:	\$667.00 \$220.11	\$1,334.00 \$440.22





Item	Qty	Product				Unit	Extended
		+Ped Bar Pull,Surface A	tt 24D,Pto	d MtI Frnt,B/B/F		Sell Discount %:	67.00
120	2	Slides Paint/Steel Type Surface Finish Lock Pull Finish Base Height Drawer Interior LK14D.24FF	SR SS MT KA MS 2F 3M	+3/4-extension roller slides on box drawer, fu +smooth paint on smooth steel +medium tone +keyed alike +metallic silver +27 1/4" high (raised height) +drawer divider in one box drawer, pencil tra	y in one box dı <i>List :</i>	rawer, 2 file converter \$685.00	rs in file drawer \$1,370.00
		+Ped Bar Pull,Surface A	tt 24D,Pto	d Mtl Frnt,F/F	Sell :	\$226.05 <i>Sell Discount %:</i>	\$452.10 67.00
121	2	Slides Paint/Steel Type Surface Finish Lock Pull Finish Base Height Drawer Interior Y1300.30 @Hinged Cable Trough,	SB SS MT KA MS 2F 1M	+full-extension ball-bearing +smooth paint on smooth steel +medium tone +keyed alike +metallic silver +27 1/4" high (raised height) +2 file converters in each file drawer	List: Sell:	\$213.00 \$88.54 Sell Discount %;	\$426.00 \$177.08 58.43
122	1	Finish Y1500.606 +Pwr Plug Strip,6 AC ou	8Q itlets,6' l	@folkstone grey	List : Sell :	\$70.00 \$30.80 Sell Discount %:	\$70.00 \$30.80 56.00
123	1	Y1500.610 +Pwr Plug Strip,6 AC ou	ıtlets,10' l	r	List : Sell :	\$81.00 \$35.64 <i>Sell Discount %:</i>	\$81.00 \$35.64 56.00
				,	Subtotal:	List : Sell :	\$22,497.00 \$6,708.48
Alias 124		WS-14 1B2JK7- +Lock Plug and Key,Chr	ome UM :	Series	List : Sell :	\$10.00 \$2.90 Sell Discount %:	\$40.00 \$11.60 71.00
125	4	Key Number 1B2JK7- +Lock Plug and Key,Chr	237 come UM :	+key number 237 Series	List : Sell :	\$10.00 \$2.90 Sell Discount %:	\$40.00 \$11.60 71.00
126	2	Key Number FT110.4230N	238	+key number 238	List : Sell :	\$213.00 \$61.77	\$426.00 \$123.54
		+Frame,Base Covers, no	o knockou	uts 42H 30W		Sell Discount %;	71.00
127	4	Base Finish FT110.4242J	CN	+metallic champagne	List : Sell :	\$252.00 \$73.08	\$1,008.00 \$292.32
		+Frame,Base Covers, Pv	wr/Data k	nockouts 42H 42W		Sell Discount %:	71.00
		Base Finish	CN	+metallic champagne			






Item	Qty.	Product				Unit	Extended
128	2	FT112.30AP			List : Sell :	\$34.00 \$9.86	\$68.00 \$19.72
		+Frame Top Cap,Standa	ırd Ptd 30	W	sei :	\$9.80 Sell Discount %:	71.00
129	2	Surface Finish FT121.246	CN	+ metallic champagne	List : Sell :	\$65.00 \$18.85	\$130.00 \$37.70
		+Conn 90,Universal,2wa	ay,90 deg	-for 46H frames and lower	SGI .	Sell Discount %:	71.00
130	2	FT123.242BP			List: Sell;	\$59.00 \$17.11	\$118.00 \$34.22
		+Conn Cover 90-Deg, 2	Sides Cov	vered,Base Cover Ptd 42H	23,71	Sell Discount %:	71.00
131	2	Surface Finish FT126.2AP	CN	+metallic champagne	List : Sell :	\$33.00 \$9.57	\$66.00 \$19.14
		+Top Cap, Conn 90-Deg	, Connec	ts-2 Frame Top Caps, 90-Deg Ptd	Sc _{ii} .	Sell Discount %:	71.00
132	2	Surface Finish FT128.42	CN	+ metallic champagne	List : Sell :	\$26.00 \$7.54	\$52.00 \$15.08
		+Connection Hardware,	Frame-to	-Frame 42H	<i>331.</i>	Sell Discount %:	71.00
133	2	FT160.42BP			List : Sell :	\$62.00 \$17.98	\$124.00 \$35.96
		+Finished End,Base Cov	er Ptd 42	Н	Sc _{ii} .	Sell Discount %:	71.00
134	2	Surface Finish FT170.3030T	CN	+metallic champagne	List : Sell :	\$150.00 \$43.50	\$300.00 \$87.00
		+Lower Tile, Tackable F	abric 30H	30W		Sell Discount %:	71.00
135	4	Horizontal Bead Finish Surface Finish 2I_Colors FT170.3042T	CN 21 07	+ metallic champagne + grasscloth-Pr Cat 1 + grasscloth lea	List :	\$172.00	\$688.00
. 00	·	+Lower Tile, Tackable F	abric 30H	42W	Sell :	\$49.88 Sell Discount %:	\$199.52 71.00
		Horizontal Bead Finish Surface Finish	CN 2I	+metallic champagne +grasscloth-Pr Cat 1			
136	2	2I_Colors FT180.3730T	07	+grasscloth lea	List:	\$153.00	\$306.00
		+Tile,Full-Height,Tackal	ole Fabric	37H 30W	Sell :	\$44.37 Sell Discount %;	\$88.74 71.00
		Horizontal Bead Finish Fabric	CN 1WS	+ metallic champagne + whisper-Pr Cat 1			
137	4	1WS_Colors FT180.3742T	15	+whisper blueberry	List:	\$201.00	\$804.00 \$233.16
		+Tile,Full-Height,Tackable Fabric 37H 42W		Sell :	\$58.29 Sell Discount %:	71.00	
		Horizontal Bead Finish Fabric 1WS_Colors	CN 1WS 15	+ metallic champagne + whisper-Pr Cat 1 + whisper blueberry			





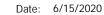
Item	Qty.	Product				Unit	Extended
138	2	FT181.0730T			List : Sell :	\$75.00	\$150.00
		+Upper Tile, Tackable Fa	abric 07H	30W	Sell :	\$21.75 Sell Discount %:	\$43.50 71.00
		Horizontal Bead Finish Surface Finish	CN 21	+metallic champagne +grasscloth-Pr Cat 1			
139	4	2I_Colors FT181.0742T	07	+ grasscloth lea	List : Sell :	\$83.00 \$24.07	\$332.00 \$96.28
		+Upper Tile, Tackable Fa	abric 07H	42W		Sell Discount %;	71.00
		Horizontal Bead Finish Surface Finish 21_Colors	CN 21 07	+ metallic champagne +grasscloth-Pr Cat 1 +grasscloth lea			
140	2	FT190.42			List : Sell :	\$70.00 \$20.30	\$140.00 \$40.60
		+Wall Start 42H			Scar .	Sell Discount %;	71.00
141	2	FT199.			List: Sell:	\$73.00 \$21.17	\$146.00 \$42.34
		+Cable Management Tro	ough			Sell Discount %:	71.00
142	2	FT280.84LP			List: Sell:	\$1,122.00 \$325.38	\$2,244.00 \$650.76
		+Trans Surf, Sq-Edge La	ım Top/T	hermo Edge Surf, Ptd Stndrd Top Cap 84W		Sell Discount %:	71.00
		Top Finish Edge Finish Top Cap Finish Stanchion Finish Application	LBN LBN CN CN JL	+classic linen +classic linen +metallic champagne +metallic champagne +stacking on 42"-high base frame			
143	1	FTS10.2460LS		.	List: Sell:	\$384.00 \$111.36	\$384.00 \$111.36
		+Rectangular Surface, Sq-Edge, Lam Top/Thermo Edge, 24D 60W, No Brkts				Sell Discount %:	71.00
144	1	Top Finish Edge Finish FTS10.2490LS	LBN LBN	+classic linen +classic linen	List : Sell :	\$529.00 \$153.41	\$529.00 \$153.41
		+Rectangular Surface,Se	q-Edge, L	am Top/Thermo Edge, 24D 90W, No Brkts	Sca .	Sell Discount %:	71.00
145	1	Top Finish Edge Finish FTS10.3096LF	LBN LBN	+ classic linen + classic linen	List : Sell :	\$776.00 \$225.04	\$776.00 \$225.04
		+Rectangular Surface,Se	q-Edge, L	am Top/Thermo Edge, 30D 96W, Frame Atch		Sell Discount %:	71.00
146	1	Top Finish Edge Finish FV2A2.24FL	LBN LBN	+ classic linen + classic linen	List : Sell :	\$451.00 \$130.79	\$451.00 \$130.79
		+Open Support Leg, Arch	ntrl Foot,l	Fxd Hght,Lft 24D	<i>.</i>	Sell Discount %;	71.00
147	1	Surface Finish FV2A2.24FR	CN	+metallic champagne	List: Sell:	\$451.00 \$130.79	\$451.00 \$130.79






Item	Qty.	Product				Unit	Extended
		+Open Support Leg, Archt	rl Foot,	Fxd Hght,Rt 24D		Sell Discount %:	71.00
148	1	Surface Finish FV2A2.30FL	CN	+metallic champagne	List: Sell:	\$474.00 \$137.46	\$474.00 \$137.46
		+Open Support Leg, Archt	rl Foot,	Fxd Hght,Lft 30D	con :	Sell Discount %:	71.00
149	1	Surface Finish FV2A2.30FR	CN	+ metallic champagne	List : Sell :	\$474.00 \$137.46	\$474.00 \$137.46
		+Open Support Leg,Archt	rl Foot,	Fxd Hght,Rt 30D		Sell Discount %:	71.00
150	1	Surface Finish FV43H.WM1542LWTL	CN	+ metallic champagne	List : Sell :	\$1,381.00 \$400.49	\$1,381.00 \$400.49
		Lock, 15H 42W		Vall Mount, Lam Case/Doors, Finished Case Top,		Sell Discount %;	71.00
151	1	Lock Option Case/Edge Finish Door/Edge Finish FV43H.WM1548LWTL	KA WN WN	@keyed alike @warm grey neutral @warm grey neutral	List:	\$1,401.00	\$1,401.00
		Lock, 15H 48W		Vall Mount, Lam Case/Doors, Finished Case Top,	Sell :	\$406.29 Sell Discount %:	\$406.29 71.00
152	1	Lock Option Case/Edge Finish Door/Edge Finish FV43H.WM1560LWTL	KA WN WN	@keyed alike@warm grey neutral@warm grey neutral	List :	\$1,764.00	\$1,764.00
		Lock, 15H 60W	Doors, V	Vall Mount, Lam Case/Doors, Finished Case Top,	Sell :	\$511.56 Sell Discount %:	\$511.56 71.00
153	1	Lock Option Case/Edge Finish Door/Edge Finish FV696.39	KA WN WN	@keyed alike@warm grey neutral@warm grey neutral	List:	\$75.00	\$75.00
155	'	+Stiffener, 38 5/8W			Sell :	\$21.75 Sell Discount %:	\$21.75 71.00
154	2	FV696.62			List:	\$75.00	\$150.00
		+Stiffener, 62 1/8W			Sell :	\$21.75 Sell Discount %;	\$43.50 71.00
155	2	FV696.67			List :	\$75.00 \$21.75	\$150.00 \$43.50
		+Stiffener, 66 3/4W			Sell :	Sell Discount %;	\$43.50 71.00
156	2	FV696.71			List : Sell :	\$75.00 \$21.75	\$150.00 \$43.50
		+Stiffener, 71 1/2W			<i>50,</i> 7	Sell Discount %:	71.00
157	1	FV980.WM2942R			List : Sell :	\$439.00 \$127.31	\$439.00 \$127.31
		+Tackboard,wall mntd,To	kble Fa	bric,Hrzntl 28 1/2H 42W	•	Sell Discount %:	71.00
		Fabric 1WS_Colors	1WS 15	+whisper-Pr Cat 1 +whisper blueberry			

100






Item	Qty.	Product				Unit	Extended
158	1	FV980.WM2948R			List : Sell :	\$473.00 \$137.17	\$473.00 \$137.17
		+Tackboard,wall mntd,1	Tckble Fal	oric,Hrzntl 28 1/2H 48W	Scar .	Sell Discount %:	71.00
159	1	Fabric 1WS_Colors FV980.WM2960R	1WS 15	+whisper-Pr Cat 1 +whisper blueberry	List:	\$578.00	\$578.00
		+Tackboard,wall mntd,	Tekhlo Fal	oric Hrzntl 28 1/2H 60M	Sell :	\$167.62 Sell Discount %:	\$167.62 71.00
		+ rackboard, wair mintd, i	CNDICTAL	DIE, HIZHU ZO 17ZH OOW		Sen Discourse 70.	71.00
160	1	Fabric 1WS_Colors G6160.AB	1WS 15	+whisper-Pr Cat 1 +whisper blueberry	List :	\$440.00	\$440.00
	·	+Twist LED Task Light,S	inale unit	Rrkt Att	Sell :	\$127.60 Sell Discount %:	\$127.60 71.00
		•	ingic unii	, DIKLALL			
161	1	G6160.BB			List : Sell :	\$530.00 \$153.70	\$530.00 \$153.70
		+Twist LED Task Light,S	tarter un	it,Brkt Att		Sell Discount %:	71.00
162	1	G6160.CB			List:	\$381.00	\$381.00
		+Twist LED Task Light,A	dd-on un	it,Brkt Att	Sell :	\$110.49 Sell Discount %:	\$110.49 71.00
163	2	LK14D.24FF			List:	\$685.00	\$1,370.00
		+Ped Bar Pull,Surface A	tt 24D,Pto	d Mtl Frnt,F/F	Sell :	\$226.05 Sell Discount %:	\$452.10 67.00
		Slides Paint/Steel Type Surface Finish Lock Pull Finish Base Height	SB SS MT KA MS 2F	+ full-extension ball-bearing + smooth paint on smooth steel + medium tone + keyed alike + metallic silver + 27 1/4" high (raised height)			
164	2	Drawer Interior LK14D.28BBF	1M	+2 file converters in each file drawer	List:	\$734.00	\$1,468.00
		+Ped Bar Pull,Surface A	tt 28D,Pto	d Mtl Frnt,B/B/F	Sell :	\$242.22 <i>Sell Discount %:</i>	\$484.44 67.00
		Slides Paint/Steel Type Surface Finish Lock Pull Finish Base Height	SR SS MT KA MS 2F	+ 3/4-extension roller slides on box drawer, full-ext + smooth paint on smooth steel + medium tone + keyed alike + metallic silver + 27 1/4" high (raised height)		ŭ	
165	1	Drawer Interior SA802058 Rectangular Surface	3M	+drawer divider in one box drawer, pencil tray in o	ne box dr <i>List :</i> <i>Sell :</i>	awer, 2 file converter \$876.00 \$254.04 <i>Sell Discount %:</i>	\$ In file drawer \$876.00 \$254.04 71.00
				Standard Product Reference:FTS10.3096LFLBNLBN Modified Product Reference::FTS10.3099LFLBNLBN Deviation::Width - Support Note Edge:S10.:squared-edge Depth:30:30" deep Width:99:99" wide Surface Material:L:laminate top/thermoplastic edge Attachment Bracket:F:Canvas frame attached surfa			





Item	Qty.	Product			Unit	Extended
			Top Finish:LBN:classic linen Edge Finish:LBN:classic linen Empty			
166	2	Y1300.30 @Hinged Cable Trough, 30D	Епірсу	List : Sell :	\$213.00 \$88.54 <i>Sell Discount %:</i>	\$426.00 \$177.08 58.43
167	2	Finish 8Q Y1500.610 +Pwr Plug Strip,6 AC outlets,10' I	@folkstone grey	List : Sell :	\$81.00 \$35.64 Sell Discount %;	\$162.00 \$71.28 56.00
				Subtotal:	List : Sell :	\$22,935.00 \$6,842.51
Alias	5 1 :	WS-15 1B2JK7-		List :	\$10.00	\$40.00
100	·	+Lock Plug and Key,Chrome UM Se	ries	Sell :	\$2.90 Sell Discount %:	\$11.60 71.00
169	4	Key Number 226 1B2JK7-	+key number 226	List : Sell :	\$10.00 \$2.90 Sell Discount %:	\$40.00 \$11.60 71.00
		+Lock Plug and Key,Chrome UM Se Key Number 227	+key number 227		Sell Discourt 70,	71.00
170	4	1B2JK7-		List : Sell :	\$10.00 \$2.90	\$40.00 \$11.60
		+Lock Plug and Key,Chrome UM Se	ries		Sell Discount %:	71.00
171	4	Key Number 228 1B2JK7- +Lock Plug and Key,Chrome UM Se	+key number 228	List : Sell :	\$10.00 \$2.90 <i>Sell Discount %:</i>	\$40.00 \$11.60 71.00
					Sen Discouric 70.	71.00
172	4	Key Number 229 1B2JK7-	+key number 229	List : Sell :	\$10.00 \$2.90	\$40.00 \$11.60
		+Lock Plug and Key,Chrome UM Se	ries		Sell Discount %:	71.00
173	4	Key Number 230 1B2JK7-	+key number 230	List : Sell :	\$10.00 \$2.90	\$40.00 \$11.60
		+Lock Plug and Key,Chrome UM Se	ries		Sell Discount %:	71.00
174	4	Key Number 231 FT110.4230J	+key number 231	List : Sell :	\$223.00 \$64.67	\$892.00 \$258.68
		+Frame,Base Covers, Pwr/Data kno	ockouts 42H 30W	SGII.	Sell Discount %:	71.00
175	6	Base Finish CN FT110.4230N	+ metallic champagne	List : Sell :	\$213.00 \$61.77	\$1,278.00 \$370.62
		+Frame,Base Covers, no knockouts	42H 30W	Sai .	Sell Discount %:	71.00
		Base Finish CN	+metallic champagne			





Item	Qty.	Product		Unit	Extended
176	4	FT110.4236N	List : Sell :	\$226.00 \$65.54	\$904.00 \$262.16
		+Frame,Base Covers, no knockouts 42H 36W	<i>341</i> .	Sell Discount %:	71.00
177	2	Base Finish CN + metallic champagne FT110.6830J	List : Sell :	\$259.00 \$75.11	\$518.00 \$150.22
		+Frame,Base Covers, Pwr/Data knockouts 68H 30W	CC# 1	Sell Discount %:	71.00
178	2	Base Finish CN + metallic champagne FT110.6830N	List : Sell :	\$246.00 \$71.34	\$492.00 \$142.68
		+Frame,Base Covers, no knockouts 68H 30W	20,, 1	Sell Discount %:	71.00
179	12	Base Finish CN + metallic champagne FT110.6836J	List : Sell :	\$274.00 \$79.46	\$3,288.00 \$953.52
		+Frame,Base Covers, Pwr/Data knockouts 68H 36W	<i>341.</i>	Sell Discount %:	71.00
180	2	Base Finish CN + metallic champagne FT110.6836N	List : Sell :	\$259.00 \$75.11	\$518.00 \$150.22
		+Frame,Base Covers, no knockouts 68H 36W	<i>56,11</i>	Sell Discount %:	71.00
181	14	Base Finish CN + metallic champagne FT112.30AP	List : Sell :	\$34.00 \$9.86	\$476.00 \$138.04
		+Frame Top Cap,Standard Ptd 30W		Sell Discount %:	71.00
182	18	Surface Finish CN + metallic champagne FT112.36AP	List : Sell :	\$38.00 \$11.02	\$684.00 \$198.36
		+Frame Top Cap,Standard Ptd 36W		Sell Discount %:	71.00
183	2	Surface Finish CN + metallic champagne FT121.246	List : Sell :	\$65.00 \$18.85	\$130.00 \$37.70
		+Conn 90,Universal,2way,90 deg-for 46H frames and lower		Sell Discount %:	71.00
184	2	FT121.257	List : Sell :	\$100.00 \$29.00	\$200.00 \$58.00
		+Conn 90,Universal,2way,90 deg-for 53H frames and higher		Sell Discount %;	71.00
185	4	FT121.357	List: Sell:	\$113.00 \$32.77	\$452.00 \$131.08
		+Conn 90,Universal,3way-for 53H frames and higher		Sell Discount %:	71.00
186	4	FT123.126NP	List:	\$53.00 \$15.37	\$212.00
		+Conn Cover 90-Deg, 1 Side Covered,No Base Ptd 26H (for use w/42H and 53H frames)	Sell :	\$15.37 Sell Discount %:	\$61.48 71.00
187	4	Surface Finish CN + metallic champagne FT123.168BP	List: Sell:	\$58.00 \$16.82	\$232.00 \$67.28
		+Conn Cover 90-Deg, 1 Side Covered,Base Cover Ptd 68H		Sell Discount %:	71.00






Item	Qty.	Product			Unit	Extended
188	2	Surface Finish CN FT123.242BP	+metallic champagne	List: Sell:	\$59.00 \$17.11	\$118.00 \$34.22
		+Conn Cover 90-Deg, 2 Sides C	overed,Base Cover Ptd 42H		Sell Discount %:	71.00
189	2	Surface Finish CN FT123.268BP	+metallic champagne	List : Sell :	\$72.00 \$20.88	\$144.00 \$41.76
		+Conn Cover 90-Deg, 2 Sides C	overed,Base Cover Ptd 68H		Sell Discount %:	71.00
190	2	Surface Finish CN FT123.326NP	+metallic champagne	List : Sell :	\$79.00 \$22.91	\$158.00 \$45.82
		+Conn Cover 90-Deg, 3 Sides C frames)	overed,No Base Ptd 26H (for use w/42H and 53H		Sell Discount %:	71.00
191	2	Surface Finish CN FT126.1AP	+metallic champagne	List : Sell :	\$33.00 \$9.57	\$66.00 \$19.14
		+Top Cap, Conn 90-Deg, Conn	ects-1 Frame Top Caps Ptd	Scii.	Sell Discount %:	71.00
192	2	Surface Finish CN FT126.2AP	+ metallic champagne	List:	\$33.00	\$66.00
		+Top Cap, Conn 90-Deg, Conne	ects-2 Frame Top Caps, 90-Deg Ptd	Sell :	\$9.57 Sell Discount %:	\$19.14 71.00
193	4	Surface Finish CN FT126.2BP	+ metallic champagne	List:	\$33.00	\$132.00
		+Top Cap, Conn 90-Deg, Conne	ects-2 Frame Top Caps, 180-Deg Ptd	Sell :	\$9.57 Sell Discount %:	\$38.28 71.00
194	8	Surface Finish CN FT128.42	+ metallic champagne	List:	\$26.00	\$208.00
		+Connection Hardware, Frame-	to-Frame 42H	Sell :	\$7.54 Sell Discount %:	\$60.32 71.00
195	10	FT128.68		List: Sell:	\$35.00 \$10.15	\$350.00 \$101.50
		+Connection Hardware, Frame-	to-Frame 68H		Sell Discount %:	71.00
196	1	FT140.06		List: Sell:	\$186.00 \$53.94	\$186.00 \$53.94
		+Power Entry, External Direct C	onnect 6'long		Sell Discount %:	71.00
197	1	Wiring Type LZ FT140.12	+PVC-free	List:	\$250.00 \$72.50	\$250.00 \$72.50
		+Power Entry, External Direct Connect 12'long		Sell :	Sell Discount %:	71.00
198	6	Wiring Type LZ FT150.30	+PVC-free	List:	\$140.00	\$840.00
		+Base Power Harness 30W		Sell :	\$40.60 Sell Discount %:	\$243.60 71.00
199	12	Wiring Type LZ FT150.36	+PVC-free	List: Sell:	\$145.00 \$42.05	\$1,740.00 \$504.60






Item	Qty.	Product				Unit	Extended
	-	+Base Power Harness 36	5W			Sell Discount %:	71.00
200	2	Wiring Type FT151. +Power Harness Extende	LZ er	+ PVC-free	List : Sell :	\$31.00 \$8.99 Sell Discount <i>%</i> :	\$62.00 \$17.98 71.00
201	2	FT155.A +15 Amp Receptacle 4 C	ircuit, Du	uplex, Circuit A 6/Pkg	List: Sell:	\$192.00 \$55.68 <i>Sell Discount %:</i>	\$384.00 \$111.36 71.00
202	2	Finish FT155.B +15 Amp Receptacle 4 C	WN Circuit, Du	+warm grey neutral uplex, Circuit B 6/Pkg	List : Sell :	\$192.00 \$55.68 Sell Discount %:	\$384.00 \$111.36 71.00
203	6	Finish FT160.42BP +Finished End,Base Cov	WN er Ptd 42	+warm grey neutral	List : Sell :	\$62.00 \$17.98 Sell Discount <i>%</i> :	\$372.00 \$107.88 71.00
204	2	Surface Finish FT160.68BP +Finished End,Base Cov	CN er Ptd 68	+metallic champagne	List ; Sell :	\$75.00 \$21.75 Sell Discount %:	\$150.00 \$43.50 71.00
205	2	Surface Finish FT162.30 +Power Entry,Retrofit Ba	CN ase Covei	+ metallic champagne	List: Sell:	\$47.00 \$13.63 Sell Discount %:	\$94.00 \$27.26 71.00
206	16	Finish FT180.3730T +Tile,Full-Height,Tackab	CN ole Fabric	+ metallic champagne 37H 30W	List : Sell :	\$153.00 \$44.37 Sell Discount %:	\$2,448.00 \$709.92 71.00
207	6	Horizontal Bead Finish Fabric 1WS_Colors FT180.3736T +Tile,Full-Height,Tackab	CN 1WS 15 ble Fabric	+metallic champagne +whisper-Pr Cat 1 +whisper blueberry	List : Sell :	\$188.00 \$54.52 Sell Discount %:	\$1,128.00 \$327.12 71.00
208	4	Horizontal Bead Finish Fabric 1WS_Colors FT180.5230T +Tile,Full-Height,Tackab	CN 1WS 15 ble Fabric	+ metallic champagne + whisper-Pr Cat 1 + whisper blueberry 52H 30W	List : Sell :	\$190.00 \$55.10 Sell Discount %:	\$760.00 \$220.40 71.00
209	8	Horizontal Bead Finish Fabric 2I_Colors FT180.5236T +Tile,Full-Height,Tackab	CN 2I 07 ole Fabric	+ metallic champagne + grasscloth-Pr Cat 1 + grasscloth lea 52H 36W	List : Sell :	\$239.00 \$69.31 Sell Discount %:	\$1,912.00 \$554.48 71.00





Item	Qty.	Product				Unit	Extended
		Horizontal Bead Finish Fabric 21_Colors	CN 21 07	+ metallic champagne + grasscloth-Pr Cat 1 + grasscloth lea			
210	4	FT180.6330T	07	+ grassciouri iea	List : Sell :	\$215.00 \$62.35	\$860.00 \$249.40
		+Tile,Full-Height,Tackal	ole Fabric	63H 30W	SGI.	Sell Discount %:	71.00
211	14	Horizontal Bead Finish Fabric 1WS_Colors FT180.6336T	CN 1WS 15	+ metallic champagne + whisper-Pr Cat 1 + whisper blueberry	List : Sæll ;	\$273.00 \$79.17	\$3,822.00 \$1,108.38
		+Tile,Full-Height,Tackal	ole Fabric	63H 36W		Sell Discount %:	71.00
		Horizontal Bead Finish Fabric 1WS_Colors	CN 1WS 15	+metallic champagne +whisper-Pr Cat 1 +whisper blueberry			
212	4	FT181.1130T			List : Sell :	\$85.00 \$24.65	\$340.00 \$98.60
		+Upper Tile, Tackable Fa	abric 11H	30W		Sell Discount %:	71.00
		Horizontal Bead Finish Surface Finish 21_Colors	CN 21 07	+metallic champagne +grasscloth-Pr Cat 1 +grasscloth lea			
213	8	FT181.1136T			List : Sell :	\$92.00 \$26.68	\$736.00 \$213.44
		+Upper Tile, Tackable Fa				Sell Discount %;	71.00
214	,	Horizontal Bead Finish Surface Finish 21_Colors	CN 21 07	+metallic champagne +grasscloth-Pr Cat 1 +grasscloth lea	l inte	¢72.00	¢420.00
214	6	FT199. +Cable Management Tro	nuah		List : Sell :	\$73.00 \$21.17 <i>Sell Discount %;</i>	\$438.00 \$127.02 71.00
0.45	0	•	ougii		liak.		
215	3	FT290.30L	20" doo	n curface lft hnd	List : Sell :	\$38.00 \$11.02 <i>Sell Discount %;</i>	\$114.00 \$33.06 71.00
		+Surface Cantilever, for				Sen Discount 70.	71.00
216	3	Finish FT290.30L	RS	+ ironstone	List : Sell :	\$38.00 \$11.02	\$114.00 \$33.06
		+Surface Cantilever, for	30"- dee	p surface,Ift-hnd	Scil .	Sell Discount %:	71.00
217	3	Finish FT290.30R	RS	+ironstone	List : Sell :	\$38.00 \$11.02	\$114.00 \$33.06
		+Surface Cantilever, for	30"- dee	p surface,rt-hnd	Sai.	Sell Discount %;	71.00
218	6	Finish FT29B.2	RS	+ ironstone	List : Sell :	\$45.00 \$13.05	\$270.00 \$78.30
		+Surface Ganging Brack	et,pair		3311	Sell Discount %:	71.00
219	6	FTS10.2466LS			List : Sell :	\$431.00 \$124.99	\$2,586.00 \$749.94






#Rectangular Surface, Sq-Edge, Lam Top/Thermo Edge, 30D 72W, Frame Atch Top Finish LBN + classic linen Edge Finish LBN + classic linen 221 12 FV43H.F81536LWTL @Ovhd Stg Cab, Hinged Doors, Canvas Frm Connect, Lam Case/Doors, Finished Case Top, Lock, 15H 36W Lock Option KA @keyed alike Case/Edge Finish WN @warm grey neutral Door/Edge Finish WN @warm grey neutral 222 6 FV696.43	3,666.00 1,063.14 00 1,640.00 1,245.60
Edge Finish	1,063.14 00 1,640.00 1,245.60
220 6 FTS10.3072LF +Rectangular Surface, Sq-Edge, Lam Top/Thermo Edge, 30D 72W, Frame Atch Top Finish LBN + classic linen Edge Finish Sdl: \$1,220.00 \$1.3dl. Sdl: \$353.80 \$3.3dl. Sdl: \$353.80	1,063.14 00 1,640.00 1,245.60
#Rectangular Surface, Sq-Edge, Lam Top/Thermo Edge, 30D 72W, Frame Atch Top Finish	1,063.14 00 1,640.00 1,245.60
Top Finish	1,640.00 1,245.60
Edge Finish	1,245.60
Edge Finish LBN +classic linen 221 12 FV43H.F81536LWTL	1,245.60
@Ovhd Stg Cab, Hinged Doors, Canvas Frm Connect, Lam Case/Doors, Finished Case Top, Lock, 15H 36W Lock Option KA @keyed allike Case/Edge Finish WN @warm grey neutral Door/Edge Finish WN @warm grey neutral 222 6 FV696.43 +Stiffener, 43 1/4W 223 6 G6160.BB +Twist LED Task Light, Starter unit, Brkt Att 224 6 G6160.CB +Twist LED Task Light, Add-on unit, Brkt Att 225 6 LK14D.24FF +Ped Bar Pull, Surface Att 24D, Ptd Mtl Frnt, F/F Slides SB +full-extension ball-bearing Paint/Steel Type SS +smooth paint on smooth steel	1,245.60
@Ovhd Stg Cab, Hinged Doors, Canvas Frm Connect, Lam Case/Doors, Finished Case Top, Lock, 15H 36W Lock Option KA @keyed alike Case/Edge Finish WN @warm grey neutral Door/Edge Finish WN @warm grey neutral 222 6 FV696.43 +Stiffener, 43 1/4W 223 6 G6160.BB +Twist LED Task Light, Starter unit, Brkt Att 224 6 G6160.CB +Twist LED Task Light, Add-on unit, Brkt Att 225 6 LK14D.24FF +Ped Bar Pull, Surface Att 24D, Ptd Mtl Frnt, F/F Slides SB +full-extension ball-bearing Paint/Steel Type SS +smooth paint on smooth steel	
Lock Option	
Case/Edge Finish	
Door/Edge Finish WN @warm grey neutral List: \$75.00 \$21.75 \$2	
+Stiffener, 43 1/4W 223	
+Stiffener, 43 1/4W 223	\$450.00
223 6 G6160.BB	\$130.50 00
+Twist LED Task Light, Starter unit, Brkt Att 224 6 G6160.CB +Twist LED Task Light, Add-on unit, Brkt Att 225 6 LK14D.24FF +Ped Bar Pull, Surface Att 24D, Ptd Mtl Frnt, F/F Slides SB +full-extension ball-bearing Paint/Steel Type SS +smooth paint on smooth steel 226 5 Sell: \$153.70 Sell Discount %: 71.00 \$28 \$381.00 \$30 \$28 \$110.49 \$28 \$110.49 \$381.00 \$30 \$38 \$10.00 \$40 \$10.0	
+ Twist LED Task Light, Starter unit, Brkt Att 224 6 G6160.CB + Twist LED Task Light, Add-on unit, Brkt Att 225 6 LK14D.24FF + Ped Bar Pull, Surface Att 24D, Ptd Mtl Frnt, F/F Slides SB + full-extension ball-bearing Paint/Steel Type SS + smooth paint on smooth steel	3,180.00
224 6 G6160.CB	\$922.20)0
+Twist LED Task Light,Add-on unit,Brkt Att 225 6 LK14D.24FF +Ped Bar Pull,Surface Att 24D,Ptd Mtl Frnt,F/F Slides SB +full-extension ball-bearing Paint/Steel Type SS +smooth paint on smooth steel	
+Twist LED Task Light,Add-on unit,Brkt Att 225 6 LK14D.24FF +Ped Bar Pull,Surface Att 24D,Ptd Mtl Frnt,F/F Slides SB +full-extension ball-bearing Paint/Steel Type SS +smooth paint on smooth steel	2,286.00
225 6 LK14D.24FF +Ped Bar Pull, Surface Att 24D, Ptd Mtl Frnt, F/F Slides SB +full-extension ball-bearing Paint/Steel Type SS +smooth paint on smooth steel	\$662.94)0
+Ped Bar Pull, Surface Att 24D, Ptd Mtl Frnt, F/F Slides SB +full-extension ball-bearing Paint/Steel Type SS +smooth paint on smooth steel	
+Ped Bar Pull, Surface Att 24D, Ptd Mtl Frnt, F/F Sell Discount %: 67.0 Slides SB +full-extension ball-bearing Paint/Steel Type SS +smooth paint on smooth steel	1,110.00
Slides SB +full-extension ball-bearing Paint/Steel Type SS +smooth paint on smooth steel	1,356.30
Paint/Steel Type SS +smooth paint on smooth steel	
Lock KA +keyed alike	
Pull Finish MS + metallic silver	
Base Height 2F +27 1/4" high (raised height)	
Drawer Interior 1M +2 file converters in each file drawer 226 6 LK14D.28BBF	1,404.00
<i>Sell:</i> \$242.22 \$	1,453.32
+Ped Bar Pull, Surface Att 28D, Ptd Mtl Frnt, B/B/F Sell Discount %: 67.0	10
Slides SR +3/4-extension roller slides on box drawer, full-extension ball bearing on file drawer	
Paint/Steel Type SS +smooth paint on smooth steel	
Surface Finish MT +medium tone	
Lock KA +keyed alike Pull Finish MS +metallic silver	
Pull Finish MS +metallic silver Base Height 2F +27 1/4" high (raised height)	
Drawer Interior 3M +drawer divider in one box drawer, pencil tray in one box drawer, 2 file converters in file	drawer
	1,598.00 073.98
Alias 1: WS-3	013.98
227 2 1B2JK7- List: \$10.00	

\$5.80


\$2.90

Sell:






Item	Qty.	Product					Unit	Extended
		+Lock Plug and	l Key,Chro	me UM S	eries		Sell Discount %:	71.00
228	2	Key N 1B2JK7- +Lock Plug and	lumber I Key,Chro	226 me UM Se	+key number 226	List : Sell :	\$10.00 \$2.90 Sell Discount %:	\$20.00 \$5.80 71.00
229	2	Key N 1B2JK7- +Lock Plug and	lumber Key,Chro	227 me UM Se	+key number 227	List : Sell :	\$10.00 \$2.90 Sell Discount %:	\$20.00 \$5.80 71.00
230	2		lumber	228	+key number 228	List : Sell :	\$10.00 \$2.90 Sell Discount %:	\$20.00 \$5.80 71.00
231	2	Key N 1B2JK7- +Lock Plug and	lumber I Key,Chro	229 me UM Se	+key number 229	List : Sell :	\$10.00 \$2.90 Sell Discount %:	\$20.00 \$5.80 71.00
232	2	Key N 1B2JK7- +Lock Plug and	lumber I Key,Chro	229 me UM Se	+key number 229	List : Sell :	\$10.00 \$2.90 Sell Discount %:	\$20.00 \$5.80 71.00
233	2	Key N 1B2JK7- +Lock Plug and	lumber I Key,Chro	230 me UM Se	+key number 230	List : Sell :	\$10.00 \$2.90 Sell Discount %:	\$20.00 \$5.80 71.00
234	5	Key N 1B2JK7- +Lock Plug and	lumber I Key,Chro	230 me UM Se	+key number 230	List : Sell :	\$10.00 \$2.90 Sell Discount %:	\$50.00 \$14.50 71.00
235	2	Key N 1B2JK7- +Lock Plug and	lumber I Key,Chro	231 me UM Se	+key number 231	List : Sell :	\$10.00 \$2.90 Sell Discount %:	\$20.00 \$5.80 71.00
236	5	Key N 1B2JK7- +Lock Plug and	lumber I Key,Chro		+key number 231	List : Sell :	\$10.00 \$2.90 Sell Discount %:	\$50.00 \$14.50 71.00
237	2	Key N 1B2JK7- +Lock Plug and	lumber I Key,Chro	232 me UM Se	+key number 232	List: Sell:	\$10.00 \$2.90 Sell Discount %:	\$20.00 \$5.80 71.00
238	5	Key N 1B2JK7-	lumber	232	+key number 232	List : Sell :	\$10.00 \$2.90	\$50.00 \$14.50






Item	Qty.	Product				Unit	Extended
		+Lock Plug and Key,Chr	ome UM S	Series		Sell Discount %:	71.00
239	2	Key Number 1B2JK7-	233	+ key number 233	List : Sell :	\$10.00 \$2.90	\$20.00 \$5.80
		+Lock Plug and Key,Chr	ome UIVI :	series		Sell Discount %:	71.00
240	5	Key Number 1B2JK7-	233	+key number 233	List : Sell :	\$10.00 \$2.90	\$50.00 \$14.50
		+Lock Plug and Key,Chr	ome UM S	Series		Sell Discount %:	71.00
241	2	Key Number 1B2JK7-	234	+key number 234	List : Sell :	\$10.00 \$2.90	\$20.00 \$5.80
		+Lock Plug and Key,Chr	ome UM S	Series		Sell Discount %:	71.00
242	5	Key Number 1B2JK7-	234	+key number 234	List : Sell :	\$10.00 \$2.90	\$50.00 \$14.50
		+Lock Plug and Key,Chr	ome UM S	Series		Sell Discount %:	71.00
243	2	Key Number 1B2JK7-	235	+key number 235	List : Sell :	\$10.00 \$2.90	\$20.00 \$5.80
		+Lock Plug and Key,Chr	ome UM S	Series	J 3.1	Sell Discount %:	71.00
244	3	Key Number 1B2JK7-	235	+key number 235	List : Sell :	\$10.00 \$2.90	\$30.00 \$8.70
		+Lock Plug and Key,Chr	ome UM S	Series		Sell Discount %:	71.00
245	2	Key Number 1B2JK7-	236	+key number 236	List : Sell :	\$10.00 \$2.90	\$20.00 \$5.80
		+Lock Plug and Key,Chr	ome UM S	Series		Sell Discount %:	71.00
246	2	Key Number 1B2JK7-	236	+key number 236	List : Sell :	\$10.00 \$2.90	\$20.00 \$5.80
		+Lock Plug and Key,Chr	ome UM S	Series		Sell Discount %:	71.00
247	2	Key Number 1B2JK7-	237	+key number 237	List : Sell :	\$10.00 \$2.90	\$20.00 \$5.80
		+Lock Plug and Key,Chr	ome UM S	Series	3.41.	Sell Discount %:	71.00
248	2	Key Number 1B2JK7-	238	+key number 238	List : Sell :	\$10.00 \$2.90	\$20.00 \$5.80
		+Lock Plug and Key,Chr	ome UM S	Series	SCII.	Sell Discount %:	71.00
249	2	Key Number 1B2JK7-	241	+key number 241	List : Sell :	\$10.00 \$2.90	\$20.00 \$5.80






## Lock Plug and Key, Chrome UM Series Key Number 243	Item	Qty.	Product				Unit	Extended
2			+Lock Plug and Key,Chr	ome UM S	Series		Sell Discount %;	71.00
2	250	2	1B2JK7-		-	List : Sell :	\$2.90	\$20.00 \$5.80
2			+Lock Plug and Key,Chr	ome uivi s	series		Seli Discouric %;	71.00
Key Number 244	251	2	1B2JK7-		-		\$2.90	\$20.00 \$5.80
252 2 182JK7-			+Lock Plug and Key,Chr	ome UM S	series		Sell Discount %;	71.00
Second	252	2		244	+key number 244			\$20.00 \$5.80
253 2 1B2JK7-			+Lock Plug and Key,Chr	ome UM S	Series		Sell Discount %:	71.00
Key Number 246	253	2	1B2JK7-				\$2.90	\$20.00 \$5.80
Self			+Lock Plug and Key,Chr	ome UM S	Series		Sell Discount %:	71.00
Base Finish CN	254	2		246	+key number 246			\$426.00 \$123.54
255 2 FT110.4224N			+Frame,Base Covers, Pv	vr/Data k	nockouts 42H 24W			
#Frame,Base Covers, no knockouts 42H 24W Base Finish CN + metallic champagne List: \$202.00 \$20 \$20 \$20 \$20 \$20 \$20 \$20 \$20 \$20 \$20	255	2		CN	+metallic champagne			\$404.00 \$117.16
256			+Frame,Base Covers, no	knockou	ts 42H 24W	33,,,		
#Frame, Base Covers, no knockouts 42H 24W Base Finish CN + metallic champagne 257 1 FT110.4224N #Frame, Base Covers, no knockouts 42H 24W Base Finish CN + metallic champagne 258 9 FT110.4224N #Frame, Base Covers, no knockouts 42H 24W Base Finish CN + metallic champagne 258 9 FT110.4224N #Frame, Base Covers, no knockouts 42H 24W Base Finish CN + metallic champagne 259 4 FT110.4230J #Base Finish CN + metallic champagne 259 4 FT110.4230J #Frame, Base Covers, Pwr/Data knockouts 42H 30W Base Finish CN + metallic champagne 260 4 FT110.4230J #Base Finish CN + metallic champagne ### Sell Discount %: 71.00 ### Sell Discount %: 7	256	1		CN	+metallic champagne			\$202.00 \$58.58
257 1 FT110.4224N List: \$202.00 \$200			+Frame,Base Covers, no	knockou	ts 42H 24W			
+Frame, Base Covers, no knockouts 42H 24W Base Finish CN + metallic champagne 258 9 FT110.4224N Frame, Base Covers, no knockouts 42H 24W Base Finish CN + metallic champagne 259 4 FT110.4230J Frame, Base Covers, Pwr/Data knockouts 42H 30W Base Finish CN + metallic champagne 260 4 FT110.4230J Base Finish CN + metallic champagne 260 4 FT110.4230J Base Finish CN + metallic champagne 260 4 FT110.4230J Base Finish CN + metallic champagne 260 4 FT110.4230J Base Finish CN + metallic champagne 260 4 FT110.4230J List: \$223.00 \$89	257	1		CN	+metallic champagne			\$202.00 \$58.58
258 9 FT110.4224N +Frame, Base Covers, no knockouts 42H 24W Base Finish CN + metallic champagne 259 4 FT110.4230J +Frame, Base Covers, Pwr/Data knockouts 42H 30W Base Finish CN + metallic champagne 260 4 FT110.4230J List: \$223.00 \$89 Sell: \$64.67 \$25 Sell Discount %: 71.00 List: \$223.00 \$89 List: \$223.00 \$89			+Frame,Base Covers, no	knockou	ts 42H 24W			
+Frame,Base Covers, no knockouts 42H 24W Base Finish CN + metallic champagne 259 4 FT110.4230J List: \$223.00 \$89 Sell Discount %: 71.00 List: \$223.00 \$89 Sell Discount %: 71.00 Base Finish CN + metallic champagne 260 4 FT110.4230J List: \$223.00 \$89	258	9		CN	+metallic champagne			\$1,818.00 \$527.22
259 4 FT110.4230J			+Frame,Base Covers, no	knockou	ts 42H 24W	Sai.		
+Frame,Base Covers, Pwr/Data knockouts 42H 30W Base Finish CN +metallic champagne 260 4 FT110.4230J List: \$223.00 \$89	259	4		CN	+metallic champagne			\$892.00 \$258.68
260 4 FT110.4230J <i>List:</i> \$223.00 \$89			+Frame,Base Covers, Pv	vr/Data k	nockouts 42H 30W	· - ·		
	260	4		CN	+ metallic champagne			\$892.00 \$258.68

110






Item	Qty.	Product				Unit	Extended
	-	+Frame,Base Covers, Pv	vr/Data k	nockouts 42H 30W		Sell Discount %;	71.00
261	2	Base Finish FT110.4230J	CN	+metallic champagne	List : Sell :	\$223.00 \$64.67	\$446.00 \$129.34
		+Frame,Base Covers, Pv	vr/Data k	nockouts 42H 30W		Sell Discount %:	71.00
262	9	Base Finish FT110.4230J	CN	+ metallic champagne	List : Sell :	\$223.00 \$64.67	\$2,007.00 \$582.03
		+Frame,Base Covers, Pv	vr/Data k	nockouts 42H 30W		Sell Discount %:	71.00
263	3	Base Finish FT110.4230N	CN	+metallic champagne	List : Sell :	\$213.00 \$61.77	\$639.00 \$185.31
		+Frame,Base Covers, no	knockou	its 42H 30W		Sell Discount %:	71.00
264	1	Base Finish FT110.4230N	CN	+metallic champagne	List : Sell :	\$213.00 \$61.77	\$213.00 \$61.77
		+Frame,Base Covers, no	knockou	its 42H 30W		Sell Discount %:	71.00
265	4	Base Finish FT110.4230N	CN	+metallic champagne	List : Sell :	\$213.00 \$61.77	\$852.00 \$247.08
		+Frame,Base Covers, no	knockou	its 42H 30W	<i>56,7.</i>	Sell Discount %:	71.00
266	3	Base Finish FT110.4230N	CN	+metallic champagne	List : Sell :	\$213.00 \$61.77	\$639.00 \$185.31
		+Frame,Base Covers, no	knockou	its 42H 30W	55,, /	Sell Discount %:	71.00
267	1	Base Finish FT110.4230N	CN	+metallic champagne	List : Sell ;	\$213.00 \$61.77	\$213.00 \$61.77
		+Frame,Base Covers, no	knockou	its 42H 30W	55,,,	Sell Discount %:	71.00
268	3	Base Finish FT110.4230N	CN	+metallic champagne	List : Sell ;	\$213.00 \$61.77	\$639.00 \$185.31
		+Frame,Base Covers, no	knockou	its 42H 30W	55,,,	Sell Discount %:	71.00
269	17	Base Finish FT110.4230N	CN	+ metallic champagne	List : Sell :	\$213.00 \$61.77	\$3,621.00 \$1,050.09
		+Frame,Base Covers, no	knockou	its 42H 30W	<i>38</i> .	Sell Discount %;	71.00
270	8	Base Finish FT110.4236J	CN	+ metallic champagne	List : Sell :	\$238.00 \$69.02	\$1,904.00 \$552.16
		+Frame,Base Covers, Pv	vr/Data k	nockouts 42H 36W	Sai.	Sell Discount %:	71.00
271	8	Base Finish FT110.4236J	CN	+metallic champagne	List : Sell :	\$238.00 \$69.02	\$1,904.00 \$552.16






Item	Qty.	Product				Unit	Extended
		+Frame,Base Covers, Pv	vr/Data k	nockouts 42H 36W		Sell Discount %:	71.00
272	3	Base Finish FT110.4236J +Frame,Base Covers, Pv	CN vr/Data k	+metallic champagne nockouts 42H 36W	List : Sell :	\$238.00 \$69.02 Sell Discount %:	\$714.00 \$207.06 71.00
273	26	Base Finish FT110.4236J +Frame,Base Covers, Pv	CN vr/Data k	+metallic champagne nockouts 42H 36W	List : Sell :	\$238.00 \$69.02 Sell Discount %:	\$6,188.00 \$1,794.52 71.00
274	1	Base Finish FT110.4236N +Frame,Base Covers, no	CN) knockou	+metallic champagne	List : Sell :	\$226.00 \$65.54 Sell Discount %:	\$226.00 \$65.54 71.00
275	5	Base Finish FT110.4236N +Frame,Base Covers, no	CN knockou	+metallic champagne	List : Sell :	\$226.00 \$65.54 Sell Discount %:	\$1,130.00 \$327.70 71.00
276	2	Base Finish FT110.4242N +Frame,Base Covers, no	CN) knockou	+metallic champagne	List : Sell :	\$240.00 \$69.60 <i>Sell Discount %:</i>	\$480.00 \$139.20 71.00
277	2	Base Finish FT112.24AP +Frame Top Cap,Standa	CN ard Ptd 24	+ metallic champagne	List : Sell :	\$31.00 \$8.99 Sell Discount %:	\$62.00 \$17.98 71.00
278	3	Surface Finish FT112.24AP +Frame Top Cap,Standa	CN ard Ptd 24	+metallic champagne	List : Sell :	\$31.00 \$8.99 Sell Discount %:	\$93.00 \$26.97 71.00
279	1	Surface Finish FT112.24AP +Frame Top Cap,Standa	CN ard Ptd 24	+metallic champagne	List : Sell :	\$31.00 \$8.99 Sell Discount %:	\$31.00 \$8.99 71.00
280	9	Surface Finish FT112.24AP +Frame Top Cap,Standa	CN ard Ptd 24	+ metallic champagne	List : Sell :	\$31.00 \$8.99 <i>Sell Discount %:</i>	\$279.00 \$80.91 71.00
281	7	Surface Finish FT112.30AP +Frame Top Cap,Standa	CN ard Ptd 30	+ metallic champagne	List : Sell :	\$34.00 \$9.86 <i>Sell Discount %:</i>	\$238.00 \$69.02 71.00
282	5	Surface Finish FT112.30AP	CN	+metallic champagne	List : Sell :	\$34.00 \$9.86	\$170.00 \$49.30






Item	Qty.	Product				Unit	Extended
	-	+Frame Top Cap,Standa	rd Ptd 30	W		Sell Discount %;	71.00
283	7	Surface Finish FT112.30AP +Frame Top Cap,Standa	CN ard Ptd 30	+ metallic champagne	List : Sell :	\$34.00 \$9.86 Sell Discount %:	\$238.00 \$69.02 71.00
284	3	Surface Finish FT112.30AP +Frame Top Cap,Standa	CN ord Ptd 30	+metallic champagne	List : Sell :	\$34.00 \$9.86 Sell Discount %:	\$102.00 \$29.58 71.00
285	3	Surface Finish FT112.30AP +Frame Top Cap,Standa	CN ord Ptd 30	+metallic champagne	List : Sell :	\$34.00 \$9.86 Sell Discount %;	\$102.00 \$29.58 71.00
286	26	Surface Finish FT112.30AP +Frame Top Cap,Standa	CN ord Ptd 30	+ metallic champagne	List : Sell :	\$34.00 \$9.86 Sell Discount %:	\$884.00 \$256.36 71.00
287	8	Surface Finish FT112.36AP +Frame Top Cap,Standa	CN ord Ptd 36	+ metallic champagne	List : Sell :	\$38.00 \$11.02 Sell Discount %:	\$304.00 \$88.16 71.00
288	8	Surface Finish FT112.36AP +Frame Top Cap,Standa	CN ord Ptd 36	+metallic champagne	List : Sell :	\$38.00 \$11.02 Sell Discount %:	\$304.00 \$88.16 71.00
289	3	Surface Finish FT112.36AP +Frame Top Cap,Standa	CN ord Ptd 36	+ metallic champagne	List : Sell :	\$38.00 \$11.02 Sell Discount %:	\$114.00 \$33.06 71.00
290	1	Surface Finish FT112.36AP +Frame Top Cap,Standa	CN ird Ptd 36	+metallic champagne	List : Sell :	\$38.00 \$11.02 Sell Discount %:	\$38.00 \$11.02 71.00
291	31	Surface Finish FT112.36AP +Frame Top Cap,Standa	CN ord Ptd 36	+ metallic champagne	List : Sell :	\$38.00 \$11.02 Sell Discount %:	\$1,178.00 \$341.62 71.00
292	2	Surface Finish FT112.42AP +Frame Top Cap,Standa	CN ord Ptd 42	+metallic champagne	List : Sell :	\$43.00 \$12.47 <i>Sell Discount %:</i>	\$86.00 \$24.94 71.00
293	5	Surface Finish FT121.246	CN	+ metallic champagne	List : Sell :	\$65.00 \$18.85	\$325.00 \$94.25





Item	Qty.	Product		Unit	Extended
		+Conn 90,Universal,2way,90 deg-for 46H frames and lower		Sell Discount %:	71.00
294	5	FT121.246	List : Sell :	\$65.00 \$18.85	\$325.00 \$94.25
		+Conn 90,Universal,2way,90 deg-for 46H frames and lower	<i></i>	Sell Discount %:	71.00
295	2	FT121.246	List : Sell :	\$65.00 \$18.85	\$130.00 \$37.70
		+Conn 90,Universal,2way,90 deg-for 46H frames and lower	Seli.	Sell Discount %:	71.00
296	1	FT121.246	List:	\$65.00 \$10.05	\$65.00
		+Conn 90,Universal,2way,90 deg-for 46H frames and lower	Sell :	\$18.85 Sell Discount %:	\$18.85 71.00
297	16	FT121.246	List:	\$65.00	\$1,040.00
		+Conn 90,Universal,2way,90 deg-for 46H frames and lower	Sell :	\$18.85 Sell Discount %:	\$301.60 71.00
298	2	FT121.346	List:	\$76.00 \$33.04	\$152.00
		+Conn 90,Universal,3way-for 46H frames and lower	Sell :	\$22.04 Sell Discount %:	\$44.08 71.00
299	8	FT121.346	List:	\$76.00 \$33.04	\$608.00
		+Conn 90,Universal,3way-for 46H frames and lower	Sell :	\$22.04 Sell Discount %:	\$176.32 71.00
300	2	FT123.142BP	List : Sell :	\$44.00 \$12.76	\$88.00 \$25.52
		+Conn Cover 90-Deg, 1 Side Covered,Base Cover Ptd 42H	Seli.	Sell Discount %:	71.00
301	8	Surface Finish CN + metallic champagne FT123.142BP	List :	\$44.00	\$352.00
301	O	+Conn Cover 90-Deg, 1 Side Covered,Base Cover Ptd 42H	Sell :	\$12.76 Sell Discount %:	\$102.08 71.00
		-			
302	5	Surface Finish CN + metallic champagne FT123.242BP	List : Sell :	\$59.00 \$17.11	\$295.00 \$85.55
		+Conn Cover 90-Deg, 2 Sides Covered,Base Cover Ptd 42H	Seli.	Sell Discount %:	71.00
303	5	Surface Finish CN + metallic champagne FT123.242BP	List :	\$59.00	\$295.00
303	5	+Conn Cover 90-Deg, 2 Sides Covered, Base Cover Ptd 42H	Sell :	\$17.11 Sell Discount %:	\$85.55 71.00
		Surface Finish CN + metallic champagne			
304	2	FT123.242BP	List : Sell :	\$59.00 \$17.11	\$118.00 \$34.22
		+Conn Cover 90-Deg, 2 Sides Covered,Base Cover Ptd 42H		Sell Discount %:	71.00
305	1	Surface Finish CN + metallic champagne FT123.242BP	List :	\$59.00	\$59.00
		+Conn Cover 90-Deg, 2 Sides Covered,Base Cover Ptd 42H	Sell :	\$17.11 Sell Discount %:	\$17.11 71.00
		Surface Finish CN + metallic champagne			






Item	Qty.	Product		Unit	Extended
306	16	FT123.242BP	List : Sell :	\$59.00 \$17.11	\$944.00 \$273.76
		+Conn Cover 90-Deg, 2 Sides Covered,Base Cover Ptd 42H		Sell Discount %:	71.00
307	5	Surface Finish CN + metallic champagne FT126.2AP	List : Sell :	\$33.00 \$9.57	\$165.00 \$47.05
		+Top Cap, Conn 90-Deg, Connects-2 Frame Top Caps, 90-Deg Ptd	seli.	Sell Discount %:	\$47.85 71.00
308	5	Surface Finish CN + metallic champagne FT126.2AP	List : Sell :	\$33.00 \$9.57	\$165.00 \$47.85
		+Top Cap, Conn 90-Deg, Connects-2 Frame Top Caps, 90-Deg Ptd	Scir.	Sell Discount %;	71.00
309	2	Surface Finish CN + metallic champagne FT126.2AP	List : Sell :	\$33.00 \$9.57	\$66.00 \$19.14
		+Top Cap, Conn 90-Deg, Connects-2 Frame Top Caps, 90-Deg Ptd	Scir.	Sell Discount %:	71.00
310	1	Surface Finish CN + metallic champagne FT126.2AP	List : Sell :	\$33.00 \$9.57	\$33.00 \$9.57
		+Top Cap, Conn 90-Deg, Connects-2 Frame Top Caps, 90-Deg Ptd	<i>501.</i>	Sell Discount %;	71.00
311	16	Surface Finish CN + metallic champagne FT126.2AP	List : Sell :	\$33.00 \$9.57	\$528.00 \$153.12
		+Top Cap, Conn 90-Deg, Connects-2 Frame Top Caps, 90-Deg Ptd	Scar .	Sell Discount %;	71.00
312	2	Surface Finish CN + metallic champagne FT126.3AP	List : Sell :	\$33.00 \$9.57	\$66.00 \$19.14
		+Top Cap, Conn 90-Deg, Connects-3 Frame Top Caps Ptd	SGII.	Sell Discount %;	71.00
313	8	Surface Finish CN + metallic champagne FT126.3AP	List : Sell ;	\$33.00 \$9.57	\$264.00 \$76.56
		+Top Cap, Conn 90-Deg, Connects-3 Frame Top Caps Ptd	<i>501.</i>	Sell Discount %;	71.00
314	7	Surface Finish CN + metallic champagne FT128.42	List : Sell ;	\$26.00 \$7.54	\$182.00 \$52.78
		+Connection Hardware, Frame-to-Frame 42H	<i>50,7</i> .	Sell Discount %;	71.00
315	4	FT128.42	List : Sell :	\$26.00 \$7.54	\$104.00 \$30.16
		+Connection Hardware, Frame-to-Frame 42H	<i>50,7</i> .	Sell Discount %:	71.00
316	7	FT128.42	List : Sell :	\$26.00 \$7.54	\$182.00 \$52.78
		+Connection Hardware, Frame-to-Frame 42H		Sell Discount %:	71.00
317	3	FT128.42	List : Sell :	\$26.00 \$7.54	\$78.00 \$22.62
		+Connection Hardware, Frame-to-Frame 42H	Jen -	Sell Discount %:	71.00





Item	Qty.	Product				Unit	Extended
318	2	FT128.42			List:	\$26.00	\$52.00 \$15.00
		+Connection Hardware, I	Frame-t	o-Frame 42H	Sell :	\$7.54 Sell Discount %:	\$15.08 71.00
319	29	FT128.42			List:	\$26.00	\$754.00
		+Connection Hardware, I	Frame-t	o-Frame 42H	Sell :	\$7.54 Sell Discount %:	\$218.66 71.00
320	2	FT140.06			List:	\$186.00	\$372.00
		+Power Entry, External D	Direct Co	nnect 6'long	Sell :	\$53.94 Sell Discount %:	\$107.88 71.00
321	2	Wiring Type FT140.06	LZ	+PVC-free	List:	\$186.00	\$372.00
		+Power Entry, External D	Direct Co	nnect 6'lona	Sell:	\$53.94 <i>Sell Discount %:</i>	\$107.88 71.00
322	1	Wiring Type FT140.06	LZ	+PVC-free	List:	\$186.00	\$186.00
		+Power Entry, External D)irect Co	nnect 6'long	Sell:	\$53.94 Sell Discount %:	\$53.94 71.00
		•					
323	2	Wiring Type FT140.06	LZ	+ PVC-free	List:	\$186.00	\$372.00
		+Power Entry, External D	Direct Co	nnect 6'long	Sell :	\$53.94 Sell Discount %:	\$107.88 71.00
324	2	Wiring Type FT150.24	LZ	+ PVC-free	List : Sell ;	\$135.00 \$39.15	\$270.00 \$78.30
		+Base Power Harness 24	W		55,7	Sell Discount %:	71.00
325	4	Wiring Type FT150.30	LZ	+PVC-free	List : Sell :	\$140.00 \$40.60	\$560.00 \$162.40
		+Base Power Harness 30	W			Sell Discount %:	71.00
326	4	Wiring Type FT150.30	LZ	+PVC-free	List : Sell :	\$140.00 \$40.60	\$560.00 \$162.40
		+Base Power Harness 30	W		541.	Sell Discount %:	71.00
327	2	Wiring Type FT150.30	LZ	+PVC-free	List: Sell:	\$140.00 \$40.60	\$280.00 \$81.20
		+Base Power Harness 30	W		Sai.	Sell Discount %:	71.00
328	7	Wiring Type FT150.30	LZ	+PVC-free	List:	\$140.00	\$980.00
		+Base Power Harness 30	W		Sell :	\$40.60 Sell Discount %:	\$284.20 71.00
329	4	Wiring Type FT150.36	LZ	+PVC-free	List : Sell :	\$145.00 \$42.05	\$580.00 \$168.20





Item	Qty.	. Product		Unit	Extended
	-	+Base Power Harness 36W		Sell Discount %;	71.00
330	5	Wiring Type LZ +PVC-free FT150.36 +Base Power Harness 36W	List: Sell:	\$145.00 \$42.05 Sell Discount %:	\$725.00 \$210.25 71.00
331	2	Wiring Type LZ +PVC-free FT150.36 +Base Power Harness 36W	List : Sell :	\$145.00 \$42.05 Sell Discount %:	\$290.00 \$84.10 71.00
332	10	Wiring Type LZ +PVC-free FT150.36 +Base Power Harness 36W	List : Sell :	\$145.00 \$42.05 <i>Sell Discount %:</i>	\$1,450.00 \$420.50 71.00
333	3	Wiring Type LZ +PVC-free FT151. +Power Harness Extender	List : Sell :	\$31.00 \$8.99 Sell Discount %:	\$93.00 \$26.97 71.00
334	2	FT155.A +15 Amp Receptacle 4 Circuit, Duplex, Circuit A 6/Pkg	List : Sell :	\$192.00 \$55.68 Sell Discount %:	\$384.00 \$111.36 71.00
335	1	Finish WN +warm grey neutral FT155.A +15 Amp Receptacle 4 Circuit, Duplex, Circuit A 6/Pkg	List : Sell :	\$192.00 \$55.68 Sell Discount %:	\$192.00 \$55.68 71.00
336	1	Finish WN +warm grey neutral FT155.A +15 Amp Receptacle 4 Circuit, Duplex, Circuit A 6/Pkg	List : Sell :	\$192.00 \$55.68 Sell Discount %:	\$192.00 \$55.68 71.00
337	2	Finish WN +warm grey neutral FT155.A +15 Amp Receptacle 4 Circuit, Duplex, Circuit A 6/Pkg	List : Sell :	\$192.00 \$55.68 Sell Discount %:	\$384.00 \$111.36 71.00
338	2	Finish WN +warm grey neutral FT155.B +15 Amp Receptacle 4 Circuit, Duplex, Circuit B 6/Pkg	List : Sell :	\$192.00 \$55.68 Sell Discount %:	\$384.00 \$111.36 71.00
339	2	Finish WN +warm grey neutral FT155.B +15 Amp Receptacle 4 Circuit, Duplex, Circuit B 6/Pkg	List : Sell :	\$192.00 \$55.68 Sell Discount %:	\$384.00 \$111.36 71.00
340	3	Finish WN +warm grey neutral FT160.42BP +Finished End,Base Cover Ptd 42H	List : Sell :	\$62.00 \$17.98 Sell Discount %:	\$186.00 \$53.94 71.00






Item	Qty.	Product				Unit	Extended
341	5	Surface Finish FT160.42BP	CN	+ metallic champagne	List : Sell :	\$62.00 \$17.98	\$310.00 \$89.90
		+Finished End,Base Cov	er Ptd 42	H		Sell Discount %:	71.00
342	6	Surface Finish FT160.42BP	CN	+metallic champagne	List : Sell :	\$62.00 \$17.98	\$372.00 \$107.88
		+Finished End,Base Cov	er Ptd 42	Н		Sell Discount %:	71.00
343	2	Surface Finish FT160.42BP	CN	+ metallic champagne	List : Sell ;	\$62.00 \$17.98	\$124.00 \$35.96
		+Finished End,Base Cov	er Ptd 42	Н		Sell Discount %:	71.00
344	2	Surface Finish FT160.42BP	CN	+metallic champagne	List : Sell :	\$62.00 \$17.98	\$124.00 \$35.96
		+Finished End,Base Cov	er Ptd 42	H		Sell Discount %:	71.00
345	17	Surface Finish FT160.42BP	CN	+metallic champagne	List : Sell :	\$62.00 \$17.98	\$1,054.00 \$305.66
		+Finished End,Base Cov	er Ptd 42	Н		Sell Discount %:	71.00
346	2	Surface Finish FT162.24	CN	+metallic champagne	List : Sell :	\$42.00 \$12.18	\$84.00 \$24.36
		+Power Entry,Retrofit Ba	ase Cove	r 24W		Sell Discount %:	71.00
347	2	Finish FT162.30	CN	+metallic champagne	List : Sell :	\$47.00 \$13.63	\$94.00 \$27.26
		+Power Entry,Retrofit Ba	ase Cove	r 30W		Sell Discount %:	71.00
348	1	Finish FT162.30	CN	+metallic champagne	List : Sell :	\$47.00 \$13.63	\$47.00 \$13.63
		+Power Entry,Retrofit Ba	ase Cove	r 30W		Sell Discount %:	71.00
349	1	Finish FT162.30	CN	+metallic champagne	List : Sell :	\$47.00 \$13.63	\$47.00 \$13.63
		+Power Entry,Retrofit Ba	ase Cove	r 30W		Sell Discount %:	71.00
350	1	Finish FT162.36	CN	+metallic champagne	List : Sell :	\$53.00 \$15.37	\$53.00 \$15.37
		+Power Entry,Retrofit Ba	ase Cove	r 36W	Sui .	Sell Discount %:	71.00
351	1	Finish FT170.3024T	CN	+metallic champagne	List : Sell :	\$143.00 \$41.47	\$143.00 \$41.47
+Lower Tile, Tackable Fabric 30H 24W					2-37/	Sell Discount %:	71.00
		Horizontal Bead Finish Surface Finish	CN 2I	+ metallic champagne + grasscloth-Pr Cat 1			

Page 36 of 64






Item	Qty.	Product				Unit	Extended
352	8	2I_Colors FT170.3024T	07	+ grasscloth lea	List : Sell :	\$143.00 \$41.47	\$1,144.00 \$331.76
		+Lower Tile, Tackable Fa	abric 30F	I 24W	33,,,	Sell Discount %;	71.00
353	7	Horizontal Bead Finish Surface Finish 2I_Colors FT170.3030T	CN 21 07	+metallic champagne +grasscloth-Pr Cat 1 +grasscloth lea	List :	\$150.00	\$1,050.00
		+Lower Tile, Tackable Fa	abric 30F	1 30W	Sell :	\$43.50 Sell Discount %:	\$304.50 71.00
354	1	Horizontal Bead Finish Surface Finish 2I_Colors FT170.3030T	CN 21 07	+ metallic champagne + grasscloth-Pr Cat 1 + grasscloth lea	List :	\$150.00	\$150.00
		+Lower Tile, Tackable Fa	abric 30F	I 30W	Sell :	\$43.50 Sell Discount %:	\$43.50 71.00
355	5	Horizontal Bead Finish Surface Finish 2I_Colors FT170.3030T	CN 21 07	+ metallic champagne + grasscloth-Pr Cat 1 + grasscloth lea	List :	\$150.00	\$750.00
333	3	+Lower Tile, Tackable Fa	abric 30F	I 30W	Sell :	\$43.50 Sell Discount %:	\$217.50 71.00
356	1	Horizontal Bead Finish Surface Finish 2I_Colors FT170.3030T	CN 21 07	+ metallic champagne + grasscloth-Pr Cat 1 + grasscloth lea	List ;	\$150.00	\$150.00
		+Lower Tile, Tackable Fa	abric 30F	I 30W	Sell :	\$43.50 Sell Discount %:	\$43.50 71.00
357	2	Horizontal Bead Finish Surface Finish 2I_Colors FT170.3030T	CN 21 07	+ metallic champagne + grasscloth-Pr Cat 1 + grasscloth lea	List : Sell :	\$150.00 \$42.50	\$300.00
		+Lower Tile, Tackable Fa	abric 30H	I 30W	Sell ;	\$43.50 Sell Discount %:	\$87.00 71.00
		Horizontal Bead Finish Surface Finish 21_Colors	CN 21 07	+metallic champagne +grasscloth-Pr Cat 1 +grasscloth lea			
358	13	FT170.3030T	- - 20	12011	List : Sell :	\$150.00 \$43.50	\$1,950.00 \$565.50
		+Lower Tile, Tackable Fa				Sell Discount %:	71.00
250	0	Horizontal Bead Finish Surface Finish 2I_Colors	CN 21 07	+ metallic champagne + grasscloth-Pr Cat 1 + grasscloth lea	List :	\$164.00	\$1,312.00
359	8	FT170.3036T +Lower Tile, Tackable Fa	abric 30F	I 36W	Sell :	\$47.56 Sell Discount %:	\$380.48 71.00
		Horizontal Bead Finish Surface Finish 21_Colors	CN 21 07	+metallic champagne +grasscloth-Pr Cat 1 +grasscloth lea			





Item	Qty.	Product				Unit	Extended
360	7	FT170.3036T			List : Sell :	\$164.00 \$47.56	\$1,148.00 \$332.92
		+Lower Tile, Tackable F	abric 30H	36W	SCII.	Sell Discount %;	71.00
		Horizontal Bead Finish	CN	+ metallic champagne			
		Surface Finish 2I_Colors	21 07	+ grasscloth-Pr Cat 1 + grasscloth lea			
361	2	FT170.3036T		3	List : Sell :	\$164.00 \$47.56	\$328.00 \$95.12
		+Lower Tile, Tackable F	abric 30H	36W	Seli.	Sell Discount %;	71.00
		Horizontal Bead Finish	CN	+ metallic champagne			
		Surface Finish 21_Colors	21 07	+ grasscloth-Pr Cat 1 + grasscloth lea			
362	1	FT170.3036T	0,	· grassisti isa	List :	\$164.00	\$164.00
		+Lower Tile, Tackable F	abric 30H	36W	Sell :	\$47.56 Sell Discount %:	\$47.56 71.00
		Horizontal Bead Finish	CN	+ metallic champagne			
		Surface Finish 2I_Colors	21 07	+ grasscloth-Pr Cat 1 + grasscloth lea			
363	22	FT170.3036T	07	+ grassciotii ica	List :	\$164.00	\$3,608.00
		+Lower Tile, Tackable F	abric 30H	36W	Sell :	\$47.56 Sell Discount %:	\$1,046.32 71.00
		Horizontal Bead Finish	CN	+ metallic champagne			
		Surface Finish 2I_Colors	21 07	+ grasscloth-Pr Cat 1 + grasscloth lea			
364	4	FT180.3724T	07	+ grassciotti lea	List:	\$145.00	\$580.00
		+Tile,Full-Height,Tacka	ble Fabric	37H 24W	Sell :	\$42.05 Sell Discount %:	\$168.20 71.00
		Horizontal Bead Finish	CN	+ metallic champagne			
		Fabric	1WS	+whisper-Pr Cat 1			
365	3	1WS_Colors FT180.3724T	15	+whisper blueberry	List :	\$145.00	\$435.00
000	Ü	+Tile,Full-Height,Tackal	ble Fabric	37H 24W	Sell:	\$42.05 Sell Discount %:	\$126.15 71.00
		r man um mangmin radical	2.0. a.z	· · · · · · · · · · · · · · · · · · ·			
		Horizontal Bead Finish	CN	+ metallic champagne			
		Fabric 1WS_Colors	1WS 15	+ whisper-Pr Cat 1 + whisper blueberry			
366	1	FT180.3724T		, ,	List:	\$145.00	\$145.00
		+Tile,Full-Height,Tacka	ble Fabric	37H 24W	Sell :	\$42.05 Sell Discount %:	\$42.05 71.00
		Horizontal Bead Finish Fabric	CN 1WS	+ metallic champagne + whisper-Pr Cat 1			
		1WS_Colors	15	+whisper blueberry			
367	10	FT180.3724T			List : Sell :	\$145.00 \$42.05	\$1,450.00 \$420.50
		+Tile,Full-Height,Tacka	ble Fabric	37H 24W	<i>50,</i> ,	Sell Discount %;	71.00
		Horizontal Bead Finish	CN	+ metallic champagne			
		Fabric 1WS_Colors	1WS 15	+ whisper-Pr Cat 1 + whisper blueberry			
368	7	FT180.3730T	.0	opor sidoson y	List : Sell :	\$153.00 \$44.37	\$1,071.00 \$310.59
					Sell :	\$44.57	φ3 IU.39





Item	Qty.	Product				Unit	Extended
		+Tile,Full-Height,Tacka	ble Fabric	37H 30W		Sell Discount %:	71.00
369	9	Horizontal Bead Finish Fabric 1WS_Colors FT180.3730T	CN 1WS 15	+ metallic champagne + whisper-Pr Cat 1 + whisper blueberry	List : Sell :	\$153.00 \$44.37 Sell Discount %:	\$1,377.00 \$399.33 71.00
		+Tile,Full-Height,Tacka	DIEFADITO	3/1 3000		Sen Discount 70.	71.00
370	9	Horizontal Bead Finish Fabric 1WS_Colors FT180.3730T	CN 1WS 15	+metallic champagne +whisper-Pr Cat 1 +whisper blueberry	List : Sell :	\$153.00 \$44.37	\$1,377.00 \$399.33
		+Tile,Full-Height,Tacka	ble Fabric	37H 30W	Scii .	Sell Discount %:	71.00
371	3	Horizontal Bead Finish Fabric 1WS_Colors FT180.3730T	CN 1WS 15	+metallic champagne +whisper-Pr Cat 1 +whisper blueberry	List :	\$153.00	\$459.00
		+Tile,Full-Height,Tackal	ble Fabric	37H 30W	Sell :	\$44.37 Sell Discount %:	\$133.11 71.00
372	4	Horizontal Bead Finish Fabric 1WS_Colors FT180.3730T	CN 1WS 15	+metallic champagne +whisper-Pr Cat 1 +whisper blueberry	List : Sell :	\$153.00 \$44.37	\$612.00 \$177.48
		+Tile,Full-Height,Tacka	ble Fabric	37H 30W		Sell Discount %:	71.00
373	33	Horizontal Bead Finish Fabric 1WS_Colors FT180.3730T +Tile,Full-Height,Tackal	CN 1WS 15 ble Fabric	+metallic champagne +whisper-Pr Cat 1 +whisper blueberry	List : Sell :	\$153.00 \$44.37 Sell Discount %:	\$5,049.00 \$1,464.21 71.00
374	8	Horizontal Bead Finish Fabric 1WS_Colors FT180.3736T	CN 1WS 15	+metallic champagne +whisper-Pr Cat 1 +whisper blueberry	List : Sell :	\$188.00 \$54.52	\$1,504.00 \$436.16
		+Tile,Full-Height,Tacka	ble Fabric	37H 36W	20,,1	Sell Discount %:	71.00
375	9	Horizontal Bead Finish Fabric 1WS_Colors FT180.3736T	CN 1WS 15	+ metallic champagne + whisper-Pr Cat 1 + whisper blueberry	List:	\$188.00	\$1,692.00
		+Tile,Full-Height,Tacka	ble Fabric	37H 36W	Sell :	\$54.52 Sell Discount %:	\$490.68 71.00
376	3	Horizontal Bead Finish Fabric 1WS_Colors FT180.3736T	CN 1WS 15	+metallic champagne +whisper-Pr Cat 1 +whisper blueberry	List : Sell :	\$188.00 \$54.52	\$564.00 \$163.56
		+Tile,Full-Height,Tacka	ble Fabric	37H 36W	<i>SSI</i> .	Sell Discount %:	71.00






Item	Qty.	Product				Unit	Extended
377	1	Horizontal Bead Finish Fabric 1WS_Colors FT180.3736T	CN 1WS 15	+metallic champagne +whisper-Pr Cat 1 +whisper blueberry	List:	\$188.00	\$188.00
077	•	+Tile,Full-Height,Tackal	ble Fabric	37H 36W	Sell :	\$54.52 Sell Discount %:	\$54.52 71.00
		Horizontal Bead Finish Fabric 1WS_Colors	CN 1WS 15	+ metallic champagne + whisper-Pr Cat 1 + whisper blueberry			
378	35	FT180.3736T			List : Sell :	\$188.00 \$54.52 <i>Sell Discount %:</i>	\$6,580.00 \$1,908.20 71.00
		+Tile,Full-Height,Tackal	bie rabi id	37H 30VV		Sen Discount 70.	71.00
		Horizontal Bead Finish Fabric	CN 1WS	+ metallic champagne + whisper-Pr Cat 1			
379	4	1WS_Colors FT180.3742T	15	+whisper blueberry	List : Sell :	\$201.00 \$58.29	\$804.00 \$233.16
		+Tile,Full-Height,Tackal	ble Fabric	37H 42W	Sell.	Sell Discount %:	71.00
		Horizontal Bead Finish Fabric	CN 1WS	+metallic champagne +whisper-Pr Cat 1			
380	1	1WS_Colors FT181.0724T	15	+whisper blueberry	List :	\$69.00	\$69.00
		+Upper Tile, Tackable F	abric 07F	I 24W	Sell :	\$20.01 Sell Discount %:	\$20.01 71.00
		Horizontal Bead Finish Surface Finish	CN 2I	+metallic champagne +grasscloth-Pr Cat 1			
381	8	2I_Colors FT181.0724T	07	+grasscloth lea	List : Sell :	\$69.00 \$20.01	\$552.00 \$160.08
		+Upper Tile, Tackable F	abric 07F	I 24W		Sell Discount %:	71.00
		Horizontal Bead Finish Surface Finish	CN 2I	+metallic champagne +grasscloth-Pr Cat 1			
382	7	2I_Colors FT181.0730T	07	+grasscloth lea	List :	\$75.00	\$525.00
		+Upper Tile, Tackable F	abric 07F	I 30W	Sell :	\$21.75 Sell Discount %:	\$152.25 71.00
		Horizontal Bead Finish Surface Finish	CN 2I	+metallic champagne +grasscloth-Pr Cat 1			
383	1	2I_Colors FT181.0730T	07	+ grasscloth lea	List :	\$75.00	\$75.00
		+Upper Tile, Tackable F	abric 07F	I 30W	Sell :	\$21.75 Sell Discount %:	\$21.75 71.00
		Horizontal Bead Finish Surface Finish	CN 21	+metallic champagne +grasscloth-Pr Cat 1			
384	5	2I_Colors FT181.0730T	07	+grasscloth lea	List :	\$75.00	\$375.00
		+Upper Tile, Tackable F	abric 07F	I 30W	Sell :	\$21.75 Sell Discount %:	\$108.75 71.00
		Horizontal Bead Finish Surface Finish	CN 21	+metallic champagne +grasscloth-Pr Cat 1			
							Page 40 of 64






Item	Qty.	Product				Unit	Extended
385	1	2I_Colors FT181.0730T	07	+grasscloth lea	List : Sell :	\$75.00 \$21.75	\$75.00 \$21.75
		+Upper Tile, Tackable Fa	abric 07F	1 30W		Sell Discount %:	71.00
386	2	Horizontal Bead Finish Surface Finish 2I_Colors FT181.0730T	CN 21 07	+metallic champagne +grasscloth-Pr Cat 1 +grasscloth lea	List :	\$75.00	\$150.00
300	2	+Upper Tile, Tackable Fa	abric 07F	1.30W	Sell :	\$21.75 Sell Discount %;	\$43.50 71.00
		Horizontal Bead Finish					
387	13	Surface Finish 2I_Colors FT181.0730T	CN 2I 07	+metallic champagne +grasscloth-Pr Cat 1 +grasscloth lea	List:	\$75.00	\$975.00
		+Upper Tile, Tackable Fa	abric 07F	1 30W	Sell :	\$21.75 Sell Discount %:	\$282.75 71.00
		Horizontal Bead Finish Surface Finish 21_Colors	CN 21 07	+metallic champagne +grasscloth-Pr Cat 1 +grasscloth lea			
388	8	FT181.0736T			List : Sell :	\$79.00 \$22.91	\$632.00 \$183.28
		+Upper Tile, Tackable Fa	abric 07F	I 36W		Sell Discount %;	71.00
		Horizontal Bead Finish Surface Finish 21_Colors	CN 21 07	+metallic champagne +grasscloth-Pr Cat 1 +grasscloth lea			
389	7	FT181.0736T			List : Sell :	\$79.00 \$22.91	\$553.00 \$160.37
		+Upper Tile, Tackable F	abric 07F	1 36W		Sell Discount %;	71.00
390	2	Horizontal Bead Finish Surface Finish 2I_Colors FT181.0736T	CN 2I 07	+metallic champagne +grasscloth-Pr Cat 1 +grasscloth lea	List :	\$79.00	\$158.00
		+Upper Tile, Tackable Fa	abric 07F	1 36W	Sell :	\$22.91 Sell Discount %:	\$45.82 71.00
		Horizontal Bead Finish Surface Finish	CN 2I	+ metallic champagne + grasscloth-Pr Cat 1			
391	1	2I_Colors FT181.0736T	07	+grasscloth lea	List : Sell :	\$79.00 \$22.91	\$79.00
		+Upper Tile, Tackable Fa	abric 07F	1 36W	Sell.	Sell Discount %;	\$22.91 71.00
		Horizontal Bead Finish Surface Finish 21_Colors	CN 21 07	+metallic champagne +grasscloth-Pr Cat 1 +grasscloth lea			
392	22	FT181.0736T	07	r grassciotii iea	List : Sell :	\$79.00 \$22.91	\$1,738.00 \$504.02
		+Upper Tile, Tackable Fa	abric 07F	I 36W	S.II.	Sell Discount %:	71.00
		Horizontal Bead Finish Surface Finish 2I_Colors	CN 2I 07	+metallic champagne +grasscloth-Pr Cat 1 +grasscloth lea			





Item	Qty.	Product		Unit	Extended
393	3	FT190.42	List : Sell :	\$70.00 \$20.30	\$210.00 \$60.90
		+Wall Start 42H	<i>341.</i>	Sell Discount %;	71.00
394	6	FT190.42	List : Sell :	\$70.00 \$20.30	\$420.00 \$121.80
		+Wall Start 42H	sai.	Sell Discount %;	71.00
395	2	FT190.42	List : Sell :	\$70.00 \$20.30	\$140.00 \$40.60
		+Wall Start 42H	Sai .	Sell Discount %:	71.00
396	1	FT190.42	List : Sell :	\$70.00 \$20.30	\$70.00 \$20.30
		+Wall Start 42H	25,,,,	Sell Discount %:	71.00
397	5	FT199.	List : Sell :	\$73.00 \$21.17	\$365.00 \$105.85
		+Cable Management Trough		Sell Discount %:	71.00
398	6	FT199.	List : Sell :	\$73.00 \$21.17	\$438.00 \$127.02
		+Cable Management Trough	Scii .	Sell Discount %:	71.00
399	6	FT199.	List : Sell :	\$73.00 \$21.17	\$438.00 \$127.02
		+Cable Management Trough	<i>3</i> G) .	Sell Discount %:	71.00
400	2	FT199.	List : Sell :	\$73.00 \$21.17	\$146.00 \$42.34
		+Cable Management Trough	26,71	Sell Discount %:	71.00
401	2	FT199.	List : Sell :	\$73.00 \$21.17	\$146.00 \$42.34
		+Cable Management Trough	25,,,,	Sell Discount %:	71.00
402	17	FT199.	List : Sell :	\$73.00 \$21.17	\$1,241.00 \$359.89
		+Cable Management Trough		Sell Discount %:	71.00
403	2	FT290.24L	List : Sell :	\$31.00 \$8.99	\$62.00 \$17.98
		+Surface Cantilever, for 20"-or 24" deep surface, Ift-hnd	26,,,1	Sell Discount %:	71.00
404	3	Finish RS +ironstone FT290.24L	List:	\$31.00	\$93.00
	J	+Surface Cantilever, for 20"-or 24" deep surface, lft-hnd	Sell :	\$8.99 Sell Discount %:	\$26.97 71.00
		Finish RS +ironstone			
405	1	FT290.24L	List : Sell :	\$31.00	\$31.00
		+Surface Cantilever, for 20"-or 24" deep surface, lft-hnd	Seli:	\$8.99 Sell Discount %:	\$8.99 71.00
		Finish RS +ironstone			





Item	Qty.	Product					Unit	Extended
406	2	FT290.24R				List : Sell :	\$31.00	\$62.00 \$17.98
		+Surface Cant	ilever, for 2	20"-or 24	" deep surface,rt-hnd	seir:	\$8.99 Sell Discount %:	71.00
407	3	FT290.24R	Finish	RS	+ ironstone	List:	\$31.00	\$93.00
		+Surface Cant	ilever, for 2	20"-or 24	deep surface,rt-hnd	Sell :	\$8.99 Sell Discount %:	\$26.97 71.00
408	2	FT290.30L	Finish	RS	+ironstone	List:	\$38.00	\$76.00
		+Surface Cant	ilever, for 3	30"- dee _l	o surface,lft-hnd	Sell :	\$11.02 Sell Discount %:	\$22.04 71.00
409	2	FT290.30L	Finish	RS	+ ironstone	List:	\$38.00	\$76.00
,	_		ilever, for 3	30"- deep	surface,lft-hnd	Sell :	\$11.02 Sell Discount %:	\$22.04 71.00
410	7	FT290.30L	Finish	RS	+ ironstone	List:	\$38.00	\$266.00
110	,		ilever, for 3	30"- dee l	o surface,lft-hnd	Sell :	\$11.02 Sell Discount %:	\$77.14 71.00
411	1	FT290.30R	Finish	RS	+ ironstone	List:	\$38.00	\$38.00
411	'		ilever, for :	30"- deep	o surface,rt-hnd	Sell:	\$11.02 Sell Discount %;	\$11.02 71.00
410	1	FT200 20D	Finish	RS	+ ironstone	lict.	¢20.00	¢ 20.00
412	1	FT290.30R +Surface Cant	ilever, for 3	30"- deep	o surface,rt-hnd	List : Sell :	\$38.00 \$11.02 <i>Sell Discount %:</i>	\$38.00 \$11.02 71.00
			Finish	RS	+ironstone		400.00	***
413	1	FT290.30R +Surface Cant	ilever, for 3	30"- deei	o surface,rt-hnd	List: Sell:	\$38.00 \$11.02 <i>Sell Discount %:</i>	\$38.00 \$11.02 71.00
			Finish	RS '	+ironstone			
414	5	FT290.30R	1111311	113	THOUSEONE	List: Sell:	\$38.00 \$11.02	\$190.00 \$55.10
		+Surface Cant	ilever, for 3	30"- deep	surface,rt-hnd		Sell Discount %:	71.00
415	1	FT29B.2	Finish	RS	+ ironstone	List: Sell:	\$45.00 \$13.05	\$45.00 \$13.05
		+Surface Gang	jing Bracke	t,pair		sai.	Sell Discount %:	71.00
416	3	FT29B.2				List : Sell :	\$45.00 \$13.05	\$135.00 \$39.15
		+Surface Gang	jing Bracke	t,pair			Sell Discount %:	71.00
417	3	FT29B.2				List: Sell:	\$45.00 \$13.05	\$135.00 \$39.15





Item	Qty.	Product		Unit	Extended
		+Surface Ganging Bracket, pair		Sell Discount %:	71.00
418	1	FT29B.2 +Surface Ganging Bracket,pair	List: Sell:	\$45.00 \$13.05 Sell Discount %:	\$45.00 \$13.05 71.00
419	1	FT29B.2 +Surface Ganging Bracket,pair	List : Sell :	\$45.00 \$13.05 <i>Sell Discount %:</i>	\$45.00 \$13.05 71.00
420	12	FT29B.2 +Surface Ganging Bracket,pair	List : Sell :	\$45.00 \$13.05 <i>Sell Discount %:</i>	\$540.00 \$156.60 71.00
421	2	FTS10.2436LS +Rectangular Surface,Sq-Edge, Lam Top/Thermo Edge, 24D 36W, No Brkts	List: Sell:	\$228.00 \$66.12 Sell Discount %:	\$456.00 \$132.24 71.00
422	3	Top Finish LBN +classic linen Edge Finish LBN +classic linen FTS10.2442LF +Rectangular Surface,Sq-Edge, Lam Top/Thermo Edge, 24D 42W, Frame Atch	List : Sell :	\$311.00 \$90.19 Sell Discount %:	\$933.00 \$270.57 71.00
423	2	Top Finish LBN +classic linen Edge Finish LBN +classic linen FTS10.2442LS +Rectangular Surface,Sq-Edge, Lam Top/Thermo Edge, 24D 42W, No Brkts	List : Sell :	\$258.00 \$74.82 Sell Discount %:	\$516.00 \$149.64 71.00
424	2	Top Finish LBN +classic linen Edge Finish LBN +classic linen FTS10.2466LF +Rectangular Surface,Sq-Edge, Lam Top/Thermo Edge, 24D 66W, Frame Atch	List: Sell:	\$488.00 \$141.52 Sell Discount %:	\$976.00 \$283.04 71.00
425	1	Top Finish LBN +classic linen +classic linen +classic linen FTS10.2466LF +Rectangular Surface, Sq-Edge, Lam Top/Thermo Edge, 24D 66W, Frame Atch	List : Sell :	\$488.00 \$141.52 Sell Discount %:	\$488.00 \$141.52 71.00
426	1	Top Finish LBN +classic linen Edge Finish LBN +classic linen FTS10.2466LS +Rectangular Surface, Sq-Edge, Lam Top/Thermo Edge, 24D 66W, No Brkts	List: Sell:	\$431.00 \$124.99 Sell Discount %:	\$431.00 \$124.99 71.00
427	3	Top Finish LBN +classic linen Edge Finish LBN +classic linen FTS10.2466LS +Rectangular Surface, Sq-Edge, Lam Top/Thermo Edge, 24D 66W, No Brkts	List: Sell:	\$431.00 \$124.99 Sell Discount %;	\$1,293.00 \$374.97 71.00
		Top Finish LBN +classic linen Edge Finish LBN +classic linen			






Item	Qty.	Product				Unit	Extended
428	1	FTS10.2466LS			List : Sell :	\$431.00	\$431.00
		+Rectangular Surface,So	q-Edge, L	am Top/Thermo Edge, 24D 66W, No Brkts	Sell :	\$124.99 Sell Discount %:	\$124.99 71.00
429	1	Top Finish Edge Finish FTS10.2466LS	LBN LBN	+ classic linen + classic linen	List : Sell :	\$431.00 \$124.99	\$431.00
		+Rectangular Surface,So	q-Edge, L	am Top/Thermo Edge, 24D 66W, No Brkts	Sell :	\$124.99 Sell Discount %:	\$124.99 71.00
430	12	Top Finish Edge Finish FTS10.2466LS	LBN LBN	+ classic linen + classic linen	List : Sell :	\$431.00 \$124.99	\$5,172.00 \$1,499.88
		+Rectangular Surface,So	q-Edge, L	am Top/Thermo Edge, 24D 66W, No Brkts		Sell Discount %:	71.00
431	3	Top Finish Edge Finish FTS10.3072LF	LBN LBN	+ classic linen + classic linen	List : Sell :	\$611.00 \$177.19	\$1,833.00 \$531.57
		+Rectangular Surface,So	q-Edge, L	am Top/Thermo Edge, 30D 72W, Frame Atch	SCII .	Sell Discount %:	71.00
432	3	Top Finish Edge Finish FTS10.3072LF	LBN LBN	+ classic linen + classic linen	List : Sell :	\$611.00 \$177.19	\$1,833.00 \$531.57
		+Rectangular Surface,So	q-Edge, L	am Top/Thermo Edge, 30D 72W, Frame Atch	Sell.	Sell Discount %:	71.00
433	1	Top Finish Edge Finish FTS10.3072LF	LBN LBN	+ classic linen + classic linen	List : Sell :	\$611.00 \$177.19 Sell Discount %:	\$611.00 \$177.19 71.00
				am Top/Thermo Edge, 30D 72W, Frame Atch		Sen Discount %;	71.00
434	12	Top Finish Edge Finish FTS10.3072LF	LBN LBN	+classic linen +classic linen	List: Sell:	\$611.00 \$177.19	\$7,332.00 \$2,126.28
		+Rectangular Surface, So	q-Edge, L	am Top/Thermo Edge, 30D 72W, Frame Atch		Sell Discount %:	71.00
435	5	Top Finish Edge Finish FTS10.3072LS	LBN LBN	+classic linen +classic linen	List : Sell :	\$555.00 \$160.95	\$2,775.00 \$804.75
		+Rectangular Surface,So	q-Edge, L	am Top/Thermo Edge, 30D 72W, No Brkts		Sell Discount %:	71.00
436	2	Top Finish Edge Finish FTS10.3072LS	LBN LBN	+ classic linen + classic linen	List : Sell :	\$555.00 \$160.95	\$1,110.00 \$321.90
		+Rectangular Surface, So	q-Edge, L	am Top/Thermo Edge, 30D 72W, No Brkts		Sell Discount %:	71.00
437	1	Top Finish Edge Finish FTS10.3078LS	LBN LBN	+ classic linen + classic linen	List : Sell :	\$609.00 \$176.61	\$609.00 \$176.61






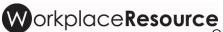
Item	Qty.	Product			Unit	Extended
		+Rectangular Surface, Sq-Edg	e, Lam Top/Thermo Edge, 30D 78W, No Brkts		Sell Discount %:	71.00
438	1	Top Finish LB Edge Finish LB FV2A2.24FL	+ classic linen	List: Sell:	\$451.00 \$130.79	\$451.00 \$130.79
		+Open Support Leg,Archtrl F	ot,Fxd Hght,Lft 24D		Sell Discount %:	71.00
439	2	Surface Finish C FV2A2.24FL	+metallic champagne	List : Sell :	\$451.00 \$130.79	\$902.00 \$261.58
		+Open Support Leg, Archtrl F	ot,Fxd Hght,Lft 24D		Sell Discount %:	71.00
440	1	Surface Finish C	+ metallic champagne	List: Sell:	\$451.00 \$130.79	\$451.00 \$130.79
		+Open Support Leg,Archtrl F	ot,Fxd Hght,Rt 24D		Sell Discount %:	71.00
441	6	Surface Finish C	+ metallic champagne	List : Sell :	\$474.00 \$137.46	\$2,844.00 \$824.76
		+Open Support Leg,Archtrl F	ot,Fxd Hght,Lft 30D		Sell Discount %:	71.00
442	1	Surface Finish C	+metallic champagne	List : Sell :	\$474.00 \$137.46	\$474.00 \$137.46
		+Open Support Leg,Archtrl F	ot,Fxd Hght,Lft 30D	con .	Sell Discount %:	71.00
443	6	Surface Finish C	+ metallic champagne	List: Sell:	\$474.00 \$137.46	\$2,844.00 \$824.76
		+Open Support Leg, Archtrl F	ot,Fxd Hght,Rt 30D		Sell Discount %:	71.00
444	1	Surface Finish C	+metallic champagne	List : Sell :	\$474.00 \$137.46	\$474.00 \$137.46
		+Open Support Leg,Archtrl F	ot,Fxd Hght,Rt 30D		Sell Discount %;	71.00
445	11	Surface Finish C FV43H.WM1536LWTL	+ metallic champagne	List : Sell :	\$1,323.00 \$383.67	\$14,553.00 \$4,220.37
		@Ovhd Stg Cab, Hinged Doo Lock, 15H 36W	s, Wall Mount, Lam Case/Doors, Finished Case Top,		Sell Discount %:	71.00
446	1	Lock Option K. Case/Edge Finish W Door/Edge Finish W FV43H.WM1542LWTL	@warm grey neutral	List : Sell :	\$1,381.00 \$400.49	\$1,381.00
		@Ovhd Stg Cab, Hinged Doo Lock, 15H 42W	s, Wall Mount, Lam Case/Doors, Finished Case Top,	SCII.	Sell Discount %;	\$400.49 71.00
447	1	Lock Option K. Case/Edge Finish W Door/Edge Finish W FV696.39	@warm grey neutral	List :	\$75.00	\$75.00
	•	+Stiffener, 38 5/8W		Sell :	\$21.75 Sell Discount %:	\$21.75 71.00






Item	Qty.	Product				Unit	Extended
448	3	FV696.43			List:	\$75.00 \$21.75	\$225.00
		+Stiffener, 43 1/4W			Sell :	\$21.75 Sell Discount %:	\$65.25 71.00
449	1	FV696.43			List:	\$75.00 \$21.75	\$75.00 \$21.75
		+Stiffener, 43 1/4W			Sell :	\$21.75 Sell Discount %:	\$21.75 71.00
450	1	FV696.43			List:	\$75.00 \$21.75	\$75.00
		+Stiffener, 43 1/4W			Sell :	\$21.75 Sell Discount %:	\$21.75 71.00
451	12	FV696.43			List:	\$75.00	\$900.00
		+Stiffener, 43 1/4W			Sell :	\$21.75 Sell Discount %:	\$261.00 71.00
452	2	FV696.48			List:	\$75.00	\$150.00
		+Stiffener, 48W			Sell :	\$21.75 <i>Sell Discount %:</i>	\$43.50 71.00
453	5	FV696.57			List :	\$75.00	\$375.00
		+Stiffener, 57 3/8W			Sell :	\$21.75 Sell Discount %:	\$108.75 71.00
454	1	FV696.62			List :	\$75.00	\$75.00
		+Stiffener, 62 1/8W			Sell :	\$21.75 Sell Discount %:	\$21.75 71.00
455	2	FV980.WM1248R			List : Sell :	\$279.00 \$80.91	\$558.00 \$161.82
		+Tackboard,wall mntd,1	Гckble Fab	oric,Hrzntl 12H 48W		Sell Discount %:	71.00
		Fabric	1WS	+whisper-Pr Cat 1			
456	4	1WS_Colors FV980.WM1248R	15	+whisper blueberry	List :	\$279.00	\$1,116.00
		+Tackboard,wall mntd,1	Гckble Fak	oric,Hrzntl 12H 48W	Sell :	\$80.91 Sell Discount %;	\$323.64 71.00
		Fabric	1WS	+whisper-Pr Cat 1			
457	2	1WS_Colors FV980.WM1272R	15	+whisper blueberry	List :	\$369.00	\$738.00
	_	+Tackboard,wall mntd,	Гckble Fab	oric,Hrzntl 12H 72W	Sell :	\$107.01 Sell Discount %:	\$214.02 71.00
		Fabric	1WS	+whisper-Pr Cat 1			
458	1	1WS_Colors FV980.WM2936R	15	+whisper blueberry	List :	\$402.00	\$402.00
430			Falchia Fak	orio Hrantl 20 1/211 2/W	Sell :	\$116.58 Sell Discount %:	\$116.58 71.00
		+Tackboard,wall mntd,1	i CKDIE Fat	JIIC,HIZIIII 28 1/2H 30W		Sen Discount 70.	71.00
		Fabric 1WS_Colors	1WS 15	+whisper-Pr Cat 1 +whisper blueberry			
459	1	FV980.WM2942R		. Attraction of the state of th	List : Sell :	\$439.00 \$127.31	\$439.00 \$127.31
		+Tackboard,wall mntd,7	Гckble Fak	oric,Hrzntl 28 1/2H 42W	Sai :	Sell Discount %:	71.00





Item	Qty.	Product				Unit	Extended
460	5	Fabric 1WS_Colors FV980.WM2972R	1WS 15	+whisper-Pr Cat 1 +whisper blueberry	List : Sell :	\$603.00 \$174.87	\$3,015.00 \$874.35
		+Tackboard,wall mntd,1	ckble Fat	oric,Hrzntl 28 1/2H 72W	Sair.	Sell Discount %:	71.00
	,	Fabric 1WS_Colors	1WS 15	+whisper-Pr Cat 1 +whisper blueberry	lint.	фГ20.00	¢2.100.00
461	6	G6160.BB +Twist LED Task Light,S	tarter un	it,Brkt Att	List : Sell :	\$530.00 \$153.70 <i>Sell Discount %:</i>	\$3,180.00 \$922.20 71.00
462	6	G6160.CB			List:	\$381.00	\$2,286.00
		+Twist LED Task Light,A	.dd-on un	it,Brkt Att	Sell :	\$110.49 Sell Discount %;	\$662.94 71.00
463	3	L2TV.S4224241CLHH	NTK		List : Sell :	\$3,383.00 \$998.66	\$10,149.00 \$2,995.98
				th, 24" wide, 24" deep, base, box/box/file, nate with thermoplastic edge, high-pressure metal		Sell Discount %:	70.48
			1T MT 1T MT MS KA	pre-determined case/edge medium tone pre-determined front/edge medium tone metallic silver keyed alike			
464	2	L2TV.S4224241CRHH			List: Sell:	\$3,383.00 \$998.66	\$6,766.00 \$1,997.32
				h, 24" wide, 24" deep, base, box/box/file, ninate with thermoplastic edge, high-pressure metal pre-determined case/edge medium tone pre-determined front/edge medium tone metallic silver keyed alike		Sell Discount %:	70.48
465	3	LK10D.20FF	IVA	keyed diike	List : Sell :	\$711.00 \$234.63	\$2,133.00 \$703.89
		+Ped Bar Pull,Freestd,Pt	d Mtl Frn	t, 20D F/F	SCII I	Sell Discount %:	67.00
		Slides Paint/Steel Type Surface Finish Lock Pull Finish Base Height Drawer Interior	SB SS MT KA MS 1F 1M	+full-extension ball-bearing +smooth paint on smooth steel +medium tone +keyed alike +metallic silver +standard height +2 file converters in each file drawer			
466	6	LK11D.20BF		. 2 converters in each the drawer	List : Sell :	\$652.00 \$215.16	\$3,912.00 \$1,290.96
		+Ped Bar Pull,Mobile,Pto	d Mtl Frnt	, 20D B/F	Jul .	Sell Discount %;	67.00
		Slides Paint/Steel Type Surface Finish Lock Pull Finish Drawer Interior	SR SS MT KA MS 5M	+3/4-extension roller slides on box drawer, full-ext +smooth paint on smooth steel +medium tone +keyed alike +metallic silver +pencil tray in box drawer, 2 file converters in file		all bearing on file drav	ver
		Diawei Ilitellui	DIVI	pendi tray in box drawer, 2 file converters in file	ui awel		





Item	Qty.	Product				Unit	Extended
		Handle	HN	+no hand grip			
467	3	LK14D.24FF			List:	\$685.00	\$2,055.00
		5 15 5 10 6		14415 4575	Sell :	\$226.05	\$678.15
		+Ped Bar Pull,Surface A	tt 24D,Pto	d MtI Frnt,F/F		Sell Discount %;	67.00
		Slides	SB	+full-extension ball-bearing			
		Paint/Steel Type	SS	+smooth paint on smooth steel			
		Surface Finish	MT	+ medium tone			
		Lock	KA	+keyed alike			
		Pull Finish	MS	+ metallic silver			
		Base Height Drawer Interior	2F 1M	+27 1/4" high (raised height) +2 file converters in each file drawer			
468	1	LK14D.24FF	IIVI	+2 file converters in each file drawer	List :	\$685.00	\$685.00
400		LK 14D.2411			Sell :	\$226.05	\$226.05
		+Ped Bar Pull, Surface At	tt 24D,Pto	d Mtl Frnt,F/F		Sell Discount %:	67.00
		Slides	SB	+full-extension ball-bearing			
		Paint/Steel Type	SS	+smooth paint on smooth steel			
		Surface Finish	MT	+ medium tone			
		Lock	KA	+ keyed alike			
		Pull Finish Base Height	MS 2F	+metallic silver +27 1/4" high (raised height)			
		Drawer Interior	1M	+27 174 flight (raised height) +2 file converters in each file drawer			
469	2	LK14D.24FF		12 mo convertors in each me drawer	List:	\$685.00	\$1,370.00
	_	2			Sell:	\$226.05	\$452.10
		+Ped Bar Pull,Surface A	tt 24D,Pto	d Mtl Frnt,F/F		Sell Discount %:	67.00
			0.0				
		Slides Paint/Steel Type	SB	+full-extension ball-bearing			
		Surface Finish	SS MT	+smooth paint on smooth steel +medium tone			
		Lock	KA	+keyed alike			
		Pull Finish	MS	+ metallic silver			
		Base Height	2F	+27 1/4" high (raised height)			
		Drawer Interior	1M	+2 file converters in each file drawer		+ / 0= 00	+0.000.00
470	12	LK14D.24FF			List: Sell:	\$685.00 \$226.05	\$8,220.00 \$2,712.60
		+Ped Bar Pull,Surface A	++ 24D D+/	d Mtl Ernt E/E	Sell.	\$226.05 Sell Discount %:	\$2,712.00 67.00
		Trea Dai ruii, Suitace Ai	II 24D,FII	u witi i iiit,i 7i		Sen Discounce 70,	07.00
		Slides	SB	+full-extension ball-bearing			
		Paint/Steel Type	SS	+smooth paint on smooth steel			
		Surface Finish	MT	+ medium tone			
		Lock	KA	+ keyed alike			
		Pull Finish Base Height	MS 2F	+metallic silver +27 1/4" high (raised height)			
		Drawer Interior	1M	+27 174 high (raised height) +2 file converters in each file drawer			
471	3	LK14D.28BBF		12 mo convertors in each me drawer	List:	\$734.00	\$2,202.00
.,.	Ü	21(112.2000)			Sell:	\$242.22	\$726.66
		+Ped Bar Pull,Surface At	tt 28D,Pto	d Mtl Frnt,B/B/F		Sell Discount %:	67.00
		Clides	CD	2/4 extension roller slides as hey drawer fell sites	acion b	all booring on file descri	ıor
		Slides Paint/Steel Type	SR SS	+3/4-extension roller slides on box drawer, full-exter +smooth paint on smooth steel	ISION Da	an bearing on me draw	/ei
		Surface Finish	MT	+ medium tone			
		Lock	KA	+keyed alike			
		Pull Finish	MS	+metallic silver			
		Base Height	2F	+27 1/4" high (raised height)		0.511	
470	^	Drawer Interior	3M	+drawer divider in one box drawer, pencil tray in one		•	
472	3	LK14D.28BBF			List : Sell :	\$734.00 \$242.22	\$2,202.00 \$726.66
					Sal :	\$242.22	⊅/∠0.00


131





Item	Qty.	Product				Unit	Extended
		+Ped Bar Pull,Surface A	t 28D,Pt	d Mtl Frnt,B/B/F		Sell Discount %:	67.00
		Slides Paint/Steel Type Surface Finish Lock Pull Finish Base Height	SR SS MT KA MS 2F	+3/4-extension roller slides on box drawer, full-extension paint on smooth steel + medium tone + keyed alike + metallic silver +27 1/4" high (raised height)		Ü	
473	1	Drawer Interior LK14D.28BBF	3M	+drawer divider in one box drawer, pencil tray in or	ne box ar <i>List :</i>	awer, 2 file converter \$734.00	\$ in file drawer \$734.00
		+Ped Bar Pull,Surface A	++ 28D D+	d Mtl Ernt R/R/E	Sell :	\$242.22 <i>Sell Discount %;</i>	\$242.22 67.00
		+1 ca bai i ali, sarrace A	200,1 (u witi i i i i i, b, b, i		Sen Discourse 701	07.00
474	2	Slides Paint/Steel Type Surface Finish Lock Pull Finish Base Height Drawer Interior LK14D.28BBF	SR SS MT KA MS 2F 3M	+3/4-extension roller slides on box drawer, full-extension paint on smooth steel + medium tone + keyed alike + metallic silver +27 1/4" high (raised height) + drawer divider in one box drawer, pencil tray in or		awer, 2 file converter \$734.00 \$242.22	s in file drawer \$1,468.00 \$484.44
		+Ped Bar Pull,Surface A	t 28D,Pt	d Mti Frnt,B/B/F		Sell Discount %:	67.00
475	12	Slides Paint/Steel Type Surface Finish Lock Pull Finish Base Height Drawer Interior LK14D.28BBF	SR SS MT KA MS 2F 3M	+3/4-extension roller slides on box drawer, full-extension paint on smooth steel + medium tone + keyed alike + metallic silver +27 1/4" high (raised height) + drawer divider in one box drawer, pencil tray in or		T.	
		+Ped Bar Pull,Surface A	t 28D,Pt	d Mtl Frnt,B/B/F	Sai.	Sell Discount %:	67.00
		Slides Paint/Steel Type Surface Finish Lock Pull Finish Base Height	SR SS MT KA MS 2F	+3/4-extension roller slides on box drawer, full-ext +smooth paint on smooth steel +medium tone +keyed alike +metallic silver +27 1/4" high (raised height)		T.	
476	1	Drawer Interior Y1300.30	3M	+drawer divider in one box drawer, pencil tray in or	ne box dr <i>List :</i>	awer, 2 file converter \$213.00	s in file drawer \$213.00
	·	@Hinged Cable Trough,	30D		Sell :	\$88.54 Sell Discount %:	\$88.54 58.43
477	6	Finish Y1300.30 @Hinged Cable Trough,	30D 8Q	@folkstone grey	List: Sell:	\$213.00 \$88.54 Sell Discount %:	\$1,278.00 \$531.24 58.43
		eriinged Cable Trough,	300			Sen Discourie 70,	30.43
478	2	Finish Y1300.30	Q8	@folkstone grey	List : Sell :	\$213.00 \$88.54	\$426.00 \$177.08
		@Hinged Cable Trough,	30D			Sell Discount %:	58.43
479	7	Finish Y1300.30	8Q	@folkstone grey	List : Sell :	\$213.00 \$88.54	\$1,491.00 \$619.78

132





Item	Qty.	Product		Unit	Extended
		@Hinged Cable Trough, 30D		Sell Discount %:	58.43
480	1	Finish 8Q @folkstone grey Y1500.606 +Pwr Plug Strip,6 AC outlets,6' I	List : Sell :	\$70.00 \$30.80 Sell Discount %:	\$70.00 \$30.80 56.00
481	6	Y1500.606 +Pwr Plug Strip,6 AC outlets,6' I	List : Sell :	\$70.00 \$30.80 Sell Discount %;	\$420.00 \$184.80 56.00
482	2	Y1500.606 +Pwr Plug Strip,6 AC outlets,6' I	List : Sell :	\$70.00 \$30.80 Sell Discount %:	\$140.00 \$61.60 56.00
483	7	Y1500.606 +Pwr Plug Strip,6 AC outlets,6' I	List: Sell;	\$70.00 \$30.80 Sell Discount %:	\$490.00 \$215.60 56.00
			Subtotal:	List : Sell :	\$218,696.00 \$65,457.67
Alias 484		WS-3A 1B2JK7- +Lock Plug and Key,Chrome UM Series	List : Sell :	\$10.00 \$2.90 Sell Discount %:	\$20.00 \$5.80 71.00
485	2	Key Number 226 +key number 226 1B2JK7- +Lock Plug and Key,Chrome UM Series	List: Sell:	\$10.00 \$2.90 Sell Discount %:	\$20.00 \$5.80 71.00
486	2	Key Number 227 +key number 227 1B2JK7- +Lock Plug and Key, Chrome UM Series	List : Sell :	\$10.00 \$2.90 Sell Discount %:	\$20.00 \$5.80 71.00
487	2	Key Number 228 +key number 228 1B2JK7- +Lock Plug and Key,Chrome UM Series	List: Sell:	\$10.00 \$2.90 Sell Discount %:	\$20.00 \$5.80 71.00
488	2	Key Number 229 +key number 229 1B2JK7- +Lock Plug and Key,Chrome UM Series	List : Sell :	\$10.00 \$2.90 Sell Discount %:	\$20.00 \$5.80 71.00
489	2	Key Number 230 +key number 230 1B2JK7- +Lock Plug and Key, Chrome UM Series	List: Sell:	\$10.00 \$2.90 Sell Discount %:	\$20.00 \$5.80 71.00
490	2	Key Number 231 +key number 231 1B2JK7-	List : Sell :	\$10.00 \$2.90	\$20.00 \$5.80






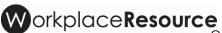
Item	Qty.	Product				Unit	Extended
		+Lock Plug and Key,Chr	ome UM S	Series		Sell Discount %:	71.00
491	2	Key Number 1B2JK7- +Lock Plug and Key,Chr	232 ome UM S	+key number 232 Series	List : Sell :	\$10.00 \$2.90 <i>Sell Discount %:</i>	\$20.00 \$5.80 71.00
492	1	Key Number FT110.4224N +Frame,Base Covers, no	233	+key number 233	List : Sell :	\$202.00 \$58.58 <i>Sell Discount %;</i>	\$202.00 \$58.58 71.00
493	8	Base Finish FT110.4230N +Frame,Base Covers, no	CN	+ metallic champagne	List : Sell :	\$213.00 \$61.77 Sell Discount %:	\$1,704.00 \$494.16 71.00
494	8	Base Finish FT110.4236J +Frame,Base Covers, Pv	CN	+metallic champagne	List : Sell :	\$238.00 \$69.02 Sell Discount %;	\$1,904.00 \$552.16 71.00
495	1	Base Finish FT112.24AP +Frame Top Cap,Standa	CN ard Ptd 24	+metallic champagne	List : Sell :	\$31.00 \$8.99 Sell Discount %:	\$31.00 \$8.99 71.00
496	8	Surface Finish FT112.30AP +Frame Top Cap,Standa	CN ard Ptd 30	+metallic champagne	List : Sell :	\$34.00 \$9.86 Sell Discount %:	\$272.00 \$78.88 71.00
497	8	Surface Finish FT112.36AP +Frame Top Cap,Standa	CN ard Ptd 36	+metallic champagne	List : Sell :	\$38.00 \$11.02 <i>Sell Discount %:</i>	\$304.00 \$88.16 71.00
498	4	Surface Finish FT121.346 +Conn 90,Universal,3wa	CN ay-for 46H	+metallic champagne	List : Sell :	\$76.00 \$22.04 Sell Discount %:	\$304.00 \$88.16 71.00
499	4	FT123.142BP +Conn Cover 90-Deg, 1	Side Cov	ered,Base Cover Ptd 42H	List : Sell :	\$44.00 \$12.76 Sell Discount %;	\$176.00 \$51.04 71.00
500	4	Surface Finish FT126.3AP +Top Cap, Conn 90-Deg	CN J, Connec	+metallic champagne ts-3 Frame Top Caps Ptd	List: Sell:	\$33.00 \$9.57 Sell Discount %:	\$132.00 \$38.28 71.00
501	4	Surface Finish FT128.42 +Connection Hardware,	CN Frame-to	+metallic champagne p-Frame 42H	List : Sell :	\$26.00 \$7.54 Sell Discount %:	\$104.00 \$30.16 71.00






Item	Qty.	Product				Unit	Extended
502	9	FT160.42BP			List : Sell ;	\$62.00 \$17.98	\$558.00 \$161.82
		+Finished End,Base Cov	er Ptd 42	Н		Sell Discount %:	71.00
	_	Surface Finish	CN	+metallic champagne	154	4450.00	44.000.00
503	8	FT170.3030T			List : Sell :	\$150.00 \$43.50	\$1,200.00 \$348.00
		+Lower Tile, Tackable F	abric 30H	30W		Sell Discount %:	71.00
		Horizontal Bead Finish Surface Finish	CN 2I	+metallic champagne +grasscloth-Pr Cat 1			
E04	2	2I_Colors	07	+grasscloth lea	List :	\$145.00	\$290.00
504	2	FT180.3724T	ala Falawia	2711 2414	Sell :	\$42.05 Sell Discount %:	\$240.00 \$84.10 71.00
		+Tile,Full-Height,Tacka	ole Fabric	3/H 24VV		Sell Discoulle 70.	71.00
		Horizontal Bead Finish Fabric	CN 1WS	+ metallic champagne + whisper-Pr Cat 1			
505	8	1WS_Colors FT180.3730T	15	+whisper blueberry	List :	\$153.00	\$1,224.00
000	O	+Tile,Full-Height,Tackal	hle Fahric	37H 30W	Sell :	\$44.37 Sell Discount %:	\$354.96 71.00
		•					
		Horizontal Bead Finish Fabric	CN 1WS	+ metallic champagne + whisper-Pr Cat 1			
506	16	1WS_Colors FT180.3736T	15	+whisper blueberry	List :	\$188.00	\$3,008.00
		+Tile,Full-Height,Tacka	ole Fabric	37H 36W	Sell :	\$54.52 <i>Sell Discount %:</i>	\$872.32 71.00
		Horizontal Bead Finish	CN				
		Fabric	1WS	+ metallic champagne + whisper-Pr Cat 1			
507	8	1WS_Colors FT181.0730T	15	+whisper blueberry	List:	\$75.00	\$600.00
		+Upper Tile, Tackable Fabric 07H 30W			Sell :	\$21.75 Sell Discount %:	\$174.00 71.00
		Horizontal Bead Finish	CN	+ metallic champagne			
		Surface Finish 21_Colors	2I 07	+grasscloth-Pr Cat 1 +grasscloth lea			
508	5	FT190.42	07	r grassion noa	List : Sell :	\$70.00 \$20.30	\$350.00 \$101.50
		+Wall Start 42H			Sc., .	Sell Discount %:	71.00
509	8	FT199.			List :	\$73.00	\$584.00
		+Cable Management Tro	ough		Sell :	\$21.17 Sell Discount %:	\$169.36 71.00
F10	0	ETAOD A	Ü		List:	\$45.00	\$360.00
510	8	FT29B.2	. 4 !		Sell :	\$13.05	\$104.40
		+Surface Ganging Brack	et,pair			Sell Discount %:	71.00
511	4	FT2A1.30FL			List : Sell :	\$379.00 \$109.91	\$1,516.00 \$439.64
		+Open Support, Archtrl F	oot,Fram	ne-Att,Fxd Hght,Lft 30D	···•	Sell Discount %:	71.00
		Surface Finish	CN	+metallic champagne			





512		Product				Unit	Extended
312	4	FT2A1.30FR			List : Sell :	\$379.00 \$109.91	\$1,516.00 \$439.64
		+Open Support, Archtrl F	oot,Fram	e-Att,Fxd Hght,Rt 30D	sai.	Sell Discount %:	71.00
		Surface Finish	CN	+ metallic champagne			
513	8	FTS10.2442LS			List : Sell :	\$258.00 \$74.82	\$2,064.00 \$598.56
		+Rectangular Surface,So	q-Edge, L	am Top/Thermo Edge, 24D 42W, No Brkts		Sell Discount %:	71.00
		Top Finish	LBN	+ classic linen			
514	8	Edge Finish FTS10.3072LS	LBN	+ classic linen	List :	\$555.00	\$4,440.00
		Doctangular Surface Se	a Edgo I	am Top/Thermo Edge, 30D 72W, No Brkts	Sell :	\$160.95 <i>Sell Discount %:</i>	\$1,287.60 71.00
		-				Sen Discouric 70.	71.00
		Top Finish Edge Finish	LBN LBN	+ classic linen + classic linen			
515	8	FV696.48	23.1	. 3.333.6	List :	\$75.00 \$21.75	\$600.00
		*Stiffener, 48W			Sell :	\$21.75 <i>Sell Discount %:</i>	\$174.00 71.00
54 /	0	EV.000 N.W.44.07.0D			l inte	¢2/0.00	¢2.052.00
516	8	FV980.WM1272R			List : Sell :	\$369.00 \$107.01	\$2,952.00 \$856.08
		+Tackboard,wall mntd,T	ckble Fab	oric,Hrzntl 12H 72W		Sell Discount %:	71.00
		Fabric	1WS	+whisper-Pr Cat 1			
517	8	1WS_Colors LK14D.24FF	15	+ whisper blueberry	List :	\$685.00	\$5,480.00
		+Ped Bar Pull,Surface At	t 24D Pto	Mtl Frot F/F	Sell :	\$226.05 Sell Discount %:	\$1,808.40 67.00
		+1 ca bai i ali,5aiiacc At	.(240,1 (0	(1011) 1111(,171		Sen Discourse 701	07.00
		Slides Paint/Steel Type	SB SS	+full-extension ball-bearing +smooth paint on smooth steel			
		Surface Finish	MT	+ medium tone			
		Lock Pull Finish	KA MS	+keyed alike +metallic silver			
		Base Height	2F	+27 1/4" high (raised height) +2 file converters in each file drawer			
518	8	Drawer Interior LK14D.28BBF	1M	+2 me converters in each me drawer	List:	\$734.00	\$5,872.00
		+Ped Bar Pull,Surface At	t 28D Ptd	Mtl Frnt R/R/F	Sell :	\$242.22 <i>Sell Discount %:</i>	\$1,937.76 67.00
		Trea barran, surrace At	1 200,1 10	(With 11111, 57 57)		20,12,0000,10 70,	07.00
		Slides Paint/Steel Type	SR SS	+3/4-extension roller slides on box drawer, full-ex +smooth paint on smooth steel	tension ba	all bearing on file draw	/er
		Surface Finish	MT	+ medium tone			
		Lock Pull Finish	KA MS	+keyed alike +metallic silver			
		Base Height Drawer Interior	2F 3M	+27 1/4" high (raised height) +drawer divider in one box drawer, pencil tray in	ono hov dr	rawor 2 filo convertor	s in file drawer
519	8	Y1300.30	JIVI	+drawer divider in one box drawer, pencir tray in	List:	\$213.00	\$1,704.00
		@Hinged Cable Trough,	30D		Sell :	\$88.54 Sell Discount %:	\$708.32 58.43
		Finish	8Q	@folkstone grey			
520	8	Y1500.606	60	@TOTIVOLORI GLEY	List:	\$70.00	\$560.00
		+Pwr Plug Strip,6 AC ou	tlets.6' I		Sell :	\$30.80 Sell Discount %:	\$246.40 56.00
		riag strip,o no ou					





Item	Qty.	Product				Unit	Extended
•					Subtotal:	List : Sell :	\$40,171.00 \$12,401.83
Alias	s 1:	WS-4					ψ. Ε/ το τισο
521	5	1B2JK7-			List : Sell :	\$10.00 \$2.90	\$50.00 \$14.50
		+Lock Plug and Key,Chr	ome UM	Series		Sell Discount %:	71.00
522	1	Key Number FT110.4224N	232	+key number 232	List : Sell :	\$202.00 \$58.58	\$202.00 \$58.58
		+Frame,Base Covers, no	knockou	ıts 42H 24W	SCII .	Sell Discount %:	71.00
523	2	Base Finish FT110.4230N	CN	+metallic champagne	List : Sell :	\$213.00 \$61.77	\$426.00 \$123.54
		+Frame,Base Covers, no	knockou	ıts 42H 30W	26,,,	Sell Discount %:	71.00
524	4	Base Finish FT110.4236J	CN	+metallic champagne	List : Sell :	\$238.00 \$69.02	\$952.00 \$276.08
		+Frame,Base Covers, Pv	vr/Data k	nockouts 42H 36W		Sell Discount %:	71.00
525	1	Base Finish FT110.4236N	CN	+metallic champagne	List : Sell :	\$226.00 \$65.54	\$226.00 \$65.54
		+Frame,Base Covers, no	knockou	ıts 42H 36W	Sc,,	Sell Discount %:	71.00
526	1	Base Finish FT112.24AP	CN	+metallic champagne	List : Sell :	\$31.00 \$8.99	\$31.00 \$8.99
		+Frame Top Cap,Standa	ard Ptd 24	IW		Sell Discount %:	71.00
527	2	Surface Finish FT112.30AP	CN	+metallic champagne	List : Sell :	\$34.00 \$9.86	\$68.00 \$19.72
		+Frame Top Cap,Standa	ard Ptd 30)W		Sell Discount %:	71.00
528	5	Surface Finish FT112.36AP	CN	+ metallic champagne	List : Sell :	\$38.00 \$11.02	\$190.00 \$55.10
		+Frame Top Cap,Standa	ard Ptd 36	5W		Sell Discount %:	71.00
529	2	Surface Finish FT121.246	CN	+metallic champagne	List : Sell :	\$65.00 \$18.85	\$130.00 \$37.70
		+Conn 90,Universal,2wa	ay,90 deg	-for 46H frames and lower	<i>3a</i> ₁ .	Sell Discount %:	71.00
530	2	FT123.242BP			List : Sell :	\$59.00 \$17.11	\$118.00 \$34.22
		+Conn Cover 90-Deg, 2	Sides Co	vered,Base Cover Ptd 42H	<i>36</i> .	Sell Discount %:	71.00
531	2	Surface Finish FT126.2AP	CN	+metallic champagne	List : Sell :	\$33.00 \$9.57	\$66.00 \$19.14
		+Top Cap, Conn 90-Deg	J, Connec	ts-2 Frame Top Caps, 90-Deg Ptd		Sell Discount %;	71.00






Item	Qty.	Product				Unit	Extended
532	5	Surface Finish FT128.42	CN	+ metallic champagne	List : Sell :	\$26.00 \$7.54	\$130.00 \$37.70
		+Connection Hardware,	Frame-to	o-Frame 42H	Sai .	Sell Discount %;	71.00
533	1	FT140.06	Dimont Co	nn act /llang	List : Sell :	\$186.00 \$53.94 <i>Sell Discount %:</i>	\$186.00 \$53.94
		+Power Entry, External	Direct Co	nnect 6 long		Seli Discouric 70.	71.00
534	4	Wiring Type FT150.36	LZ	+PVC-free	List : Sell :	\$145.00 \$42.05	\$580.00 \$168.20
		+Base Power Harness 3	6W			Sell Discount %:	71.00
535	1	Wiring Type FT155.A	LZ	+PVC-free	List : Sell :	\$192.00 \$55.68	\$192.00 \$55.68
		+15 Amp Receptacle 4 (Circuit, Du	ıplex, Circuit A 6/Pkg	55,,,	Sell Discount %:	71.00
536	1	Finish FT160.42BP	WN	+warm grey neutral	List : Sell :	\$62.00 \$17.98	\$62.00 \$17.98
		+Finished End,Base Cov	er Ptd 42	Н	SCII ,	Sell Discount %:	71.00
537	1	Surface Finish FT162.36	CN	+ metallic champagne	List : Sell :	\$53.00 \$15.37	\$53.00 \$15.37
		+Power Entry,Retrofit B	ase Cove	- 36W	SCII.	Sell Discount %:	71.00
538	1	Finish FT170.3024T	CN	+ metallic champagne	List : Sell :	\$143.00 \$41.47	\$143.00 \$41.47
		+Lower Tile, Tackable F	abric 30H	24W		Sell Discount %:	71.00
		Horizontal Bead Finish Surface Finish 21_Colors	CN 21 07	+metallic champagne +grasscloth-Pr Cat 1 +grasscloth lea			
539	2	FT170.3030T	0,	, grassion rea	List : Sell :	\$150.00 \$43.50	\$300.00 \$87.00
		+Lower Tile, Tackable F	abric 30H	30W		Sell Discount %:	71.00
		Horizontal Bead Finish Surface Finish 21_Colors	CN 21 07	+metallic champagne +grasscloth-Pr Cat 1 +grasscloth lea			
540	5	FT170.3036T	0,	, gracesion rea	List : Sell :	\$164.00 \$47.56	\$820.00 \$237.80
		+Lower Tile, Tackable F	abric 30H	36W		Sell Discount %:	71.00
		Horizontal Bead Finish Surface Finish 21_Colors	CN 21 07	+metallic champagne +grasscloth-Pr Cat 1 +grasscloth lea			
541	1	FT180.3724T	-		List : Sell :	\$145.00 \$42.05	\$145.00 \$42.05
		+Tile,Full-Height,Tackal	ole Fabric	37H 24W	23,,	Sell Discount %:	71.00
		Horizontal Bead Finish Fabric	CN 1WS	+ metallic champagne + whisper-Pr Cat 1			

138





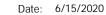
Item	Qty.	Product				Unit	Extended
542	2	1WS_Colors FT180.3730T	15	+whisper blueberry	List : Sell :	\$153.00 \$44.37	\$306.00 \$88.74
		+Tile,Full-Height,Tackal	ole Fabric	37H 30W	501.	Sell Discount %:	71.00
		Horizontal Bead Finish Fabric 1WS_Colors	CN 1WS 15	+metallic champagne +whisper-Pr Cat 1 +whisper blueberry			
543	5	FT180.3736T			List : Sell :	\$188.00 \$54.52 <i>Sell Discount %:</i>	\$940.00 \$272.60
		+Tile,Full-Height,Tackal	oie Fabric	3/H 36W		Sell Discount %;	71.00
		Horizontal Bead Finish Fabric 1WS_Colors	CN 1WS 15	+metallic champagne +whisper-Pr Cat 1 +whisper blueberry			
544	1	FT181.0724T			List : Sell :	\$69.00 \$20.01	\$69.00 \$20.01
		+Upper Tile, Tackable F	abric 07H	24W		Sell Discount %:	71.00
		Horizontal Bead Finish Surface Finish 21_Colors	CN 21 07	+metallic champagne +grasscloth-Pr Cat 1 +grasscloth lea			
545	2	FT181.0730T			List : Sell :	\$75.00 \$21.75	\$150.00 \$43.50
		+Upper Tile, Tackable Fa	abric 07H	30W		Sell Discount %:	71.00
		Horizontal Bead Finish Surface Finish 21_Colors	CN 21 07	+metallic champagne +grasscloth-Pr Cat 1 +grasscloth lea			
546	5	FT181.0736T		· g/	List : Sell :	\$79.00 \$22.91	\$395.00 \$114.55
		+Upper Tile, Tackable Fa	abric 07H	36W	SCII .	Sell Discount %:	71.00
		Horizontal Bead Finish Surface Finish 21_Colors	CN 21 07	+metallic champagne +grasscloth-Pr Cat 1 +grasscloth lea			
547	1	FT190.42		3	List : Sell :	\$70.00 \$20.30	\$70.00 \$20.30
		+Wall Start 42H			33,,,	Sell Discount %:	71.00
548	3	FT199.			List : Sell :	\$73.00 \$21.17	\$219.00 \$63.51
		+Cable Management Tro	ough		33,7	Sell Discount %:	71.00
549	1	FT290.24L			List : Sell :	\$31.00 \$8.99	\$31.00 \$8.99
		+Surface Cantilever, for	20"-or 24	1" deep surface,Ift-hnd	<i>3</i> .	Sell Discount %:	71.00
550	1	Finish FT290.24R	RS	+ironstone	List : Sell :	\$31.00 \$8.99	\$31.00 \$8.99
		+Surface Cantilever, for	20"-or 24	1" deep surface,rt-hnd	Sell :	\$8.99 Sell Discount %;	71.00
		Finish	RS	+ironstone			
551	2	FT290.30L			List : Sell :	\$38.00 \$11.02	\$76.00 \$22.04






Item	Qty.	Product				Unit	Extended
		+Surface Cantilever, for	30"- dee	p surface,lft-hnd		Sell Discount %:	71.00
552	2	Finish FT290.30R	RS	+ironstone	List: Sell:	\$38.00 \$11.02	\$76.00 \$22.04
		+Surface Cantilever, for	30"- dee	p surface,rt-hnd		Sell Discount %:	71.00
553	2	Finish FT29B.2	RS	+ironstone	List : Sell :	\$45.00 \$13.05	\$90.00 \$26.10
		+Surface Ganging Bracke	et,pair			Sell Discount %:	71.00
554	1	FT29B.2 +Surface Ganging Bracke	at nair		List: Sell:	\$45.00 \$13.05 <i>Sell Discount %:</i>	\$45.00 \$13.05 71.00
			r,pan				71.00
555	1	+Open Support, Archtrl F	oot,Fram	ne-Att,Fxd Hght,Lft 12D Shared Mid-Run	List : Sell :	\$264.00 \$76.56 <i>Sell Discount %:</i>	\$264.00 \$76.56 71.00
556	1	Surface Finish FTS10.2436LS	CN	+metallic champagne	List:	\$228.00	\$228.00
		+Rectangular Surface,So	ղ-Edge, L	am Top/Thermo Edge, 24D 36W, No Brkts	Sell :	\$66.12 Sell Discount %:	\$66.12 71.00
557	1	Top Finish Edge Finish FTS10.2466LF	LBN LBN	+ classic linen + classic linen	List:	\$488.00	\$488.00
			ղ-Edge, L	am Top/Thermo Edge, 24D 66W, Frame Atch	Sell :	\$141.52 Sell Discount %:	\$141.52 71.00
558	2	Top Finish Edge Finish FTS10.3072LF	LBN LBN	+classic linen +classic linen	List : Sell ;	\$611.00 \$177.19	\$1,222.00 \$354.38
		+Rectangular Surface,So	ղ-Edge, L	am Top/Thermo Edge, 30D 72W, Frame Atch	Sell.	Sell Discount %:	71.00
559	1	Top Finish Edge Finish FV43H.WM1566LWTL	LBN LBN	+classic linen +classic linen	List :	\$1,841.00	\$1,841.00
		@Ovhd Stg Cab, Hinged Lock, 15H 66W	Doors, V	Vall Mount, Lam Case/Doors, Finished Case Top,	Sell :	\$533.89 Sell Discount %:	\$533.89 71.00
560	2	Lock Option Case/Edge Finish Door/Edge Finish FV696.57	KA WN WN	<pre>@keyed alike @warm grey neutral @warm grey neutral</pre>	List:	\$75.00	\$150.00
300	2				Sell:	\$21.75	\$43.50 71.00
		+Stiffener, 57 3/8W				Sell Discount %;	71.00
561	1	FV980.WM2466R			List : Sell :	\$553.00 \$160.37	\$553.00 \$160.37
		+Tackboard,wall mntd,T	ckble Fal	oric,Hrzntl 24H 66W		Sell Discount %:	71.00
			1WS 15	+ whisper-Pr Cat 1 + whisper blueberry			

140





+Twist LED Task Light, Single unit, Brkt Att Self: Self Discount	Item	Qty.	Product				Unit	Extended
+Twist LED Task Light, Single unit, Brkt Att 563 1 LK14D.24BBF	562	1	G6160.AB				\$440.00	\$440.00
+Ped Bar Pull, Surface Att 24D, Ptd Mtl Frnt, B/B/F Sildes SR +3/4-extension roller sildes on box drawer, full-extension ball bearing on file d Paint/Steel Type SS + medallic silver Base Height 2F +27 1/4" high (raised height) Drawer Interior 3M + drawer divider in one box drawer, pencil tray in one box drawer, 2 file convertes Sell: Sell Discount %. Full Finish MS + metallic silver Base Height 2F +27 1/4" high (raised height) Drawer Interior 3M + drawer divider in one box drawer, pencil tray in one box drawer, 2 file convertes Sell: Sell			+Twist LED Task Light,S	Single unit	Brkt Att	seii ;	\$127.60 Sell Discount %;	\$127.60 71.00
+ Ped Bar Pull, Surface Att 24D, Ptd Mtl Frnt, B/B/F Sildes	563	1	LK14D.24BBF				\$667.00 \$220.11	\$667.00 \$220.11
Paint/Steel Type SS +smooth paint on smooth steel Surface Finish MT +medium tone Lock KA +keyed alike Pull Finish MS +medialic silver Base Height 2F +27 1/4" high (raised height) Drawer Interior 3M +drawer divider in one box drawer, pencil tray in one box drawer, 2 file converted by the drawer divider in one box drawer, pencil tray in one box drawer, 2 file converted by the drawer divider divider divider drawer divider dependent depend			+Ped Bar Pull,Surface A	tt 24D,Ptd	MtI Frnt,B/B/F		Sell Discount %;	67.00
Base Helght 2F +27 1/4" high (raised helght) Drawer Interior 3M +drawer divider in one box drawer, pencil tray in one box drawer, 2 file converted by the conve			Paint/Steel Type Surface Finish Lock	SS MT KA	+smooth paint on smooth steel +medium tone +keyed alike	ension ba	all bearing on file drav	ver
Self								
+Ped Bar Pull, Surface Att 24D, Ptd Mtl Frnt, F/F Sildes SB + full-extension ball-bearing Paint/Steel Type SS +smooth paint on smooth steel Paint/Steel Type SS +smooth paint on smooth steel Lock KA + keyed alike Pull Finish MS +metallic silver Base Helght 2F +271/4* high (raised height) Drawer Interior 1M +2 file converters in each file drawer 565 1 LK20D.302 +Lat File, Bar Pull Freestd, Ptd Mtl Frnt, 2 Dwr 30W Paint/Steel Type SS +smooth paint on smooth steel Lock KA +keyed alike Pull Finish MS +metallic silver Lock KA +keyed alike Pull Finish MS +metallic silver Counterweight CB +counterweight (recommended) Drawer Interior 2R +side-to-side filing rail 566 1 SA802076 Squared-Edge Transaction Surface Standard Product Reference: FT280.**LPLBNLBNCNCNJL Deviation::Shape - Width - Grain Direction Shape: **To be L-shaped like an E2813 Depth:14:14" deep Width: **From inside station left to right: Spanning a 30" frame, 90 degree of Top Cap Material: P; painted standard top cap Top Finish: LBN:classic linen Edge Finish: LBN:classic linen Top Cap Finish: LBN:classic linen	564	1	Drawer Interior			List:	\$685.00	s in file drawer \$685.00 \$226.05
Paint/Steel Type SS + smooth paint on smooth steel Lock KA + keyed alike Pull Finish MS + metallic silver Base Height 2F + 27 1/4" high (raised height) Drawer Interior 1M + 2 file converters in each file drawer 565 1 LK20D.302			+Ped Bar Pull,Surface A	tt 24D,Ptd	Mtl Frnt,F/F	<i>50,1</i> .	Sell Discount %:	67.00
Lock KA + keyed alike + metallic silver Base Height 2F + 27 1/4" high (raised height) Drawer Interior 1M + 2 file converters in each file drawer 565 1 LK20D.302			Paint/Steel Type	SS	+smooth paint on smooth steel			
Drawer Interior 1M +2 file converters in each file drawer List: \$1,392.00 Sell: \$415.09 + Lat File, Bar Pull Freestd, Ptd Mtl Frnt, 2 Dwr 30W Paint/Steel Type SS +smooth paint on smooth steel Surface Finish MT +medium tone Lock KA +keyed alike Pull Finish MS +metallic silver Counterweight CB +counterweight (recommended) Drawer Interior 2R +side-to-side filing rail 566 1 SA802076 Squared-Edge Transaction Surface Standard Product Reference::FT280.**LPLBNLBNCNCNJL Deviation::Shape - Width - Grain Direction Shape: **:To be L-shaped like an E2813 Depth:14:14" deep Width: **:From inside station left to right: Spanning a 30" frame, 90 degree of Surface Material::laminate top/thermoplastic edge Top Cap Material::Painted standard top cap Top Finish:LBN:classic linen Edge Finish:LBN:classic linen Top Cap Finish:CN:metallic champagne			Lock Pull Finish	KA MS	+keyed alike +metallic silver			
+Lat File,Bar Pull Freestd,Ptd Mtl Frnt, 2 Dwr 30W Paint/Steel Type SS +smooth paint on smooth steel Surface Finish MT +medium tone Lock KA +keyed alike Pull Finish MS +metallic silver Counterweight CB +counterweight (recommended) Drawer Interior 2R +side-to-side filing rail 566 1 SA802076 Squared-Edge Transaction Surface Standard Product Reference:FT280.72LPLBNLBNCNCNJL Modified Product Reference::FT280.***LPLBNLBNCNCNJL Deviation::Shape - Width - Grain Direction Shape: ***.To be L-shaped like an E2813 Depth:14:14" deep Width: **.From inside station left to right: Spanning a 30" frame, 90 degree of Surface Material:L:laminate top/thermoplastic edge Top Cap Material:P: painted standard top cap Top Finish:LBN:classic linen Edge Finish:LBN:classic linen Top Cap Finish:CN:metallic champagne Stanchion Finish:CN:metallic champagne			- ·					
+Lat File,Bar Pull Freestd,Ptd Mtl Frnt, 2 Dwr 30W Paint/Steel Type SS +smooth paint on smooth steel Surface Finish MT +medium tone Lock KA +keyed alike Pull Finish MS +metallic silver Counterweight CB +counterweight (recommended) Drawer Interior 2R +side-to-side filling rail 566 1 SA802076 Squared-Edge Transaction Surface Standard Product Reference:FT280.72LPLBNLBNCNCNJL Modified Product Reference::FT280.**LPLBNLBNCNCNJL Deviation::Shape - Width - Grain Direction Shape: **:To be L-shaped like an E2813 Depth:14:14" deep Width: **:From inside station left to right: Spanning a 30" frame, 90 degree of Surface Material:L:laminate top/thermoplastic edge Top Cap Material:P:painted standard top cap Top Finish:LBN:classic linen Edge Finish:LBN:classic linen Top Cap Finish:CN:metallic champagne Stanchion Finish:CN:metallic champagne	565	1	LK20D.302				\$1,392.00 \$415.00	\$1,392.00 \$415.09
Surface Finish MT + medium tone Lock KA + keyed alike Pull Finish MS + metallic silver Counterweight CB + counterweight (recommended) Drawer Interior 2R + side-to-side filing rail 566 1 SA802076 Squared-Edge Transaction Surface Standard Product Reference:FT280.72LPLBNLBNCNCNJL Modified Product Reference::FT280.**LPLBNLBNCNCNJL Deviation::Shape - Width - Grain Direction Shape:**:To be L-shaped like an E2813 Depth:14:14" deep Width:**From inside station left to right: Spanning a 30" frame, 90 degree of Surface Material:L:laminate top/thermoplastic edge Top Cap Material:P:painted standard top cap Top Finish:LBN:classic linen Edge Finish:LBN:classic linen Top Cap Finish:CN:metallic champagne Stanchion Finish:CN:metallic champagne			+Lat File,Bar Pull Freest	d,Ptd Mtl I	Frnt, 2 Dwr 30W	sai.	Sell Discount %;	70.18
Lock KA + keyed alike Pull Finish MS + metallic silver Counterweight CB + counterweight (recommended) Drawer Interior 2R + side-to-side filing rail 566 1 SA802076 Squared-Edge Transaction Surface Standard Product Reference:FT280.72LPLBNLBNCNCNJL Modified Product Reference::FT280.**LPLBNLBNCNCNJL Deviation::Shape - Width - Grain Direction Shape:**:To be L-shaped like an E2813 Depth:14:14" deep Width:**:From inside station left to right: Spanning a 30" frame, 90 degree consurface Material:L:laminate top/thermoplastic edge Top Cap Material:P:painted standard top cap Top Finish:LBN:classic linen Edge Finish:LBN:classic linen Edge Finish:CN:metallic champagne Stanchion Finish:CN:metallic champagne								
Counterweight CB +counterweight (recommended) Drawer Interior 2R +side-to-side filling rail 566 1 SA802076 Squared-Edge Transaction Surface Standard Product Reference:FT280.72LPLBNLBNCNCNJL Modified Product Reference::FT280.**LPLBNLBNCNCNJL Deviation::Shape - Width - Grain Direction Shape:**:To be L-shaped like an E2813 Depth:14:14" deep Width:**:From inside station left to right: Spanning a 30" frame, 90 degree of Surface Material::L:laminate top/thermoplastic edge Top Cap Material:P:painted standard top cap Top Finish:LBN:classic linen Edge Finish:LBN:classic linen Top Cap Finish:CN:metallic champagne Stanchion Finish:CN:metallic champagne								
Drawer Interior 2R +side-to-side filling rail 566 1 SA802076 List: \$2,091.00 Sell: \$606.39 Squared-Edge Transaction Surface Standard Product Reference:FT280.72LPLBNLBNCNCNJL Modified Product Reference::FT280.**LPLBNLBNCNCNJL Deviation::Shape - Width - Grain Direction Shape:**:To be L-shaped like an E2813 Depth:14:14" deep Width:**:From inside station left to right: Spanning a 30" frame, 90 degree of Surface Material:L:laminate top/thermoplastic edge Top Cap Material:P:painted standard top cap Top Finish:LBN:classic linen Edge Finish:LBN:classic linen Top Cap Finish:CN:metallic champagne Stanchion Finish:CN:metallic champagne								
Squared-Edge Transaction Surface Standard Product Reference:FT280.72LPLBNLBNCNCNJL Modified Product Reference::FT280.**LPLBNLBNCNCNJL Deviation::Shape - Width - Grain Direction Shape:**:To be L-shaped like an E2813 Depth:14:14" deep Width:**:From inside station left to right: Spanning a 30" frame, 90 degree consurface Material:L:laminate top/thermoplastic edge Top Cap Material:P:painted standard top cap Top Finish:LBN:classic linen Edge Finish:LBN:classic linen Top Cap Finish:CN:metallic champagne Stanchion Finish:CN:metallic champagne			.,		,			
Standard Product Reference:FT280.72LPLBNLBNCNCNJL Modified Product Reference::FT280.**LPLBNLBNCNCNJL Deviation::Shape - Width - Grain Direction Shape:**:To be L-shaped like an E2813 Depth:14:14" deep Width:**:From inside station left to right: Spanning a 30" frame, 90 degree consurface Material:L:laminate top/thermoplastic edge Top Cap Material:P:painted standard top cap Top Finish:LBN:classic linen Edge Finish:LBN:classic linen Top Cap Finish:CN:metallic champagne Stanchion Finish:CN:metallic champagne	566	1	SA802076				\$2,091.00	\$2,091.00 \$606.39
Modified Product Reference::FT280.**LPLBNLBNCNCNJL Deviation::Shape - Width - Grain Direction Shape:**:To be L-shaped like an E2813 Depth:14:14" deep Width:**:From inside station left to right: Spanning a 30" frame, 90 degree consumption of the station left to right: Spanning a 30" frame, 90 degree consumption of the station left to right: Spanning a 30" frame, 90 degree consumption of the station left to right: Spanning a 30" frame, 90 degree consumption of the station left to right: Spanning a 30" frame, 90 degree consumption of the station left to right: Spanning a 30" frame, 90 degree consumption of the station left to right: Spanning a 30" frame, 90 degree consumption of the station left to right: Spanning a 30" frame, 90 degree consumption of the station left to right: Spanning a 30" frame, 90 degree consumption of the station left to right: Spanning a 30" frame, 90 degree consumption of the station left to right: Spanning a 30" frame, 90 degree consumption of the station left to right: Spanning a 30" frame, 90 degree consumption of the station left to right: Spanning a 30" frame, 90 degree consumption of the station left to right: Spanning a 30" frame, 90 degree consumption of the station left to right: Spanning a 30" frame, 90 degree consumption of the station left to right: Spanning a 30" frame, 90 degree consumption of the station left to right: Spanning a 30" frame, 90 degree consumption of the station left to right: Spanning a 30" frame, 90 degree consumption of the station left to right: Spanning a 30" frame, 90 degree consumption of the station left to right: Spanning a 30" frame, 90 degree consumption of the station left to right: Spanning a 30" frame, 90 degree consumption of the station left to right: Spanning a 30" frame, 90 degree consumption of the station left to right: Spanning a 30" frame, 90 degree consumption of the station left to right: Spanning a 30" frame, 90 degree consumption of the station left to right: Spanning a 30" frame, 90 degree consumption of the station left to right: Sp			Squared-Edge Transacti	on Surface		Sai .	Sell Discount %:	71.00
Width:**:From inside station left to right: Spanning a 30" frame, 90 degree consurface Material:L:laminate top/thermoplastic edge Top Cap Material:P:painted standard top cap Top Finish:LBN:classic linen Edge Finish:LBN:classic linen Top Cap Finish:CN:metallic champagne Stanchion Finish:CN:metallic champagne					Modified Product Reference::FT280.**LPLBNLBNCN Deviation::Shape - Width - Grain Direction Shape: **:To be L-shaped like an E2813			
Top Cap Finish:CN:metallic champagne Stanchion Finish:CN:metallic champagne					Width:**:From inside station left to right: Spanning Surface Material:L:laminate top/thermoplastic edge Top Cap Material:P:painted standard top cap Top Finish:LBN:classic linen	g a 30" f	rame, 90 degree conn	ector, 36" frame
Grain Direction:**:Grain to run with the 72" width NOTE:**:Corner top cap FT126 ordered separately					Top Cap Finish:CN:metallic champagne Stanchion Finish:CN:metallic champagne Application:JL:stacking on 42"-high base frame Grain Direction:**:Grain to run with the 72" width			
007 1 11120107110	567	1	Y1423.CA10				\$599.00 \$249.00	\$599.00 \$249.00
					Dist,4 Simplex Recep,2 Pwrd USB,Pwr Cord	seli i	\$249.00 Sell Discount %;	\$249.00 58.43





Alias 1:		Finish	MS	@metallic silver			
				Cinicianio silvoi			****
					Subtotal:	List : Sell :	\$18,188.00 \$5,415.30
568 4	: '	WS-5					
	4	1B2JK7-			List : Sell :	\$10.00 \$2.90	\$40.00 \$11.60
		+Lock Plug and Key,Chr	ome UM S	Series	Sai .	Sell Discount %:	71.00
		Key Number	226	+key number 226			
569	1	FT110.4224N			List : Sell :	\$202.00 \$58.58	\$202.00 \$58.58
		+Frame,Base Covers, no	knockou	Sai.	Sell Discount %:	71.00	
		Base Finish	CN	+metallic champagne			
570 2	2	FT110.4236J			List : Sell :	\$238.00 \$69.02	\$476.00 \$138.04
		+Frame,Base Covers, Pv	vr/Data k	nockouts 42H 36W	con,	Sell Discount %;	71.00
		Base Finish	CN	+metallic champagne			
571 2	2	FT110.4248J			List : Sell :	\$269.00 \$78.01	\$538.00 \$156.02
		+Frame,Base Covers, Pv	vr/Data k	nockouts 42H 48W		Sell Discount %:	71.00
		Base Finish	CN	+ metallic champagne			
572	1	FT112.24AP			List : Sell :	\$31.00 \$8.99	\$31.00 \$8.99
		+Frame Top Cap,Standa	rd Ptd 24	W		Sell Discount %:	71.00
F70 /	0	Surface Finish	CN	+metallic champagne	lint.	¢20.00	¢7/ 00
573 2	2	FT112.36AP			List : Sell :	\$38.00 \$11.02	\$76.00 \$22.04
		+Frame Top Cap,Standa	rd Ptd 36	W		Sell Discount %:	71.00
<i>(</i>	_	Surface Finish	CN	+metallic champagne	liat.	¢45.00	¢120.00
574 2	2	FT121.246			List : Sell :	\$65.00 \$18.85	\$130.00 \$37.70
		+Conn 90,Universal,2wa	ıy,90 deg	-for 46H frames and lower		Sell Discount %:	71.00
575 2	2	FT123.242BP			List : Sell :	\$59.00 \$17.11	\$118.00 \$34.22
		+Conn Cover 90-Deg, 2	Sides Co	vered,Base Cover Ptd 42H	Sell.	\$17.11 Sell Discount %:	71.00
		Surface Finish	CN	+metallic champagne			
576 2	2	FT126.2AP			List : Sell :	\$33.00 \$9.57	\$66.00 \$19.14
		+Top Cap, Conn 90-Deg	, Connec	ts-2 Frame Top Caps, 90-Deg Ptd		Sell Discount %:	71.00
	•	Surface Finish	CN	+ metallic champagne	11-1	¢2/ 00	\$52.00
577 2	2	FT128.42			List : Sell :	\$26.00 \$7.54	\$52.00 \$15.08
		+Connection Hardware,	Frame-to	-Frame 42H		Sell Discount %:	71.00
578	1	FT160.42BP			List :	\$62.00 \$17.00	\$62.00
		+Finished End,Base Cov	er Ptd 42	Н	Sell :	\$17.98 <i>Sell Discount %:</i>	\$17.98 71.00






Item	Qty.	Product				Unit	Extended
579	1	Surface Finish FT170.3024T	CN	+ metallic champagne	List : Sell :	\$143.00 \$41.47	\$143.00 \$41.47
		+Lower Tile, Tackable F	abric 30H	1 24W	Sai.	Sell Discount %;	71.00
		Horizontal Bead Finish Surface Finish 21_Colors	CN 21 07	+metallic champagne +grasscloth-Pr Cat 1 +grasscloth lea			
580	2	FT170.3036T +Lower Tile, Tackable F	abric 30L	1 36\\\	List : Sell :	\$164.00 \$47.56 <i>Sell Discount %:</i>	\$328.00 \$95.12 71.00
						SCH DISCOURT 70.	71.00
581	2	Horizontal Bead Finish Surface Finish 2I_Colors FT170.3048T	CN 2I 07	+ metallic champagne + grasscloth-Pr Cat 1 + grasscloth lea	List:	\$182.00	\$364.00
		+Lower Tile, Tackable F	abric 30H	48W	Sell :	\$52.78 Sell Discount %:	\$105.56 71.00
F.0.2	1	Horizontal Bead Finish Surface Finish 2I_Colors	CN 21 07	+ metallic champagne + grasscloth-Pr Cat 1 + grasscloth lea	l inte	¢145.00	¢145.00
582	1	FT180.3724T +Tile,Full-Height,Tackal	ole Fabric	37H 24W	List : Sell :	\$145.00 \$42.05 <i>Sell Discount %:</i>	\$145.00 \$42.05 71.00
583	2	Horizontal Bead Finish Fabric 1WS_Colors FT180.3736T	CN 1WS 15	+ metallic champagne + whisper-Pr Cat 1 + whisper blueberry	List :	\$188.00	\$376.00
		+Tile,Full-Height,Tackal	ole Fabric	37H 36W	Sell :	\$54.52 Sell Discount %:	\$109.04 71.00
584	2	Horizontal Bead Finish Fabric 1WS_Colors FT180.3748T	CN 1WS 15	+ metallic champagne + whisper-Pr Cat 1 + whisper blueberry	List:	\$211.00	\$422.00
		+Tile,Full-Height,Tackal	ole Fabric	37H 48W	Sell :	\$61.19 Sell Discount %:	\$122.38 71.00
		Horizontal Bead Finish Fabric 1WS Colors	CN 1WS	+ metallic champagne + whisper-Pr Cat 1			
585	1	FT181.0724T	15	+whisper blueberry	List : Sell :	\$69.00 \$20.01	\$69.00 \$20.01
		+Upper Tile, Tackable F	abric 07F	1 24W		Sell Discount %:	71.00
		Horizontal Bead Finish Surface Finish 21_Colors	CN 21 07	+metallic champagne +grasscloth-Pr Cat 1 +grasscloth lea			
586	2	FT181.0736T	abria 071	1277	List: Sell:	\$79.00 \$22.91	\$158.00 \$45.82
		+Upper Tile, Tackable Fa	avi ic 07F	1 20 VV		Sell Discount %;	71.00
		Horizontal Bead Finish Surface Finish 21_Colors	CN 21 07	+ metallic champagne + grasscloth-Pr Cat 1 + grasscloth lea			





Item	Qty.	Product				Unit	Extended
587	2	FT181.0748T			List : Sell :	\$88.00 \$25.52	\$176.00 \$51.04
		+Upper Tile, Tackable Fa	ıbric 07H	48W	sai.	Sell Discount %;	71.00
		Horizontal Bead Finish Surface Finish 21_Colors	CN 21 07	+ metallic champagne + grasscloth-Pr Cat 1 + grasscloth lea			
588	1	FT190.42	07	i grassciotti ica	List:	\$70.00	\$70.00
		+Wall Start 42H			Sell :	\$20.30 Sell Discount %:	\$20.30 71.00
589	1	FT199.			List : Sell ;	\$73.00 \$21.17	\$73.00 \$21.17
		+Cable Management Tro	ugh		Sei .	Sell Discount %:	71.00
590	1	FT280.96LP			List : Sell :	\$1,161.00 \$336.69	\$1,161.00 \$336.69
		+Trans Surf, Sq-Edge La	m Top/T	hermo Edge Surf, Ptd Stndrd Top Cap 96W	<i>50,7</i> .	Sell Discount %;	71.00
		Top Finish Edge Finish Top Cap Finish Stanchion Finish Application	LBN LBN CN CN JL	+classic linen +classic linen +metallic champagne +metallic champagne +stacking on 42"-high base frame			
591	1	FT290.30R			List: Sell:	\$38.00 \$11.02	\$38.00 \$11.02
		+Surface Cantilever, for	30"- dee	p surface,rt-hnd	Scir.	Sell Discount %;	71.00
592	1	Finish FT29B.2	RS	+ ironstone	List: Sell:	\$45.00 \$13.05	\$45.00 \$13.05
		+Surface Ganging Bracke	et,pair			Sell Discount %:	71.00
593	1	FT2A1.30FL			List : Sell ;	\$379.00 \$109.91	\$379.00 \$109.91
		+Open Support, Archtrl F	oot,Fram	ne-Att,Fxd Hght,Lft 30D	Sei .	Sell Discount %:	71.00
594	1	Surface Finish FTS10.2466LF	CN	+ metallic champagne	List :	\$488.00	\$488.00
		+Rectangular Surface,So	ղ-Edge, L	am Top/Thermo Edge, 24D 66W, Frame Atch	Sell :	\$141.52 Sell Discount %:	\$141.52 71.00
595	1	Top Finish Edge Finish FTS10.3072LF	LBN LBN	+classic linen +classic linen	List:	\$611.00	\$611.00
		+Rectangular Surface,So	ղ-Edge, L	am Top/Thermo Edge, 30D 72W, Frame Atch	Sell :	\$177.19 Sell Discount %:	\$177.19 71.00
596	1	Top Finish Edge Finish FV696.43	LBN LBN	+classic linen +classic linen	List:	\$75.00	\$75.00
		+Stiffener, 43 1/4W			Sell :	\$21.75 Sell Discount %:	\$21.75 71.00
597	1	LK10D.20BBF			List : Sell :	\$693.00 \$228.69	\$693.00 \$228.69





Workplace**Resource**Quote# 01190497-1 (REVISED 06/15/2020) HAYS COUNTY / PUBLIC SERVICE BUILDING - HERMAN MILLER US COMMUNITIES CONTRACT# 4400003403 Pricing Valid for 30 Days

Item	Qty	. Product				Unit	Extended
		+Ped Bar Pull,Freestd,P	td Mtl Frn	t, 20D B/B/F		Sell Discount %:	67.00
		Slides Paint/Steel Type Surface Finish Lock Pull Finish Base Height Drawer Interior	SR SS MT KA MS 1F 3M	+3/4-extension roller slides on box drawer, full +smooth paint on smooth steel +medium tone +keyed alike +metallic silver +standard height +drawer divider in one box drawer, pencil tray		·	
598	1	LK14D.24FF		,	List : Sell :	\$685.00 \$226.05	\$685.00 \$226.05
		+Ped Bar Pull,Surface A	tt 24D,Pto	d MtI Frnt,F/F	Sell.	Sell Discount %:	67.00
599	2	Slides Paint/Steel Type Surface Finish Lock Pull Finish Base Height Drawer Interior LK20D.302	SB SS MT KA MS 2F 1M	+full-extension ball-bearing +smooth paint on smooth steel + medium tone +keyed alike + metallic silver +27 1/4" high (raised height) +2 file converters in each file drawer	List:	\$1,392.00	\$2,784.00
		+Lat File,Bar Pull Freest	d.Ptd Mtl	Frnt. 2 Dwr 30W	Sell :	\$415.09 Sell Discount %:	\$830.18 70.18
		Paint/Steel Type Surface Finish Lock Pull Finish Counterweight Drawer Interior	SS MT KA MS CB 2R	+smooth paint on smooth steel +medium tone +keyed alike +metallic silver +counterweight (recommended) +side-to-side filing rail			
600	1	LTPL-06020			List : Sell :	\$448.00 \$133.59	\$448.00 \$133.59
		@Tu File Top, Lam Top/	TP Edge	60W 20D		Sell Discount %:	70.18
601	1	Top/Edge Finish Y1300.30 @Hinged Cable Trough,	LBN	+ classic linen	List : Sell :	\$213.00 \$88.54 <i>Sell Discount %;</i>	\$213.00 \$88.54 58.43
						Sen Discourse 707	00.10
602	1	Finish Y1500.606 +Pwr Plug Strip,6 AC ou	8Q tlets,6' l	@folkstone grey	List : Sell :	\$70.00 \$30.80 <i>Sell Discount %:</i>	\$70.00 \$30.80 56.00
				Si	ubtotal:	List : Sell :	\$11,805.00
Alias	s 1:	z_Services				Seii.	\$3,542.33
603	1				List : Sell :	\$1,575.00 \$1,575.00	\$1,575.00 \$1,575.00
		Design Services				Sell Discount %;	0.00
604	1	INSTALL Delivery and Installation	During N	lormal Business Hours, 8:00-5:00, Mon-Fri	List : Sell :	\$32,300.00 \$32,300.00 Sell Discount %:	\$32,300.00 \$32,300.00 0.00
				Sı	ubtotal:	List : Sell :	\$33,875.00 \$33,875.00



Date: 6/15/2020

workplace**Resource**Quote# 01190497-1 (REVISED 06/15/2020) HAYS COUNTY / PUBLIC SERVICE BUILDING - HERMANMILLER US COMMUNITIES CONTRACT# 4400003403 Pricing Valid for 30 Days

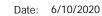
Qty. Product Item Unit Extended

Total:

\$764,045.00

Sell: \$271,442.06

List:



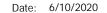


Item	Qty	. Product				Unit	Extended
Alias	31:	CH-15					
1	6	23037			List : Sell :	\$1,366.00 \$546.40	\$8,196.00 \$3,278.40
		Brio 22x22x32 Guest			SCII.	Sell Discount %:	60.00
	Fak	Finish Grade Grade L1 Leather oric, Helvetia Basic Leather	BUW L1 BASL1 3068776	Burnished (BUW) Grade L1 Leather Helvetia Basic Leather Cobalt BA82			
	rai	onc, Heivena basic Leather	3008770	CODAIT DAG2	Subtotal:	List : Sell :	\$8,196.00 \$3,278.40
Alias	s 1:	CH-8					, ,
2	2	1677			List : Sell :	\$3,661.00 \$1,464.40	\$7,322.00 \$2,928.80
		Modern Amenity 26.5x3	3.25x44 CI	losed Arm 3-Position Recliner	Sell :	\$1,464.40 Sell Discount %:	60.00
	Fabr	d Species, Modern Amenity Arm Caps Finish, Veneer/Wood Drop Table Finish Drainage Bag Hook Seat Back ic and Leather Grade, 6 yd Grade L1 Leather Helvetia Basic Leather CAL TB 133 Certification Moisture Barrier Application	A8S X9 QEC X9 X9 X9 X9 L1 BASL1 3068774 X9	European Beech No Arm Caps (standard) Molasses (OEC) No Selection of Option No Selection of Option No Selection of Option No Selection of Option Select Grade L1 Leather Helvetia Basic Leather Terracotta BA56 No Selection of Option No Selection of Option			
					Subtotal:	List : Sell :	\$7,322.00 \$2,928.80
Alias	s 1:	CH-9					
3	7	23037			List : Sell :	\$1,366.00 \$546.40	\$9,562.00 \$3,824.80
		Brio 22x22x32 Guest			56,7	Sell Discount %;	60.00
	Fal	Finish Grade Grade L1 Leather oric, Helvetia Basic Leather	MNW L1 BASL1 3068776	Root (MNW) Grade L1 Leather Helvetia Basic Leather Cobalt BA82			
•					Subtotal:	List : Sell :	\$9,562.00 \$3,824.80
Alias	31:	MISC				Seli .	\$3,024.00
4	3	Edge banding			List :	\$10.00	\$30.00
		Root Edge banding			Sell :	\$4.00 Sell Discount %:	\$12.00 60.00
5	2	Touch up kit			List :	\$10.00	\$20.00
		Root Touch up kit			Sell :	\$4.00 Sell Discount %:	\$8.00 60.00
6	1	Touchupkit			List : Sell :	\$10.00 \$4.00	\$10.00 \$4.00
					3ell ;	\$4.UU	\$4.UU



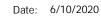


		. Product				Unit	Extended
				Su	ıbtotal:	∐st: Sell:	\$60.00 \$24.00
Alias	s 1:	MP-1					
7	12	6-1619MP8			List : Sell :	\$895.00 \$358.00	\$10,740.00 \$4,296.00
		Mobile Pedestal, Box/F	ile, Unfinish	ed top, 15.625"W x 19.25"D x 20.4375"H		Sell Discount %:	60.00
8	10	Material Chassis Finish Top Drawer Finish Bottom Drawer Finish Lock Pull Pull Finish 6-1619SC2	T NW2 NW2 NW2 LCK1 Parallel MSL	TFL Root (NW2) Root (NW2) Root (NW2) Requires 1 Lock Core, Locking Parallel Luster Grey	<i>List :</i>	\$387.00	\$4,644.0
0	12	0-1019302			Sell :	\$154.80	\$1,857.60
		Seat Cushion for Mobil	e Peds MP4	, MP6, & MP8, 15.625"W x 19.25"C x 1.5"H		Sell Discount %:	60.00
9	1	Grade, Cushions Grade 6 Material Maharam Conduit LOCK-SET-1	GRADE 6 MACD 3078967	Grade 6 Material Maharam Conduit Canal 008	List :	\$0.00	\$0.00
7	'	Set of 1 lock and key.			Sell :	\$0.00 \$0.00 Sell Discount %;	\$0.00 \$0.00
		Finish Key Type Starting Key #, Black # of Lock sets	NICKEL CONSECUTIV 102 12	Nickel E Consecutive 102 Standard 12			
				Su	ıbtotal:	List : Sell :	\$15,384.00 \$6,153.60
Alias	s 1:	OFFICE 1216					
10	1	6-1672RSC1			List:	\$1,778.00	\$1,778.00
		Storage Tower Single I	Door - Right	Hinged 15.625" x 21.875" x 72"	Sell :	\$711.20 Sell Discount %:	\$711.2 60.00
		Storage	T NW2 NW2 LCK1 R7	TFL Root (NW2) Root (NW2) Requires 1 Lock Core, Locking Hanging Bar			
11	1		NW2 NW2 LCK1	Root (NW2) Root (NW2) Requires 1 Lock Core, Locking	List:	\$974.00	
11	1		NW2 NW2 LCK1 R7	Root (NW2) Root (NW2) Requires 1 Lock Core, Locking	List : Sell :	\$974.00 \$389.60 Sell Discount %:	
11	1	6-4819HDW3	NW2 NW2 LCK1 R7	Root (NW2) Root (NW2) Requires 1 Lock Core, Locking		\$389.60	\$389.6
	1	6-4819HDW3 48" x 18.5" Organizer v Material Chassis Finish Door Finish Door Finish	NW2 NW2 LCK1 R7 with Doors T NW2 ~SW NW2	Root (NW2) Root (NW2) Requires 1 Lock Core, Locking Hanging Bar TFL Root (NW2) TFL Wood Grain Root (NW2)	Sell : List :	\$389.60 Sell Discount %: \$1,446.00	\$1,446.00
		6-4819HDW3 48" x 18.5" Organizer v Material Chassis Finish Door Finish Door Finish Lock	NW2 NW2 LCK1 R7 with Doors T NW2 ~SW NW2 LCK2	Root (NW2) Root (NW2) Requires 1 Lock Core, Locking Hanging Bar TFL Root (NW2) TFL Wood Grain Root (NW2)	Sell :	\$389.60 Sell Discount %:	\$389.6 60.00 \$1,446.0
11		6-4819HDW3 48" x 18.5" Organizer v Material Chassis Finish Door Finish Door Finish Lock 6-7219HDW4	NW2 NW2 LCK1 R7 with Doors T NW2 ~SW NW2 LCK2	Root (NW2) Root (NW2) Requires 1 Lock Core, Locking Hanging Bar TFL Root (NW2) TFL Wood Grain Root (NW2)	Sell : List :	\$389.60 Sell Discount %: \$1,446.00 \$578.40	\$389.60 60.00 \$1,446.00 \$578.40



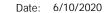


Item	Qty	r. Product				Unit	Extended
13	1	Lock 6-MCT-48/30	LCK2	Requires 2 Lock Cores, Locking	List : Sell :	\$457.00 \$182.80	\$457.00 \$182.80
		48" x 30" Rectangular V	Vorksurfac	ce	SGII.	Sell Discount %:	60.00
14	1	Vorksurface and Edge Type TFL Solid Top Color PP Edge TFL Edge Color Grommet Grommet Color Power Cutout 6-MCT-72/30	T ~S/S GR2 EY GR2 G1 G1 A9F	TFL/HPL-PP Edge TFL Solid Color with 3mm PP Edge Grey (GR2) Square Grey (GR2) No Grommet No Grommet No Cutout	<i>List :</i>	\$634.00	\$634.00
		72W 30D Rectangular W	/orksurfac	ce	Sell :	\$253.60 Sell Discount %;	\$253.60 60.00
45		Material Vorksurface and Edge Type TFL Solid Top Color PP Edge TFL Edge Color Grommet Grommet Color Power Cutout	T ~S/S GR2 EY GR2 G2 LK A9F	TFL/HPL-PP Edge TFL Solid Color with 3mm PP Edge Grey (GR2) Square Grey (GR2) Right Nickel No Cutout	link.	¢11/5 00	\$11/5.00
15	1	6-NW1630MPD1			List : Sell :	\$1,165.00 \$466.00	\$1,165.00 \$466.00
16	1	Worksurface Height Box Worksurfaces, 15.625"V Pull Finish 6-NW1630MPD3		Pedestal No Riser Support, Use with 30"D s"D x 27.875"H TFL Root (NW2) Root (NW2) Root (NW2) Finished Requires 1 Lock Core, Locking Parallel Luster Grey	List : Sell ;	\$1,169.00 \$467.60	\$1,169.00 \$467.60
		Worksurface Height File Worksurfaces, 15.625"V Pull Finish	V x 29.875 T NW2 NW2 NW2 LXT LCK1 Parallel	TFL Root (NW2) Root (NW2) Root (NW2) Finished Requires 1 Lock Core, Locking Parallel	seir:	\$467.60 Sell Discount %:	\$467.60 60.00
17	3		MSL	Luster Grey	List : Sell :	\$8.00 \$3.20	\$24.00
		4 x 4 Clamp Plate			Sell i	\$3.20 Sell Discount %:	\$9.60 60.00
18	1	DA16-1 12.875x5.625x1.125 Pe	ncil Tray		List : Sell :	\$42.00 \$16.80 Sell Discount %:	\$42.00 \$16.80 60.00
19	1	FT2198			List : Sell :	\$378.00 \$151.20	\$378.00 \$151.20





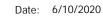
Item	Qty.	Product				Unit	Extended
		1-Piece Tackboard Use	with 72"W	Wallmount Organizers		Sell Discount %:	60.00
20	Gra	ade, Fabric for Tackboards Grade 1 Material Fabric, OFS TERRA FT2202 1-Piece Tackboard Use	GRADE 1 OFST 3100342 with 48"W	Grade 1 Material OFS Terra Sapphire Wallmount Organizers	List : Sell :	\$347.00 \$138.80 Sell Discount %:	\$347.00 \$138.80 60.00
21	Gra	nde, Fabric for Tackboards Grade 1 Material Fabric, OFS TERRA LOCK-SET-2 Set of 2 locks and keys	GRADE 1 OFST 3100342	Grade 1 Material OFS Terra Sapphire	List: Sell:	\$0.00 \$0.00 Sell Discount %:	\$0.00 \$0.00 60.00
22	1	Finish Key Type Starting Key #, Nickel # of Lock sets LOCK-SET-5 Set of 5 locks and keys	NICKEL ALIKE 152 1	Nickel Alike 152 Standard 1	List : Sell :	\$0.00 \$0.00 <i>Sell Discount %:</i>	\$0.00 \$0.00 60.00
23	1	Finish Key Type Starting Key #, Nickel # of Lock sets PS-62W White power supply (2)	NICKEL ALIKE 152 1	Nickel Alike 152 Standard 1 utlets (2) 2.1 amp USB charging port	List : Sell :	\$347.00 \$138.80 Sell Discount %:	\$347.00 \$138.80 60.00
24	1	SPTR48 Worksurface Straighter	ner, for uns	upported Worksurface width 48 " to 54"	List : Sell :	\$45.00 \$18.00 <i>Sell Discount %:</i>	\$45.00 \$18.00 60.00
25	2		y Efficient,	touch & hold dimming, 90 degree light angle	List : Sell :	\$239.00 \$95.60 <i>Sell Discount %;</i>	\$478.00 \$191.20 60.00
26	2	adjustment WM-36 36x2.5x1.125 Wire Mar	nager		List : Sell :	\$69.00 \$27.60 Sell Discount %:	\$138.00 \$55.20 60.00
				Sub	total:	List : Sell :	\$9,422.00 \$3,768.80
Alias 27		TB-1 A42R Applause 42x42 Round	Тор		List: Sell:	\$916.00 \$366.40 Sell Discount %:	\$11,908.00 \$4,763.20 60.00
op Finis	h, TFL	Material Top Finish, Laminate Solid Color & Wood Grain Edge, TFL/HPL Edge Finish Power Cutout	T ~TFL GR2 EY H5H X9	TFL Laminate, or HPL TFL Grey (GR2) Square Matching Edge Finish No Power Cutout			
							Page 4 of 52





Item Qty	. Product				Unit	Extended
	Base Glide/Caster Base Column Finish Base Foot Finish	ASX A4F GRPH GRPH	Deuce Static X Base Glide (standard) Graphite Graphite			
				Subtotal:	List : Sell :	\$11,908.00 \$4,763.20
Alias 1:	TB-12					+ -/
28 4	777-24X24			List : Sell :	\$1,598.00 \$639.20	\$6,392.00 \$2,556.80
	Ice 24x24x19.5 Square	End Table			Sell Discount %:	60.00
	Grain Pattern Finish Base Finish	B4Z MNW MSL	Quartered Veneer Root (MNW) Luster Grey			
				Subtotal:	List : Sell :	\$6,392.00 \$2,556.80
Alias 1:	TB-18					
29 1	447-23RD			List : Sell :	\$1,488.00 \$595.20	\$1,488.00 \$595.20
	Basket 23x23x21.25 Ro	und End T	able		Sell Discount %:	60.00
Fiı	Grain Pattern nish, Worksurface Material Finish Base Finish Base Finish	X9 ~HPLS GRP BST	None HPL Solid Finish Grey (GRP) Brushed Stainless Steel CDA#L-100685			
				Subtotal:	List : Sell :	\$1,488.00 \$595.20
Alias 1:	TB-1A					
30 1	A36R			List : Sell :	\$866.00 \$346.40	\$866.00 \$346.40
	Applause 36x36 Round	Тор		J. J	Sell Discount %:	60.00
op Finish, TFL	Material Top Finish, Laminate Solid Color & Wood Grain Edge, TFL/HPL Edge Finish Power Cutout Base Glide/Caster Base Column Finish Base Foot Finish	T ~TFL GR2 EY H5H X9 ASX A4F GRPH GRPH	TFL Laminate, or HPL TFL Grey (GR2) Square Matching Edge Finish No Power Cutout Deuce Static X Base Glide (standard) Graphite Graphite			
				Subtotal:	List : Sell :	\$866.00 \$346.40
Alias 1: 31 1	TB-8 NS-964450			List : Sell :	\$13,788.00 \$5,515.20	\$13,788.00 \$5,515.20
	Custom Conference Top	Rectangu	ular with 2 Inch Flat Knife edge 90"W		Sell Discount %:	60.00
	30"H.					

Lead Time: Current +1 Weeks





				Valid Until: 00/04/2020			
				Valid Until: 08/04/2020 Sub	total:	List : Sell :	\$13,788.00 \$5,515.20
Alias	s 1:	TB-9				our :	Ψ0,010.20
32	1	23-W42RT			List:	\$1,698.00	\$1,698.00
		Cambria Veneer 42" Rou	und Confer	ence Top	Sell :	\$679.20 Sell Discount %;	\$679.20 60.00
		Finish	BUW	Burnished (BUW)			
		nd Power Cutout Location	QR	No Cutout		* 500.00	# 500.00
33	1	ASX32			List : Sell :	\$529.00 \$211.60	\$529.00 \$211.60
		Deuce 31.75" Static X B	ase for 36,	41.5, 42" Top		Sell Discount %:	60.00
		Power Cone	H7E	None - Standard			
		Column Finish Foot Finish	GRPH GRPH	Graphite Graphite			
		Glide/Caster	A4F	Glides			
				Sub	total:	List : Sell :	\$2,227.00 \$890.80
Alias	31:	WS-1				July 1	ΨΟ 70.00
34	4	6-8419HDW4			List : Sell :	\$1,595.00 \$638.00	\$6,380.00 \$2,552.00
		84" x 18.5" Organizer w	ith Doors		seir:	\$638.00 Sell Discount %:	\$2,552.00 60.00
		Material	T	TFL			
		Organizer Finish Door Finish	NW2 ~SW	Root (NW2) TFL Wood Grain			
		Door Finish	NW2	Root (NW2)			
35	2	Lock 6-8419HDW4	LCK2	Requires 2 Lock Cores, Locking	List:	\$1,595.00	\$3,190.00
	_	84" x 18.5" Organizer w	ith Doors		Sell :	\$638.00 Sell Discount %:	\$1,276.00 60.00
		04 X 10.5 Organizer w	1111 D0013			Sen Discourse 70.	00.00
		Material	T	TFL			
		Organizer Finish Door Finish	NW2 ~SW	Root (NW2) TFL Wood Grain			
		Door Finish	NW2	Root (NW2)			
36	4	Lock 6-961083	LCK2	Requires 2 Lock Cores, Locking	List:	\$799.00	\$3,196.00
		STAKS MISC CENTER DI	RAWFR 12	"W X 14"D X 4"H. Special feature: size, series,	Sell :	\$319.60 Sell Discount %:	\$1,278.40 60.00
		lock. OCD	OWILK 12	W X 1 1 B X 1 11. Special realarc. Size, Series,			
		Finish		Root			
		Pull Finish		Parallel Luster Grey			
37	4	6-MCT-84/30		,	List : Sell :	\$983.00 \$393.20	\$3,932.00 \$1,572.80
		84W 30D Rectangular W	orksurface/	ġ.	SCII.	Sell Discount %:	60.00
		Material	Т	TFL/HPL-PP Edge			
S	W tandar	orksurface and Edge Type d First Office HPL Finishes	~HPL/S GRP	HPL Solid Color with 3mm PP Edge Grey (GRP)			
3	.a. aan	PP Edge	EY	Square			
		Edge Color Grommet	GR2 G3	Grey (GR2) Center			
		Grommet Color	LK	Nickel			
							Page 6 of 52





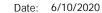
Item	Qty.	Product				Unit	Extended
38	2	Power Cutout 6-MCT-84/30	A9F	No Cutout	List : Sell :	\$983.00 \$393.20	\$1,966.00 \$786.40
		84W 30D Rectangular V	Vorksurfac	е	SGII.	Sell Discount %:	60.00
		Material orksurface and Edge Type d First Office HPL Finishes PP Edge Edge Color Grommet	T ~HPL/S GRP EY GR2 G3	TFL/HPL-PP Edge HPL Solid Color with 3mm PP Edge Grey (GRP) Square Grey (GR2) Center			
39	4	Grommet Color Power Cutout 6-NW1630MPD1	LK A9F	Nickel No Cutout	List:	\$1,165.00	\$4,660.00
39	4				Sell :	\$466.00	\$1,864.00
		Worksurface Height Box Worksurfaces, 15.625"V Material Chassis Finish Top Drawer Finish Bottom Drawer Finish Back		Pedestal No Riser Support, Use with 30"D "D x 27.875"H TFL Root (NW2) Root (NW2) Root (NW2) Finished		Sell Discount %:	60.00
		Lock Pull	LCK1 Parallel	Requires 1 Lock Core, Locking Parallel			
40	2	Pull Finish 6-NW1630MPD1	MSL	Luster Grey	List :	\$1,165.00	\$2,330.00
				Pedestal No Riser Support, Use with 30"D	Sell :	\$466.00 Sell Discount %:	\$932.00 60.00
		Material Chassis Finish Top Drawer Finish Bottom Drawer Finish Back Lock Pull	T NW2 NW2 NW2 LXT LCK1 Parallel	TFL Root (NW2) Root (NW2) Root (NW2) Finished Requires 1 Lock Core, Locking Parallel			
41	4	Pull Finish 6-NW1630MPD3	MSL	Luster Grey	List:	\$1,169.00	\$4,676.00
				stal No Riser Support, Use with 30"D "D x 27.875"H	Sell :	\$467.60 Sell Discount %:	\$1,870.40 60.00
		Material Chassis Finish Top Drawer Finish Bottom Drawer Finish Back Lock Pull Pull Finish	T NW2 NW2 NW2 LXT LCK1 Parallel MSL	TFL Root (NW2) Root (NW2) Root (NW2) Finished Requires 1 Lock Core, Locking Parallel Luster Grey			
42	2	6-NW1630MPD3		,	List:	\$1,169.00	\$2,338.00
		Worksurfaces, 15.625"\ Material Chassis Finish Top Drawer Finish Bottom Drawer Finish Back Lock	W x 29.875 T NW2 NW2 NW2 LXT LCK1	TFL Root (NW2) Root (NW2) Root (NW2) Finished Requires 1 Lock Core, Locking	Sell :	\$467.60 Sell Discount %:	\$935.20 60.00
		Pull	Parallel	Parallel			






Item	Qty.	Product		Unit	Extended
43	4	Pull Finish MSL Luster Grey 6-TFBLK Mounting block for use under top with worksurface straightner	List: Sell:	\$98.00 \$39.20 Sell Discount %:	\$392.00 \$156.80 60.00
44	4	DA16-1 Pencil Tray	List: Sell:	\$42.00 \$16.80 <i>Sell Discount %:</i>	\$168.00 \$67.20 60.00
45	2	DA16-1 Pencil Tray	List: Sell:	\$42.00 \$16.80 <i>Sell Discount %:</i>	\$84.00 \$33.60 60.00
46	4	FT2196 1-Piece Tackboard Use with 84"W Wallmount Organizers	List : Sell :	\$470.00 \$188.00 Sell Discount %:	\$1,880.00 \$752.00 60.00
47		de, Fabric for Tackboards GRADE 1 Grade 1 Material Grade 1 Material OFST OFS Terra OFS TERRA 3100342 Sapphire FT2196 1-Piece Tackboard Use with 84"W Wallmount Organizers	List: Sell:	\$470.00 \$188.00 <i>Sell Discount %</i> ;	\$940.00 \$376.00 60.00
48	Gra	de, Fabric for Tackboards GRADE 1 Grade 1 Material Grade 1 Material OFST OFS Terra OFS TERRA 3100342 Sapphire LOCK-SET-5 Set of 5 locks and keys. (pack of 5)	List: Sell:	\$0.00 \$0.00 Sell Discount %:	\$0.00 \$0.00 60.00
49	4	Finish NICKEL Nickel Key Type CONSECUTIVE Consecutive Starting Key #, Nickel 172 172 Standard # of Lock sets 4 4 PS-62W	List:	\$347.00	\$1,388.00
	·	5.5x3.25x6.5 White Clamp-on Power Supply, (2) 15 amp outlets (2) USB charging ports	Sell :	\$138.80 Sell Discount %:	\$555.20 60.00
50	2	PS-62W 5.5x3.25x6.5 White Clamp-on Power Supply, (2) 15 amp outlets (2) USB charging	List : Sell :	\$347.00 \$138.80 <i>Sell Discount %:</i>	\$694.00 \$277.60 60.00
51	4	ports SPTR48 Worksurface Straightener, for unsupported Worksurface width 48 " to 54"	List: Sell:	\$45.00 \$18.00 <i>Sell Discount %:</i>	\$180.00 \$72.00 60.00
52	2	SPTR48	List : Sell :	\$45.00 \$18.00	\$90.00 \$36.00
53	4	Worksurface Straightener, for unsupported Worksurface width 48 " to 54" TL-29	List :	<i>Sell Discount %:</i> \$239.00	\$956.00
		Task Light - LED Energy Efficient, touch & hold dimming, 90 degree light angle adjustment	Sell :	\$95.60 Sell Discount %:	\$382.40 60.00
54	2	TL-29	List: Sell:	\$239.00 \$95.60	\$478.00 \$191.20

Page 8 of 52



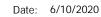


Item	Qty.	Product				Unit	Extended
			/ Efficient,	touch & hold dimming, 90 degree light angle		Sell Discount %:	60.00
55	4	adjustment WM2-36			List :	\$38.00	\$152.00
	·	36" wire manager			Sell :	\$15.20 <i>Sell Discount %:</i>	\$60.80 60.00
		30 Wire manager					
56	2	WM2-36			List : Sell :	\$38.00 \$15.20	\$76.00 \$30.40
		36" wire manager				Sell Discount %:	60.00
				Subt	otal:	List : Sell :	\$40,146.00 \$16,058.40
Alia	s 1:	WS-11					, ,
57	5	6-1672LSC1			List : Sell :	\$1,778.00 \$711.20	\$8,890.00 \$3,556.00
		Storage Tower Single D	oor - Left	Hinged 15.625" x 21.875" x 72"		Sell Discount %:	60.00
		Material	T	TFL			
		Chassis Finish Door Finish	NW2 NW2	Root (NW2) Root (NW2)			
		Lock Storage	LCK1 R7	Requires 1 Lock Core, Locking Hanging Bar			
58	5	6-1672RSC1			List: Sell:	\$1,778.00 \$711.20	\$8,890.00 \$3,556.00
		Storage Tower Single D	oor - Righ	t Hinged 15.625" x 21.875" x 72"		Sell Discount %:	60.00
		Material	Т	TFL			
		Chassis Finish Door Finish	NW2 NW2	Root (NW2) Root (NW2)			
		Lock Storage	LCK1 R7	Requires 1 Lock Core, Locking Hanging Bar			
59	10	6-8419HDW4		5 5	List: Sell:	\$1,595.00 \$638.00	\$15,950.00 \$6,380.00
		84" x 18.5" Organizer w	ith Doors		Scii .	Sell Discount %:	60.00
		Material	Т	TFL			
		Organizer Finish Door Finish	NW2 ~SW	Root (NW2) TFL Wood Grain			
		Door Finish Lock	NW2 LCK2	Root (NW2) Requires 2 Lock Cores, Locking			
60	10	6-961083	LONZ	requires 2 Lock cores, Locking	List : Sell :	\$799.00	\$7,990.00
		STAKS MISC CENTER DI	RAWER 12	2"W X 14"D X 4"H. Special feature:size, series,	sei :	\$319.60 Sell Discount %:	\$3,196.00 60.00
		Finish Pull		Root Parallel			
		Finish		Luster Grey	1:-1	#000.00	#1 /1/ 00
61	2	6-MCT-54/30			List : Sell :	\$808.00 \$323.20	\$1,616.00 \$646.40
		54W 30D Rectangular W	Vorksurfac	ce		Sell Discount %:	60.00
	\^/	Material	T ~HPL/S	TFL/HPL-PP Edge			
9		orksurface and Edge Type d First Office HPL Finishes	GRP	HPL Solid Color with 3mm PP Edge Grey (GRP)			
		PP Edge Edge Color	EY GR2	Square Grey (GR2)			
		Grommet	G3	Center			



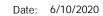


Item	n Qty.	Product				Unit	Extended
62	1	Grommet Color Power Cutout 6-MCT-72/22	LK A9F	Nickel No Cutout	List : Sell :	\$727.00 \$290.80	\$727.00
		72W 22D Rectangular \	Worksurfac	Э	Seli :	\$290.80 Sell Discount %:	\$290.80 60.00
63	Standard	Material orksurface and Edge Type First Office HPL Finishes PP Edge Edge Color Grommet Grommet Color Power Cutout 6-MCT-72/30	T ~HPL/S GRP EY GR2 G3 LK A9F	TFL/HPL-PP Edge HPL Solid Color with 3mm PP Edge Grey (GRP) Square Grey (GR2) Center Nickel No Cutout	<i>List :</i>	\$912.00	\$7,296.00
		72W 30D Rectangular \	Worksurfac	ę	Sell :	\$364.80 Sell Discount %:	\$2,918.40 60.00
	Standard	Material orksurface and Edge Type First Office HPL Finishes PP Edge Edge Color Grommet Grommet Color Power Cutout	T ~HPL/S GRP EY GR2 G3 LK A9F	TFL/HPL-PP Edge HPL Solid Color with 3mm PP Edge Grey (GRP) Square Grey (GR2) Center Nickel No Cutout	l inke	¢020.00	¢020.00
64		6-MCT-84/22 84W 22D Rectangular \		9	List : Sell :	\$829.00 \$331.60 <i>Sell Discount %:</i>	\$829.00 \$331.60 60.00
	Standard	Material orksurface and Edge Type First Office HPL Finishes PP Edge Edge Color Grommet Grommet Color Power Cutout	T ~HPL/S GRP EY GR2 G2 LK A9F	TFL/HPL-PP Edge HPL Solid Color with 3mm PP Edge Grey (GRP) Square Grey (GR2) Right Nickel No Cutout	link.	4000.00	4000.00
65		6-MCT-84/22 84W 22D Rectangular V	Worksurfac	9	List : Sell :	\$829.00 \$331.60 <i>Sell Discount %:</i>	\$829.00 \$331.60 60.00
	Wo	Material brksurface and Edge Type First Office HPL Finishes PP Edge Edge Color Grommet Grommet Color Power Cutout	T ~HPL/S GRP EY GR2 G4 LK	TFL/HPL-PP Edge HPL Solid Color with 3mm PP Edge Grey (GRP) Square Grey (GR2) Left Nickel			
66	7	6-MCT-84/22	A9F	No Cutout	List : Sell :	\$829.00 \$331.60	\$5,803.00 \$2,321.20
		84W 22D Rectangular \	Norksurfac	e	,	Sell Discount %:	60.00
		Material orksurface and Edge Type First Office HPL Finishes PP Edge Edge Color Grommet	T ~HPL/S GRP EY GR2 G3	TFL/HPL-PP Edge HPL Solid Color with 3mm PP Edge Grey (GRP) Square Grey (GR2) Center			
							Page 10 of 52





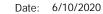
Item	Qty.	Product				Unit	Extended
67	6	Grommet Color Power Cutout 6-N1622LWA	LK A9F	Nickel No Cutout	List : Sell :	\$420.00 \$168.00	\$2,520.00
		Left Wing Assembly for	22" Rectar	ngular Top	Sell :	Sell Discount %:	\$1,008.00 60.00
68	4	Material Finish, TFL Solid Colors 6-N1622RWA	T NW2	TFL Root (NW2)	List : Sell ;	\$420.00 \$168.00	\$1,680.00 \$672.00
		Right Wing Assembly for	or 22" Recta	angular Top	Seil.	Sell Discount %;	60.00
69	10	Material Finish, TFL Solid Colors 6-NW1622MPD1	T NW2	TFL Root (NW2)	List:	\$992.00	\$9,920.00
		Worksurfaces, 15.625"\ Material Chassis Finish Top Drawer Finish Bottom Drawer Finish Back Lock Pull Pull Finish		Pedestal No Riser Support, Use with 22"D "D x 27.875"H TFL Root (NW2) Root (NW2) Foot (NW2) Finished Requires 1 Lock Core, Locking Parallel Luster Grey	Sell :	\$396.80 Sell Discount %:	\$3,968.00 60.00
70	10	6-NW1630MPD3 Worksurface Height File Worksurfaces, 15.625"\ Material Chassis Finish Top Drawer Finish Bottom Drawer Finish Back Lock Pull Pull Finish		stal No Riser Support, Use with 30"D "D x 27.875"H TFL Root (NW2) Root (NW2) Root (NW2) Finished Requires 1 Lock Core, Locking Parallel Luster Grey	List : Sell :	\$1,169.00 \$467.60 Sell Discount %:	\$11,690.00 \$4,676.00 60.00
71	10	6-TFBLK		with worksurface straightner	List : Sell :	\$98.00 \$39.20 <i>Sell Discount %:</i>	\$980.00 \$392.00 60.00
72	30	CP-1 4 x 4 Clamp Plate			List : Sell :	\$8.00 \$3.20 Sell Discount %:	\$240.00 \$96.00 60.00
73	10	DA16-1 12.875x5.625x1.125Pe	encil Tray		List: Sell:	\$37.00 \$14.80 <i>Sell Discount %:</i>	\$370.00 \$148.00 60.00
74	9	FT2196 1-Piece Tackboard Use	with 84"W	Wallmount Organizers	List: Sell:	\$470.00 \$188.00 Sell Discount %:	\$4,230.00 \$1,692.00 60.00
	Gra	de, Fabric for Tackboards Grade 1 Material OFS TERRA	GRADE 1 OFST 3100342	Grade 1 Material OFS Terra Sapphire			





Item	Qty.	Product		Unit	Extended
75	1	FT2198	List : Sell :	\$378.00 \$151.20	\$378.00 \$151.20
		1-Piece Tackboard Use with 72"W Wallmount Organizers	<i>501.</i>	Sell Discount %:	60.00
	Gra	de, Fabric for Tackboards GRADE 1 Grade 1 Material Grade 1 Material OFST OFS Terra OFS TERRA 310343 Sampling			
76	1	OFS TERRA 3100342 Sapphire LOCK-SET-1	List:	\$0.00	\$0.00
		Set of 1 lock and key.	Sell :	\$0.00 Sell Discount %;	\$0.00 60.00
77	1	Finish NICKEL Nickel Key Type CONSECUTIVE Consecutive Starting Key #, Nickel 118 118 Standard # of Lock sets 10 10 LOCK-SET-5	List : Sell :	\$0.00 \$0.00	\$0.00 \$0.00
		Set of 5 locks and keys. (pack of 5)		Sell Discount %;	60.00
		Finish NICKEL Nickel Key Type CONSECUTIVE Consecutive Starting Key #, Black 118 118 Standard # of Lock sets 10 10			
78	10	PS-62W	List : Sell :	\$347.00 \$138.80	\$3,470.00 \$1,388.00
		5.5x3.25x6.5 White Clamp-on Power Supply, (2) 15 amp outlets (2) USB charging		Sell Discount %:	60.00
79	1	ports SPTR48	List:	\$45.00	\$45.00
		Worksurface Straightener, for unsupported Worksurface width 48 " to 54"	Sell :	\$18.00 Sell Discount %:	\$18.00 60.00
80	16	SPTR54	List:	\$50.00	\$800.00
		Worksurface Straightener, for unsupported Worksurface width 55 " to 60"	Sell :	\$20.00 Sell Discount %:	\$320.00 60.00
81	9	SPTR60	List:	\$60.00	\$540.00
		Worksurface Straightener, for unsupported Worksurface width 61 " to 66"	Sell :	\$24.00 Sell Discount %:	\$216.00 60.00
82	10	TL-29	List :	\$239.00	\$2,390.00
		Task Light - LED Energy Efficient, touch & hold dimming, 90 degree light angle	Sell :	\$95.60 Sell Discount %;	\$956.00 60.00
83	10	adjustment WALBKT-1	List:	\$94.00	\$940.00
	. 0	Wallmount Bracket for 22"D Top	Sell :	\$37.60 Sell Discount %:	\$376.00 60.00
84	20	WM2-36	List:	\$38.00	\$760.00
		36" wire manager	Sell :	\$15.20 Sell Discount %:	\$304.00 60.00
		Subt	otal:	<i>List :</i> Sell :	\$99,773.00 \$39,909.20
Alias 85		WS-12 EFC108-18RD	List: Sell:	\$952.00 \$380.80	\$952.00 \$380.80

Page 12 of 52






Item	Qty	. Product				Unit	Extended
		Embrace 18x18x23 Rou	nd End Ta	ble		Sell Discount %:	60.00
86	S 1	Base Finish Top Grain Standard Wood & Laminate 23-964546	BUW A1S BUW	Burnished (BUW) Straight Grain Burnished (BUW) Ven	List:	\$3,825.00	\$3,825.00
		CAMBRIA DESK DOUBL	E PED RE	CT 72"W X 36"D X 30"H	Sell :	\$1,530.00 Sell Discount %:	\$1,530.00 60.00
		Finish Pull		Special feature:locks. 23-W7236DP with tray/box/file standard locking. Right pedestal has 2)locks with box Pull-out slide on left only(Z4). No center drawer(Z5). *Finish standard flat cut veneer options. Lead Time: Current +1 Weeks Lock Cores: 3 Valid Until: 08/04/2020 Burnished (BUW) Silver Asbury	and fil	e drawers locking inde	ependently.
87	1	23-W3272BC		•	List:	\$2,184.00	\$2,184.00
		Cambria Veneer 32x15x	72.5 Book		Sell :	\$873.60 Sell Discount %:	\$873.60 60.00
88	2	Finish Back Option 23-W3272BCBD	BUW LX	Burnished (BUW) Finished Back	List: Sell:	\$3,216.00 \$1,286.40	\$6,432.00 \$2,572.80
		Cambria Veneer 32x15x	72.5 Book	ccase with Doors	Juli 1	Sell Discount %:	60.00
89	1	Finish Pull Back Option LOCK-SET-3 Set of 3 locks and keys.	BUW A1P LX (pack of		List: Sell:	\$0.00 \$0.00 Sell Discount %:	\$0.00 \$0.00 60.00
90	1	Finish Key Type Starting Key #, Black # of Lock sets WK/S	BLACK ALIKE 100 1	Black Alike 100 Standard 1	List:	\$493.00	\$493.00
		21.75x11x3.75 Wood K	eyboard T	ray with Slides	Sell :	\$197.20 Sell Discount %:	\$197.20 60.00
		Finish, WK/S-WKT	BUW	Burnished (BUW)			
				Subto	tal:	List : Sell :	\$13,886.00 \$5,554.40
		WS-12END					
91	1	EFC108-18RD Embrace 18x18x23 Rou	nd End Ta		List : Sell :	\$952.00 \$380.80 <i>Sell Discount %:</i>	\$952.00 \$380.80 60.00
	S	Base Finish Top Grain Standard Wood & Laminate	BUW A1S BUW	Burnished (BUW) Straight Grain Burnished (BUW) Ven			
				Subto	tal:	List : Sell :	\$952.00 \$380.80
Alias	s 1:	WS-13					






Item	n Qt	у.	Product				Unit	Extended
92	1		6-MCT-54/22			List : Sell :	\$652.00	\$652.00
			54W 22D Rectangular V	Vorksurfac	e	Sell :	\$260.80 Sell Discount %;	\$260.80 60.00
	Standa	ard	Material rksurface and Edge Type First Office HPL Finishes PP Edge Edge Color Grommet Grommet Color Power Cutout	T ~HPL/S GRP EY GR2 G4 LK A9F	TFL/HPL-PP Edge HPL Solid Color with 3mm PP Edge Grey (GRP) Square Grey (GR2) Left Nickel No Cutout			
93	1		6-MCT-96/30 96W 30D Rectangular V	Vorksurfac	e	List : Sell :	\$1,112.00 \$444.80 <i>Sell Discount %:</i>	\$1,112.00 \$444.80 60.00
0.4	Standa	ard	Material rksurface and Edge Type First Office HPL Finishes PP Edge Edge Color Grommet Grommet Color Power Cutout 6-N1630RWA	T ~HPL/S GRP EY GR2 G3 LK A9F	TFL/HPL-PP Edge HPL Solid Color with 3mm PP Edge Grey (GRP) Square Grey (GR2) Center Nickel No Cutout	List :	\$553.00	\$553.00
94	1					Sell :	\$221.20	\$221.20
			Right Wing Assembly for	or 36" Bow	or 30" Rectangular Top		Sell Discount %:	60.00
95	1		6-NW1622MPD3 Worksurface Height File Worksurfaces, 15.625"\		TFL Root (NW2) stal No Riser Support, Use with 22"D "D x 27 875"H	List : Sell :	\$999.00 \$399.60 Sell Discount %;	\$999.00 \$399.60 60.00
96	1		Pull Finish 6-NW1630MPD1	T NW2 NW2 NW2 NW2 LXT LCK1 Parallel MSL	TFL Root (NW2) Root (NW2) Root (NW2) Finished Requires 1 Lock Core, Locking Parallel Luster Grey	List:	\$1,165.00	\$1,165.00
	•			. /D /E!!!	Desirated No Disease Comment Has with 2010	Sell :	\$466.00 Sell Discount %:	\$466.00
			Worksurfaces, 15.625"V		Pedestal No Riser Support, Use with 30"D "D x 27.875"H		Sell Discouric %;	60.00
			Material Chassis Finish Top Drawer Finish Bottom Drawer Finish Back Lock Pull Pull Finish	T NW2 NW2 NW2 NW2 LXT LCK1 Parallel MSL	TFL Root (NW2) Root (NW2) Root (NW2) Finished Requires 1 Lock Core, Locking Parallel Luster Grey			
97	1		6-NW1630MPD3	IVIJL	Luster Grey	List:	\$1,169.00	\$1,169.00
			Worksurface Height File Worksurfaces, 15.625"V		stal No Riser Support, Use with 30"D "D x 27 875"H	Sell :	\$467.60 Sell Discount %:	\$467.60 60.00
			Material	T	TFL			
								Page 14 of 52





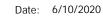
Item	Qty.	Product				Unit	Extended
		Chassis Finish Top Drawer Finish Bottom Drawer Finish Back Lock Pull Pull Finish	NW2 NW2 NW2 LXT LCK1 Parallel MSL	Root (NW2) Root (NW2) Root (NW2) Finished Requires 1 Lock Core, Locking Parallel Luster Grey			
98	2	CP-1 4 x 4 Clamp Plate			List : Sell :	\$8.00 \$3.20 <i>Sell Discount %:</i>	\$16.00 \$6.40 60.00
99	1	DA16-1			List :	\$42.00	\$42.00
,,	•	Pencil Tray			Sell:	\$16.80 Sell Discount %;	\$16.80 60.00
100	1	LOCK-SET-3			List : Sell :	\$0.00 \$0.00	\$0.00 \$0.00
		Set of 3 locks and keys.	(pack of	3)		Sell Discount %:	60.00
		Finish Key Type Starting Key #, Nickel # of Lock sets	NICKEL ALIKE 140 1	Nickel Alike 140 Standard 1			
101	1	PS-62W	'	'	List : Sell :	\$347.00 \$138.80	\$347.00 \$138.80
		5.5x3.25x6.5 White Clar ports	mp-on Pov	ver Supply, (2) 15 amp outlets (2) USB chargii		Sell Discount %:	60.00
102	2	WM2-36			List : Sell :	\$38.00 \$15.20	\$76.00 \$30.40
		36" wire manager			<i>341</i> .	Sell Discount %:	60.00
				Suk	ototal:	List : Sell :	\$6,131.00 \$2,452.40
Alia	s 1:	WS-2					
103	1	6-1619MP8			List : Sell :	\$895.00 \$358.00	\$895.00 \$358.00
		Mobile Pedestal, Box/Fi	le, Unfinisl	ned top, 15.625"W x 19.25"D x 20.4375"H		Sell Discount %:	60.00
		Chassis Finish Top Drawer Finish Bottom Drawer Finish Lock	T NW2 NW2 NW2 LCK1	TFL Root (NW2) Root (NW2) Root (NW2) Requires 1 Lock Core, Locking			
		Pull Pull Finish	Parallel	Parallel			
104	3	Pull Pull Finish 6-1619MP8	Parallel MSL	Luster Grey	List:	\$895.00 \$358.00	\$2,685.00
104	3	Pull Finish 6-1619MP8	MSL		List : Sell :	\$895.00 \$358.00 Sell Discount %:	\$2,685.00 \$1,074.00 60.00
104	3	Pull Finish 6-1619MP8	MSL	Luster Grey		\$358.00	\$1,074.00

Page 15 of 52





Material T TFL Chassis Finish NW2 Root (NW2)	Item	Qty.	Product				Unit	Extended
Chassis Finish NW2 Root (NW2) Root (Mobile Pedestal, Box/F	ile, Unfinish	ned top, 15.625"W x 19.25"D x 20.4375"H		Sell Discount %:	60.00
Seat Cushion for Mobile Peds MP4, MP6, & MP8, 15.625"W x 19.25"C x 1.5"H Sell Discount %: 60.00			Chassis Finish Top Drawer Finish Bottom Drawer Finish Lock Pull Pull Finish	NW2 NW2 NW2 LCK1 Parallel	Root (NW2) Root (NW2) Root (NW2) Requires 1 Lock Core, Locking Parallel			
Crade Cushions Grade Macro M	106	1	6-1619SC2					\$387.00 \$154.80
Crade 6 Material Maharam Conduit Maharam Conduit Maharam Conduit Solve Set Cushion for Mobile Peds MP4, MP6, & MP8, 15.625"W x 19.25"C x 1.5"H			Seat Cushion for Mobile	e Peds MP4	, MP6, & MP8, 15.625"W x 19.25"C x 1.5"H		Sell Discount %:	60.00
Grade Cushions GRADE 6 Maharam Conduit Maharam Conduit Maharam Conduit Canal 008 List: \$387.00 \$154.80 \$154.	107	3	Grade 6 Material Maharam Conduit	MACD	Maharam Conduit			\$1,161.00 \$464.40
Crade 6 Material MACD Maharam Conduit 3078967 Canal 008 List: \$387.00 \$3			Seat Cushion for Mobile	e Peds MP4	, MP6, & MP8, 15.625"W x 19.25"C x 1.5"H		Sell Discount %;	60.00
Seat Cushion for Mobile Peds MP4, MP6, & MP8, 15.625"W x 19.25"C x 1.5"H Sell Discount %: 60.65	108	3	Grade 6 Material Maharam Conduit	MACD	Maharam Conduit			\$1,161.00 \$464.40
Grade 6 Material			Seat Cushion for Mobile	e Peds MP4	, MP6, & MP8, 15.625"W x 19.25"C x 1.5"H	Scii .		60.00
T TFL Chassis Finish NW2 Root (NW2)	109	1	Grade 6 Material Maharam Conduit 6-1672LSC1	MACD 3078967	Maharam Conduit Canal 008		\$711.20	\$1,778.00 \$711.20 60.00
Chassis Finish			Storage Tower Single L	JOOI - ECIT I	miged 13.023 X 21.073 X 72		Sch Discourse 70.	00.00
Storage Tower Single Door - Left Hinged 15.625" x 21.875" x 72" Material T TFL Chassis Finish NW2 Root (NW2) Door Finish NW2 Root (NW2) Lock LCK1 Requires 1 Lock Core, Locking Storage R7 Hanging Bar 111 1 6-1672LSC1 Storage Tower Single Door - Left Hinged 15.625" x 21.875" x 72" Material T TFL Chassis Finish NW2 Root (NW2) Door Finish NW2 Root (NW2) Lock LCK1 Requires 1 Lock Core, Locking	110	1	Door Finish Lock Storage	NW2 NW2 LCK1	Root (NW2) Root (NW2) Requires 1 Lock Core, Locking			\$1,778.00
Material T TFL Chassis Finish NW2 Root (NW2) Door Finish NW2 Root (NW2) Lock LCK1 Requires 1 Lock Core, Locking Storage R7 Hanging Bar 111 1 6-1672LSC1 Storage Tower Single Door - Left Hinged 15.625" x 21.875" x 72" Material T TFL Chassis Finish NW2 Root (NW2) Door Finish NW2 Root (NW2) Lock LCK1 Requires 1 Lock Core, Locking			Storage Tower Single [Door - Left I	Hinged 15.625" x 21.875" x 72"	Sell :		\$711.20 60.00
Sell: \$711.20 Storage Tower Single Door - Left Hinged 15.625" x 21.875" x 72" Material T TFL Chassis Finish NW2 Root (NW2) Door Finish NW2 Root (NW2) Lock LCK1 Requires 1 Lock Core, Locking			Material Chassis Finish Door Finish Lock Storage	T NW2 NW2 LCK1	TFL Root (NW2) Root (NW2) Requires 1 Lock Core, Locking			
Material T TFL Chassis Finish NW2 Root (NW2) Door Finish NW2 Root (NW2) Lock LCK1 Requires 1 Lock Core, Locking	111	1					\$711.20	\$1,778.00 \$711.20
Chassis Finish NW2 Root (NW2) Door Finish NW2 Root (NW2) Lock LCK1 Requires 1 Lock Core, Locking			Storage Tower Single D	Door - Left I	Hinged 15.625" x 21.875" x 72"		Sell Discount %:	60.00
			Chassis Finish Door Finish Lock	NW2 NW2 LCK1	Root (NW2) Root (NW2) Requires 1 Lock Core, Locking			
112 2 6-1672RSC1 <i>List:</i> \$1,778.00 \$.	112	2						\$3,556.00 \$1,422.40





Item	Qty.	Product				Unit	Extended
		Storage Tower Single De	oor - Righ	t Hinged 15.625" x 21.875" x 72"		Sell Discount %:	60.00
113	2	Material Chassis Finish Door Finish Lock Storage 6-1672RSC1	T NW2 NW2 LCK1 R7	TFL Root (NW2) Root (NW2) Requires 1 Lock Core, Locking Hanging Bar	List: Sell:	\$1,778.00 \$711.20	\$3,556.00 \$1,422.40
		Storage Tower Single Di	oor - Rign	t Hinged 15.625" x 21.875" x 72"		Sell Discount %:	60.00
114	1	Material Chassis Finish Door Finish Lock Storage	T NW2 NW2 LCK1 R7	TFL Root (NW2) Root (NW2) Requires 1 Lock Core, Locking Hanging Bar	List :	\$513.00	\$513.00
114	1	6-30HBA2	Morkourf	accor (cot of 2)	Sell :	\$205.20 \$205.20 Sell Discount %:	\$205.20 60.00
		H Leg Support for 30"D	WOLKSULI			Sen Discount %.	60.00
115	2	Base Color 6-30HBA2	GRPH	Graphite	List : Sell :	\$513.00 \$205.20	\$1,026.00 \$410.40
		H Leg Support for 30"D	Worksurfa	aces (set of 2)		Sell Discount %:	60.00
116	2	Base Color 6-30HBA2	GRPH	Graphite	List : Sell ;	\$513.00 \$205.20	\$1,026.00 \$410.40
		H Leg Support for 30"D	Worksurfa	aces (set of 2)	<i>34,</i> .	Sell Discount %:	60.00
117	1	Base Color 6-8419HDW4	GRPH	Graphite	List : Sell :	\$1,595.00 \$638.00	\$1,595.00 \$638.00
		84" x 18.5" Organizer w	ith Doors		J	Sell Discount %:	60.00
118	3	Material Chassis Finish Door Finish Door Finish Lock 6-8419HDW4	T NW2 ~SW NW2 LCK2	TFL Root (NW2) TFL Wood Grain Root (NW2) Requires 2 Lock Cores, Locking	List :	\$1,595.00	\$4,785.00
110	J	84" x 18.5" Organizer w	ith Doors		Sell :	\$638.00 Sell Discount %:	\$1,914.00 60.00
119	3	Material Organizer Finish Door Finish Door Finish Lock 6-8419HDW4 84" x 18.5" Organizer w	T NW2 ~SW NW2 LCK2	TFL Root (NW2) TFL Wood Grain Root (NW2) Requires 2 Lock Cores, Locking	List : Sell :	\$1,595.00 \$638.00 Sell Discount %:	\$4,785.00 \$1,914.00 60.00
				TEL		Jen Discount 70.	00.00
		Material Organizer Finish Door Finish Door Finish Lock	T NW2 ~SW NW2 LCK2	TFL Root (NW2) TFL Wood Grain Root (NW2) Requires 2 Lock Cores, Locking			






Item	Qty.	Product				Unit	Extended
120	1	6-961083			List : Sell ;	\$799.00 \$319.60	\$799.00 \$319.60
		STAKS MISC CENTER DE lock. OCD	RAWER 1:	2"W X 14"D X 4"H. Special feature: size, series,	<i>56,11</i>	Sell Discount %;	60.00
		FINISH PULL PULL FINISH		Root Parallel Luster Grey			
121	3	6-961083		Editor Grey	List: Sell:	\$799.00 \$319.60	\$2,397.00 \$958.80
		lock. OCD	RAWER 1:	2"W X 14"D X 4"H. Special feature:size, series,		Sell Discount %:	60.00
		Finish Pull Finish		Root Parallel Luster Grey			
122	3	6-961083		,	List: Sell:	\$799.00 \$319.60	\$2,397.00 \$958.80
		lock. OCD	RAWER 1	2"W X 14"D X 4"H. Special feature: size, series,		Sell Discount %:	60.00
		Finsih Pull Finish		Root Parallel Luster Grey			
123	2	6-KMPC		love 40" / F 0275" v 11 75" Madachy Danal	List : Sell :	\$321.00 \$128.40	\$642.00 \$256.80
		Width	- Solia Co 60	lors, 48"-65.9375" x 11.75" Modesty Panel		Sell Discount %:	60.00
		plus Fraction Finish	.0 ~W	none TFL Wood Grain			
124	1	Color 6-KMPD	NW2	Root (NW2)	List : Sell :	\$427.00 \$170.80	\$427.00 \$170.80
		TFL Wood Grain and TFI	_ Solid Co	lors, 66" - 84" x 11.75" Modesty Panel		Sell Discount %:	60.00
		Florida	66 .0	66 inches none			
125	1	Finish Color 6-KMPD	~W NW2	TFL Wood Grain Root (NW2)	List:	\$427.00	\$427.00
			_ Solid Co	lors, 66" - 84" x 11.75" Modesty Panel	Sell :	\$170.80 Sell Discount %;	\$170.80 60.00
		Width plus Fraction	66 .75	66 inches plus 3/4"			
407		Finish Color	~W NW2	TFL Wood Grain Root (NW2)	1:-1	\$407.00	¢1 001 00
126	3	6-KMPD TFL Wood Grain and TFI	_ Solid Co	lors, 66" - 84" x 11.75" Modesty Panel	List : Sell :	\$427.00 \$170.80 <i>Sell Discount %;</i>	\$1,281.00 \$512.40 60.00
		Width	66	66 inches			
		plus Fraction Finish Color	.0 ~W NW2	none TFL Wood Grain Root (NW2)			
127	2	6-MCT-66/30		, ,	List : Sell :	\$805.00 \$322.00	\$1,610.00 \$644.00
		66W 30D Rectangular W	orksurfac	ce		Sell Discount %:	60.00
		Material	Т	TFL/HPL-PP Edge			



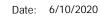


Item Oty. Product				Unit	Extended
Worksurface and Edge Type Standard First Office HPL Finishes PP Edge Edge Color Grommet Grommet Color Power Cutout 128 1 6-MCT-72/30	~HPL/S GRP EY GR2 G1 G1 A9F	HPL Solid Color with 3mm PP Edge Grey (GRP) Square Grey (GR2) No Grommet No Grommet No Cutout	List:	\$830.00	\$830.00
72W 30D Rectangular	Worksurfac	۵	Sell :	\$332.00 Sell Discount %:	\$332.00 60.00
Standard First Office HPL Finishes PP Edge Edge Color	T ~HPL/S GRP EY GR2 G1 G1 A9F	TFL/HPL-PP Edge HPL Solid Color with 3mm PP Edge Grey (GRP) Square Grey (GR2) No Grommet No Grommet No Cutout			
129 1 6-MCT-72/30			List : Sell :	\$830.00 \$332.00	\$830.00 \$332.00
72W 30D Rectangular	Worksurfac	е		Sell Discount %:	60.00
Material Worksurface and Edge Type Standard First Office HPL Finishes PP Edge Edge Color Grommet Grommet Color Power Cutout	T ~HPL/S GRP EY GR2 G1 G1 A9F	TFL/HPL-PP Edge HPL Solid Color with 3mm PP Edge Grey (GRP) Square Grey (GR2) No Grommet No Grommet No Cutout	l ict ·	\$920.00	\$2,400,00
130 3 6-MCT-72/30			List : Sell :	\$830.00 \$332.00	\$2,490.00 \$996.00
72W 30D Rectangular	Worksurfac	e		Sell Discount %:	60.00
Material Worksurface and Edge Type Standard First Office HPL Finishes PP Edge Edge Color Grommet Grommet Color Power Cutout 131 1 6-MCT-84/22	T ~HPL/S GRP EY GR2 G1 G1 A9F	TFL/HPL-PP Edge HPL Solid Color with 3mm PP Edge Grey (GRP) Square Grey (GR2) No Grommet No Grommet No Cutout	List : Sell ;	\$829.00 \$331.60	\$829.00 \$331.60
84W 22D Rectangular	Worksurfac	e	Sai.	Sell Discount %:	60.00
Standard First Office HPL Finishes PP Edge Edge Color	T ~HPL/S GRP EY GR2 G4 LK A9F	TFL/HPL-PP Edge HPL Solid Color with 3mm PP Edge Grey (GRP) Square Grey (GR2) Left Nickel No Cutout			
132 1 6-MCT-84/22	•		List : Sell :	\$829.00 \$331.60	\$829.00 \$331.60
84W 22D Rectangular	Worksurfac	е	<i>SG</i> ₁₁ .	Sell Discount %:	60.00
Material	T	TFL/HPL-PP Edge			
				-	






Item Qty	y. Product				Unit	Extended
	Vorksurface and Edge Type and First Office HPL Finishes PP Edge Edge Color Grommet Grommet Color Power Cutout 6-MCT-84/22	~HPL/S GRP EY GR2 G2 LK A9F	HPL Solid Color with 3mm PP Edge Grey (GRP) Square Grey (GR2) Right Nickel No Cutout	List : Sell :	\$829.00 \$331.60	\$1,658.00 \$663.20
	84W 22D Rectangular \	Norksurfac	e		Sell Discount %:	60.00
	Material Worksurface and Edge Type and First Office HPL Finishes PP Edge Edge Color Grommet Grommet Color Power Cutout 6-MCT-84/22	T ~HPL/S GRP EY GR2 G4 LK A9F	TFL/HPL-PP Edge HPL Solid Color with 3mm PP Edge Grey (GRP) Square Grey (GR2) Left Nickel No Cutout	List : Sell :	\$829.00 \$331.60	\$829.00 \$331.60
	84W 22D Rectangular \	Norksurfac	e		Sell Discount %:	60.00
	Material Worksurface and Edge Type and First Office HPL Finishes PP Edge Edge Color Grommet Grommet Color Power Cutout 6-MCT-84/22	T ~HPL/S GRP EY GR2 G2 LK A9F	TFL/HPL-PP Edge HPL Solid Color with 3mm PP Edge Grey (GRP) Square Grey (GR2) Right Nickel No Cutout	List :	\$829.00	\$1,658.00
	84W 22D Rectangular \	Norksurfac	e	Sell :	\$331.60 <i>Sell Discount %:</i>	\$663.20 60.00
	Material Worksurface and Edge Type Ind First Office HPL Finishes PP Edge Edge Color Grommet Grommet Grommet Color Power Cutout	T ~HPL/S GRP EY GR2 G4 LK A9F	TFL/HPL-PP Edge HPL Solid Color with 3mm PP Edge Grey (GRP) Square Grey (GR2) Left Nickel No Cutout			
136 1				List : Sell :	\$420.00 \$168.00	\$420.00 \$168.00
	Left Wing Assembly for	22" Recta	ngular Top	SGI ,	Sell Discount %:	60.00
137 2		T NW2	TFL Root (NW2)	List : Sell :	\$420.00 \$168.00	\$840.00 \$336.00
	Left Wing Assembly for	22" Recta	ngular Top		Sell Discount %:	60.00
138 2		T NW2	TFL Root (NW2)	List : Sell :	\$420.00 \$168.00	\$840.00 \$336.00
	Left Wing Assembly for	22" Recta	ngular Top		Sell Discount %:	60.00



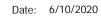


Item	Qty.	Product				Unit	Extended
139	1	Material Finish, TFL Solid Colors 6-N1622RWA	T NW2	TFL Root (NW2)	List :	\$420.00	\$420.00
		Right Wing Assembly fo	or 22" Rect	angular Top	Sell :	\$168.00 Sell Discount %:	\$168.00 60.00
140	1	Material Finish, TFL Solid Colors 6-N1622RWA	T NW2	TFL Root (NW2)	List :	\$420.00	\$420.00
		Right Wing Assembly fo	or 22" Rect	angular Top	Sell :	\$168.00 Sell Discount %:	\$168.00 60.00
141	1	Material Finish, TFL Solid Colors 6-NW1622MPD1	T NW2	TFL Root (NW2)	List : Sell :	\$992.00	\$992.00
		Worksurface Height Box Worksurfaces, 15.625"V		Pedestal No Riser Support, Use with 22"D "D x 27.875"H TFL	sei :	\$396.80 Sell Discount %:	\$396.80 60.00
		Chassis Finish Top Drawer Finish Bottom Drawer Finish Back	NW2 NW2 NW2 LXT LCK1	Root (NW2) Root (NW2) Root (NW2) Finished			
		Lock Pull Pull Finish	Parallel MSL	Requires 1 Lock Core, Locking Parallel Luster Grey			
142	3	6-NW1622MPD1		•	List: Sell:	\$992.00 \$396.80	\$2,976.00 \$1,190.40
		Worksurface Height Boy Worksurfaces, 15.625"V Material Chassis Finish Top Drawer Finish Bottom Drawer Finish Back Lock Pull Pull Finish		Pedestal No Riser Support, Use with 22"D "D x 27.875"H TFL Root (NW2) Root (NW2) Root (NW2) Finished Requires 1 Lock Core, Locking Parallel Luster Grey		Sell Discount %:	60.00
143	3	6-NW1622MPD1	WISE	Laster Grey	List : Sell :	\$992.00 \$396.80	\$2,976.00 \$1,190.40
		Worksurface Height Box Worksurfaces, 15.625"V Material Chassis Finish Top Drawer Finish Bottom Drawer Finish Back Lock Pull		Pedestal No Riser Support, Use with 22"D "D x 27.875"H TFL Root (NW2) Root (NW2) Foot (NW2) Finished Requires 1 Lock Core, Locking Parallel Luster Grey		Sell Discount %:	60.00
144	1	6-TFBLK		with worksurface straightner	List : Sell :	\$98.00 \$39.20 <i>Sell Discount %:</i>	\$98.00 \$39.20 60.00
1/5	2	6-TFBLK	ander top	with worksurface straightful	List :	\$98.00	\$294.00
145	3		under top	with worksurface straightner	Sell :	\$39.20 \$39.20 Sell Discount %:	\$117.60 60.00





Item	Qty.	Product				Unit	Extended
146	3	6-TFBLK			List : Sell :	\$98.00 \$39.20	\$294.00 \$117.60
		Mounting block for use	under top v	with worksurface straightner	<i>56,,</i>	Sell Discount %:	60.00
147	3	CP-1			List : Sell ;	\$8.00 \$3.20	\$24.00 \$9.60
		4 x 4 Clamp Plate			<i>56,,</i>	Sell Discount %:	60.00
148	9	CP-1			List : Sell :	\$8.00 \$3.20	\$72.00 \$28.80
		4 x 4 Clamp Plate			55,7	Sell Discount %:	60.00
149	9	CP-1			List : Sell :	\$8.00 \$3.20	\$72.00 \$28.80
		4 x 4 Clamp Plate			55,7	Sell Discount %:	60.00
150	1	DA16-1			List: Sell:	\$42.00 \$16.80	\$42.00 \$16.80
		Pencil Tray				Sell Discount %:	60.00
151	3	DA16-1			List : Sell :	\$42.00 \$16.80	\$126.00 \$50.40
		Pencil Tray				Sell Discount %:	60.00
152	3	DA16-1			List : Sell ;	\$42.00 \$16.80	\$126.00 \$50.40
		Pencil Tray				Sell Discount %:	60.00
153	1	FT2196			List : Sell :	\$470.00 \$188.00	\$470.00 \$188.00
		1-Piece Tackboard Use	with 84"W	Wallmount Organizers		Sell Discount %:	60.00
	Gra	de, Fabric for Tackboards Grade 1 Material	GRADE 1 OFST	Grade 1 Material OFS Terra			
154	3	OFS TERRA FT2196	3100342	Sapphire	List : Sell ;	\$470.00 \$188.00	\$1,410.00 \$564.00
		1-Piece Tackboard Use	with 84"W	Wallmount Organizers	SCII ,	Sell Discount %:	60.00
	Gra	de, Fabric for Tackboards Grade 1 Material	GRADE 1 OFST	Grade 1 Material OFS Terra			
155	3	OFS TERRA FT2196	3100342	Sapphire	List :	\$470.00	\$1,410.00
		1-Piece Tackboard Use	with 84"W	Wallmount Organizers	Sell :	\$188.00 Sell Discount %:	\$564.00 60.00
	Gra	de, Fabric for Tackboards	GRADE 1	Grade 1 Material			
156	1	Grade 1 Material OFS TERRA LOCK-SET-1	OFST 3100342	OFS Terra Sapphire	List :	\$0.00	\$0.00
130	'	Set of 1 lock and key.			Sell :	\$0.00 Sell Discount %:	\$0.00 60.00
		Finish	NICKEL	Nickel			
		Key Type Starting Key #, Nickel # of Lock sets	ALIKE 100 1	Alike 100 Standard 1			






Item	Qty.	Product		Unit	Extended
157	1	LOCK-SET-1	List : Sell :	\$0.00 \$0.00	\$0.00 \$0.00
		Set of 1 lock and key.	con .	Sell Discount %:	60.00
158	1	Finish NICKEL Nickel Key Type CONSECUTIVE Consecutive Starting Key #, Nickel 103 103 Standard # of Lock sets 3 3 LOCK-SET-1	List:	\$0.00	\$0.00
136	1	Set of 1 lock and key.	Sell :	\$0.00 Sell Discount %;	\$0.00 \$0.00
159	1	Finish NICKEL Nickel Key Type CONSECUTIVE Consecutive Starting Key #, Black 100 100 Standard # of Lock sets 3 3 LOCK-SET-5	List : Sell :	\$0.00 \$0.00	\$0.00 \$0.00
		Set of 5 locks and keys. (pack of 5)	CC# 1	Sell Discount %:	60.00
160	1	Finish NICKEL Nickel Key Type ALIKE Alike Starting Key #, Nickel 100 100 Standard # of Lock sets 1 1 LOCK-SET-5	Ľst:	\$0.00	\$0.00
		Set of 5 locks and keys. (pack of 5)	Sell :	\$0.00 Sell Discount %:	\$0.00 60.00
161	1	Finish NICKEL Nickel Key Type CONSECUTIVE Consecutive Starting Key #, Nickel 103 103 Standard # of Lock sets 3 3 LOCK-SET-5 Set of 5 locks and keys. (pack of 5)	List: Sell:	\$0.00 \$0.00 Sell Discount %:	\$0.00 \$0.00 60.00
1/2	1	Finish NICKEL Nickel Key Type CONSECUTIVE Consecutive Starting Key #, Black 100 100 Standard # of Lock sets 3 3	List:	\$347.00	\$347.00
162	1	PS-62W	Sell:	\$138.80	\$138.80
163	3	5.5x3.25x6.5 White Clamp-on Power Supply, (2) 15 amp outlets (2) USB charging ports PS-62W	List: Sell:	\$347.00 \$138.80	\$1,041.00 \$416.40
164	3	$5.5x3.25x6.5$ White Clamp-on Power Supply, (2) 15 amp outlets (2) USB charging ports $\mbox{PS-}62\mbox{W}$	List:	Sell Discount %: \$347.00	60.00 \$1,041.00
	_	5.5x3.25x6.5 White Clamp-on Power Supply, (2) 15 amp outlets (2) USB charging ports	Sell:	\$138.80 Sell Discount %:	\$416.40 60.00
165	7	SPTR60 Worksurface Straightener, for unsupported Worksurface width 61 " to 66"	List: Sell:	\$60.00 \$24.00 <i>Sell Discount %:</i>	\$420.00 \$168.00 60.00
166	3	SPTR60	List: Sell:	\$60.00 \$24.00	\$180.00 \$72.00





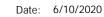
Item	Qty.	Product		Unit	Extended
		Worksurface Straightener, for unsupported Worksurface width 61 " to 66"		Sell Discount %:	60.00
167	3	SPTR66	List : Sell :	\$63.00 \$25.20	\$189.00 \$75.60
		Worksurface Straightener, for unsupported Worksurface width 67" to 78"	sei :	Sell Discount %:	60.00
168	2	SPTR66	List : Sell :	\$63.00	\$126.00
		Worksurface Straightener, for unsupported Worksurface width 67" to 78"	Sell :	\$25.20 Sell Discount %:	\$50.40 60.00
169	6	SPTR66	List : Sell :	\$63.00	\$378.00 \$151.20
		Worksurface Straightener, for unsupported Worksurface width 67" to 78"	Sell :	\$25.20 Sell Discount %:	60.00
170	1	TL-29	List:	\$239.00	\$239.00
		Task Light - LED Energy Efficient, touch & hold dimming, 90 degree light angle adjustment	Sell :	\$95.60 Sell Discount %:	\$95.60 60.00
171	3	TL-29	List:	\$239.00	\$717.00
		Task Light - LED Energy Efficient, touch & hold dimming, 90 degree light angle	Sell :	\$95.60 Sell Discount %;	\$286.80 60.00
172	3	adjustment TL-29	List:	\$239.00	\$717.00
		Task Light - LED Energy Efficient, touch & hold dimming, 90 degree light angle	Sell :	\$95.60 Sell Discount %:	\$286.80 60.00
173	1	adjustment WALBKT-1	List :	\$94.00	\$94.00
		Wallmount Bracket for 22"D Top	Sell :	\$37.60 Sell Discount %:	\$37.60 60.00
174	3	WALBKT-1	List:	\$94.00	\$282.00
		Wallmount Bracket for 22"D Top	Sell :	\$37.60 Sell Discount %:	\$112.80 60.00
175	3	WALBKT-1	List:	\$94.00	\$282.00
		Wallmount Bracket for 22"D Top	Sell :	\$37.60 Sell Discount %:	\$112.80 60.00
176	1	WM2-36	List:	\$38.00	\$38.00
		36" wire manager	Sell :	\$15.20 Sell Discount %:	\$15.20 60.00
177	3	WM2-36	List:	\$38.00	\$114.00
		36" wire manager	Sell :	\$15.20 Sell Discount %:	\$45.60 60.00
178	3	WM2-36	List : Sell :	\$38.00 \$15.20	\$114.00 \$45.60
		36" wire manager	seii.	Sell Discount %;	60.00
		Sub	total:	List : Sell :	\$75,724.00 \$30,289.60
		WS-2A):-t.		
179	6	6-1619MP8	List : Sell :	\$895.00 \$358.00	\$5,370.00 \$2,148.00

Page 24 of 52





Item	Qty.	Product				Unit	Extended
		Mobile Pedestal, Box/F	ile, Unfinish	ned top, 15.625"W x 19.25"D x 20.4375"H		Sell Discount %:	60.00
180	7	Chassis Finish Top Drawer Finish Bottom Drawer Finish Lock Pull Pull Finish 6-1619MP8	T NW2 NW2 NW2 LCK1 Parallel MSL	TFL Root (NW2) Root (NW2) Root (NW2) Requires 1 Lock Core, Locking Parallel Luster Grey	List :	\$895.00	\$6,265.00
100	,		lo Unfinich	and top, 15 425"W v 10 25"D v 20 4275"U	Sell :	\$358.00 Sell Discount %:	\$2,506.00 60.00
		Mobile Pedestal, Box/F	ne, unimisn	ned top, 15.625"W x 19.25"D x 20.4375"H		Sell Discoulle 70.	00.00
		Material Chassis Finish Top Drawer Finish Bottom Drawer Finish Lock Pull Pull Finish	T NW2 NW2 NW2 LCK1 Parallel MSL	TFL Root (NW2) Root (NW2) Root (NW2) Requires 1 Lock Core, Locking Parallel Luster Grey			
181	6	6-1619SC2			List : Sell :	\$387.00 \$154.80	\$2,322.00 \$928.80
		Seat Cushion for Mobile	e Peds MP4	, MP6, & MP8, 15.625"W x 19.25"C x 1.5"H		Sell Discount %:	60.00
182	7	Grade, Cushions Grade 6 Material Maharam Conduit 6-1619SC2	GRADE 6 MACD 3078967	Grade 6 Material Maharam Conduit Canal 008	List :	\$387.00	\$2,709.00
			Peds MP4	, MP6, & MP8, 15.625"W x 19.25"C x 1.5"H	Sell :	\$154.80 Sell Discount %:	\$1,083.60 60.00
183	3	Grade, Cushions Grade 6 Material Maharam Conduit 6-2472SC5	GRADE 6 MACD 3078967	Grade 6 Material Maharam Conduit Canal 008	List : Sell :	\$2,904.00 \$1,161.60 Sell Discount %:	\$8,712.00 \$3,484.80 60.00
		-					
		Material Chassis Finish Drawer Finish Door Finish Lock Pull	T NW2 NW2 ~TFL NW2 LCK1 Parallel MSL	TFL Root (NW2) Root (NW2) TFL Door(s) Root (NW2) Requires 1 Lock Core, Locking Parallel Luster Croy			
184	6	Pull Finish 6-3072SC5	IVISL	Luster Grey	List : Sell :	\$2,973.00	\$17,838.00
		Storage Tower Double	Doors/File/	File- 30" x 21.875" x 72"	Sell :	\$1,189.20 Sell Discount %:	\$7,135.20 60.00
		Chassis Finish Drawer Finish Door Finish Door Finish Lock Pull Pull Finish	T NW2 NW2 ~TFL NW2 LCK1 Parallel MSL	TFL Root (NW2) Root (NW2) TFL Door(s) Root (NW2) Requires 1 Lock Core, Locking Parallel Luster Grey			






Item	Qty.	Product				Unit	Extended
185	4	6-3072SC5			List : Sell ;	\$2,973.00 \$1,189.20	\$11,892.00 \$4,756.80
		Storage Tower Double	Doors/File	/File- 30" x 21.875" x 72"	Sair.	Sell Discount %:	60.00
		Material Chassis Finish Drawer Finish Door Finish Door Finish Lock Pull Pull Finish	T NW2 NW2 ~TFL NW2 LCK1 Parallel MSL	TFL Root (NW2) Root (NW2) TFL Door(s) Root (NW2) Requires 1 Lock Core, Locking Parallel Luster Grey			
186	3	6-30HBA2 H Leg Support for 30"D	Worksurfa	aces (set of 2)	List : Sell :	\$513.00 \$205.20 <i>Sell Discount %:</i>	\$1,539.00 \$615.60 60.00
		•					
187	4	Base Color 6-30HBA2	GRPH	Graphite	List : Sell :	\$513.00 \$205.20	\$2,052.00 \$820.80
		H Leg Support for 30"D	Worksurfa	aces (set of 2)		Sell Discount %:	60.00
188	6	Base Color 6-8419HDW4	GRPH	Graphite	List : Sell :	\$1,595.00 \$638.00	\$9,570.00 \$3,828.00
		84" x 18.5" Organizer w	ith Doors			Sell Discount %:	60.00
189	7	Material Chassis Finish Door Finish Door Finish Lock 6-8419HDW4 84" x 18.5" Organizer w	T NW2 ~SW NW2 LCK2	TFL Root (NW2) TFL Wood Grain Root (NW2) Requires 2 Lock Cores, Locking	List : Sell :	\$1,595.00 \$638.00 Sell Discount %:	\$11,165.00 \$4,466.00 60.00
		Material Organizer Finish Door Finish Door Finish	T NW2 ~SW NW2	TFL Root (NW2) TFL Wood Grain Root (NW2)			
190	2	Lock 6-961083	LCK2	Requires 2 Lock Cores, Locking	List:	\$799.00	\$1,598.00
		STAKS MISC CENTER D	RAWER 12	2"W X 14"D X 4"H. Special feature: size, series,	Sell :	\$319.60 Sell Discount %:	\$639.20 60.00
		Finish Pull		Root Parallel			
191	6	Finish 6-964091		Luster Grey	List : Sell :	\$1,814.00 \$725.60	\$10,884.00 \$4,353.60
		feature:size. 6-3072BC		G 24"W X 21.875"D X 72"H. Special depth. Three adjustable and two stationary		Sell Discount %;	60.00
192	6	FINISH 6-964091		ROOT	List : Sell :	\$1,814.00 \$725.60	\$10,884.00 \$4,353.60
		24" x 21.875" x 72" Boo	kcase, 3 a	djustable shelf, 2 stationary shelf		Sell Discount %:	60.00
		Т	V BookChass T	sis Material TFL			
			ļ	11.5			



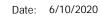


Item	Qty.	Product				Unit	Extended
			NW2 NW2	Root (NW2) Root (NW2)			
193	1	6-KMPC	14442	NOOT (NWV2)	List : Sell :	\$321.00 \$128.40	\$321.00 \$128.40
		TFL Wood Grain and TFI	L Solid Co	lors, 48"-65.9375" x 11.75" Modesty Panel	Sei .	Sell Discount %;	60.00
		Finish Color	54 .0 ~W NW2	54 inches none TFL Wood Grain Root (NW2)			
194	4	6-KMPC		1001 (11112)	List : Sell :	\$321.00 \$128.40	\$1,284.00 \$513.60
		TFL Wood Grain and TFI	L Solid Co	lors, 48"-65.9375" x 11.75" Modesty Panel	Sei .	Sell Discount %;	60.00
105	4	Finish Color	60 .0 ~W NW2	60 inches none TFL Wood Grain Root (NW2)	l inte e	¢221.00	¢1 204 00
195	4	6-KMPC			List : Sell :	\$321.00 \$128.40	\$1,284.00 \$513.60
		TFL Wood Grain and TFI	L Solid Co	lors, 48"-65.9375" x 11.75" Modesty Panel		Sell Discount %:	60.00
196	2	Width plus Fraction Finish Color 6-KMPC	54 .0 ~W NW2	54 inches none TFL Wood Grain Root (NW2)	List :	\$321.00	\$642.00
	_		Solid Co	lors, 48"-65.9375" x 11.75" Modesty Panel	Sell :	\$128.40 Sell Discount %:	\$256.80 60.00
				•		Sen Discourse 70.	00.00
197	1	Width plus Fraction Finish Color 6-KMPD	60 .0 ~W NW2	60 inches none TFL Wood Grain Root (NW2)	List :	\$427.00	\$427.00
197	'		l Calld Ca	Jore 44" 04" v 11 75" Medesty Danel	Sell :	\$170.80 \$170.80 Sell Discount %;	\$170.80 60.00
		TEL WOOD Grain and TE	L Solid Co	lors, 66" - 84" x 11.75" Modesty Panel		Sen Discount 70.	00.00
198	1	Finish Color 6-KMPD	66 .0 ~W NW2	66 inches none TFL Wood Grain Root (NW2)	List :	\$427.00	\$427.00
190	1		l Solid Co	lors, 66" - 84" x 11.75" Modesty Panel	Sell :	\$170.80 Sell Discount %:	\$170.80 60.00
						Sen Discourse 701	00.00
		Width plus Fraction Finish Color	66 .0 ~W NW2	66 inches none TFL Wood Grain Root (NW2)			
199	1	6-MCT-60/30	11112	Noot (1112)	List : Sell :	\$761.00 \$304.40	\$761.00 \$304.40
		60W 30D Rectangular W	orksurfac	ce	<i>3a</i> ₁ .	Sell Discount %:	60.00
S	Standard	d First Office HPL Finishes PP Edge Edge Color	T ~HPL/S GRP EY GR2	TFL/HPL-PP Edge HPL Solid Color with 3mm PP Edge Grey (GRP) Square Grey (GR2)			
-		Lugo coloi	UNZ	5. 5 ₁ (GRZ)			






Item Qty. Product				Unit	Extended
	G1 G1 A9F	No Grommet No Grommet No Cutout			
200 4 6-MCT-60/30 60W 30D Rectangular V	Vorksurfac	е	List : Sell :	\$761.00 \$304.40 <i>Sell Discount %:</i>	\$3,044.00 \$1,217.60 60.00
-					
Material Worksurface and Edge Type Standard First Office HPL Finishes PP Edge Edge Color Grommet Grommet Color Power Cutout	T ~HPL/S GRP EY GR2 G1 G1 A9F	TFL/HPL-PP Edge HPL Solid Color with 3mm PP Edge Grey (GRP) Square Grey (GR2) No Grommet No Grommet No Cutout			
201 4 6-MCT-66/30			List : Sell :	\$805.00 \$322.00	\$3,220.00 \$1,288.00
66W 30D Rectangular V	Vorksurfac	e	<i>.</i>	Sell Discount %:	60.00
Standard First Office HPL Finishes PP Edge Edge Color	T ~HPL/S GRP EY GR2 G1 G1	TFL/HPL-PP Edge HPL Solid Color with 3mm PP Edge Grey (GRP) Square Grey (GR2) No Grommet No Grommet			
202 2 6-MCT-66/30	A9F	No Cutout	List :	\$805.00	\$1,610.00
66W 30D Rectangular V	Vorksurfac	e	Sell :	\$322.00 Sell Discount %;	\$644.00 60.00
_					
Material Worksurface and Edge Type Standard First Office HPL Finishes PP Edge Edge Color Grommet Grommet Color Power Cutout 203 1 6-MCT-72/30	T ~HPL/S GRP EY GR2 G1 G1 A9F	TFL/HPL-PP Edge HPL Solid Color with 3mm PP Edge Grey (GRP) Square Grey (GR2) No Grommet No Grommet No Cutout	List :	\$830.00	\$830.00
72W 30D Rectangular V	Vorksurfac	0	Sell :	\$332.00 <i>Sell Discount %:</i>	\$332.00 60.00
72W 30D Rectangular V	VOIKSUITAC	e		Sen Discount 70.	00.00
Standard First Office HPL Finishes PP Edge Edge Color	T ~HPL/S GRP EY GR2 G1 G1	TFL/HPL-PP Edge HPL Solid Color with 3mm PP Edge Grey (GRP) Square Grey (GR2) No Grommet No Grommet			
204 1 6-MCT-72/30	A9F	No Cutout	List :	\$830.00	\$830.00
72W 30D Rectangular V	Vorksurfac	e	Sell :	\$332.00 Sell Discount %:	\$332.00 60.00
Material	Т	TFL/HPL-PP Edge			
Worksurface and Edge Type Standard First Office HPL Finishes PP Edge Edge Color	~HPL/S GRP EY GR2	HPL Solid Color with 3mm PP Edge Grey (GRP) Square Grey (GR2)			
2490 00101		/ (/			Page 28 of 52






Item	Qty	. Product				Unit	Extended
205	3	Grommet Grommet Color Power Cutout 6-MCT-84/22	G1 G1 A9F	No Grommet No Grommet No Cutout	List : Sell :	\$829.00 \$331.60	\$2,487.00 \$994.80
		84W 22D Rectangular \	Norksurfac	e	Sai.	Sell Discount %:	60.00
Ş	Standaı	rd First Office HPL Finishes PP Edge Edge Color	T ~HPL/S GRP EY GR2 G2 LK A9F	TFL/HPL-PP Edge HPL Solid Color with 3mm PP Edge Grey (GRP) Square Grey (GR2) Right Nickel No Cutout			
206	3	6-MCT-84/22			List : Sell :	\$829.00 \$331.60	\$2,487.00 \$994.80
		84W 22D Rectangular \	Worksurfac	e	Sai .	Sell Discount %:	60.00
Ş	Standar	rd First Office HPL Finishes PP Edge Edge Color	T ~HPL/S GRP EY GR2 G4 LK	TFL/HPL-PP Edge HPL Solid Color with 3mm PP Edge Grey (GRP) Square Grey (GR2) Left Nickel			
207	4	6-MCT-84/22	A9F	No Cutout	List :	\$829.00	\$3,316.00
		84W 22D Rectangular \	Norksurfac	e	Sell :	\$331.60 <i>Sell Discount %:</i>	\$1,326.40 60.00
Ç		Material /orksurface and Edge Type rd First Office HPL Finishes	T ~HPL/S GRP EY GR2 G2 LK A9F	TFL/HPL-PP Edge HPL Solid Color with 3mm PP Edge Grey (GRP) Square Grey (GR2) Right Nickel No Cutout			
208	3	6-MCT-84/22			List : Sell ;	\$829.00 \$331.60	\$2,487.00 \$994.80
		84W 22D Rectangular \	Norksurfac	е		Sell Discount %:	60.00
S		Material /orksurface and Edge Type rd First Office HPL Finishes PP Edge Edge Color Grommet Grommet Color	T ~HPL/S GRP EY GR2 G4 LK	TFL/HPL-PP Edge HPL Solid Color with 3mm PP Edge Grey (GRP) Square Grey (GR2) Left Nickel			
209	3	Power Cutout 6-N1622LWA	A9F	No Cutout	List : Sell :	\$420.00 \$168.00	\$1,260.00 \$504.00
		Left Wing Assembly for	22" Recta	ngular Top		Sell Discount %:	60.00
210	3	Material Finish, TFL Solid Colors 6-N1622LWA	T NW2	TFL Root (NW2)	List : Sell :	\$420.00 \$168.00	\$1,260.00 \$504.00
						•	






Item	Qty.	Product				Unit	Extended
		Left Wing Assembly for 22	" Recta	ngular Top		Sell Discount %:	60.00
211	3	Material Finish, TFL Solid Colors 6-N1622RWA	T NW2	TFL Root (NW2)	List : Sell :	\$420.00	\$1,260.00
		Right Wing Assembly for 2	2" Rect	angular Top	seir:	\$168.00 Sell Discount %:	\$504.00 60.00
212	4	Finish, TFL Solid Colors 6-N1622RWA	T NW2	TFL Root (NW2)	List : Sell :	\$420.00 \$168.00	\$1,680.00 \$672.00
		Right Wing Assembly for 2	2" Rect	angular Top		Sell Discount %:	60.00
213	6	Material Finish, TFL Solid Colors 6-NW1622MPD1	T NW2	TFL Root (NW2)	List : Sell :	\$992.00 \$396.80	\$5,952.00 \$2,380.80
		Worksurface Height Box/B Worksurfaces, 15.625"W x	21.875			Sell Discount %;	60.00
		Back Lock	T NW2 NW2 NW2 LXT LCK1 Parallel MSL	TFL Root (NW2) Root (NW2) Root (NW2) Finished Requires 1 Lock Core, Locking Parallel Luster Grey			
214	7	6-NW1622MPD1	WIGE	Luster Grey	List : Sell :	\$992.00 \$396.80	\$6,944.00 \$2,777.60
		Worksurfaces, 15.625"W x Material Chassis Finish Top Drawer Finish Bottom Drawer Finish Back Lock		Pedestal No Riser Support, Use with 22"D "D x 27.875"H TFL Root (NW2) Root (NW2) Foot (NW2) Finished Requires 1 Lock Core, Locking Parallel Luster Grey		Sell Discount %:	60.00
215	2	6-TFBLK			List : Sell :	\$98.00 \$39.20	\$196.00 \$78.40
		Mounting block for use und	der top	with worksurface straightner		Sell Discount %:	60.00
216	18	CP-1			List : Sell :	\$8.00 \$3.20	\$144.00 \$57.60
		4 x 4 Clamp Plate			seli.	Sell Discount %:	60.00
217	21	CP-1			List: Sell:	\$8.00 \$3.20	\$168.00
		4 x 4 Clamp Plate			seii :	\$3.20 Sell Discount %:	\$67.20 60.00
218	6	DA16-1			List:	\$42.00 \$16.90	\$252.00 \$100.80
		Pencil Tray			Sell :	\$16.80 Sell Discount %:	\$100.80 60.00
219	7	DA16-1			List: Sell:	\$42.00 \$16.80	\$294.00 \$117.60

Page 30 of 52






Item	Qty.	Product		Unit	Extended
		Pencil Tray		Sell Discount %:	60.00
220	6	FT2196 1-Piece Tackboard Use with 84"W Wallmount Organizers	List : Sell :	\$470.00 \$188.00 <i>Sell Discount %:</i>	\$2,820.00 \$1,128.00 60.00
	Gra	ide, Fabric for Tackboards GRADE 1 Grade 1 Material Grade 1 Material OFST OFS Terra OFS TERRA 3100342 Sapphire			
221	7	FT2196 1-Piece Tackboard Use with 84"W Wallmount Organizers	List: Sell:	\$470.00 \$188.00 <i>Sell Discount %:</i>	\$3,290.00 \$1,316.00 60.00
	Gra	ide, Fabric for Tackboards GRADE 1 Grade 1 Material Grade 1 Material OFST OFS Terra OFS TERRA 3100342 Sapphire			
222	1	LOCK-SET-1 Set of 1 lock and key.	List: Sell:	\$0.00 \$0.00 <i>Sell Discount %:</i>	\$0.00 \$0.00 60.00
223	1	Finish NICKEL Nickel Key Type CONSECUTIVE Consecutive Starting Key #, Nickel 117 117 Standard # of Lock sets 2 2 LOCK-SET-5 Set of 5 locks and keys. (pack of 5)	List: Sell:	\$0.00 \$0.00 Sell Discount %:	\$0.00 \$0.00 60.00
224	1	Finish NICKEL Nickel Key Type CONSECUTIVE Consecutive Starting Key #, Nickel 180 180 Standard # of Lock sets 6 6 LOCK-SET-5 Set of 5 locks and keys. (pack of 5)	List ; Sell ;	\$0.00 \$0.00 <i>Sell Discount %:</i>	\$0.00 \$0.00 60.00
		Finish NICKEL Nickel Key Type CONSECUTIVE Consecutive Starting Key #, Nickel 117 117 Standard # of Lock sets 7 7			
225	6	PS-62W	List: Sell:	\$347.00 \$138.80	\$2,082.00 \$832.80
226	7	5.5x3.25x6.5 White Clamp-on Power Supply, (2) 15 amp outlets (2) USB charging ports PS-62W	List: Sell:	\$347.00 \$138.80	60.00 \$2,429.00 \$971.60
227	2	5.5x3.25x6.5 White Clamp-on Power Supply, (2) 15 amp outlets (2) USB charging ports		Sell Discount %:	\$971.80 60.00 \$100.00
227	2	SPTR54 Worksurface Straightener, for unsupported Worksurface width 55 " to 60"	List : Sell :	\$20.00 \$20.00 Sell Discount %:	\$40.00 \$40.00 60.00
228	8	SPTR54	List: Sell:	\$50.00 \$20.00	\$400.00 \$160.00
		Worksurface Straightener, for unsupported Worksurface width 55 " to 60"		Sell Discount %:	60.00






Item	Qty.	Product		Unit	Extended
229	8	SPTR60	List : Sell :	\$60.00	\$480.00
		Worksurface Straightener, for unsupported Worksurface width 61 " to 66"	Sell :	\$24.00 Sell Discount %:	\$192.00 60.00
230	11	SPTR60	List:	\$60.00	\$660.00
		Worksurface Straightener, for unsupported Worksurface width 61 " to 66"	Sell :	\$24.00 Sell Discount %:	\$264.00 60.00
231	8	SPTR66	List:	\$63.00	\$504.00
		Worksurface Straightener, for unsupported Worksurface width 67" to 78"	Sell :	\$25.20 Sell Discount %:	\$201.60 60.00
232	2	SPTR66	List : Sell :	\$63.00 \$25.20	\$126.00 \$50.40
		Worksurface Straightener, for unsupported Worksurface width 67" to 78"	Sell.	Sell Discount %:	60.00
233	6	TL-29	List:	\$239.00	\$1,434.00
		Task Light - LED Energy Efficient, touch & hold dimming, 90 degree light angle adjustment	Sell :	\$95.60 Sell Discount %;	\$573.60 60.00
234	7	TL-29	List:	\$239.00	\$1,673.00
		Task Light - LED Energy Efficient, touch & hold dimming, 90 degree light angle adjustment	Sell :	\$95.60 Sell Discount %:	\$669.20 60.00
235	6	WALBKT-1	List: Sell:	\$94.00 \$37.60	\$564.00 \$225.60
		Wallmount Bracket for 22"D Top	Sei .	Sell Discount %:	60.00
236	7	WALBKT-1	List : Sell :	\$94.00 \$37.60	\$658.00 \$263.20
		Wallmount Bracket for 22"D Top	Sca .	Sell Discount %:	60.00
237	6	WM2-36	List : Sell :	\$38.00 \$15.20	\$228.00 \$91.20
		36" wire manager	<i>56</i> // .	Sell Discount %:	60.00
238	7	WM2-36	List:	\$38.00	\$266.00
		36" wire manager	Sell :	\$15.20 Sell Discount %:	\$106.40 60.00
		Subt	total:	List : Sell :	\$165,381.00 \$66,152.40
		WS-6			
239	2	6-1619MP8	List : Sell :	\$895.00 \$358.00	\$1,790.00 \$716.00
		Mobile Pedestal, Box/File, Unfinished top, 15.625"W x 19.25"D x 20.4375"H		Sell Discount %:	60.00
		T TFL Chassis Finish NW2 Root (NW2) Top Drawer Finish NW2 Root (NW2) Bottom Drawer Finish NW2 Root (NW2) Lock LCK1 Requires 1 Lock Core, Locking Pull Parallel Parallel			
0.10	_	Pull Finish MSL Luster Grey	1:-1	#005.00	#2 /2F 22
240	3	6-1619MP8	List : Sell :	\$895.00 \$358.00	\$2,685.00 \$1,074.00

Page 32 of 52






Item	Qty.	Product				Unit	Extended
		Mobile Pedestal, Box/Fi	ile, Unfinish	ed top, 15.625"W x 19.25"D x 20.4375"H		Sell Discount %:	60.00
		Material Chassis Finish Top Drawer Finish Bottom Drawer Finish Lock Pull Pull Finish	T NW2 NW2 NW2 LCK1 Parallel MSL	TFL Root (NW2) Root (NW2) Root (NW2) Requires 1 Lock Core, Locking Parallel Luster Grey			
241	9	6-1619MP8			List: Sell:	\$895.00 \$358.00	\$8,055.00 \$3,222.00
		Mobile Pedestal, Box/Fi	ile, Unfinish	ed top, 15.625"W x 19.25"D x 20.4375"H		Sell Discount %:	60.00
0.40	0	Material Chassis Finish Top Drawer Finish Bottom Drawer Finish Lock Pull Pull Finish	T NW2 NW2 NW2 LCK1 Parallel MSL	TFL Root (NW2) Root (NW2) Root (NW2) Requires 1 Lock Core, Locking Parallel Luster Grey	link.	¢207.00	\$774.00
242	2	6-1619SC2			List : Sell :	\$387.00 \$154.80	\$774.00 \$309.60
		Seat Cushion for Mobile	e Peds MP4	, MP6, & MP8, 15.625"W x 19.25"C x 1.5"H		Sell Discount %:	60.00
243	3	Grade, Cushions Grade 6 Material Maharam Conduit 6-1619SC2	GRADE 6 MACD 3078967	Grade 6 Material Maharam Conduit Canal 008	List : Sell ;	\$387.00	\$1,161.00
		Seat Cushion for Mobile	e Peds MP4	, MP6, & MP8, 15.625"W x 19.25"C x 1.5"H	Sell :	\$154.80 Sell Discount %:	\$464.40 60.00
244	9	Grade, Cushions Grade 6 Material Maharam Conduit 6-1619SC2 Seat Cushion for Mobile	GRADE 6 MACD 3078967 Peds MP4	Grade 6 Material Maharam Conduit Canal 008 , MP6, & MP8, 15.625"W x 19.25"C x 1.5"H	List : Sell :	\$387.00 \$154.80 Sell Discount %:	\$3,483.00 \$1,393.20 60.00
		Grade, Cushions Grade 6 Material Maharam Conduit	GRADE 6 MACD 3078967	Grade 6 Material Maharam Conduit Canal 008			
245	1	6-22HBA2	3070907	Carrar 006	List:	\$381.00	\$381.00
		H Leg Support for 22"D	Worksurfa	ce (set of 2)	Sell :	\$152.40 Sell Discount %:	\$152.40 60.00
246	4	Base Color 6-22HBA2	GRPH	Graphite	List:	\$381.00	\$1,524.00
		H Leg Support for 22"D	Worksurfa	ice (set of 2)	Sell :	\$152.40 Sell Discount %:	\$609.60 60.00
247	2	Base Color 6-3072SC5	GRPH	Graphite	List : Sell :	\$2,973.00 \$1,189.20	\$5,946.00 \$2,378.40
		Storage Tower Double	Doors/File/	File- 30" x 21.875" x 72"		Sell Discount %:	60.00
		Material Chassis Finish Drawer Finish	T NW2 NW2	TFL Root (NW2) Root (NW2)			






Item	Qty.	Product				Unit	Extended
		Door Finish Door Finish Lock Pull Pull Finish	~TFL NW2 LCK1 Parallel MSL	TFL Door(s) Root (NW2) Requires 1 Lock Core, Locking Parallel Luster Grey			
248	1	6-30HBA2		····	List: Sell:	\$513.00 \$205.20	\$513.00 \$205.20
		H Leg Support for 30"D	Worksurfa	ices (set of 2)	Sair.	Sell Discount %:	60.00
249	2	Base Color 6-30HBA2	GRPH	Graphite	List: Sell;	\$513.00 \$205.20	\$1,026.00 \$410.40
		H Leg Support for 30"D	Worksurfa	ices (set of 2)		Sell Discount %:	60.00
250	5	Base Color 6-30HBA2	GRPH	Graphite	List: Sell;	\$513.00 \$205.20	\$2,565.00 \$1,026.00
		H Leg Support for 30"D	Worksurfa	ices (set of 2)	cen :	Sell Discount %;	60.00
251	2	Base Color 6-8419HDW4	GRPH	Graphite	List: Sell:	\$1,595.00 \$638.00	\$3,190.00 \$1,276.00
		84" x 18.5" Organizer w	ith Doors		<i>56,11</i>	Sell Discount %:	60.00
		Material Chassis Finish Door Finish Door Finish Lock	T NW2 ~SW NW2 LCK2	TFL Root (NW2) TFL Wood Grain Root (NW2) Requires 2 Lock Cores, Locking			
252	3	6-8419HDW4			List : Sell :	\$1,595.00 \$638.00	\$4,785.00 \$1,914.00
		84" x 18.5" Organizer w	ith Doors			Sell Discount %:	60.00
		Material Organizer Finish Door Finish Door Finish Lock	T NW2 ~SW NW2 LCK2	TFL Root (NW2) TFL Wood Grain Root (NW2) Requires 2 Lock Cores, Locking			
253	9	6-8419HDW4		,	List : Sell :	\$1,595.00 \$638.00	\$14,355.00 \$5,742.00
		84" x 18.5" Organizer w	ith Doors			Sell Discount %:	60.00
		Material Organizer Finish Door Finish Door Finish Lock	T NW2 ~SW NW2 LCK2	TFL Root (NW2) TFL Wood Grain Root (NW2) Requires 2 Lock Cores, Locking			
254	3	6-961083	LONZ	requires 2 Look cores, Looking	List : Sell :	\$799.00 \$319.60	\$2,397.00 \$958.80
		lock. OCD	RAWER 12	"W X 14"D X 4"H. Special feature: size, series,	Sai.	Sell Discount %:	60.00
		Finish Pull		Root Parallel			
255	9	Finish 6-961083		Luster Grey	List:	\$799.00	\$7,191.00
		STAKS MISC CENTER D	RAWER 12	"W X 14"D X 4"H. Special feature:size, series,	Sell :	\$319.60 Sell Discount %:	\$2,876.40 60.00






Item	Qty.	Product				Unit	Extended
256	2	Finish Pull Finish 6-KMPC TFL Wood Grain and TF	L Solid Co	Root Parallel Luster Grey lors, 48"-65.9375" x 11.75" Modesty Panel	List : Sell :	\$321.00 \$128.40 Sell Discount %:	\$642.00 \$256.80 60.00
257	1	Finish Color 6-KMPC	54 .0 ~W NW2	54 inches none TFL Wood Grain Root (NW2)	List : Sell :	\$321.00 \$128.40 Sell Discount %:	\$321.00 \$128.40 60.00
258	9	Width plus Fraction Finish Color 6-KMPC TFL Wood Grain and TF	54 .0 ~W NW2 L Solid Co	54 inches none TFL Wood Grain Root (NW2) lors, 48"-65.9375" x 11.75" Modesty Panel	List : Sell :	\$321.00 \$128.40 Sell Discount %:	\$2,889.00 \$1,155.60 60.00
259	2	Width plus Fraction Finish Color 6-KMPD TFL Wood Grain and TF	54 .0 ~W NW2	54 inches none TFL Wood Grain Root (NW2) Iors, 66" - 84" x 11.75" Modesty Panel	List : Sell :	\$427.00 \$170.80 Sell Discount %;	\$854.00 \$341.60 60.00
260	2	Width plus Fraction Finish Color 6-MCT-60/30 60W 30D Rectangular V	66 .0 ~W NW2 Vorksurfac	66 inches none TFL Wood Grain Root (NW2)	List : Sell :	\$761.00 \$304.40 Sell Discount %:	\$1,522.00 \$608.80 60.00
		d First Office HPL Finishes PP Edge Edge Color	T ~HPL/S GRP EY GR2 G1 G1 A9F	TFL/HPL-PP Edge HPL Solid Color with 3mm PP Edge Grey (GRP) Square Grey (GR2) No Grommet No Grommet No Cutout	list.	\$7/4.00	\$7/4.00
261	1	6-MCT-60/30 60W 30D Rectangular V	Vorksurfac	re	List : Sell :	\$761.00 \$304.40 <i>Sell Discount %;</i>	\$761.00 \$304.40 60.00
S		Material orksurface and Edge Type d First Office HPL Finishes PP Edge Edge Color Grommet Grommet Color Power Cutout	T ~HPL/S GRP EY GR2 G1 G1 A9F	TFL/HPL-PP Edge HPL Solid Color with 3mm PP Edge Grey (GRP) Square Grey (GR2) No Grommet No Grommet No Cutout			






Item Qty.	Product				Unit	Extended
262 9	6-MCT-60/30			List : Sell :	\$761.00 \$304.40	\$6,849.00 \$2,739.60
	60W 30D Rectangular V	Vorksurfac	e	Scii.	Sell Discount %:	60.00
	Material orksurface and Edge Type d First Office HPL Finishes PP Edge Edge Color Grommet Grommet Color Power Cutout	T ~HPL/S GRP EY GR2 G1 G1 A9F	TFL/HPL-PP Edge HPL Solid Color with 3mm PP Edge Grey (GRP) Square Grey (GR2) No Grommet No Grommet No Cutout			
263 2	6-MCT-72/30			List : Sell :	\$830.00 \$332.00	\$1,660.00 \$664.00
	72W 30D Rectangular V	Vorksurfac	е		Sell Discount %:	60.00
	Material orksurface and Edge Type d First Office HPL Finishes PP Edge Edge Color Grommet Grommet Color Power Cutout 6-MCT-84/22	T ~HPL/S GRP EY GR2 G1 G1 A9F	TFL/HPL-PP Edge HPL Solid Color with 3mm PP Edge Grey (GRP) Square Grey (GR2) No Grommet No Grommet No Cutout	List:	\$829.00 \$221.40	\$829.00 \$221.40
	84W 22D Rectangular V	Vorksurfac	9	Sell :	\$331.60 <i>Sell Discount %:</i>	\$331.60 60.00
Standard	d First Office HPL Finishes PP Edge Edge Color	T ~HPL/S GRP EY GR2 G2 LK A9F	TFL/HPL-PP Edge HPL Solid Color with 3mm PP Edge Grey (GRP) Square Grey (GR2) Right Nickel No Cutout			
265 1	6-MCT-84/22	A 71	No Catout	List:	\$829.00	\$829.00
	84W 22D Rectangular V	Vorksurfac	е	Sell :	\$331.60 Sell Discount %:	\$331.60 60.00
Standard	d First Office HPL Finishes PP Edge Edge Color	T ~HPL/S GRP EY GR2 G4 LK	TFL/HPL-PP Edge HPL Solid Color with 3mm PP Edge Grey (GRP) Square Grey (GR2) Left Nickel			
266 1	6-MCT-84/22	A9F	No Cutout	List:	\$829.00	\$829.00
	84W 22D Rectangular V	Vorksurfac	o	Sell :	\$331.60 Sell Discount %:	\$331.60 60.00
	Material orksurface and Edge Type d First Office HPL Finishes PP Edge Edge Color Grommet Grommet Color Power Cutout	T ~HPL/S GRP EY GR2 G2 LK A9F	TFL/HPL-PP Edge HPL Solid Color with 3mm PP Edge Grey (GRP) Square Grey (GR2) Right Nickel No Cutout			



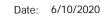


Item	Qty.	Product				Unit	Extended
267	2	6-MCT-84/22			List : Sell ;	\$829.00 \$331.60	\$1,658.00
		84W 22D Rectangular V	Vorksurfac	9	Sell :	\$331.60 Sell Discount %:	\$663.20 60.00
	andar	Material orksurface and Edge Type d First Office HPL Finishes PP Edge Edge Color Grommet Grommet Color Power Cutout	T ~HPL/S GRP EY GR2 G4 LK A9F	TFL/HPL-PP Edge HPL Solid Color with 3mm PP Edge Grey (GRP) Square Grey (GR2) Left Nickel No Cutout	List:	\$829.00	\$4,145.00
268	5	6-MCT-84/22 84W 22D Rectangular V	Vorksurfac	9	Sell:	\$331.60 <i>Sell Discount %:</i>	\$1,658.00 60.00
	andar	Material orksurface and Edge Type d First Office HPL Finishes PP Edge Edge Color Grommet Grommet Color Power Cutout	T ~HPL/S GRP EY GR2 G2 LK A9F	TFL/HPL-PP Edge HPL Solid Color with 3mm PP Edge Grey (GRP) Square Grey (GR2) Right Nickel No Cutout	10-1	4000.00	***
269	4	6-MCT-84/22 84W 22D Rectangular V	Vorksurfac	e	List : Sell :	\$829.00 \$331.60 <i>Sell Discount %:</i>	\$3,316.00 \$1,326.40 60.00
Sta		Material orksurface and Edge Type d First Office HPL Finishes PP Edge Edge Color Grommet Grommet Color Power Cutout	T ~HPL/S GRP EY GR2 G4 LK A9F	TFL/HPL-PP Edge HPL Solid Color with 3mm PP Edge Grey (GRP) Square Grey (GR2) Left Nickel No Cutout			
270	2	6-N1622RWA Right Wing Assembly for	or 22" Recta	angular Top	List : Sell :	\$420.00 \$168.00 <i>Sell Discount %:</i>	\$840.00 \$336.00 60.00
271	2	Material Finish, TFL Solid Colors 6-NW1622MPD1	T NW2	TFL Root (NW2)	List : Sell ;	\$992.00 \$396.80	\$1,984.00 \$793.60
		Worksurface Height Box Worksurfaces, 15.625"V	V x 21.875		<i>56,11</i>	Sell Discount %:	60.00
272	3	Chassis Finish Top Drawer Finish Bottom Drawer Finish Back Lock Pull Pull Finish 6-NW1622MPD1	T NW2 NW2 NW2 LXT LCK1 Parallel MSL	TFL Root (NW2) Root (NW2) Root (NW2) Finished Requires 1 Lock Core, Locking Parallel Luster Grey	List : Sell :	\$992.00 \$396.80 <i>Sell Discount %;</i>	\$2,976.00 \$1,190.40 60.00
		Worksurfaces, 15.625"V Material		Pedestal No Riser Support, Use with 22"D 'D x 27.875"H TFL		Sen Discount 70;	00.00
•							Page 37 of 52






Item	Qty.	Product		Unit	Extended
273	9	Chassis Finish NW2 Root (NW2) Top Drawer Finish NW2 Root (NW2) Bottom Drawer Finish NW2 Root (NW2) Back LXT Finished Lock LCK1 Requires 1 Lock Core, Locking Pull Parallel Pull Finish MSL Luster Grey 6-NW1622MPD1	List:	\$992.00	\$8,928.00
		Worksurface Height Box/Box/File Pedestal No Riser Support, Use with 22"D Worksurfaces, 15.625"W x 21.875"D x 27.875"H Material T TFL Chassis Finish NW2 Root (NW2) Top Drawer Finish NW2 Root (NW2) Bottom Drawer Finish NW2 Root (NW2) Back LXT Finished Lock LCK1 Requires 1 Lock Core, Locking Pull Parallel Pull Finish MSL Luster Grey	Sell :	\$396.80 Sell Discount %:	\$3,571.20 60.00
274	3	6-TFBLK Mounting block for use under top with worksurface straightner	List: Sell:	\$98.00 \$39.20 <i>Sell Discount %:</i>	\$294.00 \$117.60 60.00
275	9	6-TFBLK Mounting block for use under top with worksurface straightner	List : Sell :	\$98.00 \$39.20 <i>Sell Discount %;</i>	\$882.00 \$352.80 60.00
276	6	CP-1 4 x 4 Clamp Plate	List : Sell :	\$8.00 \$3.20 Sell Discount %:	\$48.00 \$19.20 60.00
277	9	CP-1 4 x 4 Clamp Plate	List : Sell :	\$8.00 \$3.20 <i>Sell Discount %:</i>	\$72.00 \$28.80 60.00
278	28	CP-1 4 x 4 Clamp Plate	List : Sell :	\$8.00 \$3.20 <i>Sell Discount %:</i>	\$224.00 \$89.60 60.00
279	2	DA16-1 Pencil Tray	List : Sell :	\$42.00 \$16.80 Sell Discount %:	\$84.00 \$33.60 60.00
280	3	DA16-1 Pencil Tray	List : Sell :	\$42.00 \$16.80 <i>Sell Discount %:</i>	\$126.00 \$50.40 60.00
281	9	DA16-1 Pencil Tray	List : Sell :	\$42.00 \$16.80 <i>Sell Discount %:</i>	\$378.00 \$151.20 60.00
282	2	FT2196 1-Piece Tackboard Use with 84"W Wallmount Organizers	List : Sell :	\$470.00 \$188.00 Sell Discount %:	\$940.00 \$376.00 60.00
	Gra	ide, Fabric for Tackboards GRADE 1 Grade 1 Material Grade 1 Material OFST OFS Terra			






Item	Qty.	Product		Unit	Extended
283	3	OFS TERRA 3100342 Sapphire FT2196	List: Sell:	\$470.00 \$188.00	\$1,410.00 \$564.00
		1-Piece Tackboard Use with 84"W Wallmount Organizers		Sell Discount %:	60.00
	Gra	de, Fabric for Tackboards GRADE 1 Grade 1 Material Grade 1 Material OFST OFS Terra OFS TERRA 3100342 Sapphire			
284	9	FT2196	List: Sell:	\$470.00 \$188.00	\$4,230.00 \$1,692.00
		1-Piece Tackboard Use with 84"W Wallmount Organizers		Sell Discount %:	60.00
	Gra	de, Fabric for Tackboards GRADE 1 Grade 1 Material Grade 1 Material OFST OFS Terra OFS TERRA 3100342 Sapphire			
285	1	LOCK-SET-1	List: Sell:	\$0.00 \$0.00	\$0.00 \$0.00
		Set of 1 lock and key.		Sell Discount %:	60.00
		Finish NICKEL Nickel Key Type CONSECUTIVE Consecutive Starting Key #, Nickel 118 118 Standard # of Lock sets 2 2			
286	1	LOCK-SET-4	List: Sell:	\$0.00 \$0.00	\$0.00 \$0.00
		Set of 4 locks and keys. (pack of 4)		Sell Discount %:	60.00
		Finish NICKEL Nickel Key Type CONSECUTIVE Consecutive Starting Key #, Nickel 155 155 Standard # of Lock sets 2 2	l tol	40.00	40.00
287	1	LOCK-SET-5	List : Sell :	\$0.00 \$0.00	\$0.00 \$0.00
		Set of 5 locks and keys. (pack of 5)		Sell Discount %:	60.00
288	1	Finish NICKEL Nickel Key Type CONSECUTIVE Consecutive Starting Key #, Nickel 117 117 Standard # of Lock sets 3 3 LOCK-SET-5	List:	\$0.00	\$0.00
		Set of 5 locks and keys. (pack of 5)	Sell :	\$0.00 Sell Discount %:	\$0.00 60.00
		Finish NICKEL Nickel Key Type CONSECUTIVE Consecutive Starting Key #, Black 118 118 Standard # of Lock sets 9 9			
289	2	PS-62W	List : Sell :	\$347.00 \$138.80	\$694.00 \$277.60
		5.5x3.25x6.5 White Clamp-on Power Supply, (2) 15 amp outlets (2) USB charging ports		Sell Discount %:	60.00
290	3	PS-62W	List : Sell :	\$347.00 \$138.80	\$1,041.00 \$416.40
		5.5x3.25x6.5 White Clamp-on Power Supply, (2) 15 amp outlets (2) USB charging ports		Sell Discount %:	60.00
291	9	PS-62W	List: Sell:	\$347.00 \$138.80	\$3,123.00 \$1,249.20






Item	Qty.	Product		Unit	Extended
		5.5x3.25x6.5 White Clamp-on Power Supply, (2) 15 amp outlets (2) USB charging		Sell Discount %:	60.00
292	4	ports SPTR48	List :	\$45.00	\$180.00
		Worksurface Straightener, for unsupported Worksurface width 48 " to 54"	Sell :	\$18.00 Sell Discount %:	\$72.00 60.00
293	2	SPTR54	List:	\$50.00	\$100.00
		Worksurface Straightener, for unsupported Worksurface width 55 " to 60"	Sell :	\$20.00 Sell Discount %:	\$40.00 60.00
294	18	SPTR54	List:	\$50.00	\$900.00
		Worksurface Straightener, for unsupported Worksurface width 55 " to 60"	Sell :	\$20.00 Sell Discount %;	\$360.00 60.00
295	3	SPTR60	List:	\$60.00	\$180.00
		Worksurface Straightener, for unsupported Worksurface width 61 " to 66"	Sell ;	\$24.00 Sell Discount %;	\$72.00 60.00
296	9	SPTR60	List:	\$60.00	\$540.00
		Worksurface Straightener, for unsupported Worksurface width 61 " to 66"	Sell :	\$24.00 Sell Discount %;	\$216.00 60.00
297	2	SPTR66	List:	\$63.00 \$35.30	\$126.00
		Worksurface Straightener, for unsupported Worksurface width 67" to 78"	Sell :	\$25.20 Sell Discount %:	\$50.40 60.00
298	4	SPTR66	List:	\$63.00	\$252.00
		Worksurface Straightener, for unsupported Worksurface width 67" to 78"	Sell :	\$25.20 Sell Discount %:	\$100.80 60.00
299	2	TL-29	List:	\$239.00	\$478.00
		Task Light - LED Energy Efficient, touch & hold dimming, 90 degree light angle adjustment	Sell :	\$95.60 Sell Discount %:	\$191.20 60.00
300	3	TL-29	List: Sell:	\$239.00	\$717.00
		Task Light - LED Energy Efficient, touch & hold dimming, 90 degree light angle adjustment	Sell :	\$95.60 Sell Discount %:	\$286.80 60.00
301	9	TL-29	List:	\$239.00	\$2,151.00
		Task Light - LED Energy Efficient, touch & hold dimming, 90 degree light angle adjustment	Sell :	\$95.60 Sell Discount %;	\$860.40 60.00
302	2	WALBKT-1	List : Sell :	\$94.00 \$37.60	\$188.00 \$75.20
		Wallmount Bracket for 22"D Top	Sai .	Sell Discount %;	60.00
303	10	WALBKT-1	List: Sell:	\$94.00 \$37.60	\$940.00 \$376.00
		Wallmount Bracket for 22"D Top	JCII .	Sell Discount %;	60.00
304	2	WM2-36	List: Sell:	\$38.00 \$15.20	\$76.00 \$20.40
		36" wire manager	SCII.	Sell Discount %:	\$30.40 60.00






Item	Qty	. Product				Unit	Extended
305	3	WM2-36			List :	\$38.00	\$114.00
		36" wire manager			Sell :	\$15.20 Sell Discount %:	\$45.60 60.00
306	9	WM2-36			List : Sell :	\$38.00 \$15.20	\$342.00 \$136.80
		36" wire manager			26,77	Sell Discount %;	60.00
				S	Subtotal:	List : Sell :	\$124,483.00 \$49,793.20
Alias	s 1:	WS-6A					
307	1	6-1619MP8			List :	\$895.00	\$895.00
		Mobile Pedestal, Box/F	ile, Unfinish	ned top, 15.625"W x 19.25"D x 20.4375"H	Sell :	\$358.00 Sell Discount %:	\$358.00 60.00
308	1	Material Chassis Finish Top Drawer Finish Bottom Drawer Finish Lock Pull Pull Finish 6-1619SC2	T NW2 NW2 NW2 LCK1 Parallel MSL	TFL Root (NW2) Root (NW2) Root (NW2) Requires 1 Lock Core, Locking Parallel Luster Grey	List:	\$387.00	\$387.00
		Seat Cushion for Mobile	e Peds MP4	, MP6, & MP8, 15.625"W x 19.25"C x 1.5"H	<i>Sell :</i> H	\$154.80 Sell Discount %:	\$154.80 60.00
309	1	Grade, Cushions Grade 6 Material Maharam Conduit 6-3072SC5	GRADE 6 MACD 3078967	Grade 6 Material Maharam Conduit Canal 008	List : Sell :	\$2,973.00 \$1,189.20	\$2,973.00 \$1,189.20
		Storage Tower Double	Doors/File/	File- 30" x 21.875" x 72"	<i>SG</i> (.	Sell Discount %:	60.00
		Material Chassis Finish Drawer Finish Door Finish Door Finish Lock Pull Pull Finish	T NW2 NW2 ~TFL NW2 LCK1 Parallel MSL	TFL Root (NW2) Root (NW2) TFL Door(s) Root (NW2) Requires 1 Lock Core, Locking Parallel Luster Grey			
310	1	6-30HBA2	IVISE	Editor Grey	List :	\$513.00	\$513.00
		H Leg Support for 30"D) Worksurfa	nces (set of 2)	Sell :	\$205.20 Sell Discount %:	\$205.20 60.00
311	1	Base Color 6-8419HDW4	GRPH	Graphite	List : Sell :	\$1,595.00 \$638.00	\$1,595.00 \$638.00
		84" x 18.5" Organizer v	vith Doors		SG/ .	Sell Discount %;	60.00
		Material Organizer Finish Door Finish Door Finish	T NW2 ~SW NW2	TFL Root (NW2) TFL Wood Grain Root (NW2)			
312	1	6-KMPD	LCK2	Requires 2 Lock Cores, Locking	List : Sell :	\$427.00 \$170.80	\$427.00 \$170.80






Item	Qty	. Product				Unit	Extended
		TFL Wood Grain and TF	L Solid Col	ors, 66" - 84" x 11.75" Modesty Panel		Sell Discount %;	60.00
313	1	Width plus Fraction Finish Color 6-MCT-72/30 72W 30D Rectangular V	66 .0 ~W NW2 Vorksurfac	66 inches none TFL Wood Grain Root (NW2)	List : Sell :	\$830.00 \$332.00 Sell Discount %:	\$830.00 \$332.00 60.00
314		Material forksurface and Edge Type d First Office HPL Finishes PP Edge Edge Color Grommet Grommet Color Power Cutout 6-MCT-84/22	T ~HPL/S GRP EY GR2 G1 G1 A9F	TFL/HPL-PP Edge HPL Solid Color with 3mm PP Edge Grey (GRP) Square Grey (GR2) No Grommet No Grommet No Cutout	List :	\$829.00	\$829.00
		84W 22D Rectangular V	Vorksurfac	e	Sell :	\$331.60 <i>Sell Discount %:</i>	\$331.60 60.00
	Standar	Material Vorksurface and Edge Type Id First Office HPL Finishes PP Edge Edge Color Grommet Grommet Color Power Cutout	T ~HPL/S GRP EY GR2 G4 LK A9F	TFL/HPL-PP Edge HPL Solid Color with 3mm PP Edge Grey (GRP) Square Grey (GR2) Left Nickel No Cutout	lich.	¢420.00	¢420.00
315	1	6-N1622LWA			List : Sell :	\$420.00 \$168.00	\$420.00 \$168.00
316	1	Left Wing Assembly for Material Finish, TFL Solid Colors 6-NW1622MPD1	22" Rectai T NW2	ngular Top TFL Root (NW2)	List: Sell:	\$992.00 \$396.80	\$992.00 \$396.80
		Worksurface Height Bo: Worksurfaces, 15.625"\ Material Chassis Finish Top Drawer Finish Bottom Drawer Finish Back Lock Pull Pull Finish		Pedestal No Riser Support, Use with 22"D "D x 27.875"H TFL Root (NW2) Root (NW2) Root (NW2) Finished Requires 1 Lock Core, Locking Parallel Luster Grey	53,7	Sell Discount %:	60.00
317	2	CP-1	IVISE	Luster Grey	List:	\$8.00	\$16.00
		4 x 4 Clamp Plate			Sell :	\$3.20 Sell Discount %;	\$6.40 60.00
318	1	DA16-1 Pencil Tray			List : Sell :	\$42.00 \$16.80 <i>Sell Discount %:</i>	\$42.00 \$16.80 60.00
319	1	FT2196			List : Sell :	\$470.00 \$188.00	\$470.00 \$188.00





Item	Qty	Product		Unit	Extended
		1-Piece Tackboard Use with 84"W Wallmount Organizers		Sell Discount %:	60.00
220		ade, Fabric for Tackboards GRADE 1 Grade 1 Material Grade 1 Material OFST OFS Terra OFS TERRA 3100342 Sapphire	List:	\$0.00	\$0.00
320	1	LOCK-SET-1 Set of 1 lock and key.	Sell:	\$0.00 \$0.00 Sell Discount %:	\$0.00 \$0.00 60.00
321	1	Finish NICKEL Nickel Key Type ALIKE Alike Starting Key #, Nickel 118 118 Standard # of Lock sets 1 1 LOCK-SET-5	List:	\$0.00	\$0.00
		Set of 5 locks and keys. (pack of 5)	Sell :	\$0.00 Sell Discount %:	\$0.00 60.00
222	1	Finish NICKEL Nickel Key Type ALIKE Alike Starting Key #, Black 118 118 Standard # of Lock sets 1 1	licte	\$247.00	\$247.00
322	1	PS-62W 5.5x3.25x6.5 White Clamp-on Power Supply, (2) 15 amp outlets (2) USB charging	List : Sell :	\$347.00 \$138.80 <i>Sell Discount %:</i>	\$347.00 \$138.80 60.00
323	1	ports SPTR60	List: Sell:	\$60.00 \$24.00	\$60.00 \$24.00
		Worksurface Straightener, for unsupported Worksurface width 61 " to 66"		Sell Discount %:	60.00
324	2	SPTR66 Worksurface Straightener, for unsupported Worksurface width 67" to 78"	List : Sell :	\$63.00 \$25.20 <i>Sell Discount %:</i>	\$126.00 \$50.40 60.00
325	1	TL-29 Task Light - LED Energy Efficient, touch & hold dimming, 90 degree light angle	List : Sell :	\$239.00 \$95.60 <i>Sell Discount %:</i>	\$239.00 \$95.60 60.00
326	1	adjustment WALBKT-1	List : Sell :	\$94.00 \$37.60	\$94.00 \$37.60
		Wallmount Bracket for 22"D Top		Sell Discount %;	60.00
327	1	WM2-36	List : Sell ;	\$38.00 \$15.20	\$38.00 \$15.20
		36" wire manager		Sell Discount %;	60.00
		Subt	otal:	List : Sell :	\$11,293.00 \$4,517.20
Alias 328		WS-8 6-1619MP8 Mobile Pedestal, Poy/File, Unfinished top, 15, 625"W v 10, 25"D v 20, 4275"H	List : Sell :	\$895.00 \$358.00 <i>Sell Discount %:</i>	\$1,790.00 \$716.00 60.00
		Mobile Pedestal, Box/File, Unfinished top, 15.625"W x 19.25"D x 20.4375"H		Sen Discourit %;	00.00
		T TFL Chassis Finish NW2 Root (NW2) Top Drawer Finish NW2 Root (NW2) Bottom Drawer Finish NW2 Root (NW2)			

189





Item	Qty.	Product				Unit	Extended
329	2	Lock Pull Pull Finish 6-1619SC2	LCK1 Parallel MSL	Requires 1 Lock Core, Locking Parallel Luster Grey	List:	\$387.00	\$774.00
	_		e Peds MP4	MP6, & MP8, 15.625"W x 19.25"C x 1.5"H	Sell :	\$154.80 Sell Discount %:	\$309.60 60.00
330	1	Grade, Cushions Grade 6 Material Maharam Conduit 6-22HBA2	GRADE 6 MACD 3078967	Grade 6 Material Maharam Conduit Canal 008	List : Sell ;	\$381.00 \$152.40	\$381.00 \$152.40
		H Leg Support for 22"D Worksurface (set of 2)		SGI.	Sell Discount %:	60.00	
331	2	6-7819HDW4	GRPH	Graphite	List : Sell ;	\$1,473.00 \$589.20	\$2,946.00 \$1,178.40
		78" x 18.5" Organizer w	ith Doors		Sui .	Sell Discount %:	60.00
		Material Chassis Finish Door Finish Door Finish Lock	T NW2 ~SW NW2 LCK2	TFL Root (NW2) TFL Wood Grain Root (NW2) Requires 2 Lock Cores, Locking			
332	2	6-MCT-60/30	LUKZ	requires 2 Lock cores, Locking	List : Sell :	\$843.00 \$337.20	\$1,686.00 \$674.40
		60W 30D Rectangular V	Vorksurface	3	SGI .	Sell Discount %:	60.00
S	itandaro	d First Office HPL Finishes PP Edge Edge Color	T ~HPL/S GRP EY GR2 G3 LK	TFL/HPL-PP Edge HPL Solid Color with 3mm PP Edge Grey (GRP) Square Grey (GR2) Center Nickel			
333	1	6-MCT-78/22	A9F	No Cutout	List:	\$780.00	\$780.00
		78W 22D Rectangular V	Vorksurface		Sell :	\$312.00 Sell Discount %:	\$312.00 60.00
S	tandard	d First Office HPL Finishes PP Edge Edge Color	T ~HPL/S GRP EY GR2 G2 LK	TFL/HPL-PP Edge HPL Solid Color with 3mm PP Edge Grey (GRP) Square Grey (GR2) Right Nickel			
334	1	6-MCT-78/22	A9F	No Cutout	List :	\$780.00	\$780.00
551		78W 22D Rectangular V	Vorksurface		Sell :	\$312.00 Sell Discount %:	\$312.00 60.00
S	itandard	d First Office HPL Finishes PP Edge Edge Color	T ~HPL/S GRP EY GR2 G4 LK	TFL/HPL-PP Edge HPL Solid Color with 3mm PP Edge Grey (GRP) Square Grey (GR2) Left Nickel			






Item	Qty.	Product			Unit	Extended
335	2	A9F 6-NW1622MPD3	No Cutout	List: Sell:	\$999.00	\$1,998.00
		Worksurfaces, 15.625"W x 21.87		Sell :	\$399.60 Sell Discount %:	\$799.20 60.00
		Chassis Finish NW2 Top Drawer Finish NW2 Bottom Drawer Finish NW2 Back LXT Lock LCK1 Pull Parallel Pull Finish MSL	TFL Root (NW2) Root (NW2) Root (NW2) Finished Requires 1 Lock Core, Locking Parallel Luster Grey			
336	2	6-NW1630MPD1	20010. 0.0,	List: Sell:	\$1,165.00 \$466.00	\$2,330.00 \$932.00
		Worksurface Height Box/Box/File Worksurfaces, 15.625"W x 29.87 T	TFL	Sall.	Sell Discount %:	60.00
		Chassis Finish NW2 Top Drawer Finish NW2 Bottom Drawer Finish NW2 Back LXT Lock LCK1 Pull Parallel	Root (NW2) Root (NW2) Root (NW2) Finished Requires 1 Lock Core, Locking Parallel			
337	6	Pull Finish MSL CP-1	Luster Grey	List:	\$8.00	\$48.00
		4 x 4 Clamp Plate		Sell :	\$3.20 Sell Discount %:	\$19.20 60.00
338	2	DA16-1		List : Sell :	\$42.00 \$16.80 Sell Discount %:	\$84.00 \$33.60 60.00
		Pencil Tray			Sen Discount 70.	00.00
339	2	FT2197 1 Dioce Tackboard Use with 78"V	/ Wallmount Organizors	List: Sell:	\$384.00 \$153.60 <i>Sell Discount %:</i>	\$768.00 \$307.20 60.00
		1-Piece Tackboard Use with 78"V	walimount Organizers		Sen Discount 70.	00.00
	Gra	de, Fabric for Tackboards GRADE 1 Grade 1 Material OFST OFS TERRA 3100342	Grade 1 Material OFS Terra Sapphire			
340	1	LOCK-SET-5	Cappillio	List: Sell:	\$0.00 \$0.00	\$0.00 \$0.00
		Set of 5 locks and keys. (pack of	5)	Scii .	Sell Discount %:	60.00
		Finish NICKEL Key Type CONSECUTI Starting Key # , Nickel 106	106 Standard			
341	2	# of Lock sets 2 PS-62W	2	List:	\$347.00	\$694.00
		5.5x3.25x6.5 White Clamp-on Poports	wer Supply, (2) 15 amp outlets (2) USB charging	Sell :	\$138.80 Sell Discount %:	\$277.60 60.00
342	2	SPTR54		List: Sell:	\$50.00 \$20.00	\$100.00 \$40.00
		Worksurface Straightener, for un	supported Worksurface width 55 " to 60"	sui.	Sell Discount %;	60.00
343	2	TL-29		List: Sell:	\$239.00 \$95.60	\$478.00 \$191.20






Item	Qty.	Product				Unit	Extended
		Task Light - LED Energ	y Efficient,	touch & hold dimming, 90 degree light angle		Sell Discount %:	60.00
344	2	adjustment WALBKT-1			List:	\$94.00	\$188.00
•	_	Wallmount Bracket for	22"D Ton		Sell :	\$37.60 Sell Discount %:	\$75.20 60.00
		Wallingult Bracket for	22 D 10p				
345	4	WM2-36			List : Sell :	\$38.00 \$15.20	\$152.00 \$60.80
		36" wire manager				Sell Discount %:	60.00
				Sub	total:	List : Sell :	\$15,977.00 \$6,390.80
Alias	s 1:	WS-9				Sen .	\$0,390.00
346	2	6-1619MP8			List : Sell :	\$895.00 \$358.00	\$1,790.00 \$716.00
		Mobile Pedestal, Box/F	ile, Unfinish	<i>50,,</i> .	Sell Discount %:	60.00	
			T	TFL			
		Chassis Finish Top Drawer Finish	NW2 NW2	Root (NW2) Root (NW2)			
		Bottom Drawer Finish Lock	NW2 LCK1	Root (NW2) Reguires 1 Lock Core, Locking			
		Pull	Parallel	Parallel			
347	8	Pull Finish 6-1619MP8	MSL	Luster Grey	List:	\$895.00	\$7,160.00
		Mobile Pedestal, Box/F	ile, Unfinish	ned top, 15.625"W x 19.25"D x 20.4375"H	Sell :	\$358.00 <i>Sell Discount %:</i>	\$2,864.00 60.00
		Material	Т	TFL			
		Chassis Finish	NW2	Root (NW2)			
		Top Drawer Finish Bottom Drawer Finish	NW2 NW2	Root (NW2) Root (NW2)			
		Lock Pull	LCK1 Parallel	Requires 1 Lock Core, Locking Parallel			
348	2	Pull Finish 6-1619SC2	MSL	Luster Grey	List :	\$387.00	\$774.00
340	2		D MD4	MD(0 MD0 45 (05 M) 40 05 M 4 5 M 1	Sell:	\$154.80	\$309.60
		Seat Cushion for Mobile	e Peas MP4	, MP6, & MP8, 15.625"W x 19.25"C x 1.5"H		Sell Discount %;	60.00
		Grade, Cushions Grade 6 Material	GRADE 6 MACD	Grade 6 Material Maharam Conduit			
0.40	0	Maharam Conduit	3078967	Canal 008	l inte	\$387.00	¢2.007.00
349	8	6-1619SC2			List : Sell :	\$154.80	\$3,096.00 \$1,238.40
		Seat Cushion for Mobile	e Peds MP4	, MP6, & MP8, 15.625"W x 19.25"C x 1.5"H		Sell Discount %:	60.00
		Grade, Cushions Grade 6 Material	GRADE 6	Grade 6 Material			
		Maharam Conduit	MACD 3078967	Maharam Conduit Canal 008			
350	2	6-3072SC5			List : Sell :	\$2,973.00 \$1,189.20	\$5,946.00 \$2,378.40
		Storage Tower Double	Doors/File/	File- 30" x 21.875" x 72"		Sell Discount %:	60.00
		Observato Ethal I	T	TFL			
		Chassis Finish Drawer Finish	NW2 NW2	Root (NW2) Root (NW2)			
		Door Finish	~TFL	TFL Door(s)			

192






Item	Qty.	Product				Unit	Extended
351	8	Door Finish Lock Pull Pull Finish 6-3072SC5	NW2 LCK1 Parallel MSL	Root (NW2) Requires 1 Lock Core, Locking Parallel Luster Grey	Úst:	\$2,973.00	\$23,784.00
331	0		Doors/File	/File- 30" x 21.875" x 72"	Sell :	\$1,189.20 Sell Discount %:	\$9,513.60 60.00
		•				Sen Discourie 70,	00.00
		Material Chassis Finish Drawer Finish Door Finish Lock Pull Pull Finish	T NW2 NW2 ~TFL NW2 LCK1 Parallel MSL	TFL Root (NW2) Root (NW2) TFL Door(s) Root (NW2) Requires 1 Lock Core, Locking Parallel Luster Grey			
352	1	6-30HBA2			List : Sell :	\$513.00 \$205.20	\$513.00 \$205.20
		H Leg Support for 30"D	Worksurfa	aces (set of 2)		Sell Discount %:	60.00
353	4	Base Color 6-30HBA2	GRPH	Graphite	List: Sell;	\$513.00 \$205.20	\$2,052.00 \$820.80
		H Leg Support for 30"D	Worksurfa	aces (set of 2)		Sell Discount %;	60.00
354	2	Base Color 6-8419HDW4	GRPH	Graphite	List : Sell :	\$1,595.00 \$638.00	\$3,190.00 \$1,276.00
		84" x 18.5" Organizer v	vith Doors		<i>Sc.</i> , .	Sell Discount %:	60.00
		Organizer Finish Door Finish	T NW2 ~SW NW2	TFL Root (NW2) TFL Wood Grain Root (NW2)			
355	8	Lock 6-8419HDW4	LCK2	Requires 2 Lock Cores, Locking	List:	\$1,595.00	\$12,760.00
		84" x 18.5" Organizer v	vith Doors		Sell :	\$638.00 Sell Discount %:	\$5,104.00 60.00
		Material Organizer Finish Door Finish Door Finish Lock	T NW2 ~SW NW2 LCK2	TFL Root (NW2) TFL Wood Grain Root (NW2) Requires 2 Lock Cores, Locking			
356	8	6-961083	LONZ	requires 2 Eock cores, Eocking	List : Sell ;	\$799.00 \$319.60	\$6,392.00 \$2,556.80
		lock. OCD	RAWER 12	"W X 14"D X 4"H. Special feature: size, series,	SC# !	Sell Discount %;	60.00
		Finish Pull		Root Parallel			
357	2	Finish 6-964091		Luster Grey	List : Sell :	\$1,814.00 \$725.60	\$3,628.00 \$1,451.20
				G 24"W X 21.875"D X 72"H. Special depth. Three adjustable and two stationary ROOT	sai,	\$725.60 Sell Discount %:	\$1,451.20 60.00
358	7	6-964091			List : Sell :	\$1,814.00 \$725.60	\$12,698.00 \$5,079.20






Item	Qty.	Product				Unit	Extended
			kcase, 3 a	ndjustable shelf, 2 stationary shelf		Sell Discount %:	60.00
		T\	/ BookChas	sis Material			
			T NW2 NW2	TFL Root (NW2) Root (NW2)			
359	1	6-KMPC			List : Sell :	\$321.00 \$128.40	\$321.00 \$128.40
		TFL Wood Grain and TF	L Solid Co	lors, 48"-65.9375" x 11.75" Modesty Panel	56,, 7	Sell Discount %:	60.00
		Width plus Fraction	54 .0	54 inches none			
		Finish Color	~W NW2	TFL Wood Grain			
360	2	6-KMPD	INVVZ	Root (NW2)	List:	\$427.00	\$854.00
		TFL Wood Grain and TF	L Solid Co	lors, 66" - 84" x 11.75" Modesty Panel	Sell :	\$170.80 <i>Sell Discount %:</i>	\$341.60 60.00
				•			
			66 .0	66 inches none			
		Finish Color	~W NW2	TFL Wood Grain			
361	7	6-KMPD	INVVZ	Root (NW2)	List:	\$427.00	\$2,989.00
		TFL Wood Grain and TF	L Solid Co	lors, 66" - 84" x 11.75" Modesty Panel	Sell :	\$170.80 <i>Sell Discount %:</i>	\$1,195.60 60.00
				•			
		Width plus Fraction	66 .0	66 inches none			
		Finish Color	~W NW2	TFL Wood Grain Root (NW2)			
362	1	6-MCT-60/30	INVVZ	Noot (NW2)	List:	\$761.00	\$761.00
		60W 30D Rectangular W	/orksurfac	re	Sell :	\$304.40 <i>Sell Discount %:</i>	\$304.40 60.00
			_	TT: (10) 20 T .			
	W	Material orksurface and Edge Type	T ~HPL/S	TFL/HPL-PP Edge HPL Solid Color with 3mm PP Edge			
S	Standar	d First Office HPL Finishes PP Edge	GRP EY	Grey (GRP) Square			
		Edge Color	GR2	Grey (GR2)			
		Grommet Grommet Color	G1 G1	No Grommet No Grommet			
363	2	Power Cutout 6-MCT-72/30	A9F	No Cutout	List:	\$830.00	\$1,660.00
303	2				Sell :	\$332.00	\$664.00
		72W 30D Rectangular W	orksurfac	re		Sell Discount %:	60.00
			T ~HPL/S	TFL/HPL-PP Edge			
S	Standar	d First Office HPL Finishes	~HPL/S GRP	HPL Solid Color with 3mm PP Edge Grey (GRP)			
		PP Edge Edge Color	EY GR2	Square Grey (GR2)			
		Euge color	G1	No Grommet			
			G1 A9F	No Grommet No Cutout			
364	7	6-MCT-72/30			List : Sell :	\$830.00 \$332.00	\$5,810.00 \$2,324.00
		72W 30D Rectangular W	orksurfac	re		Sell Discount %:	60.00
		Material	Т	TFL/HPL-PP Edge			






Standard First Office HPL Finishes PF Edge FY Square Finishes Fy Edge FY Square Fy Edge FY Fy Edge	Item Qty.	Product				Unit	Extended
Standard First Office HPL Finishes First Office HPL	Standard	First Office HPL Finishes PP Edge Edge Color Grommet Grommet Color Power Cutout	GRP EY GR2 G1 G1	Grey (GRP) Square Grey (GR2) No Grommet No Grommet	lict	\$220.00	\$1,459,00
Standard First Office HPL Finishes PP Edge Finish office HPL Finishes Finish office HPL Finish office HPL Finish Finish office HPL Finis			Vorkourfoo			\$331.60	\$663.20
Standard First Office HPL Finishes PF Edge Edge Color Edge Col	,	84W 22D Rectangular V	VOIKSUITAC			Sen Discount 70.	00.00
Sell	Standard	PP Edge	~HPL/S GRP EY GR2 G4 LK	HPL Solid Color with 3mm PP Edge Grey (GRP) Square Grey (GR2) Left Nickel			
Material T	366 4	6-MCT-84/22					\$3,316.00 \$1,326.40
Worksurface and Edge Type		84W 22D Rectangular V	Vorksurfac	е		Sell Discount %:	60.00
Sell : \$331.60 \$1,326.40		ksurface and Edge Type First Office HPL Finishes PP Edge Edge Color Grommet Grommet Color	~HPL/S GRP EY GR2 G2 LK	HPL Solid Color with 3mm PP Edge Grey (GRP) Square Grey (GR2) Right Nickel			
Worksurface and Edge Type			Vorksurfac	е		\$331.60	\$3,316.00 \$1,326.40 60.00
2 6-N1622LWA List: \$420.00 \$840.00 \$336.00 \$		ksurface and Edge Type First Office HPL Finishes PP Edge Edge Color Grommet	~HPL/S GRP EY GR2 G4	HPL Solid Color with 3mm PP Edge Grey (GRP) Square Grey (GR2) Left			
Left Wing Assembly for 22" Rectangular Top T TFL Finish, TFL Solid Colors NW2 Root (NW2) 369 4 6-N1622LWA Left Wing Assembly for 22" Rectangular Top Material T TFL Finish, TFL Solid Colors NW2 Root (NW2) 370 4 6-N1622RWA List: \$420.00 \$1,680.00 Sell Discount %: 60.00 List: \$420.00 \$1,680.00 Sell Discount %: 560.00 List: \$420.00 \$1,680.00 Sell Discount %: 560.00	368 2		A9F	No Cutout		\$420.00	\$840.00
Finish, TFL Solid Colors NW2 Root (NW2) 369		Left Wing Assembly for	22" Rectai	ngular Top	Sell :		\$336.00 60.00
Left Wing Assembly for 22" Rectangular Top Material T TFL Finish, TFL Solid Colors NW2 Root (NW2) 370 4 6-N1622RWA List: \$420.00 \$1,680.00 \$672.00 \$10.00 \$1.00	369 4				List : Sall •		\$1,680.00 \$672.00
Finish, TFL Solid Colors NW2 Root (NW2) 370 4 6-N1622RWA List: \$420.00 \$1,680.00 \$672.00 \$1.680.00 \$672.00 \$1.680.00 \$672.00 \$1.680.00 \$672.00 \$1.680.00 \$672.00 \$1.680.00 \$672.00 \$1.680.00 \$672.00 \$1.680.00 \$672.00 \$1.680.00 \$672.00 \$1.680.00 \$672.00 \$1.680.00 \$672.00 \$1.680.00 \$672.00 \$1.680.00 \$672.00 \$1.680.00 \$672.00 \$1.680.00 \$672.00 \$1.680.00 \$672.00 \$1.680.00 \$1.68		Left Wing Assembly for	22" Rectai	ngular Top	<i>.</i>		
	370 4	Finish, TFL Solid Colors					\$1,680.00 \$672.00
		Right Wing Assembly fo	or 22" Rect	angular Top	SGII .		





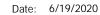
Item	Qty.	Product		Unit	Extended
371	2	Material T TFL Finish, TFL Solid Colors NW2 Root (NW2) 6-NW1622MPD1	List :	\$992.00	\$1,984.00
		Worksurface Height Box/Box/File Pedestal No Riser Support, Use with 22 Worksurfaces, 15.625"W x 21.875"D x 27.875"H T TFL	<i>Sell :</i> 2"D	\$396.80 Sell Discount %;	\$793.60 60.00
372	8	Chassis Finish NW2 Root (NW2) Top Drawer Finish NW2 Root (NW2) Bottom Drawer Finish NW2 Root (NW2) Back LXT Finished Lock LCK1 Requires 1 Lock Core, Locking Pull Parallel Parallel Pull Finish MSL Luster Grey 6-NW1622MPD1	List :	\$992.00	\$7,936.00
0,2	J	Worksurface Height Box/Box/File Pedestal No Riser Support, Use with 22 Worksurfaces, 15.625"W x 21.875"D x 27.875"H Material T TFL	<i>Sell :</i> 2"D	\$396.80 Sell Discount %:	\$3,174.40 60.00
		Chassis Finish NW2 Root (NW2) Top Drawer Finish NW2 Root (NW2) Bottom Drawer Finish NW2 Root (NW2) Back LXT Finished Lock LCK1 Requires 1 Lock Core, Locking Pull Parallel Parallel Pull Finish MSL Luster Grey			
373	8	6-TFBLK	List : Sell :	\$98.00 \$39.20	\$784.00 \$313.60
		Mounting block for use under top with worksurface straightner	Sc _{ii} .	Sell Discount %:	60.00
374	6	CP-1 4 x 4 Clamp Plate	List : Sell :	\$8.00 \$3.20 <i>Sell Discount %;</i>	\$48.00 \$19.20 60.00
375	24	CP-1 4 x 4 Clamp Plate	List : Sell :	\$8.00 \$3.20 <i>Sell Discount %;</i>	\$192.00 \$76.80 60.00
376	2	DA16-1 Pencil Tray	List : Sell :	\$42.00 \$16.80 Sell Discount %;	\$84.00 \$33.60 60.00
377	8	DA16-1	List :	\$42.00	\$336.00
		Pencil Tray	Sell :	\$16.80 Sell Discount %;	\$134.40 60.00
378	2	FT2196	List : Sell :	\$470.00 \$188.00	\$940.00 \$376.00
		1-Piece Tackboard Use with 84"W Wallmount Organizers	Sai.	Sell Discount %:	60.00
	Gra	ade, Fabric for Tackboards GRADE 1 Grade 1 Material Grade 1 Material OFST OFS Terra OFS TERRA 3100342 Sapphire			
379	8	FT2196	List : Sell :	\$470.00 \$188.00	\$3,760.00 \$1,504.00
		1-Piece Tackboard Use with 84"W Wallmount Organizers		Sell Discount %:	60.00
	Gra	de, Fabric for Tackboards GRADE 1 Grade 1 Material			





Item	Qty.	Product		Unit	Extended
		Grade 1 Material OFST OFS Terra OFS TERRA 3100342 Sapphire			
380	1	LOCK-SET-1	List: Sell:	\$0.00 \$0.00	\$0.00
		Set of 1 lock and key.	Sell :	Sell Discount %:	\$0.00 60.00
		Finish NICKEL Nickel Key Type CONSECUTIVE Consecutive Starting Key #, Black 100 100 Standard # of Lock sets 8 8			
381	1	LOCK-SET-5	List : Sell :	\$0.00 \$0.00	\$0.00 \$0.00
		Set of 5 locks and keys. (pack of 5)		Sell Discount %:	60.00
382	1	Finish NICKEL Nickel Key Type CONSECUTIVE Consecutive Starting Key #, Nickel 101 101 Standard # of Lock sets 2 2 LOCK-SET-5	List:	\$0.00	\$0.00
		Set of 5 locks and keys. (pack of 5)	Sell :	\$0.00 Sell Discount %:	\$0.00 60.00
		Finish NICKEL Nickel Key Type CONSECUTIVE Consecutive Starting Key #, Black 100 100 Standard # of Lock sets 8 8			
383	2	PS-62W	List: Sell:	\$347.00 \$138.80	\$694.00 \$277.60
		White power supply (2) 15 amp outlets (2) 2.1 amp USB charging port	<i>5a</i> ₁ .	Sell Discount %:	60.00
384	8	PS-62W	List: Sell:	\$347.00 \$138.80	\$2,776.00 \$1,110.40
385	2	5.5x3.25x6.5 White Clamp-on Power Supply, (2) 15 amp outlets (2) USB charging ports SPTR54	List:	Sell Discount %: \$50.00	60.00 \$100.00
303	_	Worksurface Straightener, for unsupported Worksurface width 55 " to 60"	Sell :	\$20.00 Sell Discount %;	\$40.00 60.00
		worksurface straightener, for unsupported worksurface width 55 to 60		Sen Discount 70.	00.00
386	8	SPTR60	List : Sell :	\$60.00 \$24.00	\$480.00 \$192.00
		Worksurface Straightener, for unsupported Worksurface width 61 " to 66"		Sell Discount %:	60.00
387	6	SPTR66	List:	\$63.00	\$378.00
		Worksurface Straightener, for unsupported Worksurface width 67" to 78"	Sell :	\$25.20 <i>Sell Discount %:</i>	\$151.20 60.00
388	1 /	SPTR66	List:	\$63.00	\$882.00
300	14		Sell:	\$25.20	\$352.80
		Worksurface Straightener, for unsupported Worksurface width 67" to 78"		Sell Discount %;	60.00
389	2	TL-29	List : Sell :	\$239.00 \$95.60	\$478.00 \$191.20
		Task Light - LED Energy Efficient, touch & hold dimming, 90 degree light angle adjustment	<i></i>	Sell Discount %;	60.00
390	8	TL-29	List: Sell:	\$239.00 \$95.60	\$1,912.00 \$764.80

197



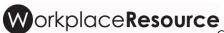


Workplace**Resource**Quote# 01190497-3 (REVISED 6/19/2020) HAYS COUNTY / PUBLIC SERVICE BUILDING CABOT WRENN-TIPS 17032; CLARIDGE-BUYBOARD 573-18; GRAND RAPIDS CHAIR-NCPA 07.30; NATIONAL-OMNIA P15150

SOI-OMNIA R142205; MAGNUSON-NCPA 07.37

Item Qty. Product	33. 3.	Pricing Valid for 30 Days	7. 67.67	Unit	Extended
Alias 1: CH-1					
1 129 6023Y/E3.A134			List : Sell :	\$982.00 \$441.90	\$126,678.00 \$57,005.10
Torsa, Enhanced Syncl	hro Cntrl, M	ulti-Adjustable Arms		Sell Discount %;	55.00
Torsa Caster Options Torsa Frame Colors Torsa Back Support and Arm Colors Torsa Base Options Torsa Cylinder Height Option Torsa Mesh Colors Fabric or Leather Upholstery Selection 133 Fire Std Option for Fabric Selections Fabric Grade Selections Fabric Grade 2 Selection Pop Color Selections Packaging Options	C26 FC11 Z3 B14 MC14 FABRIC FG2 POP SMOKY AC	Hard Floor and Carpet Casters Graphite Frame Graphite Back Support/Arms Graphite Base No Selection Onyx Stripe Mesh Fabric Grade Selections No Selection Fabric Grade 2 Pop Standard Color Selection Pop Smoky Fully Assembled			
			Subtotal:	List : Sell :	\$126,678.00 \$57,005.10
Alias 1: CH-12					
2 20 6423Y.A112		0.11.1440.4	List : Sell :	\$1,681.00 \$756.45	\$33,620.00 \$15,129.00
Prava, Highback, Enha	inced Synch	iro Chtri, A112 Arm		Sell Discount %;	55.00
Fabric or Leather Upholstery Selection 133 Fire Std Option for Leather Selection	LEATHER LG2 VINO E3 B8 C16 AC	Leather Grade Selections No Selection Grade 2 Leather Selection GreenHides Sierra Vino Seat Depth Adjustment Upgrade Brushed Aluminum Carpet Casters No Selection Fully Assembled			
			Subtotal:	List : Sell :	\$33,620.00 \$15,129.00
Alias 1: CH-13 3 11 827CH SADIE II,827,COUNTE	R HEIGHT S	TOOL-INDOOR	List : Sell :	\$569.00 \$284.50 Sell Discount %:	\$6,259.00 \$3,129.50 50.00
		FINISH:BLACK WRINKLE METAL FINISH BACK/SEAT:NATURAL WOOD STAIN FINISI GLIDES:STANDARD QUOTE#63375	-1		
			Subtotal:	List : Sell :	\$6,259.00 \$3,129.50
Alias 1: CH-2 4 231 1123.BK2.MB.Y.ARC Focus 2.0, Highback, M		Enhanced Synchro Cntrl, Armless	List : Sell :	\$714.00 \$321.30 Sell Discount %:	\$164,934.00 \$74,220.30 55.00
Focus Mesh Colors Y-Support Colors Accent Color Selection Frame Colors Base Style Selection Base Selection	MC33 YCC01 LA1 FC1 BT1 BC1	Freeway Striped Mesh Black Onyx Black Frame 5-Star Base Black Nylon Base			
					Page 1 of 4

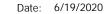




Workplace**Resource**Quote# 01190497-3 (REVISED 6/19/2020) HAYS COUNTY / PUBLIC SERVICE BUILDING CABOT WRENN-TIPS 17032; CLARIDGE-BUYBOARD 573-18;

GRAND RAPIDS CHAIR-NCPA 07.30; NATIONAL-OMNIA P15150 SOI-OMNIA R142205; MAGNUSON-NCPA 07.37

	501-0IV	/INTART42205; MAGNUSON-NCP	A 07.37		
tem Qty. Product		Pricing Valid for 30 Days		Unit	Extended
Caster Selecton	CS5	Carpet Casters			
Cylinder Height Option Fabric or Leather Upholstery Selection	CH1 FABRIC	Standard Cylinder Fabric Grade Selections			
Fabric Grade Selections	FG2	Fabric Grade 2			
Fabric Grade 2 Selection	DICE	Dice Standard Color Selection			
Dice Color Selections Packaging Options	NAVY AC	Dice Navy Fully Assembled			
Fackaging Options	AC	runy Assembled	Culatatal		\$164,934.00
			Subtotal:	Sell:	\$74,220.30
Alias 1: CH-3					
5 110 971.US			List : Sell :	\$357.00	\$39,270.00
Inflex, Upholstered Sea	it, Side Cha	air, Glides, Armless	Sell ;	\$160.65 Sell Discount %:	\$17,671.50 55.00
трительной от	,	,			
133 Fire Std Option for Fabric Selection	~	No Selection			
Fabric Grade Selection	FG2	Fabric Grade 2			
Fabric Grade 2 Selection Pop Color Selections	POP NAVY	Pop Standard Color Selection Pop Navy			
Shell Color Selections	SC5	Navy			
Frame Color Selection	FC2	Silver			
Glides Option Selection	G11	Standard Multi-Surface Glide			
Tablet Option Selection	~	No Tablet Upgrade			
Packaging Options	AC	Fully Assembled in a Carton			
			Subtotal:	List: Sell:	\$39,270.00 \$17,671.50
Alias 1: CH-4					
6 16 1011FT1.PS			List :	\$281.00	\$4,496.00
			Sell :	\$126.45	\$2,023.20
Lumin, Four-Leg Chair,	Plastic Sea	at & Back, Armiess		Sell Discount %:	55.00
Frame Information	FC2	Silver Frame			
Caster/Glide Option Selection	GL1	Standard Multi-Surface Glide			
Tablet Option Selection	~	No Tablet Upgrade			
Plastic Shell Color Selection	SC4	Chocolate			
133 Fire Std Option for Plastic Selection Packaging Options	~ AC4	No Selection Four per Carton			
r ackaying Options	AC4	rour per Carton	Cubtotol	List:	\$4,496.00
			Subtotal:	Sell:	\$2,023.20
Alias 1: CH-6					
7 17 827			List : Sell :	\$388.00 \$194.00	\$6,596.00 \$3,298.00
SADIE II CHAIR-INDOO)R		Sai.	Sell Discount %:	50.00
		FINISH: BLACK WRINKLE METAL FINISH			
		BACK/SEAT: NATURAL WOOD STAIN FINISH GLIDES: STANDARD	1		
		QUOTE#63375			
		Q001E#03373	Cubtotal	List:	\$6,596.00
			Subtotal:	Sell :	\$3,298.00
Alias 1: CH-7					
8 1 3818ST			List :	\$4,085.00	\$4,085.00
OADOT MEENIN OFMAT	000000		Sell:	\$2,013.20	\$2,013.20
		L -TILT CHAIR-3" ADJUSTABLE HEIGHT I		Sell Discount %:	50.72
UPHOLSTERED WITH T	UFTING D	ETAIL AND 5-STAR WOOD VENEER BAS	Ł WIIH		
		CL2 LEATHER-PORTFOLIO WALNUT 6010			
		NAILHEAD-PEWTER 3/8			
					Page 2 of 4

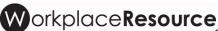




Workplace**Resource**Quote# 01190497-3 (REVISED 6/19/2020) HAYS COUNTY / PUBLIC SERVICE BUILDING

CABOT WRENN-TIPS 17032; CLARIDGE-BUYBOARD 573-18; GRAND RAPIDS CHAIR-NCPA 07.30; NATIONAL-OMNIA P15150 SOI-OMNIA R142205; MAGNUSON-NCPA 07.37

tem Qt		Pricing Valid for 30 Days	A U7.37	Unit	Extended
tem Qt	y. Froduct	WOOD BASE FINISH-WALNUT DISTRESSED)	Offic	LATERIAGE
0 1	DNIFLIMATIC	CASTER OPTION-CHROME	List :	\$165.40	\$165.40
9 1			Sell :	\$81.52	\$81.5
	CABOT WRENN PNEUMATIC FEAT	TURE ADDED TO 3818ST CHAIR		Sell Discount %;	50.71
			Subtotal:	List : Sell :	\$4,250.40 \$2,094.72
Alias 1:	EX-F7				•
10 2	UMEA-21		List : Sell :	\$3,435.00 \$2,213.67	\$6,870.00 \$4,427.3
	UMEA DOUBLE 40-GALLON BODY	WASTE RECEPTACLE WTIH FLAT HOOD		Sell Discount %:	35.56
	INTERNAL RIGID LINER, LOCKIN	G FRONT OPENING AND PAINTED SIDE 44-3/4"HX40"WX18-1/2"D BODY COLOR-BRIGHTBOND SILVER TOP OPENINGS-BOTH SQUARE MINERAL BRONZE			
		LABEL-WASTE+BASURA(PERSON NEXT TO LABEL-RECYCLING+RECICLAJE(THE TYPIC NOTE: CLIENT WOULD LIKE THE LABELS U	AL SÝMBOL IN B	LUE)	TED INSTALLA
		NOTE. CLIENT WOOLD LIKE THE LABLES C	Subtotal:	List: Sell:	\$6,870.00 \$4,427.34
Alias 1:	EX-F8			Seli.	\$4,427.3 ²
11 1	FUM		List:	\$995.00	\$995.00
	Fum STANDING ASHTRAY, CAN E	BE SECURED TO THE GROUND	Sell :	\$641.22 Sell Discount %:	\$641.22 35.56
		DIMS-39-11/16"HX9-5/8"WX9-5/8"D FINISH-SATIN BLACK RAL 9011			
			Subtotal:	List : Sell :	\$995.00 \$641.22
Alias 1:					
12 5	10N2746LCL		List : Sell :	\$3,587.00 \$1,614.15	\$17,935.00 \$8,070.7!
	UNIVERSAL,27WX46H,LECTERN,	LAMINATE	æı.	Sell Discount %:	55.00
	LAMINATE COLOR 793 TRIM COLOR 501	ACORN PLATINUM METALLIC			
			Subtotal:	List : Sell :	\$17,935.00 \$8,070.75
Alias 1:	MB-1				
13 40	C-LCS2044		List : Sell :	\$465.00 \$181.35	\$18,600.00 \$7,254.00
	MB-S DELUXE LCS3 ALUM TRIM N	MT 4'X4'	SGI ,	Sell Discount %:	61.00
		SIZE=4'0"(H)X4'0"(W) PANEL MAKE UP=LCS3-217-M COLOR-#100 WHITE CHALKTRAY=FLAT TRAY MAP RAIL=NONE PERIMITER TRIM ON 3 SIDES TRIM FINISH=CLEAR ANODIZED Q#Q6007447			
			Subtotal:	List : Sell :	\$18,600.0 \$7,254.0
					Page 3 of 4



Date: 6/19/2020

Quote# 01190497-3 (REVISED 6/19/2020) HAYS COUNTY / PUBLIC SERVICE BUILDING

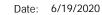
CABOT WRENN-TIPS 17032; CLARIDGE-BUYBOARD 573-18; GRAND RAPIDS CHAIR-NCPA 07.30; NATIONAL-OMNIA P15150

SOI-OMNIA R142205; MAGNUSON-NCPA 07.37

Pricing Valid for 30 Days

Item	Qty	. Product	Pricing Valid for 30 Days		Unit	Extended
Alias	s 1:	SO-1				
14	1	9840 CITY		List : Sell :	\$7,800.00 \$3,844.04	\$7,800.00 \$3,844.04
		CITY SOFA-FUL WOOD BLOCK F	LY UPHOLSTERED WITH ROLLED ARMS-3 SEAT SOFA WITH		Sell Discount %:	50.72
			CL2 LEATHER-PORTFOLIO WALNUT 6010 WOOD FINISH-WALNUT DISTRESSED			
				Subtotal:	∐st: Sell:	\$7,800.00 \$3,844.04
Alias	s 1:	X_FREIGHT				
15	1	FREIGHT		List :	\$217.39	\$217.39
		FREIGHT -CABO	OT WRENN	Sell :	\$217.39 Sell Discount %:	\$217.39 0.00
			:	Subtotal:	List : Sell :	\$217.39 \$217.39
Alias	s 1:	Z_SERVICES				
16	1	INSTALL		List :	\$8,850.00	\$8,850.00
		Receive, Delive	r & Install During Normal Business Hours	Sell :	\$8,850.00 Sell Discount %:	\$8,850.00 0.00
				Subtotal:	List : Sell :	\$8,850.00 \$8,850.00
7				Total:	List :	\$447,370.79

Sell: \$207,876.06





Quote# 01190497-4 (REVISED 6/19/20) HAYS COUNTY / PUBLIC SERVICE BUILDING ATLAS HEADREST-OP MKT; LANDSCAPE FORMS-OP MKT; SHIFT-OP MKT Pricing Valid for 30 Days

Alias		CH-14H G1BKUL	List :	\$238.50	\$5,724.00
ı	24	ATLAS HEADREST GRAPHITE FRAME AND BLACK LEATHER CUSHION(FREIGHINCLUDED)	Sell :	\$238.30 \$119.23 <i>Sell Discount %:</i>	\$5,724.00 \$2,861.52 50.01
		S	ubtotal:	List : Sell :	\$5,724.00 \$2,861.52
Alias	31:	EX-F10			
2	16	PARC CENTRE CHAIR	List : Sell :	\$580.00 \$371.79	\$9,280.00 \$5,948.64
		PARC CENTRE CHAIR	Sair.	Sell Discount %;	35.90
0		ARM OPTION: NONE POWDERCOAT COLOR: TITANIUM Q#0000237955	l:-4.	¢1 F00 00	¢7 220 00
3	4	PARC CENTRE TABLE PARC CENTRE TABLE	List : Sell :	\$1,580.00 \$1,012.82 <i>Sell Discount %:</i>	\$6,320.00 \$4,051.28 35.90
		SIZE:28" SQUARE SUPPORT MOUNTING:FREESTANDING COLOR:TITANIUM Q#0000237955			
		S	ubtotal:	List : Sell :	\$15,600.00 \$9,999.92
Alias	31:	EX-F9			
4	4	RAM60C	List : Sell :	\$7,680.00 \$4,923.08	\$30,720.00 \$19,692.32
_	_	SHIFT RAMBLER PICNIC TABLE 60-ALL ALUMINUM 66.9L x 51.9D x 30.6H, FINISH-RAL COLOR-MATCH LANDSCAPE FORMS TITANIUM		Sell Discount %:	35.90
5	1	RAM60CA	List : Sell :	\$7,040.00 \$4,512.82	\$7,040.00 \$4,512.82
		SHIFT RAMBLER PICNIC TABLE 60 ADA-ALL ALUMINUM 66.9L x 42.25D x 30. RAL COLOR-MATCH LANDSCAPE FORMS TITANIUM Q#202003_RAM60HOK	6H,	Sell Discount %:	35.90
		S	ubtotal:	List : Sell :	\$37,760.00 \$24,205.14
Alias	31:				
6	1	FREIGHT	List: Sell:	\$1,397.44 \$1,397.44	\$1,397.44 \$1,397.44
		LANDSCAPE FORMS FREIGHT		Sell Discount %:	0.00
7	1	FREIGHT	List : Sell :	\$2,019.45 \$2,019.45	\$2,019.45 \$2,019.45
		SHIFT FREIGHT	Sell .	Sell Discount %:	0.00
		S	ubtotal:	List : Sell :	\$3,416.89 \$3,416.89
Alias	31:	Z_SERVICES			, , , , , , , , , , , ,
0	1	INSTALL	List : Sell :	\$1,050.00 \$1,050.00	\$1,050.00 \$1,050.00
8					DI UNU UU



Date: 6/19/2020

\$41,533.47

Sell:

Quote# 01190497-4 (REVISED 6/19/20) HAYS COUNTY / PUBLIC SERVICE BUILDING ATLAS HEADREST-OP MKT; LANDSCAPE FORMS-OP MKT; SHIFT-OP MKT Pricing Valid for 30 Days

Item Qty. Product		Unit	Extended
	Subtotal:	List : Sell :	\$1,050.00 \$1,050.00
	Total:	List :	\$63,550.89

AGENDA ITEM REQUEST FORM

Hays County Commissioners Court

Tuesdays at 9:00 AM

Request forms are due in Microsoft Word Format via email by 2:00 p.m. on Wednesday.

AGENDA ITEM

Receive Annual Road Reports for each Precinct as required by the Texas Transportation Code Sect 251.005.

ITEM TYPE	MEETING DATE	AMOUNT	REQUIRED
CONSENT	June 30, 2020		\$0
LINE ITEM NUMBER			
	AUDITOR USE ONLY		
AUDITOR COMMENTS:			
PURCHASING GUIDELINES FOLLOWED:	N/A AUDITOR REVIE	w: N/A	
REQUESTED BY		SPONSOR	CO-SPONSOR
Jerry Borcherding		JONES	N/A

SUMMARY

Sec. 251.005

Commissioner's Road Report

(a)

A county commissioner serving as a road supervisor shall make a sworn annual report during the ninth month of the county fiscal year on a form approved by the commissioners court showing:

(1)

the condition of each road or part of a road and of each culvert and bridge in the commissioner's precinct;

(2)

the amount of money reasonably necessary for maintenance of the roads in the precinct during the next county fiscal year;

(3)

the number of traffic control devices in the precinct defaced or torn down;

(4)

any new road that should be opened in the precinct; and

(5)

any bridges, culverts, or other improvements necessary to place the roads in the precinct in good condition, and the probable cost of the improvements.

(b)

The report shall be entered in the minutes of the commissioners court to be considered in improving public roads and determining the amount of taxes imposed for public roads.

(c)

The report shall be submitted, together with each contract made by the court since its last report for any work on any road, to the grand jury at the first term of the district court occurring after the report is made to the commissioners court. Acts 1995, 74th Leg., ch. 165, Sec. 1, eff. Sept. 1, 1995. Amended by Acts 1997, 75th Leg., ch. 621, Sec. 1, eff. June 11, 1997; Acts 1997, 75th Leg., ch. 917, Sec. 1, eff. Sept. 1, 1997.

COMMISSIONER'S ROAD REPORT - FY 2020

June 11, 2020

Texas Transportation Code: Sec. 251.005

(a)

(1)

			Overall Road			Overall Bridge
			Condition Rating	Cause of	Bridge or	Inspection Rating
Precinct	Route	Subdivision	(100-pt. scale)	Damage	Culvert Type	(TxDOT: 8-pt. scale
1	ANDERSON ACRES LANE	ANDERSON ACRES	96	Normal wear & tear		
1	ANDREWS CROSSING		88.5	Normal wear & tear		
1	BEBACK INN ROAD (CR270)		77	Normal wear & tear		
1	BEBEE ROAD (CR122)(PCT 1)		81	Normal wear & tear		
1	BOGIE DRIVE	QUAIL HOLLOW	93.5	Normal wear & tear		
1	BRANCH VIEW DRIVE	BRANCHVIEW ADDITION	96	Normal wear & tear		
1	BREEZY CIRCLE	GOFORTH VILLAGE	96	Normal wear & tear		
1	BUNTON LANE (CR151)(PCT. 1)		88.5	Normal wear & tear		
1	CENTERPOINT ROAD (CR234)(PCT. 1)		74.5	Normal wear & tear	10 - 8'x5' precast concrete multiple box culverts	6
1	CENTERVIEW DRIVE	EAGLEPOINT	93.5	Normal wear & tear		
	CERRO VISTA DRIVE	HILLSIDE VILLAGE	91	Normal wear & tear		
1	CHERRY BLOSSOM COURT	NORTHPOINT	96	Normal wear & tear	<u> </u>	
	COFFEE ROAD	POSEY ROAD RANCH ESTATES	88.5	Normal wear & tear	 	
1	COUNTY ROAD 158 COUNTY ROAD 202		86 91	Normal wear & tear		
1	CREST CIRCLE DRIVE	SOUTHRIDGE ESTATES	83.5	Normal wear & tear Normal wear & tear		
1	CRESTMONT LANE	HIGH MEADOWS	89.5	Normal wear & tear	<u> </u>	
1	DEDEKE PLACE	RIVER HILLS	91	Normal wear & tear Normal wear & tear		
1	DOVE LANE	DOVE HILL ESTATES	86	Normal wear & tear	<u> </u>	
1	DRUE DRIVE (CR203)	DOVE THEE ESTATES	86	Normal wear & tear		
1	EL CAMINO WAY		86	Normal wear & tear		
1	FAIRVIEW ROAD	THE FARMS	83.5	Normal wear & tear		
1	FORD ROAD	POSEY ROAD RANCH ESTATES	88.5	Normal wear & tear		
1	FRANCIS HARRIS LANE (CR265)		76	Normal wear & tear		
1	GARDEN WAY	NORTHPOINT	96	Normal wear & tear		
1	GRANDVIEW	EAGLEPOINT	80.5	Normal wear & tear		
1	GRASSLAND LANE	HIGH MEADOWS	89.5	Normal wear & tear		
1	GREEN LEAF	NORTHPOINT	96	Normal wear & tear		
1	HARRIS HILL ROAD (CR160)		91	Normal wear & tear		
1	HEIDENREICH LANE (CR152)(PCT, 1)		83.5	Normal wear & tear	3-simple-span prestressed concrete slab beam bridge	7
1	HIGH MEADOWS LANE	HIGH MEADOWS	88	Normal wear & tear		
1	HORACE HOWARD DRIVE		96	Normal wear & tear		
1	KRISTEN DRIVE	HIGH MEADOWS SECT 3 - AVERY PARK	96	Normal wear & tear		
1	LIGUSTRUM COURT	NORTHPOINT	96	Normal wear & tear		
1	LOVELADY LANE	No.Kitti O.Kit	69.5	Normal wear & tear		
1	MARIAH DRIVE (PCT. 1)	GOFORTH VILLAGE	91			
1		GOFORTH VILLAGE		Normal wear & tear	 	
1	MCCARTY LANE EAST (CR233)(PCT. 1) MICHELLE COVE	HIGH MEADOWS SECT 3 - AVERY PARK	86 96	Normal wear & tear Normal wear & tear		
1	MILITARY DRIVE	SUNNY ACRES	96 91	Normal wear & tear	 	
1	MILO WAY	HIGH MEADOWS		Normal wear & tear	 	
1 1	MOCKINGBIRD LANE NORTHPOINT DRIVE	DOVE HILL ESTATES	88.5 84.5	Normal wear & tear		
1	OLD BASTROP HIGHWAY (CR266)	NORTHPOINT	69.5	Normal wear & tear	2-simple-span prestressed concrete slab beam bridge	7
1	OLD MARTINDALE ROAD (CR295)		83	Normal wear & tear Normal wear & tear	4-simple-span prestressed concrete slab beam bridge	6
1	PALOMINO ROAD (CR124)	+	82	Normal wear & tear	T-oimpio-opair presiressed contricte siab beam bridge	0
1	PARK DRIVE	SOUTHRIDGE ESTATES	86	Normal wear & tear	1	
1	PARK SOUTH DRIVE	PARK SOUTH	87	Normal wear & tear		
1	PAULS DRIVE	SOUTHRIDGE ESTATES	82	Normal wear & tear		
1	PEACH BLOSSOM COURT	NORTHPOINT	96	Normal wear & tear		
1	PICASSO DRIVE	RIVER HILLS	86	Normal wear & tear		
1	POSEY ROAD (CR235)(PCT. 1)		83.5	Normal wear & tear		
1	POST ROAD EAST		65	Normal wear & tear		
1	QUAIL COVE (DOVE HILL ESTATES)(PCT. 1)	DOVE HILL ESTATES	88.5	Normal wear & tear	 	
1	RATTLER ROAD	DOVE THEE ESTATES	93.5	Normal wear & tear		+
1	RAYMOND DRIVE	HIGH MEADOWS SECT 3 - AVERY PARK	93.5	Normal wear & tear		
1	RED BIRD TRAIL	DOVE HILL ESTATES	96 88.5	Normal wear & tear Normal wear & tear		
1	REDWOOD ROAD (CR232)	DOVE TILL ESTATES	76	Normal wear & tear		
1	RIDGEMONT LANE	HIGH MEADOWS	91	Normal wear & tear	1	
	RIVER HILLS DRIVE	RIVER HILLS	83.5	Normal wear & tear	4	

1 1	ROCK COVE ROSEWOOD	GOFORTH VILLAGE	96	Normal wear & tear		
1		NORTHPOINT	96	Normal wear & tear		İ
	RUIZ STREET	RIVER HILLS	93.5	Normal wear & tear		
1	SEA COVE	GOFORTH VILLAGE	96	Normal wear & tear		
1	SHERAN COVE	HIGH MEADOWS SECT 3 - AVERY PARK	96	Normal wear & tear		
1	SIEBERT DRIVE	HIGH MEADOWS SECT 3 - AVERY PARK	96	Normal wear & tear		
1	SOECHTING ROAD	THOT WEADOWS SECT S - AVERT LAKE	71	Normal wear & tear		
1	SOUTHPOINT DRIVE	NORTHPOINT	96	Normal wear & tear		
1	SUNRISE CIRCLE (CR333)	SUNRISE ACRES	88.5	Normal wear & tear		
1	SUNRISE CIRCLE (CR333) SUNRISE DRIVE (CR331)	SUNRISE ACRES	88.5			
1				Normal wear & tear		
	SWALLOW COURT	DOVE HILL ESTATES	91	Normal wear & tear		
1	TERRY COVE	HIGH MEADOWS SECT 3 - AVERY PARK	96	Normal wear & tear		
1	TUMBLEWEED TRAIL UHLAND ROAD (CR161)	GOFORTH VILLAGE	96 91	Normal wear & tear		
1	VALLEY ACRES DRIVE			Normal wear & tear		
1	VIEWPOINT DRIVE	EAGLEPOINT	96	Normal wear & tear		
			91	Normal wear & tear		
1	WALKER ROAD	POSEY ROAD RANCH ESTATES	88.5	Normal wear & tear		
1	WHEATFIELD WAY	HIGH MEADOWS	91	Normal wear & tear		
1	WHISPER CIRCLE	GOFORTH VILLAGE	96	Normal wear & tear		
1	WINDY HILL ROAD (CR131) (PCT. 1)		82.5	Normal wear & tear		
1	WINDY HOLLOW LANE	GOFORTH VILLAGE	96	Normal wear & tear		
1	YARRINGTON ROAD (CR159)		86	Normal wear & tear		
1	YORK CREEK ROAD (CR262)(PCT. 1)		86	Normal wear & tear		
2	ADOQUIN TRAIL	STONEFIELD	96	Normal wear & tear		
2	ALABASTER DRIVE	STONEFIELD	96	Normal wear & tear		
2	ALBATROSS COVE	SHADOW CREEK	88.5	Normal wear & tear		
2	ANNA DRIVE	GREEN PASTURES	64.5	Normal wear & tear		
2	ANTELOPE PLAINS ROAD	SHADOW CREEK	88.5	Normal wear & tear		
2	APPALOOSA WAY	APPALOOSA ACRES	82.5	Normal wear & tear		
2	APPLE BLOSSOM DRIVE		88.5	Normal wear & tear		
2	APPLETON COURT	HUNTINGTON ESTATES	92.5	Normal wear & tear		
2	APPLEWOOD DRIVE	RIM ROCK	95	Normal wear & tear		
2	ARBOR CANYON PASS	RIM ROCK	95	Normal wear & tear		
2	ARBOR TRAIL	HAYS COUNTRY OAKS	87.5	Normal wear & tear		
2	ARMADILLO TRACE	MARLBORO COUNTRY	99	Normal wear & tear		
2	ASTER COVE	COVES OF CIMARRON	89	Normal wear & tear		
2	AVOCET DRIVE	LEISUREWOODS	71	Normal wear & tear		
2	AZALEA CIRCLE	COVES OF CIMARRON	89	Normal wear & tear		
2	BEACON HILL ROAD (CR146)	COVEC OF CHARACTER	80	Normal wear & tear		
2	BELINDA LANE		87	Normal wear & tear		
2	BENT TREE COURT	BENT TREE ESTATES	79.5	Normal wear & tear		
2	BERMUDA LANE	COVES OF CIMARRON	89	Normal wear & tear		
2	BERRY COURT	BENT TREE ESTATES	73	Normal wear & tear		
2	BIG SANDY DRIVE	MEADOW VISTA	96	Normal wear & tear		
2			96			
2	BILL KUYKENDALL ROAD	HAYS CITY ESTATES		Normal wear & tear		
2	BITTERN CIRCLE	LEISUREWOODS	71 91	Normal wear & tear		
2	BLACK CAP RUN	SHADOW CREEK		Normal wear & tear		
2	BLACK FOREST ROAD	SHADOW CREEK ROLLING HILLS	88.5	Normal wear & tear		+
2	BLACKBIRD LANE		79	Normal wear & tear		
2	BLACKSTONE COVE BLISS SPILLAR ROAD (CR224)	RIM ROCK	95 78	Normal wear & tear		
2	BLISS SPILLAR ROAD (CR224) BLOSSOM VALLEY STREAM	MEADOWS AT BUDA	78 88.5	Normal wear & tear		
2				Normal wear & tear		
2	BLUE BELL CIRCLE BLUE JAY STREET	MEADOW WOODS ROLLING HILLS	97 87	Normal wear & tear		
2	BLUE SAGE	MEADOW WOODS	92	Normal wear & tear		
2	BLUE SAGE BLUEBIRD DRIVE	CHAPARRAL PARK	92 87.5	Normal wear & tear		
2				Normal wear & tear		
	BLUEBONNET WAY	GREEN PASTURES	86	Normal wear & tear		
2	BLUFF WOODS DRIVE	RIM ROCK	95	Normal wear & tear		
2	BOBWHITE CIRCLE	DOVE HOLLOW ESTATES	97	Normal wear & tear		
2	BONANZA STREET	THE RANCH @PORTER CREEK	81	Normal wear & tear		
2	BONNETT MEADOW COVE	RIM ROCK	95	Normal wear & tear		
2	BOXCAR PATH	GREAT HILLS	88.5	Normal wear & tear		
2	BRANDONS WAY	SHADOW CREEK	88.5	Normal wear & tear		
2	BRANGUS ROAD	RUTHERFORD WEST	95	Normal wear & tear		
2	BRECCIA COVE	STONEFIELD	96	Normal wear & tear		
2	BRIDGES LANE	MARLBORO COUNTRY	99	Normal wear & tear		
2	BRIDLE PATH (APPALOOSA ACRES)	APPALOOSA ACRES	87	Normal wear & tear		
2	BRISTLECONE DRIVE	RIM ROCK	95	Normal wear & tear		
2	BROOK COVE	WOODBROOK	82	Normal wear & tear		
2	BUCKWHEAT PASS	COVES OF CIMARRON	89	Normal wear & tear		
	BUFFALO PASS	CIRCLE N RANCH	96	Normal wear & tear	 	i

2	DUESI SUSAB OTDEST	ODGGGGGGGGGGGGGGGGGGGGGGGGGGGGGGGGGGGG	0.4		1	
	BUFFLEHEAD STREET	CROSSHOUSE RANCH ESTATES	94	Normal wear & tear		
2	BUTTERCUP CIRCLE	MEADOW WOODS	97	Normal wear & tear		
2	BUTTERCUP TRAIL	COVES OF CIMARRON	89	Normal wear & tear		
2	CALDERON STREET	BRUSHY CREEK	83.5	Normal wear & tear		
2	CALLE ALTA ROAD	MARTINEZ ADDITION	88.5	Normal wear & tear		1
2	CALM WATER COVE	RIM ROCK	95	Normal wear & tear		
2	CANVASBACK DRIVE	LEISUREWOODS	71			+
				Normal wear & tear		
2	CANYON WREN DRIVE	LEISUREWOODS	66	Normal wear & tear		
2	CARACARA DRIVE	LEISUREWOODS	71	Normal wear & tear		
2	CARDINAL DRIVE	CHAPARRAL PARK	94	Normal wear & tear		
2	CARPENTER LANE		90.5	Normal wear & tear		
2	CATTLE BEND	CIRCLE N RANCH	96	Normal wear & tear		
2	CATTLEMAN DRIVE	SOUTHWEST TERRITORY	99	Normal wear & tear		
					7 401 71	8
2	CHAPARRAL ROAD	CHAPARRAL PARK	84	Normal wear & tear	7 - 10'x7' precast concrete multiple box culverts	8
2	CHRISTOPHER DRIVE	GREEN PASTURES	88.5	Normal wear & tear		
2	CIRCLE DRIVE (PCT. 2)	HILLSIDE TERRACE	36	Normal wear & tear		
2	CLEAR WATER PATH	MEADOWS AT BUDA	96	Normal wear & tear		
2	CLOVERLEAF COVE	COVES OF CIMARRON	89	Normal wear & tear		
2	COACH DRIVE	SHADOW CREEK	88.5	Normal wear & tear		
2	CODY LANE	GOFORTH ESTATES	86	Normal wear & tear		
2	COLD SPRING	MEADOWS AT BUDA	91	Normal wear & tear		
2	COLE SPRINGS ROAD (CR148)		93	Normal wear & tear		
2		CDEEN DASTUDES				l
_	CONNECTOR ROAD	GREEN PASTURES	91	Normal wear & tear		
2	COPPER HILLS DRIVE	COPPER HILLS	99	Normal wear & tear		ļ
2	COPPERLEAF TRAIL	COPPER HILLS	99	Normal wear & tear		<u> </u>
2	COPPERPLACE DRIVE	COPPER HILLS	99	Normal wear & tear		1
2	CORAL STONE TRAIL	STONEFIELD	96	Normal wear & tear		
2	CORONADO LANE	CORONADO HILLS	76	Normal wear & tear		i
2	COTTON GIN ROAD (CR129)	CONONADO TILES	74.5	Normal wear & tear	 	
_		ODEEN DAGTURES				
2	COUNTRY LANE (PCT. 2)	GREEN PASTURES	83.5	Normal wear & tear		
2	COUNTRY OAKS DRIVE	HAYS COUNTRY OAKS	87.5	Normal wear & tear		
2	COYOTE HOLLOW	CIRCLE N RANCH	96	Normal wear & tear		
2	CREEKS LANDING DRIVE	CREEKS LANDING	70.5	Normal wear & tear		
2	CRESTHILL CAUSEWAY	GREEN PASTURES	81	Normal wear & tear		
2	CRYSTAL CITY CREEK	MEADOWS AT BUDA	96	Normal wear & tear		
- 2						
2	CRYSTAL CREEK DRIVE	CIMARRON PARK	85.5	Normal wear & tear		
2	CRYSTAL MEADOW DRIVE	NEW PCT 2 BUILDING ROAD	95.5	Normal wear & tear		
2	DACY LANE (CR205) (PCT. 2)		84.5	Normal wear & tear		
2	DAIRY ROAD (CR151)		79.5	Normal wear & tear		
2	DANDY DRIVE	SUNFIELD	91	Normal wear & tear		İ
2	DARK HORSE LANE	SHADOW CREEK	88.5	Normal wear & tear		
2	DARRYL DRIVE	CIMARRON PARK	81.5	Normal wear & tear		
2	DAYBREAK COVE	COVES OF CIMARRON	81.5 89	Normal wear & tear Normal wear & tear		
2 2	DAYBREAK COVE	COVES OF CIMARRON	89	Normal wear & tear		
2	DAYBREAK COVE DAYWOOD DRIVE	COVES OF CIMARRON SAVANNAH RIDGE	89 90	Normal wear & tear Normal wear & tear		
2 2 2	DAYBREAK COVE DAYWOOD DRIVE DENISE ELLEN DRIVE	COVES OF CIMARRON SAVANNAH RIDGE HILLSIDE TERRACE	89 90 86	Normal wear & tear Normal wear & tear Normal wear & tear		
2 2 2 2	DAYBREAK COVE DAYWOOD DRIVE DENISE ELLEN DRIVE DEPOT DRIVE	COVES OF CIMARRON SAVANNAH RIDGE HILLSIDE TERRACE GREAT HILLS	89 90 86 88.5	Normal wear & tear Normal wear & tear Normal wear & tear Normal wear & tear		
2 2 2	DAYBREAK COVE DAYWOOD DRIVE DENISE ELLEN DRIVE	COVES OF CIMARRON SAVANNAH RIDGE HILLSIDE TERRACE	89 90 86	Normal wear & tear Normal wear & tear Normal wear & tear		
2 2 2 2	DAYBREAK COVE DAYWOOD DRIVE DENISE ELLEN DRIVE DEPOT DRIVE	COVES OF CIMARRON SAVANNAH RIDGE HILLSIDE TERRACE GREAT HILLS	89 90 86 88.5	Normal wear & tear Normal wear & tear Normal wear & tear Normal wear & tear Normal wear & tear Normal wear & tear		
2 2 2 2 2 2	DAYBREAK COVE DAYWOOD DRIVE DENISE ELLEN DRIVE DEPOT DRIVE DESERT EAGLE DESERT SPRINGS COVE	COVES OF CIMARRON SAVANNAH RIDGE HILLSIDE TERRACE GREAT HILLS SHADOW CREEK SHADOW CREEK	89 90 86 88.5 91	Normal wear & tear Normal wear & tear		
2 2 2 2 2 2 2 2 2	DAYBREAK COVE DAYWOOD DRIVE DENISE ELLEN DRIVE DEPOT DRIVE DESERT EAGLE DESERT SPRINGS COVE DESTRY DRIVE	COVES OF CIMARRON SAVANNAH RIDGE HILLSIDE TERRACE GREAT HILLS SHADOW CREEK SHADOW CREEK COTTONWOOD HOLLOW	89 90 86 88.5 91 91 82	Normal wear & tear Normal wear & tear		
2 2 2 2 2 2 2	DAYBREAK COVE DAYWOOD DRIVE DENISE ELLEN DRIVE DEPOT DRIVE DESERT EAGLE DESERT SPRINGS COVE DESTINY DRIVE DEWBERRY COVE	COVES OF CIMARRON SAVANNAH RIDGE HILLSIDE TERRACE GREAT HILLS SHADOW CREEK SHADOW CREEK COTTONWOOD HOLLOW COVES OF CIMARRON	89 90 86 88.5 91 91 82	Normal wear & tear Normal wear & tear Normal wear & tear Normal wear & tear Normal wear & tear Normal wear & tear Normal wear & tear Normal wear & tear Normal wear & tear		
2 2 2 2 2 2 2 2 2	DAYBREAK COVE DAYWOOD DRIVE DENISE ELLEN DRIVE DEPOT DRIVE DESERT EAGLE DESERT SPRINGS COVE DESTINY DRIVE DEWBERRY COVE DIAMONDBACK COVE	COVES OF CIMARRON SAVANNAH RIDGE HILLSIDE TERRACE GREAT HILLS SHADOW CREEK SHADOW CREEK COTTONWOOD HOLLOW COVES OF CIMARRON SHADOW CREEK	89 90 86 88.5 91 91 82 89	Normal wear & tear Normal wear & tear		
2 2 2 2 2 2 2 2 2	DAYBREAK COVE DAYWOOD DRIVE DENISE ELLEN DRIVE DEPOT DRIVE DESERT EAGLE DESERT SPRINGS COVE DESTINY DRIVE DEWBERRY COVE	COVES OF CIMARRON SAVANNAH RIDGE HILLSIDE TERRACE GREAT HILLS SHADOW CREEK SHADOW CREEK COTTONWOOD HOLLOW COVES OF CIMARRON	89 90 86 88.5 91 91 82 89	Normal wear & tear Normal wear & tear Normal wear & tear Normal wear & tear Normal wear & tear Normal wear & tear Normal wear & tear Normal wear & tear Normal wear & tear Normal wear & tear		
2 2 2 2 2 2 2 2 2 2 2 2 2 2 2 2 2 2 2	DAYBREAK COVE DAYWOOD DRIVE DENISE ELLEN DRIVE DEPOT DRIVE DESERT EAGLE DESERT SPRINGS COVE DESTINY DRIVE DEWBERRY COVE DIAMONDBACK COVE DIAMONDWOOD COURT	COVES OF CIMARRON SAVANNAH RIDGE HILLSIDE TERRACE GREAT HILLS SHADOW CREEK SHADOW CREEK COTTONWOOD HOLLOW COVES OF CIMARRON SHADOW CREEK RIM ROCK	89 90 86 88.5 91 91 82 89 86	Normal wear & tear Normal wear & tear Normal wear & tear Normal wear & tear Normal wear & tear Normal wear & tear Normal wear & tear Normal wear & tear Normal wear & tear Normal wear & tear Normal wear & tear Normal wear & tear		
2 2 2 2 2 2 2 2 2 2 2 2 2 2 2 2 2 2 2	DAYBREAK COVE DAYWOOD DRIVE DENISE ELLEN DRIVE DEPOT DRIVE DESERT EAGLE DESERT SPRINGS COVE DESTINY DRIVE DEWBERRY COVE DIAMONDBACK COVE DIAMONDWOOD COURT DICKERSON ROAD	COVES OF CIMARRON SAVANNAH RIDGE HILLSIDE TERRACE GREAT HILLS SHADOW CREEK SHADOW CREEK COTTONWOOD HOLLOW COVES OF CIMARRON SHADOW CREEK RIM ROCK GREEN PASTURES	89 90 86 88.5 91 91 82 89 86 95	Normal wear & tear Normal wear & tear Normal wear & tear Normal wear & tear Normal wear & tear Normal wear & tear Normal wear & tear Normal wear & tear Normal wear & tear Normal wear & tear Normal wear & tear Normal wear & tear Normal wear & tear		
2 2 2 2 2 2 2 2 2 2 2 2 2 2 2 2 2 2 2	DAYBREAK COVE DAYWOOD DRIVE DENISE ELLEN DRIVE DEPOT DRIVE DESERT EAGLE DESERT SPRINGS COVE DESTINY DRIVE DEWBERRY COVE DIAMONDBACK COVE DIAMONDWOOD COURT DICKERSON ROAD DODGEN TRAIL (CR155)	COVES OF CIMARRON SAVANNAH RIDGE HILLSIDE TERRACE GREAT HILLS SHADOW CREEK SHADOW CREEK COTTONWOOD HOLLOW COVES OF CIMARRON SHADOW CREEK RIM ROCK GREEN PASTURES MARLBORO COUNTRY	89 90 86 88.5 91 91 82 89 86 95 81	Normal wear & tear Normal wear & tear Normal wear & tear Normal wear & tear Normal wear & tear Normal wear & tear Normal wear & tear Normal wear & tear Normal wear & tear Normal wear & tear Normal wear & tear Normal wear & tear Normal wear & tear Normal wear & tear		
2 2 2 2 2 2 2 2 2 2 2 2 2 2 2 2 2 2 2	DAYBREAK COVE DAYWOOD DRIVE DENISE ELLEN DRIVE DEPOT DRIVE DESERT EAGLE DESERT SPRINGS COVE DESTINY DRIVE DEWBERRY COVE DIAMONDBACK COVE DIAMONDWOOD COURT DICKERSON ROAD DOGEN TRAIL (CR155) DOGWOOD TRAIL	COVES OF CIMARRON SAVANNAH RIDGE HILLSIDE TERRACE GREAT HILLS SHADOW CREEK SHADOW CREEK COTTONWOOD HOLLOW COVES OF CIMARRON SHADOW CREEK RIM ROCK GREEN PASTURES MARLBORO COUNTRY GREEN PASTURES	89 90 86 88.5 91 91 82 89 86 95 81 96.5	Normal wear & tear Normal wear & tear Normal wear & tear Normal wear & tear Normal wear & tear Normal wear & tear Normal wear & tear Normal wear & tear Normal wear & tear Normal wear & tear Normal wear & tear Normal wear & tear Normal wear & tear Normal wear & tear Normal wear & tear Normal wear & tear		
2 2 2 2 2 2 2 2 2 2 2 2 2 2 2 2 2 2 2	DAYBREAK COVE DAYWOOD DRIVE DENISE ELLEN DRIVE DEPOT DRIVE DESERT EAGLE DESERT SPRINGS COVE DESTINY DRIVE DEWBERRY COVE DIAMONDBACK COVE DIAMONDWOOD COURT DICKERSON ROAD DODGEN TRAIL (CR155) DOGWOOD TRAIL DOLOMITE DRIVE	COVES OF CIMARRON SAVANNAH RIDGE HILLSIDE TERRACE GREAT HILLS SHADOW CREEK SHADOW CREEK COTTONWOOD HOLLOW COVES OF CIMARRON SHADOW CREEK RIM ROCK GREEN PASTURES MARLBORO COUNTRY GREEN PASTURES STONEFIELD	89 90 86 88.5 91 91 82 89 86 95 81 96.5 87.5 96	Normal wear & tear Normal wear & tear Normal wear & tear Normal wear & tear Normal wear & tear Normal wear & tear Normal wear & tear Normal wear & tear Normal wear & tear Normal wear & tear Normal wear & tear Normal wear & tear Normal wear & tear Normal wear & tear Normal wear & tear Normal wear & tear Normal wear & tear Normal wear & tear		
2 2 2 2 2 2 2 2 2 2 2 2 2 2 2 2 2 2 2	DAYBREAK COVE DAYWOOD DRIVE DENISE ELLEN DRIVE DENISE ELLEN DRIVE DEPOT DRIVE DESERT EAGLE DESERT SPRINGS COVE DESTINY DRIVE DEWBERRY COVE DIAMONDBACK COVE DIAMONDWOOD COURT DICKERSON ROAD DODGEN TRAIL (CR155) DOGWOOD TRAIL DOLOMITE DRIVE DOVE DRIVE (CHAPARRAL PARK)	COVES OF CIMARRON SAVANNAH RIDGE HILLSIDE TERRACE GREAT HILLS SHADOW CREEK SHADOW CREEK COTTONWOOD HOLLOW COVES OF CIMARRON SHADOW CREEK RIM ROCK GREEN PASTURES MARKLBORD COUNTRY GREEN PASTURES STONEFIELD CHAPARRAL PARK	89 90 86 88.5 91 91 82 89 86 95 81 96.5 87.5 96	Normal wear & tear Normal wear & tear Normal wear & tear Normal wear & tear Normal wear & tear Normal wear & tear Normal wear & tear Normal wear & tear Normal wear & tear Normal wear & tear Normal wear & tear Normal wear & tear Normal wear & tear Normal wear & tear Normal wear & tear Normal wear & tear Normal wear & tear Normal wear & tear Normal wear & tear		
2 2 2 2 2 2 2 2 2 2 2 2 2 2 2 2 2 2 2	DAYBREAK COVE DAYWOOD DRIVE DENISE ELLEN DRIVE DEPOT DRIVE DESERT EAGLE DESERT SPRINGS COVE DESTINY DRIVE DEWBERRY COVE DIAMONDBACK COVE DIAMONDWOOD COURT DICKERSON ROAD DODGEN TRAIL (CR155) DOGWOOD TRAIL DOLOMITE DRIVE	COVES OF CIMARRON SAVANNAH RIDGE HILLSIDE TERRACE GREAT HILLS SHADOW CREEK SHADOW CREEK COTTONWOOD HOLLOW COVES OF CIMARRON SHADOW CREEK RIM ROCK GREEN PASTURES MARLBORO COUNTRY GREEN PASTURES STONEFIELD	89 90 86 88.5 91 91 82 89 86 95 81 96.5 87.5 96	Normal wear & tear Normal wear & tear Normal wear & tear Normal wear & tear Normal wear & tear Normal wear & tear Normal wear & tear Normal wear & tear Normal wear & tear Normal wear & tear Normal wear & tear Normal wear & tear Normal wear & tear Normal wear & tear Normal wear & tear Normal wear & tear Normal wear & tear Normal wear & tear		
2 2 2 2 2 2 2 2 2 2 2 2 2 2 2 2 2 2 2	DAYBREAK COVE DAYWOOD DRIVE DENISE ELLEN DRIVE DENISE ELLEN DRIVE DEPOT DRIVE DESERT EAGLE DESERT SPRINGS COVE DESTINY DRIVE DEWBERRY COVE DIAMONDBACK COVE DIAMONDWOOD COURT DICKERSON ROAD DODGEN TRAIL (CR155) DOGWOOD TRAIL DOLOMITE DRIVE DOVE DRIVE (CHAPARRAL PARK)	COVES OF CIMARRON SAVANNAH RIDGE HILLSIDE TERRACE GREAT HILLS SHADOW CREEK SHADOW CREEK COTTONWOOD HOLLOW COVES OF CIMARRON SHADOW CREEK RIM ROCK GREEN PASTURES MARLBORO COUNTRY GREEN PASTURES STONEFIELD CHAPARRAL PARK COVES OF CIMARRON	89 90 86 88.5 91 91 82 89 86 95 81 96.5 87.5 96	Normal wear & tear Normal wear & tear Normal wear & tear Normal wear & tear Normal wear & tear Normal wear & tear Normal wear & tear Normal wear & tear Normal wear & tear Normal wear & tear Normal wear & tear Normal wear & tear Normal wear & tear Normal wear & tear Normal wear & tear Normal wear & tear Normal wear & tear Normal wear & tear Normal wear & tear		
2 2 2 2 2 2 2 2 2 2 2 2 2 2 2 2 2 2 2	DAYBREAK COVE DAYWOOD DRIVE DENISE ELLEN DRIVE DEPOT DRIVE DESERT EAGLE DESERT EAGLE DESTINY DRIVE DEWBERRY COVE DIAMONDBACK COVE DIAMONDWOOD COURT DICKERSON ROAD DODGEN TRAIL (CR155) DOGWOOD TRAIL DOLOMITE DRIVE DOVE DRIVE (CHAPARRAL PARK) DOVE DRIVE (COVES OF CIMARRON) DOVE HOLLOW DRIVE	COVES OF CIMARRON SAVANNAH RIDGE HILLSIDE TERRACE GREAT HILLS SHADOW CREEK SHADOW CREEK SHADOW CREEK COTTONWOOD HOLLOW COVES OF CIMARRON SHADOW CREEK RIM ROCK GREEN PASTURES MARLBORO COUNTRY GREEN PASTURES STONEFIELD CHAPARRAL PARK COVES OF CIMARRON	89 90 86 88.5 91 91 82 89 86 95 81 96.5 87.5 96 94 84	Normal wear & tear Normal wear & tear		
2 2 2 2 2 2 2 2 2 2 2 2 2 2 2 2 2 2 2	DAYBREAK COVE DAYWOOD DRIVE DENISE ELLEN DRIVE DENISE ELLEN DRIVE DESERT EAGLE DESERT SPRINGS COVE DESTINY DRIVE DEWBERRY COVE DIAMONDOBACK COVE DIAMONDWOOD COURT DICKERSON ROAD DODGEN TRAIL (CR155) DOGWOOD TRAIL DOLOMITE DRIVE DOVE DRIVE (CHAPARRAL PARK) DOVE DRIVE (COVES OF CIMARRON) DOVE HOLLOW DRIVE DOVE NEST CIRCLE	COVES OF CIMARRON SAVANNAH RIDGE HILLSIDE TERRACE GREAT HILLS SHADOW CREEK SHADOW CREEK COTTONWOOD HOLLOW COVES OF CIMARRON SHADOW CREEK RIM ROCK GREEN PASTURES MARLBORO COUNTRY GREEN PASTURES STONEFIELD CHAPARRAL PARK COVES OF CIMARRON DOVE HOLLOW ESTATES DOVE HOLLOW ESTATES	89 90 86 88.5 91 91 82 89 86 95 81 96.5 87.5 96 94 84 91 90.5	Normal wear & tear Normal wear & tear		
2 2 2 2 2 2 2 2 2 2 2 2 2 2 2 2 2 2 2	DAYBREAK COVE DAYWOOD DRIVE DENISE ELLEN DRIVE DEPOT DRIVE DESERT EAGLE DESERT SPRINGS COVE DESTINY DRIVE DEWBERRY COVE DIAMONDBACK COVE DIAMONDWOOD COURT DICKERSON ROAD DODGEN TRAIL (CR155) DOGWOOD TRAIL DOLOMITE DRIVE DOVE DRIVE (CHAPARRAL PARK) DOVE DRIVE (COVES OF CIMARRON) DOVE HOLLOW DRIVE DOVE NEST CIRCLE DOWITCHER CIRCLE	COVES OF CIMARRON SAVANNAH RIDGE HILLSIDE TERRACE GREAT HILLS SHADOW CREEK SHADOW CREEK SHADOW CREEK COTTONWOOD HOLLOW COVES OF CIMARRON SHADOW CREEK RIM ROCK GREEN PASTURES MARLBORO COUNTRY GREEN PASTURES STONEFIELD CHAPARRAL PARK COVES OF CIMARRON DOVE HOLLOW ESTATES DOVE HOLLOW ESTATES	89 90 86 88.5 91 91 82 89 86 95 81 96.5 87.5 96 94 84 91 90.5 71	Normal wear & tear Normal wear & tear		
2 2 2 2 2 2 2 2 2 2 2 2 2 2 2 2 2 2 2	DAYBREAK COVE DAYWOOD DRIVE DENISE ELLEN DRIVE DEPOT DRIVE DESERT EAGLE DESERT FAGLE DESTRINGS COVE DESTINY DRIVE DEWBERRY COVE DIAMONDWOOD COURT DICKERSON ROAD DODGEN TRAIL (CR155) DOGWOOD TRAIL DOLOMITE DRIVE DOVE DRIVE (CHAPARRAL PARK) DOVE DRIVE (COVES OF CIMARRON) DOVE HOLLOW DRIVE DOVE NEST CIRCLE DOWITCHER CIRCLE DOWITCHER CIRCLE DRAGON RIDGE ROAD	COVES OF CIMARRON SAVANNAH RIDGE HILLSIDE TERRACE GREAT HILLS SHADOW CREEK SHADOW CREEK SHADOW CREEK COTTONWOOD HOLLOW COVES OF CIMARRON SHADOW CREEK RIM ROCK GREEN PASTURES MARLBORO COUNTRY GREEN PASTURES STONEFIELD CHAPARRAL PARK COVES OF CIMARRON DOVE HOLLOW ESTATES DOVE HOLLOW ESTATES LEISUREWOODS SHADOW CREEK	89 90 86 88.5 91 91 82 89 86 95 81 96.5 87.5 96 94 84 91 90.5 71	Normal wear & tear Normal wear & tear		
2 2 2 2 2 2 2 2 2 2 2 2 2 2 2 2 2 2 2	DAYBREAK COVE DAYWOOD DRIVE DENISE ELLEN DRIVE DENISE ELLEN DRIVE DESERT EAGLE DESERT SPRINGS COVE DESTINY DRIVE DEWBERRY COVE DIAMONDBACK COVE DIAMONDBACK COVE DIAMONDWOOD COURT DICKERSON ROAD DODGEN TRAIL (CR155) DOGWOOD TRAIL DOLOMITE DRIVE DOVE DRIVE (CHAPARRAL PARK) DOVE DRIVE (COVES OF CIMARRON) DOVE HOLLOW DRIVE DOVE NEST CIRCLE DOWITCHER CIRCLE DOWITCHER CIRCLE DRAGON RIDGE ROAD DRYDEN LANE	COVES OF CIMARRON SAVANNAH RIDGE HILLSIDE TERRACE GREAT HILLS SHADOW CREEK SHADOW CREEK COTTONWOOD HOLLOW COVES OF CIMARRON SHADOW CREEK RIM ROCK GREEN PASTURES MARLBORO COUNTRY GREEN PASTURES STONEFIELD CHAPARRAL PARK COVES OF CIMARRON DOVE HOLLOW ESTATES LEISUREWOODS SHADOW CREEK	89 90 86 88.5 91 91 82 89 86 95 81 96.5 87.5 96 94 84 91 90.5 71	Normal wear & tear Normal wear & tear		
2 2 2 2 2 2 2 2 2 2 2 2 2 2 2 2 2 2 2	DAYBREAK COVE DAYWOOD DRIVE DENISE ELLEN DRIVE DEPOT DRIVE DESERT EAGLE DESERT FAGLE DESTRINGS COVE DESTINY DRIVE DEWBERRY COVE DIAMONDWOOD COURT DICKERSON ROAD DODGEN TRAIL (CR155) DOGWOOD TRAIL DOLOMITE DRIVE DOVE DRIVE (CHAPARRAL PARK) DOVE DRIVE (COVES OF CIMARRON) DOVE HOLLOW DRIVE DOVE NEST CIRCLE DOWITCHER CIRCLE DOWITCHER CIRCLE DRAGON RIDGE ROAD	COVES OF CIMARRON SAVANNAH RIDGE HILLSIDE TERRACE GREAT HILLS SHADOW CREEK SHADOW CREEK SHADOW CREEK COTTONWOOD HOLLOW COVES OF CIMARRON SHADOW CREEK RIM ROCK GREEN PASTURES MARLBORO COUNTRY GREEN PASTURES STONEFIELD CHAPARRAL PARK COVES OF CIMARRON DOVE HOLLOW ESTATES DOVE HOLLOW ESTATES LEISUREWOODS SHADOW CREEK	89 90 86 88.5 91 91 82 89 86 95 81 96.5 87.5 96 94 84 91 90.5 71	Normal wear & tear Normal wear & tear		
2 2 2 2 2 2 2 2 2 2 2 2 2 2 2 2 2 2 2	DAYBREAK COVE DAYWOOD DRIVE DENISE ELLEN DRIVE DEPOT DRIVE DESERT EAGLE DESERT SPRINGS COVE DESTINY DRIVE DEWBERRY COVE DIAMONDBACK COVE DIAMONDBACK COVE DIAMONDWOOD COURT DICKERSON ROAD DODGEN TRAIL (CR155) DOGWOOD TRAIL DOLOMITE DRIVE DOVE DRIVE (CHAPARRAL PARK) DOVE DRIVE (COVES OF CIMARRON) DOVE HOLLOW DRIVE DOVE NEST CIRCLE DOWITCHER CIRCLE DRAGON RIDGE ROAD DRYDEN LANE DRYDEN LANE DRYDEN LANE DRYDEN LANE	COVES OF CIMARRON SAVANNAH RIDGE HILLSIDE TERRACE GREAT HILLS SHADOW CREEK SHADOW CREEK SHADOW CREEK COTTONWOOD HOLLOW COVES OF CIMARRON SHADOW CREEK RIM ROCK GREEN PASTURES MARLBORO COUNTRY GREEN PASTURES STONEFIELD CHAPARRAL PARK COVES OF CIMARRON DOVE HOLLOW ESTATES DOVE HOLLOW ESTATES LEISUREWOODS SHADOW CREEK HUNTINGTON ESTATES HUNTINGTON ESTATES	89 90 86 88.5 91 91 82 89 86 95 81 96.5 87.5 96 94 84 91 90.5 71 91 95	Normal wear & tear Normal wear & tear		
2 2 2 2 2 2 2 2 2 2 2 2 2 2 2 2 2 2 2	DAYBREAK COVE DAYWOOD DRIVE DENISE ELLEN DRIVE DENISE ELLEN DRIVE DESERT EAGLE DESERT SPRINGS COVE DESTINY DRIVE DEWBERRY COVE DIAMONDBACK COVE DIAMONDWOOD COURT DICKERSON ROAD DODGEN TRAIL (CR155) DOGWOOD TRAIL DOLOMITE DRIVE DOVE DRIVE (CHAPARRAL PARK) DOVE DRIVE (COVES OF CIMARRON) DOVE HOLLOW DRIVE DOVE NEST CIRCLE DOWITCHER CIRCLE DRAGON RIDGE ROAD DRYDEN LANE DRAGON RIDGE ROAD DRYDEN LANE DRYDEN LANE DRYDEN LANE DRYDEN LANE DRYDEN LANE DRYDEN LANE DRYDEN LANE DRYDEN LANE DRYDEN LANE DRYDEN LANE DRYDEN LANE DRYDEN LANE DRYDEN LANE DRYDEN LANE DRYDEN LANE	COVES OF CIMARRON SAVANNAH RIDGE HILLSIDE TERRACE GREAT HILLS SHADOW CREEK SHADOW CREEK COTTONWOOD HOLLOW COVES OF CIMARRON SHADOW CREEK RIM ROCK GREEN PASTURES MARLBORO COUNTRY GREEN PASTURES STONEFIELD CHAPARRAL PARK COVES OF CIMARRON DOVE HOLLOW ESTATES LEISUREWOODS SHADOW CREEK HUNTINGTON ESTATES HUNTINGTON ESTATES HUNTINGTON ESTATES GREAT HILLS GREAT HILLS	89 90 86 88.5 91 91 82 89 86 95 81 96.5 87.5 96 94 84 91 90.5 71 91 95 92.5 88.5	Normal wear & tear Normal wear & tear		
2 2 2 2 2 2 2 2 2 2 2 2 2 2 2 2 2 2 2	DAYBREAK COVE DAYWOOD DRIVE DENISE ELLEN DRIVE DENISE ELLEN DRIVE DESERT EAGLE DESERT SPRINGS COVE DESTINY DRIVE DEWBERRY COVE DIAMONDBACK COVE DIAMONDBACK COVE DIAMONDWOOD COURT DICKERSON ROAD DODGEN TRAIL (CR155) DOGWOOD TRAIL DOLOMITE DRIVE DOVE DRIVE (CHAPARRAL PARK) DOVE DRIVE (COVES OF CIMARRON) DOVE HOLLOW DRIVE DOVE NEST CIRCLE DOWITCHER CIRCLE DOWITCHER CIRCLE DRAGON RIDGE ROAD DRYDEN LANE DRYDEN LANE DRYDEN LANE DRYDEN LANE DRYDEN LANE DRYDEN LANE DRYDEN LANE DUNLES PASS DUNLEY CERCLE	COVES OF CIMARRON SAVANNAH RIDGE HILLSIDE TERRACE GREAT HILLS SHADOW CREEK SHADOW CREEK COTTONWOOD HOLLOW COVES OF CIMARRON SHADOW CREEK RIM ROCK GREEN PASTURES MARLBORO COUNTRY GREEN PASTURES STONEFIELD CHAPARRAL PARK COVES OF CIMARRON DOVE HOLLOW ESTATES LEISUREWOODS SHADOW CREEK HUNTINGTON ESTATES HUNTINGTON ESTATES HUNTINGTON ESTATES GREAT HILLS COTTONWOOD HOLLOW	89 90 86 88.5 91 91 82 89 86 95 81 96.5 87.5 96 94 84 91 90.5 71 91 95 92.5 88.5	Normal wear & tear Normal wear & tear		
2 2 2 2 2 2 2 2 2 2 2 2 2 2 2 2 2 2 2	DAYBREAK COVE DAYWOOD DRIVE DENISE ELLEN DRIVE DENISE ELLEN DRIVE DESERT EAGLE DESERT SPRINGS COVE DESTINY DRIVE DEWBERRY COVE DIAMONDBACK COVE DIAMONDBACK COVE DIAMONDWOOD COURT DICKERSON ROAD DODGEN TRAIL (CR155) DOGWOOD TRAIL DOLOMITE DRIVE DOVE DRIVE (CHAPARRAL PARK) DOVE DRIVE (COVES OF CIMARRON) DOVE HOLLOW DRIVE DOVE NEST CIRCLE DOWN TORRES DOWN TORRES DOWN TORRES DRYDEN LANE DRYDEN LANE DRYDEN LANE DRYDEN LANE DRYDEN LANE DUNLAP CIRCLE DUNLIAP CIRCLE DUNLIAP CIRCLE	COVES OF CIMARRON SAVANNAH RIDGE HILLSIDE TERRACE GREAT HILLS SHADOW CREEK SHADOW CREEK SHADOW CREEK COTTONWOOD HOLLOW COVES OF CIMARRON SHADOW CREEK RIM ROCK GREEN PASTURES MARLBORO COUNTRY GREEN PASTURES STONEFIELD CHAPARRAL PARK COVES OF CIMARRON DOVE HOLLOW ESTATES DOVE HOLLOW ESTATES LEISUREWOODS SHADOW CREEK HUNTINGTON ESTATES HUNTINGTON ESTATES HUNTINGTON ESTATES GREAT HILLS COTTONWOOD HOLLOW LEISUREWOODS	89 90 86 88.5 91 91 82 89 86 95 81 96.5 87 71	Normal wear & tear Normal wear & tear		
2 2 2 2 2 2 2 2 2 2 2 2 2 2 2 2 2 2 2	DAYBREAK COVE DAYWOOD DRIVE DENISE ELLEN DRIVE DENISE ELLEN DRIVE DESERT EAGLE DESERT SPRINGS COVE DESTINY DRIVE DEWERRY COVE DIAMONDBACK COVE DIAMONDBACK COVE DIAMONDWOOD COURT DICKERSON ROAD DODGEN TRAIL (CRI55) DOGWOOD TRAIL DOLOMITE DRIVE DOVE DRIVE (CHAPARRAL PARK) DOVE DRIVE (COVES OF CIMARRON) DOVE HOLLOW DRIVE DOVE NEST CIRCLE DOWITCHER CIRCLE DRAGON RIDGE ROAD DRYDEN LANE DRYDEN LANE DRYDEN LANE DRYDEN LANE DRYDEN LANE DRYDEN LANE DUNLAP CIRCLE	COVES OF CIMARRON SAVANNAH RIDGE HILLSIDE TERRACE GREAT HILLS SHADOW CREEK SHADOW CREEK COTTONWOOD HOLLOW COVES OF CIMARRON SHADOW CREEK RIM ROCK GREEN PASTURES MARLBORD COUNTRY GREEN PASTURES STONEFIELD CHAPARRAL PARK COVES OF CIMARRON DOVE HOLLOW ESTATES DOVE HOLLOW ESTATES LEISUREWOODS SHADOW CREEK HUNTINGTON ESTATES HUNTINGTON ESTATES HUNTINGTON ESTATES COTTONWOOD HOLLOW LEISUREWOODS SHADOW CREEK HUNTINGTON ESTATES COTTONWOOD HOLLOW LEISUREWOODS SHADOW CREEK HUNTINGTON ESTATES GREAT HILLS COTTONWOOD HOLLOW LEISUREWOODS SHADOW CREEK	89 90 86 88.5 91 91 82 89 86 95 81 96.5 87.5 96 94 84 91 90.5 71 91 95 92.5 88.5 87 71 88.5	Normal wear & tear Normal wear & tear		
2 2 2 2 2 2 2 2 2 2 2 2 2 2 2 2 2 2 2	DAYBREAK COVE DAYWOOD DRIVE DENISE ELLEN DRIVE DENISE ELLEN DRIVE DESERT EAGLE DESERT SPRINGS COVE DESTINY DRIVE DEWBERRY COVE DIAMONDBACK COVE DIAMONDBACK COVE DIAMONDWOOD COURT DICKERSON ROAD DODGEN TRAIL (CR155) DOGWOOD TRAIL DOLOMITE DRIVE DOVE DRIVE (CHAPARRAL PARK) DOVE DRIVE (COVES OF CIMARRON) DOVE HOLLOW DRIVE DOVE NEST CIRCLE DOWN TORRES DOWN TORRES DOWN TORRES DRYDEN LANE DRYDEN LANE DRYDEN LANE DRYDEN LANE DRYDEN LANE DUNLAP CIRCLE DUNLIAP CIRCLE DUNLIAP CIRCLE	COVES OF CIMARRON SAVANNAH RIDGE HILLSIDE TERRACE GREAT HILLS SHADOW CREEK SHADOW CREEK SHADOW CREEK COTTONWOOD HOLLOW COVES OF CIMARRON SHADOW CREEK RIM ROCK GREEN PASTURES MARLBORO COUNTRY GREEN PASTURES STONEFIELD CHAPARRAL PARK COVES OF CIMARRON DOVE HOLLOW ESTATES DOVE HOLLOW ESTATES LEISUREWOODS SHADOW CREEK HUNTINGTON ESTATES HUNTINGTON ESTATES HUNTINGTON ESTATES GREAT HILLS COTTONWOOD HOLLOW LEISUREWOODS	89 90 86 88.5 91 91 82 89 86 95 81 96.5 87 71	Normal wear & tear Normal wear & tear		
2 2 2 2 2 2 2 2 2 2 2 2 2 2 2 2 2 2 2	DAYBREAK COVE DAYWOOD DRIVE DENISE ELLEN DRIVE DENISE ELLEN DRIVE DESERT EAGLE DESERT SPRINGS COVE DESTINY DRIVE DEWBERRY COVE DIAMONDBACK COVE DIAMONDWOOD COURT DICKERSON ROAD DODGEN TRAIL (CR155) DOGWOOD TRAIL DOLOMITE DRIVE DOVE DRIVE (CHAPARRAL PARK) DOVE DRIVE (COVES OF CIMARRON) DOVE BRIVE (COVES OF CIMARRON) DOVE HOLLOW DRIVE DOVE NEST CIRCLE DOWITCHER CIRCLE DOWITCHER CIRCLE DRAGON RIDGE ROAD DRYDEN LANE DRYDEN LAN	COVES OF CIMARRON SAVANNAH RIDGE HILLSIDE TERRACE GREAT HILLS SHADOW CREEK SHADOW CREEK COTTONWOOD HOLLOW COVES OF CIMARRON SHADOW CREEK RIM ROCK GREEN PASTURES MARLBORO COUNTRY GREEN PASTURES STONEFIELD CHAPARRAL PARK COVES OF CIMARRON DOVE HOLLOW ESTATES LEISUREWOODS SHADOW CREEK HUNTINGTON ESTATES HUNTINGTON ESTATES GREAT HILLS COTTONWOOD HOLLOW LEISUREWOODS SHADOW CREEK GREAT HILLS COTTONWOOD HOLLOW LEISUREWOODS SHADOW CREEK COTTONWOOD HOLLOW LEISUREWOODS SHADOW CREEK COTTONWOOD HOLLOW LEISUREWOODS SHADOW CREEK CIMARRON PARK	89 90 86 88.5 91 91 82 89 86 95 81 96.5 87.5 96 94 84 91 90.5 71 91 95 92.5 88.5 87 71 88.5 79.5	Normal wear & tear Normal wear & tear		
2 2 2 2 2 2 2 2 2 2 2 2 2 2 2 2 2 2 2	DAYBREAK COVE DAYWOOD DRIVE DENISE FLIEN DRIVE DENISE FLIEN DRIVE DESERT EAGLE DESERT SPRINGS COVE DESTINY DRIVE DEWBERRY COVE DIAMONDBACK COVE DIAMONDBACK COVE DIAMONDWOOD COURT DICKERSON ROAD DODGEN TRAIL (CR155) DOGWOOD TRAIL DOLOMITE DRIVE DOVE DRIVE (CHAPARRAL PARK) DOVE DRIVE (COVES OF CIMARRON) DOVE HOLLOW DRIVE DOVE NEST CIRCLE DOWITCHER CIRCLE DRAGON RIDGE ROAD DRYDEN LANE DRYDEN LANE DRYDEN LANE DRYDEN LANE DUNLAP CIRCLE DUNLIN DRIVE EAGLE BROOK LANE	COVES OF CIMARRON SAVANNAH RIDGE HILLSIDE TERRACE GREAT HILLS SHADOW CREEK SHADOW CREEK COTTONWOOD HOLLOW COVES OF CIMARRON SHADOW CREEK RIM ROCK GREEN PASTURES MARLBORO COUNTRY GREEN PASTURES STONEFIELD CHAPARRAL PARK COVES OF CIMARRON DOVE HOLLOW ESTATES LIEISUREWOODS SHADOW CREEK HUNTINGTON ESTATES HUNTINGTON ESTATES GREAT HILLS COTTONWOOD HOLLOW LEISUREWOODS SHADOW CREEK COVES OF CIMARRON DOVE HOLLOW ESTATES LEISUREWOODS SHADOW CREEK CONTON ESTATES HUNTINGTON ESTATES HUNTINGTON ESTATES HUNTINGTON ESTATES GREAT HILLS COTTONWOOD HOLLOW LEISUREWOODS SHADOW CREEK CIMARRON PARK CIMARRON PARK	89 90 86 88.5 91 91 82 89 86 95 81 96.5 87.5 96 94 84 91 90.5 71 91 92.5 88.5 87 71 88.5 79.5 86.5	Normal wear & tear Normal wear & tear		
2 2 2 2 2 2 2 2 2 2 2 2 2 2 2 2 2 2 2	DAYBREAK COVE DAYWOOD DRIVE DENISE ELLEN DRIVE DENISE ELLEN DRIVE DESERT EAGLE DESERT SPRINGS COVE DESTINY DRIVE DEWERRY COVE DIAMONDBACK COVE DIAMONDBACK COVE DIAMONDWOOD COURT DICKERSON ROAD DODGEN TRAIL (CRI55) DOGWOOD TRAIL DOLOMITE DRIVE DOVE DRIVE (CHAPARRAL PARK) DOVE DRIVE (COVES OF CIMARRON) DOVE HOLLOW DRIVE DOVE NEST CIRCLE DOWITCHER CIRCLE DRAGON RIDGE ROAD DRYDEN LANE DRYDEN LANE DRYDEN LANE DRYDEN LANE DRYDEN LANE DRYDEN LANE DRYDEN CIRCLE DUNLIN DRIVE EAGLE BROOK LANE EAGLE REST DRIVE ECHO COVE ECHO COVE	COVES OF CIMARRON SAVANNAH RIDGE HILLSIDE TERRACE GREAT HILLS SHADOW CREEK SHADOW CREEK COTTONWOOD HOLLOW COVES OF CIMARRON SHADOW CREEK RIM ROCK GREEN PASTURES MARLBORD COUNTRY GREEN PASTURES STONEFIELD CHAPARRAL PARK COVES OF CIMARRON DOVE HOLLOW ESTATES LEISUREWOODS SHADOW CREEK HUNTINGTON ESTATES HUNTINGTON ESTATES HUNTINGTON ESTATES COTTONWOOD HOLLOW LEISUREWOODS SHADOW CREEK HUNTINGTON ESTATES HUNTINGTON ESTATES COTTONWOOD HOLLOW LEISUREWOODS SHADOW CREEK CIMARRON PARK CIMARRON PARK CIMARRON PARK CIMARRON PARK	89 90 86 88.5 91 91 82 89 86 95 81 96.5 87.5 96 94 84 91 90.5 71 91 95 92.5 88.5 87 71 88.5 79.5 86.5	Normal wear & tear Normal wear & tear		
2 2 2 2 2 2 2 2 2 2 2 2 2 2 2 2 2 2 2	DAYBREAK COVE DAYWOOD DRIVE DENISE ELLEN DRIVE DENISE ELLEN DRIVE DESERT EAGLE DESERT SPRINGS COVE DESTINY DRIVE DEWBERRY COVE DIAMONDOBACK COVE DIAMONDOBACK COVE DIAMONDOBACK COVE DIAMONDO COURT DICKERSON ROAD DODGEN TRAIL (CR155) DOGWOOD TRAIL DOLOMITE DRIVE DOVE DRIVE (CHAPARRAL PARK) DOVE DRIVE (COVES OF CIMARRON) DOVE HOLLOW DRIVE DOVE NEST CIRCLE DOWITCHER CIRCLE DOWITCHER CIRCLE DRAGON RIDGE ROAD DRYDEN LANE EAGLE BROOK LANE EAGLE REST DRIVE ECHO COVE ELLIOTT RANCH ROAD	COVES OF CIMARRON SAVANNAH RIDGE HILLSIDE TERRACE GREAT HILLS SHADOW CREEK SHADOW CREEK COTTONWOOD HOLLOW COVES OF CIMARRON SHADOW CREEK RIM ROCK GREEN PASTURES MARLBORO COUNTRY GREEN PASTURES STONEFIELD CHAPARRAL PARK COVES OF CIMARRON DOVE HOLLOW ESTATES LIEISUREWOODS SHADOW CREEK HUNTINGTON ESTATES HUNTINGTON ESTATES GREAT HILLS COTTONWOOD HOLLOW LEISUREWOODS SHADOW CREEK COVES OF CIMARRON DOVE HOLLOW ESTATES LEISUREWOODS SHADOW CREEK CONTON ESTATES HUNTINGTON ESTATES HUNTINGTON ESTATES HUNTINGTON ESTATES GREAT HILLS COTTONWOOD HOLLOW LEISUREWOODS SHADOW CREEK CIMARRON PARK CIMARRON PARK	89 90 86 88.5 91 91 91 82 89 86 95 81 96.5 87.5 96 94 84 91 90.5 71 91 95 92.5 88.5 87 71 88.5 79.5 86.5 81.5	Normal wear & tear Normal wear & tear		
2 2 2 2 2 2 2 2 2 2 2 2 2 2 2 2 2 2 2	DAYBREAK COVE DAYWOOD DRIVE DENISE ELLEN DRIVE DENISE ELLEN DRIVE DESERT EAGLE DESERT SPRINGS COVE DESTINY DRIVE DEWERRY COVE DIAMONDBACK COVE DIAMONDBACK COVE DIAMONDWOOD COURT DICKERSON ROAD DODGEN TRAIL (CRI55) DOGWOOD TRAIL DOLOMITE DRIVE DOVE DRIVE (CHAPARRAL PARK) DOVE DRIVE (COVES OF CIMARRON) DOVE HOLLOW DRIVE DOVE NEST CIRCLE DOWITCHER CIRCLE DRAGON RIDGE ROAD DRYDEN LANE DRYDEN LANE DRYDEN LANE DRYDEN LANE DRYDEN LANE DRYDEN LANE DRYDEN CIRCLE DUNLIN DRIVE EAGLE BROOK LANE EAGLE REST DRIVE ECHO COVE ECHO COVE	COVES OF CIMARRON SAVANNAH RIDGE HILLSIDE TERRACE GREAT HILLS SHADOW CREEK SHADOW CREEK COTTONWOOD HOLLOW COVES OF CIMARRON SHADOW CREEK RIM ROCK GREEN PASTURES MARLBORD COUNTRY GREEN PASTURES STONEFIELD CHAPARRAL PARK COVES OF CIMARRON DOVE HOLLOW ESTATES LEISUREWOODS SHADOW CREEK HUNTINGTON ESTATES HUNTINGTON ESTATES HUNTINGTON ESTATES COTTONWOOD HOLLOW LEISUREWOODS SHADOW CREEK HUNTINGTON ESTATES HUNTINGTON ESTATES COTTONWOOD HOLLOW LEISUREWOODS SHADOW CREEK CIMARRON PARK CIMARRON PARK CIMARRON PARK CIMARRON PARK	89 90 86 88.5 91 91 82 89 86 95 81 96.5 87.5 96 94 84 91 90.5 71 91 95 92.5 88.5 87 71 88.5 79.5 86.5	Normal wear & tear Normal wear & tear		

2 FAME DEDUCE CAMPACH CONTROL CAMPACH CO	KE ROAD (CR300)		81.5	Normal wear & tear	1	
2		OAKMONIT ESTATES				
2 FIRE CROCKET PROPER 2 FIRE CROCKET PROPER 2 FIRE CROCKET PROPER 3 RECTURN CROCKET AND CROCKET PROPERTY CROC						
PRIFY COPT				+		
2 FAMOSTONE INSILE						
2						
1.						
Continued and American Continued C						
2 FOSTER PAPER (CRISES)						
2 TOX INCLINY	LSTONE TRAIL	STONEFIELD	96	Normal wear & tear		
2 FORCION DRIVE VILLEGA EL MADADON MODIUS 77 Normal ward & bade	R PLACE (CR125)		86	Normal wear & tear		
2 FORCION DRIVE VILLEGA EL MADADON MODIUS 77 Normal ward & bade	OLLOW	COVES OF CIMARRON	89	Normal wear & tear		i
2 PRICEOUR SOAD DOCK INCLOW ESTATES 27 Normal work & both						İ
2 GRISTON INDICTIONS						1
2 GOTORNI ROAD CRITERITY SAVAMANI RIDGE		BOVE HOLLOW COMMED				
2 SOLDER COVER SAVAMMAN REGICE 90 Normal sour & four						
2 GOLDENTE'S (CRICE) IT SUPERADOONS 21 Normal woar & land		CAVANNALI DIDCE				+
2 GRAFF ROSTURES ST.						+
2 GERER PASTURES DRIVE GEREN PASTURES 91 Normal work & law		LEISUREWOODS		+		
2 GREENFELD ROAD						
2 GREFANILL COURT BINT IRRE ESTATAS 77 Normal woar & base		GREEN PASTURES				
2 GRIST MILE ROAD CRISTS)	IFIELD ROAD	GREEN PASTURES	79.5	Normal wear & tear		
2 GROWE LANE	IHILL COURT	BENT TREE ESTATES	77	Normal wear & tear		
2 GROVE LANE						
2 CANSMITH BRIVE SOUTHWEST TERRITORY 99 Normal water & lost		SHADY GROVE				1
2 MARION LODP (CRS11)						+
2 HATTERS COVE		SOUTHWEST TERRITORY				+
2						
2						1
2 MAYS YOUTH DRIVE		COPPER HILLS				
2 MAZELMIT COURT RIM BOCK 95 Normal wear & tear		RIM ROCK				
2	YOUTH DRIVE		83	Normal wear & tear		
2	NUT COURT	RIM ROCK	95	Normal wear & tear		
2	SUNSHINE WAY	SUNFIELD	91	Normal wear & tear		İ
PEICEMPEICH LANE (CRES) (PCT. 2)						İ
2		THE TOOK			2 - 9'x6' precast concrete multiple box culverts	7
2		SHADOW CREEK				· ·
2		STADOW ORLER				
Part HILLSIDE TRENEC (CRT32) HILLSIDE TERRACE 88.5 Normal weer & foar 2.7 Mortal weer & foar 2.7 Mortal weer & foar 3.7 Mortal weer & foar 2.7 Mortal wee		CDEEN DASTUDES				
2						+
2		HILLSIDE TERRACE			2 7/v4/ proport concrete multiple how sulverte	7
HONEY GOVES COURT NEMOWOR AT BUDA 96 Normal wear & tear		LILL CIDE TERRACE			3 - 7 x4 precast concrete multiple box culverts	/
2 HONEY LOCUST COURT RIM ROCK 95 Normal wear & tear						
2 HOPE POND WALLEY MEADOWS AT BUDA 91 Normal wear & tear			96			
2						
2						
2 HUBER LANE HUBER ESTATES 79.5 Normal wear & tear 2 HUMMINGBIRO ROAD CHAPARRAL PARK 86.5 Normal wear & tear 2 HUNT LANE CIMARRON PARK 80.5 Normal wear & tear 2 HUNTER CREEK COVE SHADOW CREK 91 Normal wear & tear 2 HUNTER CREEK COVE SHADOW CREK 91 Normal wear & tear 2 HUNTER CREEK COVE SHADOW CREK 91 Normal wear & tear 2 HV ROAD (CR147) MARLBORO COUNTRY 96.5 Normal wear & tear 2 INA COURT HIDDEN OAKS 92 Normal wear & tear 2 INDIAN CREEK ROAD INDIAN CREEK RANCH 93 Normal wear & tear 2 JACK RABBIT LANE SHADOW CREEK 85.5 Normal wear & tear 2 JAKETE DRIVE HIDDEN OAKS 92 Normal wear & tear 2 JANEZET DRIVE GREEN PASTURES 86 Normal wear & tear 2 JASPER TRAIL STOMEFIELD 96 Normal wear & tear						
2 HUMNINGBIRD ROAD CHAPARRAL PARK B. 6.5 Normal wear & tear 2 HUNTER CREEK COVE SHADOW CREEK 91 Normal wear & tear 2 HUNTER CREEK COVE SHADOW CREEK 91 Normal wear & tear 2 HY ROAD (CR147) MAREBORD COUNTRY 96.5 Normal wear & tear 2 IND AUXING REEK ROAD 1 INDIAN CREEK ROAD 1 INDIAN CREEK ROAD 1 INDIAN CREEK ROAD 1 INDIAN CREEK ROAD 2 JACK RABRIT LANE 3 SHADOW CREEK 88.5 Normal wear & tear 3 JACK RABRIT LANE 2 JANETTE DRIVE 1 HIDDEN OAKS 9 NORMAL WEAR & tear 2 JANETTE DRIVE 1 GREEN PASTURES 8 NORMAL WEAR & tear 2 JASPER TRAIL 1 STONEFIELD 96 NORMAL WEAR & tear 2 JERNYS LANE (CR143) 1 HAYS COUNTRY OAKS 8 NORMAL WEAR & tear 2 JIMMY COUNT 2 JIMMY COUNT 3 GREEN PASTURES 8 NORMAL WEAR & tear 3 JOHNNY HALL DRIVE 4 HIDDEN OAKS 9 NORMAL WEAR & tear 4 JOHNNY HALL DRIVE 4 HIDDEN OAKS 9 NORMAL WEAR & tear 4 JOHNNY HALL DRIVE 4 HIDDEN OAKS 7 NORMAL WEAR & tear 4 JOHNNY HALL DRIVE 4 HIDDEN OAKS 7 NORMAL WEAR & tear 4 JOHNNY HALL DRIVE 5 NORMAL WEAR & tear 4 LEISUREWOODS 7 NORMAL WEAR & tear 4 KELLY SMITH LANE (CR149) 4 HUBER ESTATES 7 NORMAL WEAR & tear 4 KELLY SMITH LANE (CR149) 5 NORMAL WEAR & tear 5 NORMAL WEAR & tear 6 NORMAL WEAR & tear 7 NORMAL WEAR & tear 7 NORMAL WEAR & tear 7 NORMAL WEAR & tear 8 NORMAL WEAR & tear 8 NORMAL WEAR & tear 9 NORMAL WEAR & tear						
2			79.5	Normal wear & tear		
2	INGBIRD ROAD	CHAPARRAL PARK	86.5	Normal wear & tear		
HUNTER CREEK COVE	LANE	CIMARRON PARK	80.5	Normal wear & tear		
2						1
INDIA COURT						+
2						_
2						_
2 JANETTE DRIVE HIDDEN OAKS 9.2 Normal wear & tear 2 JANET DRIVE GREEN PASTURES 86 Normal wear & tear 2 JASPER TRAIL STONEFIELD 96 Normal wear & tear 2 JENNIFER DRIVE GREEN PASTURES 86 Normal wear & tear 2 JENNIFER DRIVE GREEN PASTURES 86 Normal wear & tear 2 JERRYS LANE (CR143) HAYS COUNTRY OAKS 85 Normal wear & tear 2 JIMMY COURT GREAT HILLS 88.5 Normal wear & tear 2 JOE ROBINSON DRIVE CREEK LANDING 74.5 Normal wear & tear 2 JOHNNY HALL DRIVE HIDDEN OAKS 92 Normal wear & tear 2 JOHNNY HALL DRIVE HIDDEN OAKS 92 Normal wear & tear 2 KALLER COURT HUBER ESTATES 79.5 Normal wear & tear 2 KELLER COURT HUBER ESTATES 79.5 Normal wear & tear 2 KILDEER DRIVE LEISUREWOODS 71 Normal wear & tear 2 KINGLET CIRCLE LEISUREWOODS 71 Normal wear & tear 2 KINGS RIGGE DRIVE HILLSIDE TERRACE 87.5 NORMAL wear & tear 2 KINGS RIGGE DRIVE HILLSIDE TERRACE 87.5 NORMAL wear & tear 2 LAKELAND DRIVE GREEN PASTURES 91 NORMAL wear & tear 3 LAKELAND DRIVE GREEN PASTURES 91 NORMAL wear & tear 4 LAMES RIGGE DRIVE GREEN PASTURES 91 NORMAL wear & tear 5 LAKELAND DRIVE GREEN PASTURES 91 NORMAL wear & tear 5 LAKELAND DRIVE GREEN PASTURES 91 NORMAL wear & tear 6 LAMES TRAIL MARLBORD COUNTRY 99 NORMAL wear & tear 7 LAMES TRAIL MARLBORD COUNTRY 99 NORMAL wear & tear 8 NORMAL wear & tear 8 NORMAL wear & tear 8 NORMAL wear & tear 8 S. NORMAL wear & tear 8 S. NORMAL wear & tear 8 S. NORMAL wear & tear 8 S. NORMAL wear & tear 8 S. NORMAL wear & tear 8 S. NORMAL wear & tear 8 S. NORMAL wear & tear 8 S. NORMAL wear & tear 9 S. NORMAL wear & tear 9 S. NORMAL wear & tear 9 S. NORMAL wear & tear 9 S. NORMAL wear & tear 9 S. NORMAL wear & tear 9 S. NORMAL wear & tear 9 S. NORMAL wear & tear 9 S. NORMAL wear & tear 9 S. NORMAL wear & tear 9 S. NORMAL wear & tear 9 S. NORMAL wear & tear 9 S. NORMAL wear & tear 9 S. NORMAL wear & tear 9 S. NORMAL wear & tear 9 S. NORMAL wear & tear 9 S. NORMAL wear & tear 9 S. NORMAL wear & tear 9 S. NORMAL WARLBORD COUNTRY 99 NORMAL wear & tear 9 NORMAL WARLBORD COUNTRY 99 NORMAL wear & tear						+
2 JANZET DRIVE GREEN PASTURES 86 Normal wear & tear 2 JASPER TRAIL STONEFIELD 96 Normal wear & tear 2 JENNIFER DRIVE GREEN PASTURES 86 Normal wear & tear 2 JENNIFER DRIVE GREEN PASTURES 86 Normal wear & tear 2 JERRYS LANE (CR143) HAYS COUNTRY OAKS 85 Normal wear & tear 2 JIMMY COURT GREAT HILLS 88.5 Normal wear & tear 2 JOE ROBINSON DRIVE CREEKS LANDING 74.5 Normal wear & tear 2 JOHNNY HALL DRIVE HIDDEN OAKS 92 Normal wear & tear 2 JOHNNY HALL DRIVE HIDDEN OAKS 92 Normal wear & tear 4 KELLER COURT HUBER ESTATES 79.5 Normal wear & tear 4 KELLER COURT HUBER ESTATES 79.5 Normal wear & tear 4 KELLER COURT HUBER ESTATES 79.5 Normal wear & tear 4 KILDEER DRIVE LEISUREWOODS 71 Normal wear & tear 4 KINGLET CIRCLE LEISUREWOODS 71 Normal wear & tear 4 KINGLET CIRCLE LEISUREWOODS 71 Normal wear & tear 4 KINGLET CIRCLE LEISUREWOODS 71 Normal wear & tear 5 KINGLET CIRCLE SHADOW CREEK 88.5 Normal wear & tear 6 KINGLET CIRCLE SHADOW CREEK 88.5 Normal wear & tear 7 LAKELAND DRIVE GREEN PASTURES 91 Normal wear & tear 8 LAKELAND DRIVE GREEN PASTURES 91 Normal wear & tear 9 LAKELAND DRIVE (CR307) CIMARRON PARK 81.5 Normal wear & tear 9 LAMBS TRAIL MARLBORO COUNTRY 99 Normal wear & tear 9 LANDS AND NORMAL WARLBORD COUNTRY 99 Normal wear & tear 1 LANDS LANE AND NORMAL WARLBORD COUNTRY 99 Normal wear & tear 1 LANDS LANE AND NORMAL WARLBORD COUNTRY 99 Normal wear & tear 1 LANDS LANE AND NORMAL WARLBORD COUNTRY 99 Normal wear & tear 1 LANDS LANE AND NORMAL WARLBORD COUNTRY 99 NORMAL WEAR & tear 1 LANDS LANE AND NORMAL WARLBORD COUNTRY 99 NORMAL WEAR & tear 1 LANDS LANE AND NORMAL WARLBORD COUNTRY 99 NORMAL WEAR & tear 1 LANDS LANE AND NORMAL WARLBORD COUNTRY 99 NORMAL WEAR & tear 2 LANDS LANE AND NORMAL WARLBORD COUNTRY 99 NORMAL WEAR & tear						+
2 JASPER TRAIL 2 JENNIFER DRIVE 3 GREN PASTURES 4 RESPANDING 4 JENNIFER DRIVE 5 GREN PASTURES 5 ROUNTRY OAKS 6 Normal wear & tear 2 JERRYS LANE (CR143) 6 HAYS COUNTRY OAKS 7 Normal wear & tear 2 JIMMY COURT 6 GREAT HILLS 7 Normal wear & tear 2 JOE ROBINSON DRIVE 7 LOST OAKS 7 Normal wear & tear 2 JOHNNY HALL DRIVE 7 HIDDEN OAKS 7 PO NORMAL DRIVE 8 NORMAL WEAR & TEAR 2 KAI VISTA DRIVE 8 NORMAL WEAR & TEAR 2 KELLY SMITH LANE (CR149) 8 NORMAL WEAR & TEAR 2 KILDEER DRIVE 8 LEISUREWOODS 7 NORMAL WEAR & TEAR 2 KINGS RIDGE DRIVE 8 SHADOW CREEK 8 SHADOW C						
2			86			1
2 JERRYS LANE (CR143) HAYS COUNTRY OAKS 85 Normal wear & tear 2 JIMMY COURT GREAT HILLS 88.5 Normal wear & tear 2 JOE ROBINSON DRIVE CREEKS LANDING 74.5 Normal wear & tear 2 JOHNNY HALL DRIVE HIDDEN OAKS 92 Normal wear & tear 2 KAL VISTA DRIVE 85 NOrmal wear & tear 2 KELLER COURT HUBER ESTATES 79.5 Normal wear & tear 2 KELLER COURT HUBER ESTATES 79.5 Normal wear & tear 2 KELLER COURT HUBER ESTATES 79.5 Normal wear & tear 2 KILDEER DRIVE LEISUREWOODS 71 Normal wear & tear 2 KINDEET DRIVE LEISUREWOODS 71 Normal wear & tear 2 KINDET CIRCLE LEISUREWOODS 71 Normal wear & tear 2 KINDER DRIVE SHADOW CREEK 88.5 Normal wear & tear 2 KINDER DRIVE SHADOW CREEK 88.5 Normal wear & tear 2 LAKELAND DRIVE GREEN PASTURES 91 Normal wear & tear 2 LAKELAND DRIVE GREEN PASTURES 91 Normal wear & tear 3 LAKEWOOD DRIVE (CR307) CIMARRON PARK 81.5 Normal wear & tear 4 LAMBS TRAIL MARLBORG COUNTRY 99 Normal wear & tear 4 LANTANA TRAIL COVES OF CIMARRON 89 Normal wear & tear						
2		GREEN PASTURES				
2		HAYS COUNTRY OAKS				
2		GREAT HILLS				
2 JOHNNY HALL DRIVE HIDDEN OAKS 92 Normal wear & tear 2 KAL VISTA DRIVE 85 Normal wear & tear 2 KELLER COURT HUBER ESTATES 79.5 Normal wear & tear 2 KELLY SMITH LANE (CR149) 81 Normal wear & tear 2 KILDEER DRIVE LEISUREWOODS 71 Normal wear & tear 2 KINGLET CIRCLE LEISUREWOODS 71 Normal wear & tear 2 KINGS RIDGE DRIVE SHADOW CREK 88.5 Normal wear & tear 2 KINGS RIDGE DRIVE SHADOW CREK 88.5 Normal wear & tear 2 KINGX DRIVE HILLSIDE TERRACE 87.5 Normal wear & tear 2 LAKELAND DRIVE GREEN PASTURES 91 Normal wear & tear 2 LAKEWOOD DRIVE (CR307) CIMARRON PARK 81.5 Normal wear & tear 2 LAMBS TRAIL MARLBORG COUNTRY 99 Normal wear & tear 2 LANES TRAIL MARLBORG COUNTRY 99 Normal wear & tear 2 LANTANA TRAIL COVES OF CIMARRON 89 Normal wear & tear	DBINSON DRIVE	CREEKS LANDING	74.5	Normal wear & tear		
2 KAI VISTA DRIVE 85 Normal wear & tear 2 KELLER COURT HUBER ESTATES 79.5 Normal wear & tear 2 KELLEY SMITH LANE (CR149) 81 Normal wear & tear 2 KILDER DRIVE LEISUREWOODS 71 Normal wear & tear 2 KINGLET CIRCLE LEISUREWOODS 71 Normal wear & tear 2 KINGS RIDGE DRIVE SHADOW CREEK 88.5 Normal wear & tear 2 KINGS RIDGE DRIVE SHADOW CREEK 88.5 Normal wear & tear 2 KINGX DRIVE HILLSIDE TERRACE 87.5 Normal wear & tear 2 LAKELAND DRIVE GREEN PASTURES 91 Normal wear & tear 2 LAKELAOO DRIVE (CR307) CIMARRON PARK 81.5 Normal wear & tear 3-simple-span prestressed concrete I-beam bridge 2 LAMBS TRAIL MARLBORO COUNTRY 99 Normal wear & tear 2 LANES LANE BRUSHY CREEK 83.5 Normal wear & tear 2 LANES LANE BRUSHY CREEK 83.5 Normal wea	IY HALL DRIVE	HIDDEN OAKS				
2 KELLER COURT HUBER ESTATES 79.5 Normal wear & tear 2 KELLY SMITH LANE (CR149) 81 Normal wear & tear 2 KILDER DRIVE LEISUREWOODS 71 Normal wear & tear 2 KINGLET CIRCLE LEISUREWOODS 71 Normal wear & tear 2 KINGS RIDGE DRIVE SHADOW CREK 88.5 Normal wear & tear 2 KNOX DRIVE HILLSIDE TERRACE 87.5 Normal wear & tear 2 LAKELAND DRIVE GREEN PASTURES 91 Normal wear & tear 2 LAKEWOOD DRIVE (CR307) CIMARRON PARK 81.5 Normal wear & tear 2 LAMBS TRAIL MARLBORO COUNTRY 99 Normal wear & tear 2 LANES LANE BRUSHY CREEK 83.5 Normal wear & tear 2 LANTANA TRAIL COVES OF CIMARRON 89 Normal wear & tear						
2 KILLY SMITH LANE (CR149) 2 KILDEER DRIVE 4 LEISUREWOODS 71 Normal wear & tear 71 Normal wear & tear 71 Normal wear & tear 72 KINGLET CIRCLE 73 KINGS RIDGE DRIVE 74 KINGS RIDGE DRIVE 75 KINGS RIDGE DRIVE 76 KNOX DRIVE 77 NORMAL wear & tear 77 NORMAL wear & tear 78 NORMAL wear & tear 79 NORMAL wear & tear 70 NORMAL wear & tear 70 NORMAL wear & tear 71 NORMAL wear & tear 71 NORMAL wear & tear 71 NORMAL wear & tear 71 NORMAL wear & tear 72 KNOX DRIVE 73 NORMAL wear & tear 74 NORMAL wear & tear 75 NORMAL wear & tear 76 NORMAL wear & tear & 3-simple-span prestressed concrete I-beam bridge 77 NORMAL wear & tear & 3-simple-span prestressed concrete I-beam bridge 78 NORMAL wear & tear & 3-simple-span prestressed concrete I-beam bridge 79 NORMAL wear & tear & 3-simple-span prestressed concrete I-beam bridge 70 NORMAL wear & tear & 3-simple-span prestressed concrete I-beam bridge 71 NORMAL wear & tear & 3-simple-span prestressed concrete I-beam bridge 79 NORMAL wear & tear & 3-simple-span prestressed concrete I-beam bridge 81 NORMAL wear & tear & 3-simple-span prestressed concrete I-beam bridge 81 NORMAL wear & tear & 3-simple-span prestressed concrete I-beam bridge 82 LAMES TRAIL WARLBORD COUNTRY & 99 NORMAL wear & tear & 4-simple-span prestressed concrete I-beam bridge 83 NORMAL wear & tear & 4-simple-span prestressed concrete I-beam bridge 84 NORMAL wear & tear & 4-simple-span prestressed concrete I-beam bridge 85 NORMAL wear & tear & 4-simple-span prestressed concrete I-beam bridge 86 NORMAL wear & tear & 4-simple-span prestressed concrete I-beam bridge 87 NORMAL wear & tear & 4-simple-span prestressed concrete I-beam bridge 88 NORMAL wear & tear & 4-simple-span prestressed concrete I-beam bridge 88 NORMAL wear & tear & 4-simple-span prestressed concrete I-beam bridge		HUBER ESTATES				1
2 KILDEER DRIVE LEISUREWOODS 71 Normal wear & tear 2 KINGLET CIRCLE LEISUREWOODS 71 Normal wear & tear 2 KINGS RIDGE DRIVE SHADOW CREEK 88.5 Normal wear & tear 2 KNOX DRIVE HILLSIDE TERRACE 87.5 Normal wear & tear 2 LAKELAND DRIVE GREEN PASTURES 91 Normal wear & tear 2 LAKEWOOD DRIVE (CR307) CIMARRON PARK 81.5 Normal wear & tear 2 LAMBS TRAIL MARLBORO COUNTRY 99 Normal wear & tear 2 LANES LANE BRUSHY CREEK 83.5 Normal wear & tear 2 LANTANA TRAIL COVES OF CIMARRON 89 Normal wear & tear						1
2 KINGLET CIRCLE LEISUREWOODS 71 Normal wear & tear 2 KINGS RIDGE DRIVE SHADDW CREEK 88.5 Normal wear & tear 2 KNOX DRIVE HILLSIDE TERRACE 87.5 Normal wear & tear 2 LAKELAND DRIVE GREEN PASTURES 91 Normal wear & tear 2 LAKEWOOD DRIVE (CR307) CIMARRON PARK 81.5 Normal wear & tear 2 LAMBS TRAIL MARLBORO COUNTRY 99 Normal wear & tear 2 LANES LANE BRUSHY CREEK 83.5 Normal wear & tear 2 LANTANA TRAIL COVES OF CIMARRON 89 Normal wear & tear		LEISUREWOODS				+
2 KINGS RIDGE DRIVE SHADOW CREEK 88.5 Normal wear & tear 2 KNOX DRIVE HILLSIDE TERRACE 87.5 Normal wear & tear 2 LAKELAND DRIVE GREEN PASTURES 91 Normal wear & tear 2 LAKEWOOD DRIVE (CR307) CIMARRON PARK 81.5 Normal wear & tear 2 LAMBS TRAIL MARLBORO COUNTRY 99 Normal wear & tear 2 LANES LANE BRUSHY CREEK 83.5 Normal wear & tear 2 LANTANA TRAIL COVES OF CIMARRON 89 Normal wear & tear						1
2 KNOX DRIVE HILLSIDE TERRACE 87.5 Normal wear & tear 2 LAKELAND DRIVE GREEN PASTURES 91 Normal wear & tear 2 LAKEWOOD DRIVE (CR307) CIMARRON PARK 81.5 Normal wear & tear 3-simple-span prestressed concrete I-beam bridge 2 LAMBS TRAIL MARLBORO COUNTRY 99 Normal wear & tear 2 LANES LANE BRUSHY CREEK 83.5 Normal wear & tear 2 LANTANA TRAIL COVES OF CIMARRON 89 Normal wear & tear						+
2 LAKELAND DRIVE GREEN PASTURES 91 Normal wear & tear 2 LAKEWOOD DRIVE (CR307) CIMARRON PARK 81.5 Normal wear & tear 3-simple-span prestressed concrete I-beam bridge 2 LAMBS TRAIL MARLBORO COUNTRY 99 Normal wear & tear 2 LANES LANE BRUSHY CREEK 83.5 Normal wear & tear 2 LANTANA TRAIL COVES OF CIMARRON 89 Normal wear & tear						
2 LAKEWOOD DRIVE (CR307) CIMARRON PARK 81.5 Normal wear & tear 3-simple-span prestressed concrete I-beam bridge 2 LAMBS TRAIL MARLBORG COUNTRY 99 Normal wear & tear 2 LANES LANE BRUSHY CREEK 83.5 Normal wear & tear 2 LANTANA TRAIL COVES OF CIMARRON 89 Normal wear & tear						1
2 LAMBS TRAIL MARLBORO COUNTRY 99 Normal wear & tear 2 LANES LANE BRUSHY CREEK 83.5 Normal wear & tear 2 LANTANA TRAIL COVES OF CIMARRON 89 Normal wear & tear				Normal wear & tear		<u> </u>
2 LAMBS TRAIL MARLBORO COUNTRY 99 Normal wear & tear 2 LANES LANE BRUSHY CREEK 83.5 Normal wear & tear 2 LANTANA TRAIL COVES OF CIMARRON 89 Normal wear & tear	OOD DRIVE (CR307)	CIMARRON PARK		Normal wear & tear	3-simple-span prestressed concrete I-beam bridge	7
2 LANES LANE BRUSHY CREEK 83.5 Normal wear & tear 2 LANTANA TRAIL COVES OF CIMARRON 89 Normal wear & tear					l	
2 LANTANA TRAIL COVES OF CIMARRON 89 Normal wear & tear			83.5			
						1
	DESCRIPTION OF THE PROPERTY OF					+
2 LARKSPUR LANE COVES OF CIMARRON 86.5 Normal wear & tear		COVEC OF CHARDOON	0/ 5	Manuscraft and an O. C.		

2	LAUREL COVE	COVES OF CIMARRON	86.5	Normal wear & tear		
2	LAUREL PATH	CIMARRON PARK	86.5	Normal wear & tear		1
2	LAVENDER LANE	SUNFIELD	91	Normal wear & tear		
2	LAWNSDALE ROAD	GREEN PASTURES	83.5	Normal wear & tear		
2	LAZY OAK COVE	COVES OF CIMARRON	89	Normal wear & tear		
2	LEISUREWOODS DRIVE	LEISUREWOODS	66	Normal wear & tear		
2	LEWIS LANE	CIMARRON PARK	99	Normal wear & tear		+
2	LILAC WAY	GREEN PASTURES	44.5	Normal wear & tear		
2	LINDEN LOOP	RIM ROCK	95	Normal wear & tear		
2	LIVE OAK DRIVE (ALLEGRE MONANTIAL)	ALLEGRE MONANTIAL	94	Normal wear & tear		
2	LIVE OAK LOOP	HAYS COUNTRY OAKS	87.5	Normal wear & tear		
2	LONE TREE HOLLOW	MEADOWS AT BUDA	88.5	Normal wear & tear		
2	LONELY PINE COVE	RIM ROCK	95	Normal wear & tear		+
2	LONGHORN LOOP LONGLEY TRACE (AKA OLD FM 1626)	CIRCLE N RANCH	96 100	Normal wear & tear Normal wear & tear		+
2	LONGSPUR DRIVE	LEISUREWOODS	71	Normal wear & tear		+
2	LONIE LANE (CR128)	LEISOREWOODS	67	Normal wear & tear		+
2	LOVE DRIVE	HILLSIDE TERRACE	91	Normal wear & tear		
2	LOW LIMB COVE	RIM ROCK	95	Normal wear & tear		1
2	LYNN CREST BEND	SUNFIELD	91	Normal wear & tear		1
2	MAGNOLIA BLOSSOM COVE	RIM ROCK	95	Normal wear & tear		1
2	MAGNOLIA COVE	COVES OF CIMARRON	86.5	Normal wear & tear		
2	MAIN STREET		91	Normal wear & tear	10 precast concrete box culverts (6 - 7'x4', 4 - 7'x5')	8
2	MANCHACA SPRINGS ROAD (CR104)		90.5	Normal wear & tear		
2	MAREK DRIVE	HIDDEN OAKS	92	Normal wear & tear		
2	MARIAH DRIVE (PCT. 2)	GOFORTH VILLAGE	91	Normal wear & tear		
2	MARKS WAY	KAI VISTA	86	Normal wear & tear		
2	MARLEY WAY	GREAT HILLS	88.5	Normal wear & tear		
2	MARLSTONE TRAIL	STONEFIELD	96	Normal wear & tear		
2	MARSH LANE	SHADOW CREEK	73.5	Normal wear & tear		
2	MARTIN CHURCH ROAD (CR121)	HILL CIDE TERRACE	83.5	Normal wear & tear		
2	MARY STREET MATHIAS LANE (CR123)	HILLSIDE TERRACE	87.5 77	Normal wear & tear Normal wear & tear		+
2	MAXMILLION LANE	SUNFIELD	96	Normal wear & tear		+
2	MAYBROOK COURT	HUNTINGTON ESTATES	92.5	Normal wear & tear		+
2	MAYBROOK DRIVE	HUNTINGTON ESTATES HUNTINGTON ESTATES	92.5	Normal wear & tear		+
2	MCKINNON LOOP (CR310)	HONTINGTON ESTATES	96.5	Normal wear & tear		+
2	MEADOW WOODS DRIVE	MEADOW WOODS	89.5	Normal wear & tear		+
2	MERCEDES LANE	GREAT HILLS	80.5	Normal wear & tear		+
2	MERGANSER STREET	CROSSHOUSE RANCH ESTATES	94	Normal wear & tear		+
2	MEYERS ROAD	BRUSHY CREEK	82.5	Normal wear & tear		+
2	MILLER LANE (GREEN PASTURES) (PCT. 2)	GREEN PASTURES	91.5	Normal wear & tear		1
2	MILLINGTON LANE	HUNTINGTON ESTATES	92.5	Normal wear & tear		1
2	MIST COVE	GOFORTH VILLAGE	96	Normal wear & tear		
2	MOCKINGBIRD DRIVE	CHAPARRAL PARK	86.5	Normal wear & tear		1
2	MOCKINGBIRD STREET	ROLLING HILLS	86	Normal wear & tear		1
2	MONTAGUE DRIVE	DOVE HOLLOW ESTATES	90.5	Normal wear & tear		
2	MONTVALE LANE	HUNTINGTON ESTATES	92.5	Normal wear & tear		
2	MONTZ POINT	KAI VISTA	88.5	Normal wear & tear		
2	MOON STONE TRAIL	STONEFIELD	96	Normal wear & tear		
2	MOONWALKER TRAIL	SUNFIELD	91	Normal wear & tear		
2	MORNING DOVE COURT	DOVE HOLLOW ESTATES	90.5	Normal wear & tear		
2	MOURNING DOVE LANE	OAK FOREST	86.5	Normal wear & tear		
2	NATURE VIEW LOOP	RUTHERFORD WEST	95	Normal wear & tear		
2	NEL COURT	HIDDEN OAKS	92	Normal wear & tear		
2	NODDY ROAD	SHADOW CREEK	88.5	Normal wear & tear		
2	NOPAL LANE NUTHATCH DRIVE	COVES OF CIMARRON LEISUREWOODS	89 71	Normal wear & tear Normal wear & tear		+
2	OAK ARBOR TRAIL	HAYS COUNTRY OAKS	86.5	Normal wear & tear Normal wear & tear		+
2	OAK FOREST COVE	OAK FOREST	86.5	Normal wear & tear Normal wear & tear		+
2	OAK FOREST DRIVE (OAK FOREST)(PCT. 2)	OAK FOREST	86.5	Normal wear & tear		†
2	OAK GROVE ROAD (PCT. 2)	HAYS COUNTRY OAKS	75	Normal wear & tear		1
2	OAK HOLLOW COURT	OAK FOREST	86.5	Normal wear & tear		
2	OAK HOLLOW LANE	OAK FOREST	86.5	Normal wear & tear		
2	OAKWOOD DRIVE	HAYS COUNTRY OAKS	85	Normal wear & tear		
2	OLD BLACK COLONY ROAD (CR147)		94	Normal wear & tear		
2	OLD BLISS SPILLAR ROAD (CR224)		94	Normal wear & tear		
2	OLD GOFORTH ROAD (CR119)		81	Normal wear & tear		1
2	OLD SAN ANTONIO ROAD (CR117)		83.5	Normal wear & tear		+
2	OLD SPANISH TRAIL SOUTH (CR305)(PCT. 2)	OLD WEST TRAILS	93.5	Normal wear & tear		+
2	OLD WEST TRAIL ORCHARD HILL TRAIL	OLD WEST TRAILS SUNFIELD	86 91	Normal wear & tear		+
	OKOHAKD HILL IKAIL	SUNFIELD	91	Normal wear & tear	<u>l</u>	

2	OVERPASS ROAD		86	Normal wear & tear	T	T
2		SHADOW CREEK				
2	PAINTED DESERT LANE PALOMA CIRCLE	DOVE HOLLOW ESTATES	86 92	Normal wear & tear Normal wear & tear	+	
2	PARADISE MOUNTAIN	MEADOWS AT BUDA	78.5	Normal wear & tear	+	+
2	PASTORAL COVE	RIM ROCK	78.5 95	Normal wear & tear		+
2	PEACEFUL VALLEY ROAD	RIW ROCK	79.5	Normal wear & tear	<u> </u>	+
2	PEACOCK TRAIL	MEADOWS AT BUDA	96	Normal wear & tear		1
2	PEBBLE CREEK LANE	SHADOW CREEK	88.5	Normal wear & tear		1
2	PEGGYS COVE	KAI VISTA	88.5	Normal wear & tear		1
2	PEGGYS TRAIL	KAI VISTA	87.5		<u> </u>	+
2	PETRAS COVE	KAI VISTA	91	Normal wear & tear	+	+
2			84.5	Normal wear & tear	+	+
	PETRAS WAY	KAI VISTA		Normal wear & tear	+	-
2	PHALAROPE DRIVE	LEISUREWOODS	71	Normal wear & tear		4
2	PHEASANT RUN	CIMARRON PARK	80	Normal wear & tear		
2	PHOEBE DRIVE	LEISUREWOODS	71	Normal wear & tear		
2	PIN OAK STREET	ALLEGRE MONANTIAL	94	Normal wear & tear		4
2	PINAFORE STREET	PINAFORE PARK	75	Normal wear & tear		
2	PINE ARBOL PASS	SUNFIELD	91	Normal wear & tear		
2	PINE POST COVE	RIM ROCK	95	Normal wear & tear		
2	PINE SISKIN DRIVE	LEISUREWOODS	68.5	Normal wear & tear		
2	PINTAIL STREET	CROSSHOUSE RANCH ESTATES	94	Normal wear & tear		
2	PISTACHIO COVE	RIM ROCK	95	Normal wear & tear	1	
2	PLUM CREEK ROAD NORTH (CR156)		83.2	Normal wear & tear		
2	PLUM CREEK ROAD SOUTH (CR156)		77	Normal wear & tear		
2	POND VIEW PASS	SUNFIELD	91	Normal wear & tear	1	1
2	POPPY COVE	COVES OF CIMARRON	89	Normal wear & tear	†	†
2	PORTER CREEK COURT	BENT TREE ESTATES	76.5	Normal wear & tear	+	+
2	POST OAK PATH	ALLEGRE MONANTIAL	86.5	Normal wear & tear	+	†
2	PRAIRIE CIRCLE	ROLLING HILLS	81	Normal wear & tear	· 	1
2	PRAIRIE GRASS COVE	RIM ROCK	95	Normal wear & tear		1
2	PRAIRIE WIND DRIVE	GOFORTH VILLAGE	91	Normal wear & tear		1
2	PRICKLY PEAR PASS	COVES OF CIMARRON	86.5	Normal wear & tear		
2	PRIMROSE	VILLAGE AT MEADOW WOODS	92	Normal wear & tear		1
2	PRINCESS JENNIFER DRIVE	HIDDEN OAKS	92	Normal wear & tear	†	1
2	PURE NATURE WAY	MEADOWS AT BUDA	96	Normal wear & tear		
2	QUAIL COVE (CIMARRON PARK)(PCT. 2)	CIMARRON PARK	81.5	Normal wear & tear		
2	QUAIL HILL	ROLLING HILLS	87	Normal wear & tear	1	1
2	QUAIL ROAD	CHAPARRAL PARK	86.5	Normal wear & tear		
2	QUAIL RUN	ROLLING HILLS	83.5	Normal wear & tear		1
2	QUARTER AVENUE	SHADOW CREEK	88.5	Normal wear & tear	1	1
2	RABBIT RUN	MARLBORO COUNTRY	99	Normal wear & tear		
2	RACCOON RUN	COVES OF CIMARRON	86.5	Normal wear & tear		
2	RAILYARD DRIVE	GREAT HILLS	84.5	Normal wear & tear		
2	RAMROD DRIVE	SOUTHWEST TERRITORY	99	Normal wear & tear		
2	RANCH HOUSE LOOP	CIRCLE N RANCH	96	Normal wear & tear		
2	RANGER DRIVE	CIMARRON PARK	80.5	Normal wear & tear		
2	RAZZMATAZZ TRAIL	SUNFIELD	96	Normal wear & tear		
2	REBEL DRIVE	PINAFORE PARK	75	Normal wear & tear		
2	RED BIRD DRIVE	ROLLING HILLS	87	Normal wear & tear		
2	RED FOX COURT	CIRCLE N RANCH	96	Normal wear & tear		
2	RED MORGANITE TRAIL	STONEFIELD	96	Normal wear & tear		
2	RED OAK ROAD	HAYS COUNTRY OAKS	87.5	Normal wear & tear		
2	REDBUD DRIVE	COVES OF CIMARRON	89	Normal wear & tear		
2	REGINA DRIVE	HILLSIDE TERRACE	87.5	Normal wear & tear		
2	RICH LANE		86	Normal wear & tear		
2	RIDGEVIEW DRIVE	RIDGEVIEW ESTATES	96	Normal wear & tear	1	
2	RIPPLE ROCK LANE	CIMARRON PARK	81.5	Normal wear & tear		†
2	ROBERT S LIGHT BOULEVARD	OTHER RECORD FEMALE	83.5	Normal wear & tear	2 - 9'x5' precast concrete multiple box culverts	7
2	ROBIN ROAD	CHAPARRAL PARK	86.5	Normal wear & tear	5 % product control to manapic box curverts	+ '
2	ROCK ROSE CIRCLE	MEADOW WOODS	92	Normal wear & tear	+	+
2	ROCK ROSE CIRCLE ROCKING M ROAD	DOVE HOLLOW ESTATES	90.5	Normal wear & tear	+	+
2	RODGERS RAVINE COVE	RIM ROCK	85	Normal wear & tear	 	†
2	ROHDE ROAD (CR126)		85.5	Normal wear & tear	 	†
2	ROLLING HILLS DRIVE (ROLLING HILLS) (PCT. 2)	ROLLING HILLS	78.5	Normal wear & tear	†	†
2	ROSEBUD SPRING	MEADOWS AT BUDA	81	Normal wear & tear	†	†
2	RUNNING BROOK COVE	RIM ROCK	95	Normal wear & tear	†	†
2	RUTHERFORD DRIVE (RIM ROCK)	RIM ROCK	95	Normal wear & tear		†
2	RUTHERFORD DRIVE (RUTHERFORD WEST)	RUTHERFORD WEST	95	Normal wear & tear		1
2	SAD WILLOW PASS	RIM ROCK	95	Normal wear & tear		†
2	SADDLE BLANKET TRAIL	OLD WEST TRAILS	83.5	Normal wear & tear	 	†
					+	+
1 2	ISADIE HOLLOW		01			
2	SADIE HOLLOW SAGEBRUSH CIRCLE	GREAT HILLS COVES OF CIMARRON	91 89	Normal wear & tear Normal wear & tear	+	+

Machael (1997)		SAGUARO DRIVE	COVES OF CIMARRON	0/ 5	Name at the same	T	т — —
AMAPOTORY TOLD							
SOUTH PRINT COUNTY DOCUMENT OF THE PRINT COUNTY DOCUMENT COUNTY DOCU							
2	2	SANDSTONE TRAIL	STONEFIELD	96	Normal wear & tear		
Selection Service (1997)	2	SANDY CREEK COVE	RIM ROCK	95	Normal wear & tear		
Selection Service (1997)	2	SAPLING DRIVE	BIM BUCK	95	Normal wear & tear		
SATEMENTE DISCUSSION							·
SAMPHAN CRICK SCITIONICO SELLOW 80 Stored with a few 1			KIWIKOCK				
SOURCE STATE							
CFUIC COA TRAIN MAYS COUNTY CASS 17.5 Recreat work a body	2	SAVANNAH CIRCLE			Normal wear & tear		
CFUIC COA TRAIN MAYS COUNTY CASS 17.5 Recreat work a body	2	SCAUP STREET	CROSSHOUSE RANCH ESTATES	99	Normal wear & tear		
2 SOURCES (MIN DEVICE AND MIN MODES 10 10 10 10 10 10 10 1	2						1
Supplied CoVA SMM SOCK	2		TIATS COUNTRY CARS				+
Comparison Com			DIM DOOK				+
SEMPLY COOK SMANCE BY Normal work & hard							
SHACOW CERT SOLETAND SHACOW CERT SHACO							
SHADON LABS CHARGE PAIN	2		RIM ROCK	87.5	Normal wear & tear		
SHAPT CORPT SHAPT CORPT	2	SHADOW CREEK BOULEVARD	SHADOW CREEK	51	Normal wear & tear		
SHAPY ACRES DRIVE SHAPY COURTS SHAPY COURTS	2	SHADOW LANE	CIMARRON PARK	81.5	Normal wear & tear		1
SHADY COAST	2	SHADY ACRES DRIVE	CIMARRON PARK	80.5			
2 SHADY CAAS	2						+
SHALL CONCUER CONTENT STUDIES							
2 SANLLOWANTE COVE							
2 SANLLOWANTE COVE	2	SHALE CIRCLE	STONEFIELD	96	Normal wear & tear		
2 SHAPE FOCK POWN SHEET	2						
2 SHEER ROCK ROAD	2						†
2 SHELLSTONE TRAILE SCROEFFELD 96 Normal year A tear	2					 	+
2 SHOWER ESTRET							+
2 SHEKE DRIVE							4
2 SEVILW TERRACE GREEN PASTURES 78 S Normal word & boar							<u> </u>
2 SEVOTEM TERRACE	2	SHRIKE DRIVE	LEISUREWOODS	71	Normal wear & tear		
2 SLUPEKY ROCK CRIME	2	SKYVIEW TERRACE		78.5			
SILOAN ROAD SHADOW CREEK 91 Normal woar & lear	2						†
2 SMOKEY ROCK LANE							+
2 SNOW OWN HOLLOW MEADOWS AT BUDA 88 5 Normal wear & least	2						
2 SOUTHERN SUNSET COVE 9/18 ROCK 95 Normal weer & tear 2 SPANISH MOSS COVE 9/18 ROCK 95 Normal weer & tear 2 SPANISH OAK TRAIL ALLEGRE MONANTIAL 86.5 Normal weer & tear 2 SPANISH CAKE TRAIL SAMISH CAKE 95 Normal weer & tear 2 SPANISH CAKE TRAIL SAMISH CAKE 95 Normal weer & tear 2 SPANISH CAKE TRAIL SAMISH CAKE 95 NORMAL 95 N	2	SMOKEY ROCK LANE	CIMARRON PARK	81.5	Normal wear & tear		
2 SOUTHERN SUNSET COVE 9/18 ROCK 95 Normal weer & tear 2 SPANISH MOSS COVE 9/18 ROCK 95 Normal weer & tear 2 SPANISH OAK TRAIL ALLEGRE MONANTIAL 86.5 Normal weer & tear 2 SPANISH CAKE TRAIL SAMISH CAKE 95 Normal weer & tear 2 SPANISH CAKE TRAIL SAMISH CAKE 95 Normal weer & tear 2 SPANISH CAKE TRAIL SAMISH CAKE 95 NORMAL 95 N	2	SNOW OWL HOLLOW	MEADOWS AT BUDA	88.5	Normal wear & tear		
2 SPANISH MOSS COVE							·
2 SPANISH DAK TRAIL SPANISH DAK TRAIL SPANISH DAK TRAIL SPANISH DAK S 8.5 Normal year & tour 2 SPANISH DAK TRAIL SPANISH DAK S 8.5 Normal year & tour 3 SPANISH DAK STAIL SPANISH DAK S 8.6 Normal year & tour 4 Normal year & tour 5 Normal year & tour 6 Normal year & tour 7 SPANISH DAK S 8.6 Normal year & tour 8 SPANISH DAK S 8							
2 SPAMISH CAMES TRAIL SPANISH CAMES 86.5 Normal wear & tear							
2 SPANISH TRAIL'S ROULEVARD SHADOW CREEK 51 Normal wear & tear	2	SPANISH OAK TRAIL					
2 SPANISH TRAILS BOULEVARD SHADOW CREEK 51 Normal woar & tear	2	SPANISH OAKS TRAIL	SPANISH OAKS	86.5	Normal wear & tear		
2 SPARROW DRIVE CHAPARRAL PARK 94 Normal wear & lear 2 SPARROW LANE GREEN PASTURES 88.5 Normal wear & lear 2 SPLIT CELDAR COVE RIM MOCK 95 Normal wear & lear 2 STATUS HORN PASS. GREAT HILLS 82 Normal wear & lear 2 STATUS HORN PASS. GREAT HILLS 82 Normal wear & lear 2 STEPHANIES TRAIL 8 NORTH WAS A LEAR TO THE WAS A L	2	SPANISH TRAILS BOULEVARD	SHADOW CREEK	51			
2 SPARROW LANE GREEN PASTURES 88 5 Normal woar & tear		SDARROW DRIVE					1
2 SPLIT CEDAR COVE							+
2 STAG HORN PASS GREAT HILLS 82 Normal wear & tear		SPARROW LANE					
2 STELLA GOLD STREET SUMFIELD 96 Normal wear & tear	2						
2 STEPHANIES TRAIL	2	STAG HORN PASS	GREAT HILLS	82	Normal wear & tear		
2 STOMETIELD TRAIL STOMETIELD 96 Normal wear & lear	2	STELLA GOLD STREET	SUNFIELD	96	Normal wear & tear		
2 STOMETIELD TRAIL STOMETIELD 96 Normal wear & lear	2	STEPHANIES TRAIL	KAI VISTA	86	Normal wear & tear		
2 STORM COURT SURFIELD 91 Normal wear & lear	2						1
STRAMBERRY BLONDE DRIVE	2						+
2 SUFFIELD DRIVE							
2 SUMMIT DRIVE GREEN PASTURES 62 Normal wear & tear	2				Normal wear & tear		
2 SUMMIT DRIVE GREEN PASTURES 62 Normal wear & tear	2	SUFFIELD DRIVE	HILLSIDE TERRACE	34.5	Normal wear & tear		
2 SUN COVE GOFORTH VILLAGE 96 Normal wear & lear 2 SUNBRONNET DRIVE PINAFORE PARK 73.5 Normal wear & lear 2 SUNBROWN EVENUE SUNFIELD 96 Normal wear & lear 2 SUNFLOWER COVE VILLAGE AT MEADOW WOODS 97 Normal wear & lear 2 SUNFLOWER DRIVE VILLAGE AT MEADOW WOODS 97 Normal wear & lear 2 SUNFLOWER DRIVE VILLAGE AT MEADOW WOODS 92 Normal wear & lear 2 SUNFLOWER DRIVE VILLAGE AT MEADOW WOODS 92 Normal wear & lear 2 SUNFLOWER DRIVE VILLAGE AT MEADOW WOODS 92 Normal wear & lear 2 SUNFLED DRIVE 96 Normal wear & lear 2 SUNWHEAT AVENUE SUNFIELD 96 Normal wear & lear 2 SUNALOW DRIVE CHAPARRAL PARK 86.5 Normal wear & lear 2 SWALOW DRIVE CHAPARRAL PARK 86.5 Normal wear & lear 2 TEAL LANE CROSSHOUSE RANCH ESTATES 94 Normal wear &	2	SUMMIT DRIVE					1
2 SUNBONNET DRIVE PINAFORE PARK 73.5 Normal wear & tear 2 SUNDRIGHT BLVD SUNFIELD 96 Normal wear & tear 2 SUNDROWN AVENUE SUNFIELD 96 Normal wear & tear 2 SUNFLORE COVE VILLAGE AT MEADOW WOODS 97 Normal wear & tear 2 SUNFLOWER DRIVE VILLAGE AT MEADOW WOODS 92 Normal wear & tear 2 SUNFLOWER DRIVE VILLAGE AT MEADOW WOODS 92 Normal wear & tear 2 SUNFLOWER DRIVE VILLAGE AT MEADOW WOODS 92 Normal wear & tear 2 SUNFLOWER DRIVE VILLAGE AT MEADOW WOODS 92 Normal wear & tear 2 SUSANDRIVE SUSANDRIVE 96 Normal wear & tear 2 SUSAND DRIVE HILLSIDE TERRACE 87.5 Normal wear & tear 2 TAYLOR DRIVE CHAPARRAL PARK 86.5 Normal wear & tear 2 TAYLOR DRIVE CIMARRON PARK 80.5 Normal wear & tear 2 TEAL LANE CROSSHOUSE RANCH ESTATES 94	2						1
2 SUNDRIGHT BLVD SUNFIELD 96 Normal wear & tear Single-span precast concrete rigid arch bridge 7						 	+
2 SUNDOWN AVENUE SUNFIELD 96 Normal wear & tear 2 SUNFLOWER COVE VILLAGE AT MEADOW WOODS 97 Normal wear & tear 2 SUNFLOWER DRIVE VILLAGE AT MEADOW WOODS 92 Normal wear & tear 2 SUNSEED PASS SUNFIELD 96 Normal wear & tear 2 SUNSHALT AVENUE SUNFIELD 96 Normal wear & tear 2 SUSAN DRIVE HILLSIDE TERRACE 87.5 Normal wear & tear 2 SUSALLOW DRIVE CHAPARRAL PARK 86.5 Normal wear & tear 2 TAYLOR DRIVE CIMARRON PARK 80.5 Normal wear & tear 2 TAYLOR DRIVE CIMARRON PARK 80.5 Normal wear & tear 2 TEAL LANE CROSSHOUSE RANCH ESTATES 94 Normal wear & tear 2 TED COURT HIDDEN OAKS 92 Normal wear & tear 2 TENDER VALLEY COVE RIM ROCK 95 Normal wear & tear 2 THOMAS PLACE HUBER ESTATES 79.5 Normal wear & tear <						Circle and according to the circle and building	+
2 SUNFLOWER COVE VILLAGE AT MEADOW WOODS 97 Normal wear & tear 2 SUNFLOWER DRIVE VILLAGE AT MEADOW WOODS 92 Normal wear & tear 2 SUNSEED PASS SUNFIELD 96 Normal wear & tear 2 SUNWHEAT AVENUE SUNFIELD 96 Normal wear & tear 2 SUSAN DRIVE HILLSIDE TERRACE 87.5 Normal wear & tear 2 SWALLOW DRIVE CHAPARRAL PARK 86.5 Normal wear & tear 2 TAYLOR DRIVE CHAPARRAL PARK 86.5 Normal wear & tear 2 TAYLOR DRIVE CHAPARRAL PARK 86.5 Normal wear & tear 2 TAYLOR DRIVE CHAPARRAL PARK 86.5 Normal wear & tear 2 TEAL LANE GROSSHOUSE RANCH ESTATES 94 Normal wear & tear 2 TEAL LANE GROSSHOUSE RANCH ESTATES 94 Normal wear & tear 2 TENDER VALLEY COVE RIM ROCK 95 Normal wear & tear 2 THOMBER VALLEY COVE RIM ROCK 95 Normal we						Single-span precast concrete rigid arch bridge	
2 SUNFLOWER DRIVE VILLAGE AT MEADOW WOODS 92 Normal wear & tear 2 SUNSEED PASS SUNFIELD 96 Normal wear & tear 2 SUNWHEAT AVENUE SUNFIELD 96 Normal wear & tear 2 SUSAN DRIVE HILLSIDE TERRACE 87.5 Normal wear & tear 2 SWALLOW DRIVE CHAPARRAL PARK 86.5 Normal wear & tear 2 TAYLOR DRIVE CIMARRON PARK 80.5 Normal wear & tear 2 TAYLOR DRIVE CIMARRON PARK 80.5 Normal wear & tear 2 TEAL LANE CROSSHOUSE RANCH ESTATES 94 Normal wear & tear 2 TEAL LANE CROSSHOUSE RANCH ESTATES 94 Normal wear & tear 2 TED COURT HIDDEN OAKS 92 Normal wear & tear 2 TED COURT HIDDEN OAKS 95 Normal wear & tear 2 TENDER VALLEY COVE RIM ROCK 95 Normal wear & tear 2 THUNDERHEAD ROAD GREEN PASTURES 85 Normal wear & tear							
2 SUNSEED PASS SUNFIELD 96 Normal wear & tear 2 SUNWHEAT AVENUE SUNFIELD 96 Normal wear & tear 2 SUSAN DRIVE HILLSIDE TERRACE 87.5 Normal wear & tear 2 SWALLOW DRIVE CHAPARRAL PARK 86.5 Normal wear & tear 2 TAYLOR DRIVE CIMARRON PARK 80.5 Normal wear & tear 2 TEAL LANE CROSSHOUSE RANCH ESTATES 94 Normal wear & tear 2 TEAL LANE CROSSHOUSE RANCH ESTATES 94 Normal wear & tear 2 TED COURT HIDDEN OAKS 92 Normal wear & tear 2 TENDER VALLEY COVE RIM ROCK 95 Normal wear & tear 2 THOMAS PLACE HUBER ESTATES 79.5 Normal wear & tear 2 THOMAS PLACE HUBER ESTATES 85 Normal wear & tear 2 TIS AUTUMN COURT AUTUMN WOODS 99 Normal wear & tear 2 TIS AUTUMN WOOTS 82 Normal wear & tear 2	2						<u> </u>
2 SUNSEED PASS SUNFIELD 96 Normal wear & tear 2 SUNWHEAT AVENUE SUNFIELD 96 Normal wear & tear 2 SUSAN DRIVE HILLSIDE TERRACE 87.5 Normal wear & tear 2 SWALLOW DRIVE CHAPARRAL PARK 86.5 Normal wear & tear 2 TAYLOR DRIVE CIMARRON PARK 80.5 Normal wear & tear 2 TEAL LANE CROSSHOUSE RANCH ESTATES 94 Normal wear & tear 2 TEAL LANE CROSSHOUSE RANCH ESTATES 94 Normal wear & tear 2 TED COURT HIDDEN OAKS 92 Normal wear & tear 2 TENDER VALLEY COVE RIM ROCK 95 Normal wear & tear 2 THOMAS PLACE HUBER ESTATES 79.5 Normal wear & tear 2 THOMAS PLACE HUBER ESTATES 85 Normal wear & tear 2 TIS AUTUMN COURT AUTUMN WOODS 99 Normal wear & tear 2 TIS AUTUMN WOOTS 82 Normal wear & tear 2	2	SUNFLOWER DRIVE	VILLAGE AT MEADOW WOODS	92	Normal wear & tear		
2 SUNWHEAT AVENUE SUNFIELD 96 Normal wear & tear 2 SUSAN DRIVE HILLSIDE TERRACE 87.5 Normal wear & tear 2 SWALLOW DRIVE CHAPARRAL PARK 86.5 Normal wear & tear 2 TAYLOR DRIVE CIMARRON PARK 80.5 Normal wear & tear 2 TEAL LANE CROSSHOUSE RANCH ESTATES 94 Normal wear & tear 2 TED COURT HIDDEN OAKS 92 Normal wear & tear 2 TENDER VALLEY COVE RIM ROCK 95 Normal wear & tear 2 THOMAS PLACE HUBBER ESTATES 79.5 Normal wear & tear 2 THINDERHEAD ROAD GREEN PASTURES 85 Normal wear & tear 2 TIS AUTUMN COURT AUTUMN WOODS 99 Normal wear & tear 2 TORI DRIVE COUNTRY RIDGE 82 Normal wear & tear 2 TOWEING CEDAR DRIVE RIM ROCK 85 Normal wear & tear 2 TOWEING CEDAR DRIVE RIM ROCK 85 Normal wear & tear	2						1
2 SUSAN DRIVE HILLSIDE TERRACE 87.5 Normal wear & tear 2 SWALLOW DRIVE CHAPARRAL PARK 86.5 Normal wear & tear 2 TAYLOR DRIVE CIMARRON PARK 80.5 Normal wear & tear 2 TEAL LANE CROSSHOUSE RANCH ESTATES 94 Normal wear & tear 2 TED COURT HIDDEN OAKS 92 Normal wear & tear 2 TENDER VALLEY COVE RIM ROCK 95 Normal wear & tear 2 THOMAS PLACE HUBER ESTATES 79.5 Normal wear & tear 2 THOMAS PLACE HUBER ESTATES 79.5 Normal wear & tear 2 TIS AUTUMN COURT AUTUMN WOODS 99 Normal wear & tear 2 TORI DRIVE COUNTY RIDGE 82 Normal wear & tear 2 TORI DRIVE COUNTY RIDGE 82 Normal wear & tear 3 TOWHEE DRIVE RIM ROCK 85 NORMAI wear & tear 4 TOWHEE DRIVE RIM ROCK 85 NORMAI wear & tear 4 TOWHEE DRIVE LEISUREWOODS 71 NORMAI wear & tear 5 TRANOUILITY MOUNTAIN MEADOWS AT BUDA 88.5 NORMAI wear & tear 6 TRANOUILITY MOUNTAIN MEADOWS AT BUDA 88.5 NORMAI wear & tear 7 TRANOUILITY MOUNTAIN MEADOWS AT BUDA 88.5 NORMAI wear & tear 8 TREETOP LANE GREEN PASTURES 88 NORMAI wear & tear 9 TREETOP LANE GREEN PASTURES 88 NORMAI wear & tear 9 TREETOP LANE GREEN PASTURES 88 NORMAI wear & tear							+
2 SWALLOW DRIVE CHAPARRAL PARK 86.5 Normal wear & tear 2 TAYLOR DRIVE CIMARON PARK 80.5 Normal wear & tear 2 TEAL LANE CROSSHOUSE RANCH ESTATES 94 Normal wear & tear 2 TED COURT HIDDEN OAKS 92 Normal wear & tear 2 TENDER VALLEY COVE RIM ROCK 95 Normal wear & tear 2 THOMBA PLACE HUBBER ESTATES 79.5 Normal wear & tear 2 THUNDERHEAD ROAD GREEN PASTURES 85 Normal wear & tear 2 TIS AUTUMN COURT AUTUMN WOODS 99 Normal wear & tear 2 TOWERING CEDAR DRIVE COUNTRY RIDGE 82 Normal wear & tear 2 TOWERING CEDAR DRIVE RIM ROCK 85 Normal wear & tear 2 TOWHEE DRIVE LEISUREWOODS 71 Normal wear & tear 2 TRANQUILITY MOUNTAIN MEADOWS AT BUDA 88.5 Normal wear & tear 2 TRANQUILITY MOUNTAIN STONEFIELD 96 Normal wear & tear 2 TREETOP LANE GREEN PASTURES 88 NORMAL wear & tear 3 TREETOP LANE GREEN PASTURES 88 NORMAL wear & tear 4 TREETOP LANE GREEN PASTURES 88 NORMAL wear & tear 5 TREETOP WAY COVES OF CIMARRON 86.5 NORMAL wear & tear	2						ļ
2 TAYLOR DRIVE CIMARRON PARK 80.5 Normal wear & tear 2 TEAL LANE CROSSHOUSE RANCH ESTATES 94 Normal wear & tear 2 TED COURT HIDDEN OAKS 92 Normal wear & tear 2 TENDER VALLEY COVE RIM ROCK 95 Normal wear & tear 2 THOMAS PLACE HUBER ESTATES 79.5 Normal wear & tear 2 THOMAS PLACE HUBER ESTATES 79.5 Normal wear & tear 2 THOMAS PLACE HUBER ESTATES 85 NORMAL wear & tear 2 THOMAS PLACE HUBER ESTATES 85 NORMAL wear & tear 2 THOMAS PLACE HUBER ESTATES 85 NORMAL wear & tear 2 THOMAS PLACE HUBER ESTATES 85 NORMAL wear & tear 2 THOMAS PLACE HUBER ESTATES 85 NORMAL wear & tear 3 TORI DRIVE COUNTY AUTUMN WOODS 99 NORMAL wear & tear 4 TORI DRIVE COUNTRY RIDGE 82 NORMAL wear & tear 5 TOWHERING CEDAR DRIVE RIM ROCK 85 NORMAL wear & tear 6 TOWHEE DRIVE LEISUREWOODS 71 NORMAL wear & tear 7 TOWHEE DRIVE LEISUREWOODS 71 NORMAL wear & tear 8 TRANQUILITY MOUNTAIN MEADOWS AT BUDA 88.5 NORMAL wear & tear 8 TRANQUILITY MOUNTAIN MEADOWS AT BUDA 88.5 NORMAL wear & tear 9 TRAVERTINE TRAIL STONEFIELD 96 NORMAL wear & tear 1 TREETOP LANE GREEN PASTURES 88 NORMAL wear & tear 1 TREETOP LANE GREEN PASTURES 88 NORMAL wear & tear 1 TREETOP LANE GREEN PASTURES 88 NORMAL wear & tear 1 TREETOP LANE GREEN PASTURES 88 NORMAL wear & tear 1 TREETOP LANE GREEN PASTURES 88 NORMAL wear & tear 1 TREETOP LANE GREEN PASTURES 88 NORMAL wear & tear 1 TREETOP LANE SHADOWS SHADOW SHADOWS 86.5 NORMAL wear & tear	2						1
2 TEAL LANE CROSSHOUSE RANCH ESTATES 94 Normal wear & tear 2 TED COURT HIDDEN OAKS 92 Normal wear & tear 2 TENDER VALLEY COVE RIM ROCK 95 Normal wear & tear 2 THOMAS PLACE HUBER ESTATES 79.5 Normal wear & tear 2 THUNDERHEAD ROAD GREEN PASTURES 85 Normal wear & tear 2 TIS AUTUMN COURT AUTUMN WOODS 99 Normal wear & tear 2 TORI DRIVE COUNTRY RIDGE 82 Normal wear & tear 2 TOWHERING CEDAR DRIVE RIM ROCK 85 Normal wear & tear 2 TOWHEE DRIVE LEISUREWOODS 71 Normal wear & tear 2 TRANQUILITY MOUNTAIN MEADOWS AT BUDA 88.5 Normal wear & tear 2 TRETOP LANE GREEN PASTURES 88 Normal wear & tear 2 TRETOP LANE GREEN PASTURES 88 Normal wear & tear 2 TRETOP WAY COVES OF CIMARRON 86.5 Normal wear & tear <td>2</td> <td>SWALLOW DRIVE</td> <td>CHAPARRAL PARK</td> <td>86.5</td> <td>Normal wear & tear</td> <td></td> <td></td>	2	SWALLOW DRIVE	CHAPARRAL PARK	86.5	Normal wear & tear		
2 TEAL LANE CROSSHOUSE RANCH ESTATES 94 Normal wear & tear 2 TED COURT HIDDEN OAKS 92 Normal wear & tear 2 TENDER VALLEY COVE RIM ROCK 95 Normal wear & tear 2 THOMAS PLACE HUBER ESTATES 79.5 Normal wear & tear 2 THUNDERHEAD ROAD GREEN PASTURES 85 Normal wear & tear 2 TIS AUTUMN COURT AUTUMN WOODS 99 Normal wear & tear 2 TORI DRIVE COUNTRY RIDGE 82 Normal wear & tear 2 TOWHERING CEDAR DRIVE RIM ROCK 85 Normal wear & tear 2 TOWHEE DRIVE LEISUREWOODS 71 Normal wear & tear 2 TRANQUILITY MOUNTAIN MEADOWS AT BUDA 88.5 Normal wear & tear 2 TRETOP LANE GREEN PASTURES 88 Normal wear & tear 2 TRETOP LANE GREEN PASTURES 88 Normal wear & tear 2 TRETOP WAY COVES OF CIMARRON 86.5 Normal wear & tear <td>2</td> <td>TAYLOR DRIVE</td> <td>CIMARRON PARK</td> <td>80.5</td> <td>Normal wear & tear</td> <td></td> <td></td>	2	TAYLOR DRIVE	CIMARRON PARK	80.5	Normal wear & tear		
2 TED COURT 2 TENDER VALLEY COVE 3 RIM ROCK 4 95 Normal wear & tear 2 THOMAS PLACE 4 HUBRE ESTATES 5 79.5 Normal wear & tear 2 THOMAS PLACE 5 HUBRE ESTATES 7 19.5 Normal wear & tear 2 THUNDERHEAD ROAD 5 GREEN PASTURES 7 15 AUTUMN COURT 7 AUTUMN WOODS 7 Normal wear & tear 2 TORI DRIVE 7 TORI DRIVE 7 TOWERING CEDAR DRIVE 8 RIM ROCK 8 10 Normal wear & tear 8 Normal wear & tear 9 Normal wear & tear	2						1
2 TENDER VALLEY COVE RIM ROCK 95 Normal wear & tear 2 THOMAS PLACE HUBBE ESTATES 79.5 Normal wear & tear 2 THOMAS PLACE HUBBE ESTATES 85 Normal wear & tear 2 TIS AUTUMN COURT AUTUMN WOODS 99 Normal wear & tear 2 TORI DRIVE COUNTRY RIDGE 82 Normal wear & tear 2 TOWERING CEDAR DRIVE RIM ROCK 85 Normal wear & tear 2 TOWHEE DRIVE LEISUREWOODS 71 Normal wear & tear 2 TRANQUILITY MOUNTAIN MEADOWS AT BUDA 88.5 Normal wear & tear 2 TRAVERTINE TRAIL STONEFIELD 96 Normal wear & tear 2 TREETOP LANE GREEN PASTURES 88 Normal wear & tear 2 TREETOP WAY COVES OF CIMARRON 86.5 Normal wear & tear 2 TRIUMPH ROAD SHADOW CREEK 86 Normal wear & tear						1	†
2 THOMAS PLACE HUBER ESTATES 79.5 Normal wear & tear 2 THUNDERHEAD ROAD GREEN PASTURES 85 Normal wear & tear 2 TIS AUTUMN COURT AUTUMN WOODS 99 Normal wear & tear 2 TORI DRIVE COUNTRY RIDGE 82 Normal wear & tear 2 TOWERING CEDAR DRIVE RIM ROCK 85 Normal wear & tear 2 TOWHEE DRIVE LEISUREWOODS 71 Normal wear & tear 2 TRANQUILITY MOUNTAIN MEADOWS AT BUDA 88.5 Normal wear & tear 2 TRAVERTINE TRAIL STONEFIELD 96 Normal wear & tear 2 TREETOP LANE GREEN PASTURES 88 Normal wear & tear 2 TREETOP WAY COVES OF CIMARRON 86.5 Normal wear & tear 2 TREUMPH ROAD SHADOW CREEK 86 Normal wear & tear							+
2 THUNDERHEAD ROAD GREEN PASTURES 85 Normal wear & tear 2 TIS AUTUMN COURT AUTUMN WOODS 99 Normal wear & tear 2 TORI DRIVE COUNTRY RIDGE 82 Normal wear & tear 2 TOWERING CEDAR DRIVE RIM ROCK 85 Normal wear & tear 2 TOWHEE DRIVE LEISUREWOODS 71 Normal wear & tear 2 TRANQUILITY MOUNTAIN MEADOWS AT BUDA 88.5 Normal wear & tear 2 TRAVERTINE TRAIL STONEFIELD 96 Normal wear & tear 2 TREETOP LANE GREEN PASTURES 88 Normal wear & tear 2 TREETOP WAY COVES OF CIMARRON 86.5 Normal wear & tear 2 TRIUMPH ROAD SHADOW CREEK 86 Normal wear & tear	2						4
2 TIS AUTUMN COURT AUTUMN WOODS 99 Normal wear & tear 2 TORI DRIVE COUNTRY RIDGE 82 Normal wear & tear 2 TOWERING CEDAR DRIVE RIM ROCK 85 Normal wear & tear 2 TOWHEE DRIVE LEISUREWOODS 71 Normal wear & tear 2 TRANQUILITY MOUNTAIN MEADOWS AT BUDA 88.5 Normal wear & tear 2 TRAVERTINE TRAIL STONEFIELD 96 Normal wear & tear 2 TREETOP LANE GREEN PASTURES 88 Normal wear & tear 2 TREETOP WAY COVES OF CIMARRON 86.5 Normal wear & tear 2 TRIUMPH ROAD SHADOW CREEK 86 Normal wear & tear	2						
2 TORI DRIVE COUNTRY RIDGE 82 Normal wear & tear 2 TOWERING CEDAR DRIVE RIM ROCK 85 Normal wear & tear 2 TOWHEE DRIVE LEISUREWOODS 71 Normal wear & tear 2 TRANQUILITY MOUNTAIN MEADOWS AT BUDA 88.5 Normal wear & tear 2 TRAVERTINE TRAIL STONEFIELD 96 Normal wear & tear 2 TREETOP LANE GREEN PASTURES 88 Normal wear & tear 2 TREETOP WAY COVES OF CIMARRON 86.5 Normal wear & tear 2 TRIUMPH ROAD SHADOW CREEK 86 Normal wear & tear	2	THUNDERHEAD ROAD	GREEN PASTURES	85	Normal wear & tear		1
2 TORI DRIVE COUNTRY RIDGE 82 Normal wear & tear 2 TOWERING CEDAR DRIVE RIM ROCK 85 Normal wear & tear 2 TOWHEE DRIVE LEISUREWOODS 71 Normal wear & tear 2 TRANQUILITY MOUNTAIN MEADOWS AT BUDA 88.5 Normal wear & tear 2 TRAVERTINE TRAIL STONEFIELD 96 Normal wear & tear 2 TREETOP LANE GREEN PASTURES 88 Normal wear & tear 2 TREETOP WAY COVES OF CIMARRON 86.5 Normal wear & tear 2 TRIUMPH ROAD SHADOW CREEK 86 Normal wear & tear	2	TIS AUTUMN COURT	AUTUMN WOODS	99	Normal wear & tear		
2 TOWERING CEDAR DRIVE RIM ROCK 85 Normal wear & tear 2 TOWHEE DRIVE LEISUREWOODS 71 Normal wear & tear 2 TRAVERIULITY MOUNTAIN MEADOWS AT BUDA 88.5 Normal wear & tear 2 TRAVERTINE TRAIL STONEFIELD 96 Normal wear & tear 2 TREETOP LANE GREEN PASTURES 88 Normal wear & tear 2 TREETOP WAY COVES OF CIMARRON 86.5 Normal wear & tear 2 TRIUMPH ROAD SHADOW CREEK 86 Normal wear & tear	2						1
2 TOWHEE DRIVE LEISUREWOODS 71 Normal wear & tear 2 TRANQUILITY MOUNTAIN MEADOWS AT BUDA 88.5 Normal wear & tear 2 TRAVERTINE TRAIL STONEFIELD 96 Normal wear & tear 2 TREETOP LANE GREEN PASTURES 88 Normal wear & tear 2 TREETOP WAY COVES OF CIMARRON 86.5 Normal wear & tear 2 TRIUMPH ROAD SHADOW CREEK 86 Normal wear & tear	2					 	+
2 TRANQUILITY MOUNTAIN MEADOWS AT BUDA 88.5 Normal wear & tear 2 TRAVERTINE TRAIL STONEFIELD 96 Normal wear & tear 2 TREETOP LANE GREEN PASTURES 88 Normal wear & tear 2 TRETOP WAY COVES OF CIMARRON 86.5 Normal wear & tear 2 TRIUMPH ROAD SHADOW CREEK 86 Normal wear & tear			Ithii Itook				+
2 TRAVERTINE TRAIL STONEFIELD 96 Normal wear & tear 2 TREETOP LANE GREEN PASTURES 88 Normal wear & tear 2 TREETOP WAY COVES OF CIMARRON 86.5 Normal wear & tear 2 TRIUMPH ROAD SHADOW CREEK 86 Normal wear & tear						ļ	4
2 TRAVERTINE TRAIL STONEFIELD 96 Normal wear & tear 2 TREETOP LANE GREEN PASTURES 88 Normal wear & tear 2 TREETOP WAY COVES OF CIMARRON 86.5 Normal wear & tear 2 TRIUMPH ROAD SHADOW CREEK 86 Normal wear & tear	2	TRANQUILITY MOUNTAIN	MEADOWS AT BUDA	88.5	Normal wear & tear		
2 TREETOP LANE GREEN PASTURES 88 Normal wear & tear 2 TREETOP WAY COVES OF CIMARRON 86.5 Normal wear & tear 2 TRIUMPH ROAD SHADOW CREEK 86 Normal wear & tear	2	TRAVERTINE TRAIL		96			
2 TREETOP WAY COVES OF CIMARRON 86.5 Normal wear & tear 2 TRIUMPH ROAD SHADOW CREEK 86 Normal wear & tear							†
2 TRIUMPH ROAD SHADOW CREEK 86 Normal wear & tear	2	TINEETOF LAINE				 	+
	2	TREETOR WAY	COVES OF CIMAPRON	0/ E			
2 TURKEY COVE CIMARRON PARK 81.5 Normal wear & tear	2						+
	2 2	TRIUMPH ROAD	SHADOW CREEK	86	Normal wear & tear		

2	TURNERSVILLE ROAD (CR105)		86	Normal wear & tear	12 precast concrete multiple box culverts (9 - 9'x6', 3 - 9'x7')	7
2	TURNERSVILLE ROAD SOUTH (CR106)		82.5	Normal wear & tear	12 product control of managine box durvarts (0 - 5 x 0 , 5 - 5 x 7)	
2	TURNERSVILLE ROAD SOUTH (CR212)		93.5	Normal wear & tear		
2	TURNSTONE DRIVE	LEISUREWOODS	71	Normal wear & tear		
2	TURTLEDOVE CIRCLE	DOVE HOLLOW ESTATES	92	Normal wear & tear		
2	TWISTED CREEK	CIRCLE N RANCH	96	Normal wear & tear		
2	TWISTED OAKS LANE	SHADOW CREEK	88.5	Normal wear & tear		
2	VAIL LANE	CIMARRON PARK	81.5	Normal wear & tear		
2	VALLEY VIEW DRIVE	GREEN PASTURES	88.5	Normal wear & tear		
2	VERBENA DRIVE	VILLAGE AT MEADOW WOODS	92	Normal wear & tear		
2	VERDIN DRIVE	LEISUREWOODS	71	Normal wear & tear		
2	VERMILLION MARBLE TRAIL	STONEFIELD	96	Normal wear & tear		
2	VESTRAL ROAD VIREO DRIVE	SHADOW CREEK LEISUREWOODS	88.5 71	Normal wear & tear Normal wear & tear		
2	WAKE GROVE	MEADOWS AT BUDA	96	Normal wear & tear		
2	WARPATH LANE	CIMARRON PARK	81.5	Normal wear & tear		
2	WATERFALL LANE	GREAT HILLS	83.5	Normal wear & tear		
2	WAXWING DRIVE	LEISUREWOODS	71	Normal wear & tear		
2	WHITE WING CIRCLE	DOVE HOLLOW ESTATES	82	Normal wear & tear		
2	WICKER PARK WAY	SUNFIELD	91	Normal wear & tear		
2	WIGEON STREET	CROSSHOUSE RANCH ESTATES	94	Normal wear & tear		
2	WILDFIRE COVE	SHADOW CREEK	88.5	Normal wear & tear		
2	WILEY WAY	WILEY	87.5	Normal wear & tear		
2	WILLET DRIVE	LEISUREWOODS	71	Normal wear & tear		
2	WILLIAMSON ROAD (CR120)		83.5	Normal wear & tear		
2	WILLOW CITY VALLEY	MEADOWS AT BUDA	88.5	Normal wear & tear		
2	WILLOW LEAF LANE	SUNFIELD	91	Normal wear & tear		
2	WILLOW TERRACE	GREEN PASTURES DOUBLE R	83.5	Normal wear & tear		+
2	WINDMILL WAY WINDY HILL ROAD (CR131)(PCT. 2)	DOUBLE R	96 64.5	Normal wear & tear Normal wear & tear		
2	WOOD HOLLOW COURT	OAK FOREST	86.5	Normal wear & tear		
2	WOODBROOK TRAIL	WOODBROOK	82	Normal wear & tear		
2	WOODLAND OAKS TRAIL	OAK FOREST	86.5	Normal wear & tear		
2	WREN ROAD	CHAPARRAL PARK	94	Normal wear & tear		
	WILLIAMOND	OTPAT ARRIVAL TARRE	/ -	Worman wear & tear		
3	ALLEGHENY COURT	SUMMER MOUNTAIN RANCH	82.5	Normal wear & tear		
3	ANGOSTURA LANE (CR344)	HILL COUNTRY RANCHES	86	Normal wear & tear		
3	ANNES TRAIL	ESTATES OF SAN MARCOS	82.5	Normal wear & tear		
3	APPALACHIAN TRAIL	SUMMER MOUNTAIN RANCH	82.5	Normal wear & tear		
3	ARROW POINT CIRCLE	WOODCREEK NORTH	95	Normal wear & tear		
3	ARROWHEAD PASS	SADDLERIDGE	79.5	Normal wear & tear		
3	ARROWHEAD POINT	BURNETT RANCH ESTATES	78.5	Normal wear & tear		
3	ARROYO DOBLE (CR154)	SIESTA VERDE	82.5	Normal wear & tear		
3	AVIAN DRIVE	FALCONWOOD	96.5	Normal wear & tear		
3	BACKUS ROAD	BACKUS ESTATES	90	Normal wear & tear		
3	BALLPARK ROAD	THE FIELDS AT WIMBERLEY SPRINGS	100	Normal wear & tear		
3	BARBERRY PARK	SIERRA WEST	93.5	Normal wear & tear		
3	BEE GEE ROAD (CR378)	ROLLING OAKS	85	Normal wear & tear		
<u>3</u>	BIG BEND DRIVE BILLIE BROOKS DRIVE (CR372)	THOMPSON RANCH ESTATES ROLLING OAKS	97.5 85	Normal wear & tear Normal wear & tear		
3	BILLY BLUFF TRAIL	MORNINGWOOD	82.5	Normal wear & tear		
3	BLUE SKY LANE	BIG SKY RANCH	100	Normal wear & tear		+
3	BOX CANYON ROAD (CR287)	BOX CANYON	96.5	Normal wear & tear		
3	BRIDLEGATE CIRCLE	BRIDLEWOOD RANCHES	82.5	Normal wear & tear		
3	BRIDLEWOOD RANCHES DRIVE	BRIDLEWOOD RANCHES	82.5	Normal wear & tear		
3	BUCKAROO CIRCLE	CEDAR OAKS MESA	100	Normal wear & tear		
3	BUCKSKIN PASS (CR373)	ROLLING OAKS	85	Normal wear & tear		
3	BUFFALO SPEEDWAY	ROLLING OAKS	85	Normal wear & tear		
3	BULLS EYE CIRCLE	WOODCREEK NORTH	95	Normal wear & tear		
3	BUMBLEBEE LANE	OLD OAKS ESTATES	85	Normal wear & tear		
3	BURNETT RANCH ROAD (CR318)	BURNETT RANCH ESTATES	78.5	Normal wear & tear		i .
3	BUTTERCUP LANE (CR286)		73	Normal wear & tear		
3	BUTTON BUSH COURT	WOODCREEK NORTH	100	Normal wear & tear		
3	BUZZARD HIGH ROAD (CR345)	HILL COUNTRY RANCHES	86	Normal wear & tear		
3	CALICHE COURT	WOODCREEK NORTH	99	Normal wear & tear		
3	CAMINO ASHLEY	BURNETT RANCH ESTATES	79.5	Normal wear & tear		
3	CAMINO DE RANCHO	LAS LOMAS (ENTRANCE)	87.5	Normal wear & tear		
3	CAMPFIRE CIRCLE	CEDAR OAKS MESA	99	Normal wear & tear		
			000	Normal wear & tear		
3	CAMPFIRE WAY	CEDAR OAKS MESA	99			
3	CAMPFIRE WAY CANNA LILY CIRCLE CANYON GAP ROAD	SIERRA WEST SADDLERIDGE	93.5 85	Normal wear & tear Normal wear & tear Normal wear & tear		

3	CANYON OAKS DRIVE	RIVER OAKS OF WIMBERLEY	83.5	Normal wear & tear		
3	CARNEY LANE (CR278)		79.5	Normal wear & tear		
3	CASCADE TRAIL	SUMMER MOUNTAIN RANCH	74.5	Normal wear & tear		
3	CATCLAW COVE	FOX RIDGE	85	Normal wear & tear		
3	CEDAR BEND ROAD	BURNETT RANCH ESTATES	81	Normal wear & tear		
3	CEDAR PARK	WILLOW CREEK ESTATES	85	Normal wear & tear		
3	CEDARWOOD CIRCLE	WOODCREEK NORTH	99	Normal wear & tear		
2	CHAPARRAL CIRCLE	CEDAR OAKS MESA	100	Normal wear & tear		
3						
3	CHAR CREST COURT	MORNINGWOOD	82.5	Normal wear & tear		
3	CHUCK WAGON CIRCLE	CEDAR OAKS MESA	100	Normal wear & tear		
3	CIELO RANCH DRIVE	CIELO RANCH	83.5	Normal wear & tear		
3	CIRCLE DRIVE (PCT. 3)	BURNETT RANCH	91	Normal wear & tear		
3	CLEAR LAKE DRIVE	CLEAR LAKE ESTATES	83.5	Normal wear & tear		
3						
	CLIFFSIDE ROAD	BURNETT RANCH ESTATES	83.5	Normal wear & tear		
3	CLYDESDALE DRIVE (CR259)	COUNTRY ESTATES	82.5	Normal wear & tear		
3	COCHISE COURT	WOODCREEK NORTH	98.5	Normal wear & tear		
3	CONDOR DRIVE	FALCONWOOD	96.5	Normal wear & tear		
3	CORRIE COURT	WILLOW CREEK ESTATES	85	Normal wear & tear		
3	COTTONWOOD ROAD	BURNETT RANCH ESTATES	72	Normal wear & tear		
3	COUNTRY ESTATES DRIVE (CR243)	COUNTRY ESTATES	80	Normal wear & tear		
3	COUNTRY PLACE DRIVE	WOODCREEK NORTH	100			
	COMPONE CANYON			Normal wear & tear		
3	COWPOKE CANYON	ROLLING OAKS	85	Normal wear & tear		
3	COWPOKE CIRCLE	CEDAR OAKS MESA	71.5	Normal wear & tear		
3	CRAZY CROSS ROAD	WOODCREEK NORTH	88.5	Normal wear & tear		
3	CREEKSIDE DRIVE	WOODCREEK NORTH	94	Normal wear & tear		
3	CRIPPLE CREEK COURT	WOODCREEK NORTH	100	Normal wear & tear		
3	CROOKED ARROW COURT	WOODCREEK NORTH	93.5	Normal wear & tear		
3	CROSS ROAD	ESTATES OF SAN MARCOS	82.5	Normal wear & tear		
3	CURRIE RANCH ROAD	MOUNTAIN VIEW ESTATES	100	Normal wear & tear		
3	CYPRESS CREEK LANE (CR252)	EAGLE ROCK RANCHITOS	74.5	Normal wear & tear		
3						
3	DAY DRIVE	KINGSWOOD	81.5	Normal wear & tear		
3	DAYS END ROAD	BURNETT RANCH ESTATES	77	Normal wear & tear		
3	DEER CREEK DRIVE	SUBURBAN OAKS	99	Normal wear & tear		
3	DEER LAKE COVE	DEER LAKE ESTATES	79.5	Normal wear & tear		
3	DEER LAKE ESTATES (CR291)	DEER LAKE ESTATES	75.5	Normal wear & tear		
3	DEER LAKE ROAD (CR317)	DEER LAKE ESTATES	77	Normal wear & tear		
3	DEER RIDGE ROAD	WOODCREEK NORTH	100	Normal wear & tear		
3	DEER RUN	DEER RUN	82	Normal wear & tear		
				Normal wear & tear		
3	DEFRWOOD DRIVE (CR116)					
3	DEERWOOD DRIVE (CR116)	DEERWOOD ESTATES	82.5	Normal wear & tear		
3	DEES STREET	DEERWOOD ESTATES LAUREL ESTATES	82.5 85	Normal wear & tear Normal wear & tear		
3	DEES STREET DERBY COURT	DEERWOOD ESTATES LAUREL ESTATES COUNTRY ESTATES	82.5 85 82.5	Normal wear & tear Normal wear & tear Normal wear & tear		
3 3 3	DEES STREET DERBY COURT DROVER CIRCLE	DEERWOOD ESTATES LAUREL ESTATES COUNTRY ESTATES CEDAR OAKS MESA	82.5 85 82.5 100	Normal wear & tear Normal wear & tear Normal wear & tear Normal wear & tear		
3 3 3 3	DEES STREET DERBY COURT DROVER CIRCLE EASTERN ROAD	DEERWOOD ESTATES LAUREL ESTATES COUNTRY ESTATES	82.5 85 82.5 100 83.5	Normal wear & tear Normal wear & tear Normal wear & tear Normal wear & tear Normal wear & tear		
3 3 3	DEES STREET DERBY COURT DROVER CIRCLE EASTERN ROAD EASTWOOD LANE	DEERWOOD ESTATES LAUREL ESTATES COUNTRY ESTATES CEDAR OAKS MESA GREEN ACRES	82.5 85 82.5 100 83.5 81.5	Normal wear & tear Normal wear & tear Normal wear & tear Normal wear & tear		
3 3 3 3	DEES STREET DERBY COURT DROVER CIRCLE EASTERN ROAD	DEERWOOD ESTATES LAUREL ESTATES COUNTRY ESTATES CEDAR OAKS MESA	82.5 85 82.5 100 83.5	Normal wear & tear Normal wear & tear Normal wear & tear Normal wear & tear Normal wear & tear Normal wear & tear		
3 3 3 3	DEES STREET DERBY COURT DROVER CIRCLE EASTERN ROAD EASTWOOD LANE EDGEWATER DRIVE	DEERWOOD ESTATES LAUREL ESTATES COUNTRY ESTATES CEDAR OAKS MESA GREEN ACRES CEDAR OAKS MESA	82.5 85 82.5 100 83.5 81.5 91.5	Normal wear & tear Normal wear & tear		
3 3 3 3 3 3 3	DEES STREET DERBY COURT DROVER CIRCLE EASTERN ROAD EASTWOOD LANE EDGEWATER DRIVE EL CAMINO REAL EAST	DEERWOOD ESTATES LAUREL ESTATES COUNTRY ESTATES CEDAR OAKS MESA GREEN ACRES CEDAR OAKS MESA WOODCREEK NORTH	82.5 85 82.5 100 83.5 81.5 91.5	Normal wear & tear Normal wear & tear Normal wear & tear Normal wear & tear Normal wear & tear Normal wear & tear Normal wear & tear Normal wear & tear		
3 3 3 3 3 3 3 3	DEES STREET DERBY COURT DROVER CIRCLE EASTERN ROAD EASTWOOD LANE EDGEWATER DRIVE EL CAMINO REAL EAST ELM HOLLOW	DEERWOOD ESTATES LAUREL ESTATES COUNTRY ESTATES CEDAR OAKS MESA GREEN ACRES CEDAR OAKS MESA WOODCREEK NORTH THE SETTLEMENT	82.5 85 82.5 100 83.5 81.5 91.5 95	Normal wear & tear Normal wear & tear		
3 3 3 3 3 3 3 3 3 3	DEES STREET DERBY COURT DROVER CIRCLE EASTERN ROAD EASTWOOD LANE EDGEWATER DRIVE EL CAMINO REAL EAST ELM HOLLOW FALCONWOOD DRIVE	DEERWOOD ESTATES LAUREL ESTATES COUNTRY ESTATES CEDAR OAKS MESA GREEN ACRES CEDAR OAKS MESA WOODCREEK NORTH THE SETILEMENT FALCONWOOD	82.5 85 82.5 100 83.5 81.5 91.5 95 85 96.5	Normal wear & tear Normal wear & tear Normal wear & tear Normal wear & tear Normal wear & tear Normal wear & tear Normal wear & tear Normal wear & tear Normal wear & tear Normal wear & tear Normal wear & tear Normal wear & tear		
3 3 3 3 3 3 3 3	DEES STREET DERBY COURT DROVER CIRCLE EASTERN ROAD EASTWOOD LANE EDGEWATER DRIVE EL CAMINO REAL EAST ELM HOLLOW	DEERWOOD ESTATES LAUREL ESTATES COUNTRY ESTATES CEDAR OAKS MESA GREEN ACRES CEDAR OAKS MESA WOODCREEK NORTH THE SETTLEMENT	82.5 85 82.5 100 83.5 81.5 91.5 95	Normal wear & tear Normal wear & tear		
3 3 3 3 3 3 3 3 3 3	DEES STREET DERBY COURT DROVER CIRCLE EASTERN ROAD EASTWOOD LANE EDGEWATER DRIVE EL CAMINO REAL EAST ELM HOLLOW FALCONWOOD DRIVE	DEERWOOD ESTATES LAUREL ESTATES COUNTRY ESTATES CEDAR OAKS MESA GREEN ACRES CEDAR OAKS MESA WOODCREEK NORTH THE SETILEMENT FALCONWOOD	82.5 85 82.5 100 83.5 81.5 91.5 95 85 96.5	Normal wear & tear Normal wear & tear Normal wear & tear Normal wear & tear Normal wear & tear Normal wear & tear Normal wear & tear Normal wear & tear Normal wear & tear Normal wear & tear Normal wear & tear Normal wear & tear	5-simple-span prestressed concrete I-girder bridge	8
3 3 3 3 3 3 3 3 3 3 3 3 3 3	DEES STREET DERBY COURT DROVER CIRCLE EASTERN ROAD EASTWOOD LANE EDGEWATER DRIVE EL CAMINO REAL EAST ELM HOLLOW FALCONWOOD DRIVE FICUS COURT FISCHER STORE ROAD (CR181)	DEERWOOD ESTATES LAUREL ESTATES COUNTRY ESTATES CCEDAR OAKS MESA GREEN ACRES CEDAR OAKS MESA WOODCREEK NORTH THE SETTLEMENT FALCONWOOD SIERRA WEST	82.5 85 82.5 100 83.5 81.5 91.5 95 85 96.5 93.5 78.5	Normal wear & tear Normal wear & tear Normal wear & tear Normal wear & tear Normal wear & tear Normal wear & tear Normal wear & tear Normal wear & tear Normal wear & tear Normal wear & tear Normal wear & tear Normal wear & tear Normal wear & tear Normal wear & tear Normal wear & tear	5-simple-span prestressed concrete I-girder bridge	8
3 3 3 3 3 3 3 3 3 3 3 3 3 3 3 3 3 3 3	DEES STREET DERBY COURT DROVER CIRCLE EASTERN ROAD EASTWOOD LANE EDGEWATER DRIVE EL CAMINO REAL EAST ELM HOLLOW FALCONWOOD DRIVE FICUS COURT FISCHER STORE ROAD (CR181) FLAMING CLIFF ROAD	DEERWOOD ESTATES LAUREL ESTATES COUNTRY ESTATES CEDAR OAKS MESA GREEN ACRES CEDAR OAKS MESA WOODCREEK NORTH THE SETILEMENT FALCONWOOD	82.5 85 82.5 100 83.5 81.5 91.5 95 85 96.5 93.5 93.5	Normal wear & tear Normal wear & tear Normal wear & tear Normal wear & tear Normal wear & tear Normal wear & tear Normal wear & tear Normal wear & tear Normal wear & tear Normal wear & tear Normal wear & tear Normal wear & tear Normal wear & tear Normal wear & tear Normal wear & tear Normal wear & tear Normal wear & tear	5-simple-span prestressed concrete I-girder bridge	8
3 3 3 3 3 3 3 3 3 3 3 3 3 3 3 3 3 3 3	DEES STREET DERBY COURT DROVER CIRCLE EASTERN ROAD EASTWOOD LANE EDGEWATER DRIVE EL CAMINO REAL EAST ELM HOLLOW FALCONWOOD DRIVE FICUS COURT FISCHER STORE ROAD (CR181) FLAMING CLIFF ROAD FLITE ACRES ROAD (CR173)	DEERWOOD ESTATES LAUREL ESTATES COUNTRY ESTATES CEDAR OAKS MESA GREEN ACRES CEDAR OAKS MESA WOODCREEK NORTH THE SETTLEMENT FALCONWOOD SIERRA WEST WOODCREEK NORTH	82.5 85 82.5 100 83.5 81.5 91.5 95 85 96.5 93.5 78.5	Normal wear & tear Normal wear & tear Normal wear & tear Normal wear & tear Normal wear & tear Normal wear & tear Normal wear & tear Normal wear & tear Normal wear & tear Normal wear & tear Normal wear & tear Normal wear & tear Normal wear & tear Normal wear & tear Normal wear & tear Normal wear & tear Normal wear & tear Normal wear & tear Normal wear & tear	S-simple-span prestressed concrete I-girder bridge	8
3 3 3 3 3 3 3 3 3 3 3 3 3 3 3 3 3 3 3	DEES STREET DERBY COURT DROVER CIRCLE EASTERN ROAD EASTWOOD LANE EDGEWATER DRIVE EL CAMINO REAL EAST ELM HOLLOW FALCONWOOD DRIVE FICUS COURT FISCHER STORE ROAD (CR181) FLAMING CLIFF ROAD	DEERWOOD ESTATES LAUREL ESTATES COUNTRY ESTATES CCEDAR OAKS MESA GREEN ACRES CEDAR OAKS MESA WOODCREEK NORTH THE SETTLEMENT FALCONWOOD SIERRA WEST	82.5 85 82.5 100 83.5 81.5 91.5 95 85 96.5 93.5 93.5	Normal wear & tear Normal wear & tear Normal wear & tear Normal wear & tear Normal wear & tear Normal wear & tear Normal wear & tear Normal wear & tear Normal wear & tear Normal wear & tear Normal wear & tear Normal wear & tear Normal wear & tear Normal wear & tear Normal wear & tear Normal wear & tear Normal wear & tear	5-simple-span prestressed concrete l-girder bridge	8
3 3 3 3 3 3 3 3 3 3 3 3 3 3 3 3 3 3 3	DEES STREET DERBY COURT DROVER CIRCLE EASTERN ROAD EASTERN ROAD EASTWOOD LANE EDGEWATER DRIVE EL CAMINO REAL EAST ELM HOLLOW FALCONWOOD DRIVE FICUS COURT FISCHER STORE ROAD (CR181) FLAMING CLIFF ROAD FLITE ACRES ROAD (CR173) FOX CREEK CIRCLE	DEERWOOD ESTATES LAUREL ESTATES COUNTRY ESTATES CEDAR OAKS MESA GREEN ACRES CEDAR OAKS MESA WOODCREEK NORTH THE SETTLEMENT FALCONWOOD SIERRA WEST WOODCREEK NORTH GUARRY SPRINGS	82.5 85 82.5 100 83.5 81.5 91.5 95 85 96.5 93.5 78.5 94 79	Normal wear & tear Normal wear & tear Normal wear & tear Normal wear & tear Normal wear & tear Normal wear & tear Normal wear & tear Normal wear & tear Normal wear & tear Normal wear & tear Normal wear & tear Normal wear & tear Normal wear & tear Normal wear & tear Normal wear & tear Normal wear & tear Normal wear & tear Normal wear & tear Normal wear & tear Normal wear & tear	5-simple-span prestressed concrete l-girder bridge	8
3 3 3 3 3 3 3 3 3 3 3 3 3 3 3 3 3 3 3	DEES STREET DERBY COURT DROVER CIRCLE EASTERN ROAD EASTWOOD LANE EDGEWATER DRIVE EL CAMINO REAL EAST ELM HOLLOW FALCONWOOD DRIVE FICUS COURT FISCHER STORE ROAD (CR181) FLAMING CLIFF ROAD FLITE ACRES ROAD (CR173) FOX CREEK CIRCLE FRIO LANE (CR341)	DEERWOOD ESTATES LAUREL ESTATES COUNTRY ESTATES CEDAR OAKS MESA GREEN ACRES CEDAR OAKS MESA WOODCREEK NORTH THE SETTLEMENT FALCONWOOD SIERRA WEST WOODCREEK NORTH	82.5 85 82.5 100 83.5 81.5 91.5 95 85 96.5 93.5 78.5 94 79 85	Normal wear & tear Normal wear & tear	5-simple-span prestressed concrete I-girder bridge	8
3 3 3 3 3 3 3 3 3 3 3 3 3 3 3 3 3 3 3	DEES STREET DERBY COURT DROVER CIRCLE EASTERN ROAD EASTWOOD LANE EDGEWATER DRIVE EL CAMINO REAL EAST ELM HOLLOW FALCONWOOD DRIVE FICUS COURT FISCHER STORE ROAD (CR181) FLAMING CLIFF ROAD FLITE ACRES ROAD (CR173) FOX CREEK CIRCLE FRIO LANE (CR341) FULTON RANCH ROAD (CR213)	DEERWOOD ESTATES LAUREL ESTATES COUNTRY ESTATES CEDAR OAKS MESA GREEN ACRES CEDAR OAKS MESA WOODCREEK NORTH THE SETTLEMENT FALCONWOOD SIERRA WEST WOODCREEK NORTH GUARRY SPRINGS	82.5 85 82.5 100 83.5 81.5 91.5 95 85 96.5 93.5 94 79 85	Normal wear & tear Normal wear & tear	5-simple-span prestressed concrete l-girder bridge	8
3 3 3 3 3 3 3 3 3 3 3 3 3 3 3 3 3 3 3	DEES STREET DERBY COURT DROVER CIRCLE EASTERN ROAD EASTWOOD LANE EDGEWATER DRIVE EL CAMINO REAL EAST ELM HOLLOW FALCONWOOD DRIVE FICUS COURT FISCHER STORE ROAD (CR181) FLAMING CLIFF ROAD FLITE ACRES ROAD (CR173) FOX CREEK CIRCLE FRIO LANE (CR341)	DEERWOOD ESTATES LAUREL ESTATES COUNTRY ESTATES CEDAR OAKS MESA GREEN ACRES CEDAR OAKS MESA WOODCREEK NORTH THE SETTLEMENT FALCONWOOD SIERRA WEST WOODCREEK NORTH GUARRY SPRINGS	82.5 85 82.5 100 83.5 81.5 91.5 95 85 96.5 93.5 78.5 94 79 85	Normal wear & tear Normal wear & tear	5-simple-span prestressed concrete I-girder bridge	8
3 3 3 3 3 3 3 3 3 3 3 3 3 3 3 3 3 3 3	DEES STREET DERBY COURT DROVER CIRCLE EASTERN ROAD EASTWOOD LANE EDGEWATER DRIVE EL CAMINO REAL EAST ELM HOLLOW FALCONWOOD DRIVE FICUS COURT FISCHER STORE ROAD (CR181) FLAMING CLIFF ROAD FLITE ACRES ROAD (CR173) FOX CREEK CIRCLE FRIO LANE (CR341) FULTON RANCH ROAD (CR213)	DEERWOOD ESTATES LAUREL ESTATES COUNTRY ESTATES CEDAR OAKS MESA GREEN ACRES CEDAR OAKS MESA WOODCREEK NORTH THE SETTLEMENT FALCONWOOD SIERRA WEST WOODCREEK NORTH GUARRY SPRINGS	82.5 85 82.5 100 83.5 81.5 91.5 95 85 96.5 93.5 94 79 85	Normal wear & tear Normal wear & tear	5-simple-span prestressed concrete l-girder bridge	8
3 3 3 3 3 3 3 3 3 3 3 3 3 3 3 3 3 3 3	DEES STREET DERBY COURT DROVER CIRCLE EASTERN ROAD EASTWOOD LANE EL CAMINO REAL EAST ELM HOLLOW FALCONWOOD DRIVE FICUS COURT FISCHER STORE ROAD (CR181) FLAMING CLIFF ROAD FLITE ACRES ROAD (CR173) FOX CREEK CIRCLE FRIO LANE (CR341) FULTON RANCH ROAD (CR213) G W HASCHKE LANE GENEVA GROVE COURT	DEERWOOD ESTATES LAUREL ESTATES COUNTRY ESTATES CEDAR OAKS MESA GREEN ACRES CEDAR OAKS MESA WOODCREEK NORTH THE SETITLEMENT FALCONWOOD SIERRA WEST WOODCREEK NORTH GUARRY SPRINGS HILL COUNTRY RANCHES MORNINGWOOD	82.5 85 82.5 100 83.5 81.5 91.5 95 85 96.5 93.5 78.5 94 79 85 86 77	Normal wear & tear Normal wear & tear	S-simple-span prestressed concrete I-girder bridge	8
3 3 3 3 3 3 3 3 3 3 3 3 3 3 3 3 3 3 3	DEES STREET DERBY COURT DROVER CIRCLE EASTERN ROAD EASTWOOD LANE EDGEWATER DRIVE EL CAMINO REAL EAST ELM HOLLOW FALCONWOOD DRIVE FICUS COURT FISCHER STORE ROAD (CR181) FLAMING CLIFF ROAD FLITE ACRES ROAD (CR173) FOX CREEK CIRCLE FRIO LANE (CR341) FULTON RANCH ROAD (CR213) G W HASCHKE LANE GENEVA GROVE COURT GLEN ELLEN COURT	DEERWOOD ESTATES LAUREL ESTATES COUNTRY ESTATES CEDAR OAKS MESA GREEN ACRES CEDAR OAKS MESA WOODCREK NORTH THE SETTLEMENT FALCONWOOD SIERRA WEST WOODCREEK NORTH UNOUNTRY ESTATES WOODCREEK NORTH THE SETTLEMENT FALCONWOOD SIERRA WEST WOODCREEK NORTH UNOUNTRY PANCHES MORNINGWOOD THE VINEYARD ESTATES	82.5 85 82.5 100 83.5 81.5 91.5 95 85 96.5 93.5 78.5 94 79 85 86 77	Normal wear & tear Normal wear & tear	5-simple-span prestressed concrete I-girder bridge	8
3 3 3 3 3 3 3 3 3 3 3 3 3 3 3 3 3 3 3	DEES STREET DERBY COURT DROVER CIRCLE EASTERN ROAD EASTERN ROAD EL CAMINO REAL EAST ELM HOLLOW FALCONWOOD DRIVE FICUS COURT FISCHER STORE ROAD (CR181) FLAMING CLIFF ROAD FLITE ACRES ROAD (CR173) FOX CREEK CIRCLE FRIO LANE (CR341) FULTON RANCH ROAD (CR213) G W HASCHKE LANE GENEVA GROVE COURT GLEN ELLEN COURT GRANDE SIERRA LANE	DEERWOOD ESTATES LAUREL ESTATES COUNTRY ESTATES CEDAR OAKS MESA GREEN ACRES CEDAR OAKS MESA GREEN ACRES CEDAR OAKS MESA WOODCREEK NORTH THE SETTLEMENT FALCONWOOD SIERRA WEST WOODCREEK NORTH QUARRY SPRINGS HILL COUNTRY RANCHES MORNINGWOOD THE VINEYARD ESTATES RUNNING ROPE	82.5 85 82.5 100 83.5 81.5 91.5 95 85 96.5 93.5 94 79 85 86 77 100 82.5 97.5 82.5	Normal wear & tear Normal wear & tear	5-simple-span prestressed concrete I-girder bridge	8
3 3 3 3 3 3 3 3 3 3 3 3 3 3 3 3 3 3 3	DEES STREET DERBY COURT DROVER CIRCLE EASTERN ROAD EASTWOOD LANE EDGEWATER DRIVE EL CAMINO REAL EAST ELM HOLLOW FALCONWOOD DRIVE FICUS COURT FISCHER STORE ROAD (CR181) FLAMING CLIFF ROAD FLITE ACRES ROAD (CR173) FOX CREEK CIRCLE FRIO LANE (CR341) FULTON RANCH ROAD (CR213) G W HASCHKE LANE GENEVA GROVE COURT GLEN ELLEN COURT	DEERWOOD ESTATES LAUREL ESTATES COUNTRY ESTATES CEDAR OAKS MESA GREEN ACRES CEDAR OAKS MESA WOODCREK NORTH THE SETTLEMENT FALCONWOOD SIERRA WEST WOODCREEK NORTH UNOUNTRY ESTATES WOODCREEK NORTH THE SETTLEMENT FALCONWOOD SIERRA WEST WOODCREEK NORTH UNOUNTRY PANCHES MORNINGWOOD THE VINEYARD ESTATES	82.5 85 82.5 100 83.5 81.5 91.5 95 85 96.5 93.5 78.5 94 79 85 86 77	Normal wear & tear Normal wear & tear	5-simple-span prestressed concrete I-girder bridge	8
3 3 3 3 3 3 3 3 3 3 3 3 3 3 3 3 3 3 3	DEES STREET DERBY COURT DROVER CIRCLE EASTERN ROAD EASTERN ROAD EASTERN ROAD EL CAMINO REAL EAST ELM HOLLOW FALCONWOOD DRIVE FICUS COURT FISCHER STORE ROAD (CR181) FLAMING CLIFF ROAD FLITE ACRES ROAD (CR173) FOX CREEK CIRCLE FRIO LANE (CR341) FULTON RANCH ROAD (CR213) G W HASCHKE LANE GENEVA GROVE COURT GRANDE SIERRA LANE GRANDE SIERRA LANE GREAT OAKS DRIVE	DEERWOOD ESTATES LAUREL ESTATES COUNTRY ESTATES CEDAR OAKS MESA GREEN ACRES CEDAR OAKS MESA WOODCREEK NORTH THE SETTLEMENT FALCONWOOD SIERRA WEST WOODCREEK NORTH CUARRY SPRINGS HILL COUNTRY RANCHES MORNINGWOOD THE VINEYARD ESTATES RUNNING ROPE MCCARTY OAKS	82.5 85 82.5 100 83.5 81.5 91.5 95 85 96.5 93.5 78.5 94 79 85 86 77 100 82.5 97.5 82.5	Normal wear & tear Normal wear & tear		
3 3 3 3 3 3 3 3 3 3 3 3 3 3 3 3 3 3 3	DEES STREET DERBY COURT DROVER CIRCLE EASTERN ROAD EASTWOOD LANE EL CAMINO REAL EAST ELM HOLLOW FALCONWOOD DRIVE FICUS COURT FISCHER STORE ROAD (CR181) FLAMING CLIFF ROAD FLITE ACRES ROAD (CR173) FOX CREEK CIRCLE FRIO LANE (CR341) FULTON RANCH ROAD (CR213) G W HASCHKE LANE GENEVA GROVE COURT GLEN ELLEN COURT GRANDE SIERRA LANE GRANDE SIERRA LANE GREAT OAKS DRIVE GREEN ACRES DRIVE GREEN ACRES DRIVE GREEN ACRES DRIVE GREEN ACRES DRIVE GREEN ACRES DRIVE GREEN ACRES DRIVE GREEN ACRES DRIVE GREEN ACRES DRIVE GREEN ACRES DRIVE GREEN ACRES DRIVE GREEN ACRES DRIVE GREEN ACRES DRIVE GREEN ACRES DRIVE GREEN ACRES DRIVE GREEN ACRES DRIVE (CR279)	DEERWOOD ESTATES LAUREL ESTATES COUNTRY ESTATES CCEDAR OAKS MESA GREEN ACRES CEDAR OAKS MESA WOODCREEK NORTH THE SETTLEMENT FALCONWOOD SIERRA WEST WOODCREEK NORTH OUARRY SPRINGS HILL COUNTRY RANCHES MORNINGWOOD THE VINEYARD ESTATES RUNNING ROPE MCCARTY OAKS GREEN ACRES	82.5 85 82.5 100 83.5 81.5 91.5 95 85 96.5 93.5 78.5 94 79 85 86 77 100 82.5 97.5 82.5	Normal wear & tear Normal wear & tear	5-simple-span prestressed concrete I-girder bridge Single-span precast concrete arch bridge	8
3 3 3 3 3 3 3 3 3 3 3 3 3 3 3 3 3 3 3	DEES STREET DERBY COURT DROVER CIRCLE EASTERN ROAD EASTWOOD LANE EDGEWATER DRIVE EL CAMINO REAL EAST ELM HOLLOW FALCONWOOD DRIVE FICUS COURT FISCHER STORE ROAD (CR181) FLAMING CLIFF ROAD FLITE ACRES ROAD (CR173) FOX CREEK CIRCLE FRIO LANE (CR341) FULTON RANCH ROAD (CR213) G W HASCHKE LANE GENEVA GROVE COURT GLEN ELLEN COURT GRANDE SIERRA LANE GREAT OAKS DRIVE GREEN ACRES DRIVE (CR279) HAMILTON HOLLOW	DEERWOOD ESTATES LAUREL ESTATES COUNTRY ESTATES CEDAR OAKS MESA GREEN ACRES CEDAR OAKS MESA WOODCREEK NORTH THE SETTLEMENT FALCONWOOD SIERRA WEST WOODCREEK NORTH QUARRY SPRINGS HILL COUNTRY RANCHES MORNINGWOOD THE VINEYARD ESTATES RUNNING ROPE MCCARTY OAKS GREEN ACRES KINGSWOOD	82.5 85 82.5 100 83.5 81.5 91.5 95 85 96.5 93.5 78.5 94 79 85 86 77 100 82.5 97.5 82.5 80 81 82.5	Normal wear & tear Normal wear & tear		
3 3 3 3 3 3 3 3 3 3 3 3 3 3 3 3 3 3 3	DEES STREET DERBY COURT DROVER CIRCLE EASTERN ROAD EASTWOOD LANE EDGEWATER DRIVE EL CAMINO REAL EAST ELM HOLLOW FALCONWOOD DRIVE FICUS COURT FISCHER STORE ROAD (CR181) FLAMING CLIFF ROAD FLITE ACRES ROAD (CR173) FOX CREEK CIRCLE FRIO LANE (CR341) FULTON RANCH ROAD (CR213) G W HASCHKE LANE GENEVA GROVE COURT GLEN ELLEN COURT GRANDE SIERRA LANE GREAT OAKS DRIVE GREEN ACRES DRIVE (CR279) HAMILTON HOLLOW	DEERWOOD ESTATES LAUREL ESTATES COUNTRY ESTATES CCEDAR OAKS MESA GREEN ACRES CEDAR OAKS MESA WOODCREEK NORTH THE SETTLEMENT FALCONWOOD SIERRA WEST WOODCREEK NORTH OUARRY SPRINGS HILL COUNTRY RANCHES MORNINGWOOD THE VINEYARD ESTATES RUNNING ROPE MCCARTY OAKS GREEN ACRES	82.5 85 82.5 100 83.5 81.5 91.5 95 85 96.5 93.5 78.5 94 79 85 86 77 100 82.5 97.5 82.5	Normal wear & tear Normal wear & tear		
3 3 3 3 3 3 3 3 3 3 3 3 3 3 3 3 3 3 3	DEES STREET DERBY COURT DROVER CIRCLE EASTERN ROAD EASTERN ROAD EL CAMINO REAL EAST ELM HOLLOW FALCONWOOD DRIVE FICUS COURT FISCHER STORE ROAD (CR181) FLAMING CLIFF ROAD FLITE ACRES ROAD (CR173) FOX CREEK CIRCLE FRIO LANE (CR341) FULTON RANCH ROAD (CR213) G W HASCHKE LANE GENEVA GROVE COURT GRANDE SIERRA LANE GREAT OAKS DRIVE GREEN ACRES DRIVE (CR279) HAMILTON HOLLOW HARMONS WAY (CR109)	DEERWOOD ESTATES LAUREL ESTATES COUNTRY ESTATES CEDAR OAKS MESA GREEN ACRES CEDAR OAKS MESA GREEN ACRES CEDAR OAKS MESA WOODCREEK NORTH THE SETTLEMENT FALCONWOOD SIERRA WEST WOODCREEK NORTH QUARRY SPRINGS HILL COUNTRY RANCHES MORNINGWOOD THE VINEYARD ESTATES RUNNING ROPE MCCARTY OAKS GREEN ACRES KINGSWOOD OAK RIDGE ESTATES	82.5 85 82.5 100 83.5 81.5 91.5 95 85 96.5 93.5 78.5 94 79 85 86 77 100 82.5 80 81 82.5	Normal wear & tear Normal wear & tear		
3 3 3 3 3 3 3 3 3 3 3 3 3 3 3 3 3 3 3	DEES STREET DERBY COURT DROVER CIRCLE EASTERN ROAD EASTERN ROAD EASTERN ROAD EL CAMINO REAL EAST ELM HOLLOW FALCONWOOD DRIVE FICUS COURT FISCHER STORE ROAD (CR181) FLAMING CLIFF ROAD FLITE ACRES ROAD (CR173) FOX CREEK CIRCLE FRIO LANE (CR341) FULTON RANCH ROAD (CR213) G W HASCHKE LANE GENEVA GROVE COURT GRANDE SIERRA LANE GREAT OAKS DRIVE GREEN ACRES DRIVE (CR279) HAMILTON HOLLOW HARMONS WAY (CR109) HARMONY LANE	DEERWOOD ESTATES LAUREL ESTATES COUNTRY ESTATES CEDAR OAKS MESA GREEN ACRES CEDAR OAKS MESA WOODCREEK NORTH THE SETTLEMENT FALCONWOOD SIERRA WEST WOODCREEK NORTH THE SETTLEMENT FALCONWOOD SIERRA WEST WOODCREEK NORTH THE VIDENAMENT WOODCREEK NORTH THE VIDENAMENT WOODCREEK NORTH CUARRY SPRINGS HILL COUNTRY RANCHES MORNINGWOOD THE VINEYARD ESTATES RUNNING ROPE MCCARTY OAKS GREEN ACRES KINGSWOOD OAK RIDGE ESTATES WOODCREEK NORTH	82.5 85 82.5 100 83.5 81.5 91.5 95 85 96.5 93.5 78.5 94 79 85 86 77 100 82.5 97.5 82.5 80 81 82.5	Normal wear & tear Normal wear & tear		
3 3 3 3 3 3 3 3 3 3 3 3 3 3 3 3 3 3 3	DEES STREET DERBY COURT DROVER CIRCLE EASTERN ROAD EASTWOOD LANE EL CAMINO REAL EAST ELM HOLLOW FALCONWOOD DRIVE FICUS COURT FISCHER STORE ROAD (CR181) FLAMING CLIFF ROAD FLITE ACRES ROAD (CR173) FOX CREEK CIRCLE FRIO LANE (CR341) FULTON RANCH ROAD (CR213) G W HASCHKE LANE GENEVA GROVE COURT GLEN ELLEN COURT GRANDE SIERRA LANE GREAT OAKS DRIVE GREEN ACRES DRIVE GREEN ACRES DRIVE GREEN ACRES DRIVE GREEN ACRES DRIVE HAMILTON HOLLOW HARMONS WAY (CR109) HAMILTON HOLLOW HARMONS WAY (CR109) HARMONS VAY (CR109) HARMONS VAY (CR109) HARMONS VAY (CR109) HARMONS VAY (CR109)	DEERWOOD ESTATES LAUREL ESTATES COUNTRY ESTATES CCEDAR OAKS MESA GREEN ACRES CEDAR OAKS MESA GREEN ACRES CEDAR OAKS MESA WOODCREEK NORTH THE SETTLEMENT FALCONWOOD SIERRA WEST WOODCREEK NORTH QUARRY SPRINGS HILL COUNTRY RANCHES MORNINGWOOD THE VINEYARD ESTATES RUNNING ROPE MCCARTY OAKS GREEN ACRES KINGSWOOD OAK RIDGE ESTATES WOODCREEK NORTH RIVER OAKS OF WIMBERLEY	82.5 85 82.5 100 83.5 81.5 91.5 95 85 96.5 93.5 78.5 94 79 85 86 77 100 82.5 97.5 82.5 80 81 82.5 80 81 82.5	Normal wear & tear Normal wear & tear		
3 3 3 3 3 3 3 3 3 3 3 3 3 3 3 3 3 3 3	DEES STREET DERBY COURT DROVER CIRCLE EASTERN ROAD EASTERN ROAD EASTERN ROAD EL CAMINO REAL EAST ELM HOLLOW FALCONWOOD DRIVE FICUS COURT FISCHER STORE ROAD (CR181) FLAMING CLIFF ROAD FLITE ACRES ROAD (CR173) FOX CREEK CIRCLE FRIO LANE (CR341) FULTON RANCH ROAD (CR213) G W HASCHKE LANE GENEVA GROVE COURT GRANDE SIERRA LANE GREAT OAKS DRIVE GREEN ACRES DRIVE (CR279) HAMILTON HOLLOW HARMONS WAY (CR109) HARMONY LANE	DEERWOOD ESTATES LAUREL ESTATES COUNTRY ESTATES CEDAR OAKS MESA GREEN ACRES CEDAR OAKS MESA WOODCREEK NORTH THE SETTLEMENT FALCONWOOD SIERRA WEST WOODCREEK NORTH THE SETTLEMENT FALCONWOOD SIERRA WEST WOODCREEK NORTH THE VIDENAMENT WOODCREEK NORTH THE VIDENAMENT WOODCREEK NORTH CUARRY SPRINGS HILL COUNTRY RANCHES MORNINGWOOD THE VINEYARD ESTATES RUNNING ROPE MCCARTY OAKS GREEN ACRES KINGSWOOD OAK RIDGE ESTATES WOODCREEK NORTH	82.5 85 82.5 100 83.5 81.5 91.5 95 85 96.5 93.5 78.5 94 79 85 86 77 100 82.5 97.5 82.5 80 81 82.5	Normal wear & tear Normal wear & tear		
3 3 3 3 3 3 3 3 3 3 3 3 3 3 3 3 3 3 3	DEES STREET DERBY COURT DROVER CIRCLE EASTERN ROAD EASTERN ROAD EL CAMINO REAL EAST ELM HOLLOW FALCONWOOD DRIVE FICUS COURT FISCHER STORE ROAD (CR181) FLAMING CLIFF ROAD FLITE ACRES ROAD (CR173) FOX CREEK CIRCLE FRIO LANE (CR341) FULTON RANCH ROAD (CR213) G W HASCHKE LANE GENEVA GROVE COURT GLEN ELLEN COURT GRANDE SIERRA LANE GREAT OAKS DRIVE GREEN ACRES DRIVE (CR279) HAMILTON HOLLOW HARMONY LANE HIDDEN VALLEY ROAD (CR217)	DEERWOOD ESTATES LAUREL ESTATES COUNTRY ESTATES CEDAR OAKS MESA GREEN ACRES CEDAR OAKS MESA GREEN ACRES CEDAR OAKS MESA WOODCREEK NORTH THE SETTLEMENT FALCONWOOD SIERRA WEST WOODCREEK NORTH OUARRY SPRINGS HILL COUNTRY RANCHES MORNINGWOOD THE VINEYARD ESTATES RUNNING ROPE MCCARTY OAKS GREEN ACRES KINGSWOOD OAK RIDGE ESTATES WOODCREEK NORTH RIVER OAKS OF WIMBERLEY HIDDEN VALLEY ESTATES	82.5 85 82.5 100 83.5 81.5 91.5 95 86 96.5 93.5 78.5 94 79 85 86 77 100 82.5 97.5 82.5 80 81 81 82.5 81 81 82.5	Normal wear & tear Normal wear & tear		
3 3 3 3 3 3 3 3 3 3 3 3 3 3 3 3 3 3 3	DEES STREET DERBY COURT DROVER CIRCLE EASTERN ROAD EASTERN ROAD EASTWOOD LANE EDGEWATER DRIVE EL CAMINO REAL EAST ELM HOLLOW FALCONWOOD DRIVE FICUS COURT FISCHER STORE ROAD (CR181) FLAMING CLIFF ROAD FLITE ACRES ROAD (CR173) FOX CREEK CIRCLE FRIO LANE (CR341) FULTON RANCH ROAD (CR213) G W HASCHKE LANE GENEVA GROVE COURT GRANDE SIERRA LANE GREAT OAKS DRIVE GREEN ACRES DRIVE (CR279) HAMILTON HOLLOW HARMONS WAY (CR109) HARMONS WAY (CR109) HARMONY LANE HIDDEN OAKES HIDDEN OAKES HIDDEN OAKES HIDDEN OAKLES HIDDEN OAKLES HIDDEN OAKLES HIDDEN WALLEY ROAD (CR217) HIGH MESA DRIVE	DEERWOOD ESTATES LAUREL ESTATES COUNTRY ESTATES CEDAR OAKS MESA GREEN ACRES CEDAR OAKS MESA GREEN ACRES CEDAR OAKS MESA WOODCREEK NORTH THE SETTLEMENT FALCONWOOD SIERRA WEST WOODCREEK NORTH QUARRY SPRINGS HILL COUNTRY RANCHES MORNINGWOOD THE VINEYARD ESTATES RUNNING ROPE MCCARTY OAKS GREEN ACRES KINGSWOOD OAK RIDGE ESTATES WOODCREEK NORTH RIVER OAKS OF WIMBERLEY HIDDEN VALLEY ESTATES CEDAR OAKS MESA	82.5 85 82.5 100 83.5 81.5 91.5 95 85 96.5 93.5 78.5 94 79 85 86 77 100 82.5 80 81 82.5 80 81 82.5 81 82.5 83.5 84.5 85 86.5 87.5 88.5	Normal wear & tear Normal wear & tear		
3 3 3 3 3 3 3 3 3 3 3 3 3 3 3 3 3 3 3	DEES STREET DERBY COURT DROVER CIRCLE EASTERN ROAD EASTERN ROAD EL CAMINO REAL EAST ELM HOLLOW FALCONWOOD DRIVE FICUS COURT FISCHER STORE ROAD (CR181) FLAMING CLIFF ROAD FLITE ACRES ROAD (CR173) FOX CREEK CIRCLE FRIO LANE (CR341) FULTON RANCH ROAD (CR213) G W HASCHKE LANE GENEVA GROVE COURT GRANDE SIERRA LANE GRANDE SIERRA LANE GREEN ACRES DRIVE (CR279) HAMILTON HOLLOW HARMONS WAY (CR109) HARMONS WAY (CR109) HARMONS WAY (CR109) HARMONS WAY (CR107) HIGH MESA DRIVE HIGH RIDGE CIRCLE HIGH RIDGE CIRCLE HIGH RIDGE CIRCLE	DEERWOOD ESTATES LAUREL ESTATES COUNTRY ESTATES CEDAR OAKS MESA GREEN ACRES CEDAR OAKS MESA WOODCREEK NORTH THE SETTLEMENT FALCONWOOD SIERRA WEST WOODCREEK NORTH THE SETTLEMENT FALCONWOOD SIERRA WEST WOODCREEK NORTH THE VIDEN AND AND AND AND AND AND AND AND AND AN	82.5 85 82.5 100 83.5 81.5 91.5 95 85 96.5 93.5 78.5 94 79 85 86 77 100 82.5 97.5 82.5 80 81 82.5 80 81 82.5	Normal wear & tear Normal wear & tear		
3 3 3 3 3 3 3 3 3 3 3 3 3 3 3 3 3 3 3	DEES STREET DERBY COURT DROVER CIRCLE EASTERN ROAD EASTERN ROAD EASTWOOD LANE EDGEWATER DRIVE EL CAMINO REAL EAST ELM HOLLOW FALCONWOOD DRIVE FICUS COURT FISCHER STORE ROAD (CR181) FLAMING CLIFF ROAD FLITE ACRES ROAD (CR173) FOX CREEK CIRCLE FRIO LANE (CR341) FULTON RANCH ROAD (CR213) G W HASCHKE LANE GENEVA GROVE COURT GRANDE SIERRA LANE GREAT OAKS DRIVE GREEN ACRES DRIVE (CR279) HAMILTON HOLLOW HARMONS WAY (CR109) HARMONS WAY (CR109) HARMONY LANE HIDDEN OAKES HIDDEN OAKES HIDDEN OAKES HIDDEN OAKLES HIDDEN OAKLES HIDDEN OAKLES HIDDEN WALLEY ROAD (CR217) HIGH MESA DRIVE	DEERWOOD ESTATES LAUREL ESTATES COUNTRY ESTATES CEDAR OAKS MESA GREEN ACRES CEDAR OAKS MESA GREEN ACRES CEDAR OAKS MESA WOODCREEK NORTH THE SETTLEMENT FALCONWOOD SIERRA WEST WOODCREEK NORTH QUARRY SPRINGS HILL COUNTRY RANCHES MORNINGWOOD THE VINEYARD ESTATES RUNNING ROPE MCCARTY OAKS GREEN ACRES KINGSWOOD OAK RIDGE ESTATES WOODCREEK NORTH RIVER OAKS OF WIMBERLEY HIDDEN VALLEY ESTATES CEDAR OAKS MESA	82.5 85 82.5 100 83.5 81.5 91.5 95 85 96.5 93.5 78.5 94 79 85 86 77 100 82.5 80 81 82.5 80 81 82.5 81 82.5 83.5 84.5 85 86.5 87.5 88.5	Normal wear & tear Normal wear & tear		
3 3 3 3 3 3 3 3 3 3 3 3 3 3 3 3 3 3 3	DEES STREET DERBY COURT DROVER CIRCLE EASTERN ROAD EASTERN ROAD EL CAMINO REAL EAST ELM HOLLOW FALCONWOOD DRIVE FICUS COURT FISCHER STORE ROAD (CR181) FLAMING CLIFF ROAD FLITE ACRES ROAD (CR173) FOX CREEK CIRCLE FRIO LANE (CR341) FULTON RANCH ROAD (CR213) G W HASCHKE LANE GENEVA GROVE COURT GRANDE SIERRA LANE GRANDE SIERRA LANE GREEN ACRES DRIVE (CR279) HAMILTON HOLLOW HARMONS WAY (CR109) HARMONS WAY (CR109) HARMONS WAY (CR109) HARMONS WAY (CR107) HIGH MESA DRIVE HIGH RIDGE CIRCLE HIGH RIDGE CIRCLE HIGH RIDGE CIRCLE	DEERWOOD ESTATES LAUREL ESTATES COUNTRY ESTATES CEDAR OAKS MESA GREEN ACRES CEDAR OAKS MESA WOODCREEK NORTH THE SETTLEMENT FALCONWOOD SIERRA WEST WOODCREEK NORTH THE SETTLEMENT FALCONWOOD SIERRA WEST WOODCREEK NORTH THE VIDEN AND AND AND AND AND AND AND AND AND AN	82.5 85 82.5 100 83.5 81.5 91.5 95 85 96.5 93.5 78.5 94 79 85 86 77 100 82.5 97.5 82.5 80 81 82.5 80 81 82.5	Normal wear & tear Normal wear & tear		

3	HILLS EDGE ROAD (CR324)		87	Normal wear & tear	I	
3		CLEDDA WEST				+
3	HONEYCOMB CIRCLE	SIERRA WEST	93.5	Normal wear & tear		
3	HONEYSUCKLE LANE	WOODCREEK NORTH	96.5	Normal wear & tear		
3	HORTON PREISS ROAD		93	Normal wear & tear		
3	HOWARD PLACE	WILLOW CREEK ESTATES	85	Normal wear & tear		
3	HUGO ROAD (CR214)		78.5	Normal wear & tear		
3	HUMMINGBIRD LANE	BURNETT RANCH ESTATES	79.5	Normal wear & tear		
3	HUNTER RIDGE ROAD	HUNTER RIDGE	82.5	Normal wear & tear		
3	HUNTERS CIRCLE	SUBURBAN OAKS	99	Normal wear & tear		1
3	HUNTERS GLEN DRIVE (CR261)	HUNTERS GLEN	74.5	Normal wear & tear		+
3	INDIAN PRINCESS	WOODCREEK NORTH	91	Normal wear & tear		+
3	INDIAN TRAIL	BURNETT RANCH ESTATES	78.5	Normal wear & tear		+
3	IRON WOOD LANE	WOODCREEK NORTH	96.5	Normal wear & tear		+
3		WOODCREEK NORTH		_		
3	JACOBS WELL ROAD (CR182)		99	Normal wear & tear	2 - 10'x5' precast concrete multiple box culverts	7
3	JAMES STREET	LAUREL ESTATES	85	Normal wear & tear		
3	JASMINE COURT	SIERRA WEST	93.5	Normal wear & tear		
3	JENNIFER LANE (CR374)	ROLLING OAKS	76	Normal wear & tear		
3	KAYS COVE	ESTATES OF SAN MARCOS	82.5	Normal wear & tear		
3	KINGS CREST	WOODCREEK NORTH	100	Normal wear & tear		
3	KNIGHT STREET	KINGSWOOD	80	Normal wear & tear		
3	LA TOYA TRAIL	WOODCREEK NORTH	100	Normal wear & tear		1
3	LAKESIDE DRIVE (CR343)	HILL COUNTRY RANCHES	83.5	Normal wear & tear		1
3	LAME HOSS LANE	ROLLING OAKS	85	Normal wear & tear		+
3	LARIAT CIRCLE	CEDAR OAKS MESA	97.5	Normal wear & tear		+
3			85			+
3	LAUREL HILL ROAD	LAUREL ESTATES		Normal wear & tear		+
3	LAZY C CIRCLE	CEDAR OAKS MESA	100	Normal wear & tear		
3	LAZY LANE	SLEEPY HOLLOW	80	Normal wear & tear		
3	LEA LANE	LEA ACRES	78.5	Normal wear & tear		
3	LEDGEROCK ROAD (CR244)	LEDGEROCK	83.5	Oil/Gas Related Damage		
3	LIMESTONE LANE (CR370)	ROLLING OAKS	82.5	Normal wear & tear		
3	LIMESTONE TRAIL		86	Normal wear & tear		1
3	LINK CROSSING	HILLCROFT	83.5	Normal wear & tear		
3	LITTLE ARKANSAS ROAD (CR174)		93	Normal wear & tear		
3	LITTLE BEND DRIVE	THOMPSON RANCH ESTATES	97.5	Normal wear & tear		
3	LIVE OAK DRIVE (MOUNTAIN CREST)	MOUNTAIN CREST	100	Normal wear & tear		1
3	LIVE OAK HILLS COURT	RANCHO ENCINO	74.5	Normal wear & tear		+
3	LONE MAN MOUNTAIN ROAD (CR183)	KANONO ENGINO	92.5	Normal wear & tear		+
3	LONESOME TRAIL (CR371)	ROLLING OAKS	80	+		+
3				Normal wear & tear		+
	LONG BOW LANE	WOODCREEK NORTH	88.5	Normal wear & tear		+
3	LONGCOPE LOOP	TURKEY HOLLOW	91.5	Normal wear & tear		
3	LONGHORN CIRCLE	CEDAR OAKS MESA	99	Normal wear & tear		
3	LONGHORN TRAIL (CR246)		77	Normal wear & tear		
3	MAPLE STREET	KINGSWOOD	80	Normal wear & tear		
3	MARIGOLD COURT	SIERRA WEST	93.5	Normal wear & tear		
3	MARTINS CREST	ESTATES OF SAN MARCOS	82.5	Normal wear & tear		
3	MCCARTY LANE EAST (CR233)(PCT. 3)		66.5	Normal wear & tear		
3	MCCARTY LANE WEST (CR233)		66.5	Normal wear & tear		1
3	MEADOW LANE EAST (CR322)	CYPRESS CREEK ACRES	81	Normal wear & tear		
3	MEADOW LANE WEST (CR310)	HILLCROFT	83.5	Normal wear & tear		1
3	MEMORY LANE	WOODCREEK NORTH	96.5	Normal wear & tear		+
	MESA SIERRA LANE	RUNNING ROPE	82.5	+		+
3				Normal wear & tear		+
3	MESQUITE STREET	KINGSWOOD	80	Normal wear & tear		+
3	MIDLAND STREET	WOODCREEK NORTH	95	Normal wear & tear		
3	MISSION TRAIL	SADDLERIDGE	79.5	Normal wear & tear		
3	MISTI LANE (CR375)	ROLLING OAKS	80	Normal wear & tear		
3	MONTELL ROAD (CR339)	HILL COUNTRY RANCHES	86	Normal wear & tear		
3	MOONDANCE TRAIL	BIG SKY RANCH	100	Normal wear & tear		
3		MORNINGWOOD	82.5	Normal wear & tear		
3	MORNINGMIST COURT			Normal wear & tear		1
	MORNINGMIST COURT MORNINGWOOD DRIVE	MORNINGWOOD	82.5	Normal wear & tear		
3	MORNINGWOOD DRIVE	MORNINGWOOD				+
3	MORNINGWOOD DRIVE MOSS ROSE LANE	MORNINGWOOD SIERRA WEST	93.5	Normal wear & tear		
3 3	MORNINGWOOD DRIVE MOSS ROSE LANE MOSSY OAKS LANE	MORNINGWOOD SIERRA WEST WOODCREEK NORTH	93.5 96	Normal wear & tear Normal wear & tear		
3 3	MORNINGWOOD DRIVE MOSS ROSE LANE MOSSY OAKS LANE MOUNTAIN DRIVE	MORNINGWOOD SIERRA WEST WOODCREEK NORTH WILLOW CREEK ESTATES	93.5 96 100	Normal wear & tear Normal wear & tear Normal wear & tear		-
	MORNINGWOOD DRIVE MOSS ROSE LANE MOSSY OAKS LANE	MORNINGWOOD SIERRA WEST WOODCREEK NORTH	93.5 96	Normal wear & tear Normal wear & tear		

3	MT GAINOR ROAD (CR220)(PCT. 3)		73.5	Normal wear & tear	
3	MT OLIVE SCHOOL ROAD (CR245)(PCT. 3)		77	Normal wear & tear	
3	MT SHARP ROAD (CR219)		79.5	Oil/Gas Related Damage	
3	MULBERRY COURT	KINGSWOOD	80	Normal wear & tear	1
3	MUSTANG LANE (CR231)	COUNTRY ESTATES	82.5	Normal wear & tear	1
3	MUSTANG VALLEY TRAIL	MUSTANG VALLEY	88.5	Normal wear & tear	1
3	NAPA COURT	THE VINEYARD ESTATES	97.5	Normal wear & tear	1
3	NARROWS ROAD (CR114)	THE VINEINING EGINTEG	86.5	Normal wear & tear	1
3	NORTHWEST HILLS ROAD	NORTHWEST HILLS	79.5	Normal wear & tear	
3	OAK HAVEN	WILLOW CREEK ESTATES	85	Normal wear & tear	
3	OAK HEIGHTS	RIVER OAKS OF WIMBERLEY	83.5	Normal wear & tear	+
3	OAK HOLLOW DRIVE	THE SETTLEMENT	85	Normal wear & tear	
3	OAK KNOB DRIVE	RIVER OAKS OF WIMBERLEY	83.5	Normal wear & tear	+
3	OAK RUN DRIVE	RIVER OAKS OF WIMBERLEY	79.5	Normal wear & tear	+
3	OAK SHADOW	FOX RIDGE	85	Normal wear & tear	
3	OAK STREET	KINGSWOOD	80		+
3	OAK VALLEY DRIVE	RIVER OAKS OF WIMBERLEY	86	Normal wear & tear Normal wear & tear	+
3		OAKWOOD ESTATES	74.5		+
3	OAKWOOD LOOP (CR003)	WOODCREEK NORTH	99	Normal wear & tear	+
	OLD MINE COURT	WOODCREEK NORTH		Normal wear & tear	+
3	OLD OAKS RANCH ROAD (CR221)	CUMMED MOUNTAIN BANGU	73.5	Normal wear & tear	+
	OZARK DRIVE	SUMMER MOUNTAIN RANCH	75.5	Normal wear & tear	+
3	PALOMINO LANE (CR226)	COUNTRY ESTATES	82.5	Normal wear & tear	+
3	PAMPAS PASS	MCCARTY OAKS	82.5	Normal wear & tear	+
3	PASO DEL ROBLES (CR145)	SIESTA VERDE	82.5	Normal wear & tear	
3	PEALE ROAD	SPRING HOLLOW	83.5	Normal wear & tear	<u> </u>
3	PENTA COURT	SIERRA WEST	93.5	Normal wear & tear	<u> </u>
3	PEREGRINE DRIVE	FALCONWOOD	96.5	Normal wear & tear	<u> </u>
3	PHILO STREET	LAUREL ESTATES	77.5	Normal wear & tear	
3	PICO COURT	FALCONWOOD	96.5	Normal wear & tear	
3	PINION TRAIL	LEA ACRES	79.5	Normal wear & tear	
3	PINTO LANE (CR257)	COUNTRY ESTATES	82.5	Normal wear & tear	
3	PIONEER TRAIL (CR346) (PCT. 3)	THE SETTLEMENT	85	Normal wear & tear	
3	PLAINVIEW ROAD (CR338)	HILL COUNTRY RANCHES	83.5	Normal wear & tear	
3	PLEASANT VALLEY	WOODCREEK NORTH	83.5	Normal wear & tear	
3	PLUMA COURT	FALCONWOOD	96.5	Normal wear & tear	
3	PORTULACA COURT	SIERRA WEST	93.5	Normal wear & tear	
3	POSEY ROAD (CR235)(PCT. 3)		59	Normal wear & tear	
3	POST OAK ROAD	BURNETT RANCH ESTATES	72	Normal wear & tear	
3	POWDER HORN TRAIL (CR271)	HUNTERS GLEN	77.5	Normal wear & tear	
3	PUMP STATION ROAD (CR218)		81	Oil/Gas Related Damage	
3	PURGATORY PASS	SUMMER MOUNTAIN RANCH	78.5	Normal wear & tear	
3	PURGATORY ROAD (CR215)		80	Normal wear & tear	
3	PURPLE SAGE (CR378)	ROLLING OAKS	85	Normal wear & tear	
3	QUAIL RUN DRIVE (CR272)		72.5	Normal wear & tear	
3	QUARRY CREST CIRCLE	QUARRY SPRINGS	85	Normal wear & tear	
3	QUARRY SPRING DRIVE	QUARRY SPRINGS	85	Normal wear & tear	
3	QUIVER COURT	WOODCREEK NORTH	97.5	Normal wear & tear	
3	RABBIT ROAD (CR342)	HILL COUNTRY RANCHES	86	Normal wear & tear	
3	RAMBLING CREEK CIRCLE	WOODCREEK NORTH	97.5	Normal wear & tear	
3	RAMBLING OAKS DRIVE	RIVER OAKS OF WIMBERLEY	83.5	Normal wear & tear	
3	RANCHO ENCINO DRIVE	RANCHO ENCINO	80	Normal wear & tear	
3	RED CORRAL RANCH ROAD (CR113)		83.5	Normal wear & tear	
3	RED SKY ROAD	MOUNT OLIVE RANCH	100	Normal wear & tear	
3	REDWOOD CIRCLE	WOODCREEK NORTH	100	Normal wear & tear	
3	REIMER AVENUE	LAUREL ESTATES	75	Normal wear & tear	
3	REMUDA RUN	CEDAR OAKS MESA	100	Normal wear & tear	
3	RHAPSODY LANE	WOODCREEK NORTH	99	Normal wear & tear	
3	RIDGE OAK DRIVE	RIVER OAKS OF WIMBERLEY	79.5	Normal wear & tear	
3	RIDGEWOOD CIRCLE	WOODCREEK NORTH	100	Normal wear & tear	1
3	RIM ROCK RANCH ROAD		89	Normal wear & tear	1
3	RIMROCK LANE	FOX RIDGE	85	Normal wear & tear	<u> </u>
	RIVER MOUNTAIN ROAD		100	Normal wear & tear	1
3					
3	RIVER OAKS DRIVE	RIVER OAKS OF WIMBERLEY	86	Normal wear & tear	

	DOOR HOLLOW ALBOLD	WOOD ODES!! NODE!!	0.5		I	
3	ROCK HOLLOW CIRCLE	WOODCREEK NORTH	95	Normal wear & tear		
3	ROLLING HILLS DRIVE (SHADOW VALLEY)(PCT. 3)	SHADOW VALLEY	77	Normal wear & tear		
3	ROLLING OAKS	WILLOW CREEK ESTATES	85	Normal wear & tear		
3	ROLLING OAKS DRIVE (CR369)	ROLLING OAKS	76.5	Normal wear & tear		
3	ROUNDUP DRIVE	CEDAR OAKS MESA	100	Normal wear & tear		
3	SACHTLEBEN ROAD (CR180)		77	Normal wear & tear		
3	SADDLE ROCK RIDGE	WOODCREEK NORTH	91	Normal wear & tear		1
3	SADDLERIDGE DRIVE	SADDLERIDGE	79.5	Normal wear & tear		†
3	SALVIA COURT	SIERRA WEST	93.5			+
				Normal wear & tear		.
3	SANDY POINT ROAD	BURNETT RANCH ESTATES	74.5	Normal wear & tear		
3	SCENIC CANYON LANE	SCENIC CANYON	100	Normal wear & tear		
3	SCENIC WAY (CR310)	HILLCROFT	83.5	Normal wear & tear		
3	SCUDDER LANE (CR316)		79.5	Normal wear & tear		
3	SENDERO DRIVE	DEERWOOD ESTATES	82.5	Normal wear & tear		
3	SERENADE CIRCLE	WOODCREEK NORTH	96.5	Normal wear & tear		
3	SETTLERS ROAD (CR256)	THE HIGHLANDS	96.5	Normal wear & tear		1
3	SHADOW TRAIL		41	Normal wear & tear		1
3	SHADOW VALLEY	SHADOW VALLEY	93.5			+
				Normal wear & tear		+
3	SHETLAND LANE (CR258)	COUNTRY ESTATES	82.5	Normal wear & tear		
3	SKY RANCH CIRCLE	SKYLINE RANCH	82	Normal wear & tear		
3	SKYLINE DRIVE (CR176)	SKYLINE ACRES	79.5	Normal wear & tear		
3	SKYLINE RIDGE LOOKOUT	SKYLINE RANCH	82	Normal wear & tear		
3	SKYLINE SUMMIT VISTA	SKYLINE RANCH	79.5	Normal wear & tear		
3	SMOKEY MOUNTAIN DRIVE	SUMMER MOUNTAIN RANCH	82.5	Normal wear & tear		1
3	SONATA CIRCLE	WOODCREEK NORTH	99	Normal wear & tear		İ
3	SPICEWOOD CIRCLE	WOODCREEK NORTH	99	Normal wear & tear		1
3		WOODCREEK NORTH				+
	SPOKE HOLLOW ROAD (CR314)	WOOD ODERW MODELL	68	Normal wear & tear		+
3	SPRUCEWOOD DRIVE	WOODCREEK NORTH	91	Normal wear & tear		
3	ST HELENA COURT	THE VINEYARD ESTATES	97.5	Normal wear & tear		
3	STARLIGHT TRAIL	BIG SKY RANCH	100	Normal wear & tear		
3	STEEPLEBROOK DRIVE	BRIDLEWOOD RANCHES	82.5	Normal wear & tear		
3	STEPPING STONE COURT	WOODCREEK NORTH	95	Normal wear & tear		
3	STONE MOUNTAIN TRAIL	SUMMER MOUNTAIN RANCH	82.5	Normal wear & tear		1
3	STONY CREEK VISTA	SKYLINE RANCH	82	Normal wear & tear		1
2	SUMMER MOUNTAIN DRIVE	SUMMER MOUNTAIN RANCH	82.5	Normal wear & tear		+
3						+
	SUMMIT DRIVE EAST (CR321)	CYPRESS CREEK ACRES	81	Normal wear & tear		
3	SUMMIT DRIVE WEST	HILLCROFT	83.5	Normal wear & tear		
3	SUMMIT PASS (CR115)	THE HIGHLANDS	96.5	Normal wear & tear		
3	SUNRISE CANYON ROAD	SKYLINE RANCH	83.5	Normal wear & tear		
3	SUNSET CIRCLE	WOODCREEK NORTH	97.5	Normal wear & tear		
3	SUTTLES AVENUE	LAUREL ESTATES	79	Normal wear & tear		1
3	SWEET WATER CIRCLE	WOODCREEK NORTH	95	Normal wear & tear		İ
3	TAMMY TERRACE	WOODCREEK NORTH	100	Normal wear & tear		+
3						-
3	TETON CIRCLE	SUMMER MOUNTAIN RANCH	82.5	Normal wear & tear		
3	THOMAS OAKS DRIVE	RIVER OAKS OF WIMBERLEY	83.5	Normal wear & tear		
3	THOMPSON RANCH ROAD	THOMPSON RANCH ESTATES	79.5	Normal wear & tear		
3	TIMBERIDGE DRIVE	THE SETTLEMENT	85	Normal wear & tear		
3	TIMMERON ROAD (CR296)	TIMMERON	97.5	Normal wear & tear		
3	TODO LANE	ROLLING OAKS	85	Normal wear & tear		
3	TRAILS END (CR377)	ROLLING OAKS	85	Normal wear & tear		†
3	TRAILS END (CR377) TRAILS END (DEERWOOD ESTATES)(PCT. 3)	DEERWOOD ESTATES	80	Normal wear & tear		+
						+
3	TRIPLE CROWN RUN (CR260)	COUNTRY ESTATES	82.5	Normal wear & tear		+
3	TURKEY HOLLOW	BURNETT RANCH ESTATES	78.5	Normal wear & tear		
3	TURKEY HOLLOW CIRCLE	TURKEY HOLLOW	99	Normal wear & tear		
3	TURKEY TRAIL DRIVE	SUBURBAN OAKS	96.5	Normal wear & tear		
3	TURTLE HILL	ROLLING OAKS	85	Normal wear & tear		
3	TUSCANY DRIVE	THE VINEYARD ESTATES	97.5	Normal wear & tear		
3	TWILIGHT TERRACE	WOODCREEK NORTH	100	Normal wear & tear		†
3	VALLEY CIRCLE	ESTATES OF SAN MARCOS	80			+
				Normal wear & tear		+
3	VALLEY RIDGE ROAD	LEDGEROCK	79.5	Normal wear & tear		
3	VALLEY SIERRA LANE	RUNNING ROPE	82.5	Normal wear & tear		ļ
3	VALLEY SPRINGS ROAD (WIMBERLEY SPRINGS)	WIMBERLEY SPRINGS	86	Normal wear & tear		
3	VALLEY SPRINGS ROAD (WOODCREEK NORTH)	WOODCREEK NORTH	86	Normal wear & tear		
3	VALLEY VERDE COURT	SKYLINE RANCH	82	Normal wear & tear		
	-	•	•			

3 V	VALLEY VIEW ROAD	BURNETT RANCH ESTATES	95	Normal wear & tear		
	VALLEY VISTA ROAD	SKYLINE RANCH	86	Normal wear & tear		
	VAQUERO WAY	MUSTANG VALLEY	88.5	Normal wear & tear		
	VESPER LANE	MOSTANG VALLET	83.5	Normal wear & tear		
	VIEW DRIVE WEST	MOUNTAIN CREST	100	Normal wear & tear		
	VILLAGE WEST DRIVE	VILLAGE WEST	82.5	Normal wear & tear		+
	VISTA SIERRA LANE	RUNNING ROPE	82.5			+
	WAGON WHEEL CIRCLE	CEDAR OAKS MESA	99	Normal wear & tear		
				Normal wear & tear		
	WAYNE RIDGE DRIVE	MORNINGWOOD	82.5	Normal wear & tear		
	WAYSIDE DRIVE (CR179)		74.5	Normal wear & tear		
	WEST SIERRA DRIVE	RUNNING ROPE	82.5	Normal wear & tear		
	WESTERN ROAD	GREEN ACRES	83.5	Normal wear & tear		
	WHISPERING VALLEY DRIVE	WOODCREEK NORTH	94	Normal wear & tear		
	WHISTLING WIND LANE	WOODCREEK NORTH	92.5	Normal wear & tear		
	WHITETAIL DRIVE	DEERWOOD ESTATES	80	Normal wear & tear		
3 V	WIDE CANYON DRIVE	WOODCREEK NORTH	95	Normal wear & tear		
3 V	WILLIS WAY	MORNINGWOOD	82.5	Normal wear & tear		
3 V	WILLOW CREEK CIRCLE	WILLOW CREEK ESTATES	82.5	Normal wear & tear		
	WIMBERLEY OAKS DRIVE	WIMBERLEY OAKS	77	Normal wear & tear		
	WINDMILL OAKS DRIVE	RIVER OAKS OF WIMBERLEY	83.5	Normal wear & tear		
	WINTERS MILL PARKWAY		81	Normal wear & tear	(Bridge #1) 6 - 10'x8' precast concrete multiple box culverts;	(Bridge #1) 6;
	WOOD GLEN DRIVE	WOODCREEK NORTH	92.5	Normal wear & tear	(Bridge #2) 5 - 6'x3' precast concrete multiple box culverts	(Bridge #2) 7
	WOOD GLEN DRIVE WOODACRE DRIVE	WOODCREEK NORTH	88.5	Normal wear & tear		
	WOODACRE DRIVE WOODCREEK DRIVE (EAGLEROCK RANCHITOS)	EAGLE ROCK RANCHITOS	88.5	Normal wear & tear Normal wear & tear		
	,					
	WRANGLER CIRCLE	CEDAR OAKS MESA	97.5	Normal wear & tear		
	YORK CREEK ROAD (CR376)(PCT. 3)	ROLLING OAKS	80	Normal wear & tear		
	YORKS CROSSING	SIERRA WEST	93.5	Normal wear & tear		
3 Z	ZINNIA COURT	SIERRA WEST	93.5	Normal wear & tear		
	ABBEY DRIVE	BELTERRA	94.29	Normal wear & tear		
	ABBOTT DRIVE	BELTERRA	90	Normal wear & tear		
	ABERDEEN COURT	BELTERRA	95	Normal wear & tear		
	ACADIA COURT	BELTERRA	95	Normal wear & tear		
	AGARITA DRIVE	GOLDENWOOD WEST	95	Normal wear & tear		
4 A	ALAINA COURT	BELTERRA	100	Normal wear & tear		
4 A	ALPINE TRAIL (CR384)	THE HIGHLANDS	86	Normal wear & tear		
4 A	AMERICAN WAY	CALICHE HILL	100	Normal wear & tear		
4 A	ANGEL FIRE DRIVE	NORTHRIDGE	92.5	Normal wear & tear		
	ANGELA ROSE COURT	REUNION RANCH	100	Normal wear & tear		
	ARBOLES CIRCLE	GOLDENWOOD WEST	95	Normal wear & tear		
	ARROYO RANCH ROAD	ARROYO RANCH	96.5	Normal wear & tear		
	ARUBA LANE	BELTERRA	95	Normal wear & tear		
	ASPEN DRIVE	BELTERRA	100		(Bridge #1) 4 - 7'x3' precast concrete multiple box culverts;	(Bridge #1) 6;
				Normal wear & tear	(Bridge #2) 6 - 6'x4' precast concrete multiple box culverts	(Bridge #2) 7
	ATWATER COVE	BELTERRA	100	Normal wear & tear		
	AUTUMN LANE	FOREST WOODS	100	Normal wear & tear		
	AVENIDA BRISA FRESCA	ARROYO RANCH	96.5	Normal wear & tear		
	AVENIDA TEJAS	ARROYO RANCH	96.5	Normal wear & tear		
4 A	AYERS ROAD	RYANS WOODS	94	Normal wear & tear		
4 A						
4 A 4 E	AYERS ROAD		94	Normal wear & tear		
4 A 4 E 4 E	AYERS ROAD BARTON BEND	RYANS WOODS	94 92.5	Normal wear & tear Normal wear & tear		
4 A 4 E 4 E	AYERS ROAD BARTON BEND BARTON CREEK CIRCLE	RYANS WOODS BARTON CREEK RANCH	94 92.5 100	Normal wear & tear Normal wear & tear Normal wear & tear		
4	AYERS ROAD BARTON BEND BARTON CREEK CIRCLE BARTON CREEK DRIVE	RYANS WOODS BARTON CREEK RANCH BARTON CREEK RANCH	94 92.5 100	Normal wear & tear Normal wear & tear Normal wear & tear Normal wear & tear		
4	AYERS ROAD BARTON BEND BARTON CREEK CIRCLE BARTON CREEK DRIVE BARTON MEADOW DRIVE BARTON RANCH CIRCLE	RYANS WOODS BARTON CREEK RANCH BARTON CREEK RANCH HILLS OF SPRINGLAKE BARTON CREEK RANCH	94 92.5 100 100 83.5 100	Normal wear & tear Normal wear & tear		
4	AYERS ROAD BARTON BEND BARTON CREEK CIRCLE BARTON CREEK DRIVE BARTON MEADOW DRIVE BARTON RANCH CIRCLE BARTON RANCH CIRCLE	RYANS WOODS BARTON CREEK RANCH BARTON CREEK RANCH HILLS OF SPRINGLAKE BARTON CREEK RANCH BARTON CREEK RANCH	94 92.5 100 100 83.5 100	Normal wear & tear Normal wear & tear Normal wear & tear Normal wear & tear Normal wear & tear Normal wear & tear Normal wear & tear Normal wear & tear		
4	AYERS ROAD BARTON BEND BARTON CREEK CIRCLE BARTON CREEK DRIVE BARTON MEADOW DRIVE BARTON RANCH CIRCLE BARTON RANCH ROAD BARTON RANCH ROAD	RYANS WOODS BARTON CREEK RANCH BARTON CREEK RANCH HILLS OF SPRINGLAKE BARTON CREEK RANCH BARTON CREEK RANCH BRIARWOOD	94 92.5 100 100 83.5 100 100 99	Normal wear & tear Normal wear & tear Normal wear & tear Normal wear & tear Normal wear & tear Normal wear & tear Normal wear & tear Normal wear & tear Normal wear & tear		
4	AYERS ROAD BARTON BEND BARTON CREEK CIRCLE BARTON CREEK DRIVE BARTON MEADOW DRIVE BARTON RANCH CIRCLE BARTON RANCH ROAD BARTON ROAD BARTON ROAD	RYANS WOODS BARTON CREEK RANCH BARTON CREEK RANCH HILLS OF SPRINGLAKE BARTON CREEK RANCH BARTON CREEK RANCH BRIARWOOD BARTON CREEK RANCH	94 92.5 100 100 83.5 100 100 99	Normal wear & tear Normal wear & tear Normal wear & tear Normal wear & tear Normal wear & tear Normal wear & tear Normal wear & tear Normal wear & tear Normal wear & tear Normal wear & tear		
4	AYERS ROAD BARTON BEND BARTON CREEK CIRCLE BARTON CREEK DRIVE BARTON MEADOW DRIVE BARTON RANCH CIRCLE BARTON RANCH ROAD BARTON ROAD BARTON ROAD BARTONS PASS BEAR CREEK PASS (CR367)	RYANS WOODS BARTON CREEK RANCH BARTON CREEK RANCH HILLS OF SPRINGLAKE BARTON CREEK RANCH BARTON CREEK RANCH BRIARWOOD BARTON CREEK RANCH BEAR CREEK ESTATES	94 92.5 100 100 83.5 100 100 99	Normal wear & tear Normal wear & tear Normal wear & tear Normal wear & tear Normal wear & tear Normal wear & tear Normal wear & tear Normal wear & tear Normal wear & tear Normal wear & tear Normal wear & tear Normal wear & tear		
4	AYERS ROAD BARTON BEND BARTON CREEK CIRCLE BARTON CREEK DRIVE BARTON MEADOW DRIVE BARTON RANCH CIRCLE BARTON RANCH ROAD BARTON ROAD BARTON PASS BEAR CREEK PASS (CR367) BEAUCHAMP ROAD (SHADY VALLEY)	RYANS WOODS BARTON CREEK RANCH BARTON CREEK RANCH HILLS OF SPRINGLAKE BARTON CREEK RANCH BARTON CREEK RANCH BRIARWOOD BARTON CREEK RANCH BEAR CREEK ESTATES SHADY VALLEY	94 92.5 100 100 83.5 100 100 99 100 96 92.5	Normal wear & tear Normal wear & tear Normal wear & tear Normal wear & tear Normal wear & tear Normal wear & tear Normal wear & tear Normal wear & tear Normal wear & tear Normal wear & tear Normal wear & tear Normal wear & tear Normal wear & tear		
4	AYERS ROAD BARTON BEND BARTON CREEK CIRCLE BARTON CREEK DRIVE BARTON MEADOW DRIVE BARTON RANCH CIRCLE BARTON RANCH ROAD BARTON ROAD BARTON ROAD BARTONS PASS BEAR CREEK PASS (CR367)	RYANS WOODS BARTON CREEK RANCH BARTON CREEK RANCH HILLS OF SPRINGLAKE BARTON CREEK RANCH BARTON CREEK RANCH BRIARWOOD BARTON CREEK RANCH BEAR CREEK ESTATES	94 92.5 100 100 83.5 100 100 99	Normal wear & tear Normal wear & tear Normal wear & tear Normal wear & tear Normal wear & tear Normal wear & tear Normal wear & tear Normal wear & tear Normal wear & tear Normal wear & tear Normal wear & tear Normal wear & tear		

4 BELLA	A VISTA CIRCLE	ARROYO RANCH	96.5	Normal wear & tear		
4 BELTE	ERRA DRIVE	BELTERRA	82.5	Normal wear & tear	(Bridge #1) 3 precast concrete multiple box culverts (2 - 7'x5', 1 - 8'x7'); (Bridge #2) 7 - 8'x4' precast concrete multiple box culverts	(Bridge #1) 7; (Bridge #2) 7
4 BEND	DING OAK LANE	SUNSET CANYON	100	Normal wear & tear	((Bridge #2) 7
	ERROOT LANE	BELTERRA	100	Normal wear & tear		
	HILLS DRIVE	SUNSET CANYON	97.5	Normal wear & tear		
	STEM COURT	GOLDENWOOD WEST	95	Normal wear & tear		
	F TRAIL	BEAR CREEK ESTATES	95	Normal wear & tear		
	ON DRIVE	BELTERRA	95	Normal wear & tear		
	HAM RANCH ROAD	BEETERWY	100	Normal wear & tear		
	TH DRIVE (CR168)	GREEN HAVEN ESTATES	96.5	Normal wear & tear		+
	DER BLUFF	ROCKY RANCH ACRES	97.5	Normal wear & tear		
	LIN COVE	DEERFIELD ESTATES	100	Normal wear & tear		+
	SHAW DRIVE	BELTERRA	92.5	Normal wear & tear		
	DY PASS	DRIPPING SPRINGS RANCH	89	Normal wear & tear		
	D ROAD	DOUGLAS ESTATES	100	Normal wear & tear		
	TWOOD DRIVE	BELTERRA	100	Normal wear & tear		
	LE PATH (SADDLETREE RANCH)	SADDLETREE RANCH	100	Normal wear & tear		
	HTON LANE	BELTERRA	95	Normal wear & tear		
	S WAY	CALITERRA	100	Normal wear & tear		
	VNSON LANE		98.5	Normal wear & tear		
BUBB	AS BLUFF	WESTCAVE ESTATES	100	Normal wear & tear		
BUCK:	SKIN TRAIL	BUCKSKIN TRAIL	100	Normal wear & tear		
BUNN	IYRUN LANE		94	Normal wear & tear		
	IT OAK DRIVE		91	Normal wear & tear		
BUTLE	ER RANCH ROAD	WESTERN WOODS	90	Normal wear & tear		
	US CROSSING	HILLS OF TEXAS	97.5	Normal wear & tear		
	FERRA PARKWAY	CALITERRA	100	Normal wear & tear	(Bridge #1) single-span prestressed concrete beam bridge; (Bridge #2) 3-simple-span prestressed concrete beam bridge	(Bridge #1) 8; (Bridge #2) 8
4 CALLE	E LARGO	ARROYO RANCH	99	Normal wear & tear	#2) 5-simple-span presidessed denoted beam unage	(Bridge #2) 6
	E REAL	ARROYO RANCH	96.5	Normal wear & tear		
	PO DE ORO	ARROYO RANCH	96.5	Normal wear & tear		
	ERBURY DRIVE	BELTERRA	95	Normal wear & tear		
	ON BEND DRIVE	SUNSET CANYON	88.5	Normal wear & tear		
	ON RIM DRIVE	SUNSET CANYON SUNSET CANYON	100	Normal wear & tear		-
	ON VIEW ROAD	SUNSET CANYON SUNSET CANYON				
			86	Normal wear & tear		
	ONWOOD DRIVE NORTH	SUNSET CANYON	85	Normal wear & tear		
	TONE COURT	CALITERRA	100	Normal wear & tear		
	DINAL HILL	FRIENDSHIP RANCH	97.5	Normal wear & tear		
	DL ANN DRIVE	CAROL OAKS	78.5	Normal wear & tear		
	NAGE HOUSE LANE	HERITAGE OAKS	100	Normal wear & tear		
	OL LANE	HARMON HILLS	100	Normal wear & tear		
	MAN OVERLOOK	DAKOTA MOUNTAIN ESTATES	100	Normal wear & tear		
_	LINA LANE	BELTERRA	95	Normal wear & tear		
	ISH COVE	SAWYER RANCH	100	Normal wear & tear		
	IR PASS ROAD	LANIER RANCH ADDITION	86	Normal wear & tear		
1 CHALL	LIS COURT	BELTERRA	100	Normal wear & tear		
CHAN	ICERY COURT	BELTERRA	95	Normal wear & tear		
CHICA	A STREET	LOS RANCHOS	99	Normal wear & tear		
	STAL CAVE DRIVE	GOLDENWOOD	100	Normal wear & tear		
	TON COVE	KOTHMANN	97.5	Normal wear & tear		
	R CREEK LANE	SUNSET CANYON	100	Normal wear & tear		
	CH HOUSE ROAD	HERITAGE OAKS	100	Normal wear & tear		
	STREET	HERITAGE COUNTRY	85	Normal wear & tear		+
	CORD CIRCLE WEST	RADIANCE	78	Normal wear & tear		1
	CLANE	BELTERRA	95			
			95	Normal wear & tear		+
	SICA LANE	BELTERRA		Normal wear & tear	<u> </u>	
	ON ROAD	HILLVIEW ADDITION	100	Normal wear & tear	 	-
	ONWOOD CREEK DRIVE	SUNSET CANYON	100	Normal wear & tear		
	ITRY LANE (PCT. 4)		97.5	Normal wear & tear		
	AN LANE (CR227)		89	Normal wear & tear		
	TE RIDGE	GOLDENWOOD WEST	95	Normal wear & tear		
4 CRAM	MPTON COVE	BELTERRA	95	Normal wear & tear		
4 CREE	K ROAD (CR190)		83.5	Normal wear & tear	7-span continuous concrete slab bridge	3

4 CRC 4 CRC 4 CRY 4 CRY 4 CRY 4 CRY 4 CYP 4 DAK 4 DAN 4 DAN 4 DAN 4 DAV 4 DAV 4 DAV 4 DAV 4 DAV 4 DAV 4 DAV	EEKWOOD DRIVE SOUTH DOSSCREEK DRIVE DOSSROADS DRIVE UMLEY RANCH ROAD (CR185) YSTAL HILL DRIVE YSTAL WAY PRESS ROAD (CR225) KOTA MOUNTAIN DRIVE NIEL BOONE DRIVE (CR356)	DRIFTWOOD FALLS ESTATES BEAR CREEK ESTATES CROSSROADS ESTATES GOLDENWOOD HILLS OF TEXAS	100 97.5 91 100 81	Normal wear & tear Normal wear & tear Normal wear & tear Normal wear & tear		
4 CRO 4 CRU 4 CRY 4 CRY 4 CRY 4 DAK 4 DAK 4 DAR 4 DAR 4 DAR 4 DAR 4 DAR 4 DAV 4 DAV 4 DAV	OSSROADS DRIVE UMLEY RANCH ROAD (CR185) YSTAL HILL DRIVE YSTAL WAY PRESS ROAD (CR225) KOTA MOUNTAIN DRIVE	CROSSROADS ESTATES GOLDENWOOD	91 100 81	Normal wear & tear Normal wear & tear		
4 CRU 4 CRY 4 CRY 4 CYP 4 DAK 4 DAM	UMLEY RANCH ROAD (CR185) YSTAL HILL DRIVE YSTAL WAY PRESS ROAD (CR225) KOTA MOUNTAIN DRIVE	GOLDENWOOD	100 81	Normal wear & tear		
4 CRY 4 CRY 4 CYP 4 DAK 4 DAK 4 DAR 4 DAR 4 DAR 4 DAR 4 DAR 4 DAV 4 DAV 4 DAV 4 DAV 4 DAV	YSTAL HILL DRIVE YSTAL WAY PRESS ROAD (CR225) KOTA MOUNTAIN DRIVE		81			
4 CRY 4 CYP 4 DAK 4 DAN 4 DAN 4 DAN 4 DAN 4 DAV 4 DAV 4 DAV 4 DAV 4 DAV 4 DEE	YSTAL WAY PRESS ROAD (CR225) KOTA MOUNTAIN DRIVE			-		
4 CRY 4 CYP 4 DAK 4 DAK 4 DAN 4 DAR 4 DAR 4 DAR 4 DAV 4 DAV 4 DAV 4 DEE 4 DEE	YSTAL WAY PRESS ROAD (CR225) KOTA MOUNTAIN DRIVE			Normal wear & tear	2 simple-span corrugated metal arch plate bridge	7
4 CYP 4 DAK 4 DAN 4 DAR 4 DAR 4 DAR 4 DAV 4 DAV 4 DAV 4 DAV 4 DEE 4 DEE	PRESS ROAD (CR225) KOTA MOUNTAIN DRIVE	THEED OF TEXALO	100	Normal wear & tear		
4 DAK 4 DAN 4 DAR 4 DAR 4 DAV 4 DAV 4 DAV 4 DAV 4 DEE 4 DEE	KOTA MOUNTAIN DRIVE		97	Normal wear & tear		
4 DAN 4 DAR 4 DAR 4 DAV 4 DAV 4 DAV 4 DEE 4 DEE		DAVOTA MOUNTAIN ESTATES		 		
4 DAR 4 DAV 4 DAV 4 DAV 4 DEE 4 DEE	NIEL BOONE DDIVE (CD3E4)	DAKOTA MOUNTAIN ESTATES	100	Normal wear & tear		
4 DAR 4 DAV 4 DAV 4 DEE 4 DEE		SILVER SPUR RANCHETTES	100	Normal wear & tear		
4 DAV 4 DAV 4 DEE 4 DEE	RDEN HILL ROAD (CR162)		86	Normal wear & tear		
4 DAV 4 DEE 4 DEE	RIO DRIVE	CREEK ROAD RANCH	97.5	Normal wear & tear		
4 DAV 4 DEE 4 DEE	VY CROCKETT DRIVE	SILVER SPUR RANCHETTES	88.5	Normal wear & tear		İ
4 DEE 4 DEE	WN VIEW	SYCAMORE CREEK	94	Normal wear & tear		
4 DEE		DEER CREEK	90	 		
	ER CREEK CIRCLE (CR200)			Normal wear & tear		+
	ERFIELD ROAD	HAYS COUNTRY ACRES	95	Normal wear & tear		
4 DEE	ERFOOT TRAIL	FRIENDSHIP RANCH	97.5	Normal wear & tear		
4 DEE	ERTRAIL DRIVE	VALLEY VIEW ESTATES	94	Normal wear & tear		
4 DEN	NISE COVE	REUNION RANCH	100	Normal wear & tear		
	SCHUTES COURT	BELTERRA	100	Normal wear & tear		
	ODLE BUG COVE	SHADY VALLEY	95	Normal wear & tear		
				 		+
	RSET LANE	BELTERRA	95	Normal wear & tear		+
	URY LANE	BELTERRA	100	Normal wear & tear		
4 EAS	STWARD LOOK	WESTCAVE ESTATES	100	Normal wear & tear		
4 EAS	SY STREET	LOST VALLEY	100	Normal wear & tear		
4 EAT	TON LANE	BELTERRA	100	Normal wear & tear		
	HO BLUFF	FRIENDSHIP RANCH	97.5	Normal wear & tear		
	DER HILL ROAD (CR170)	TRIENDSHII RANGII	92.5	Normal wear & tear		
				 		+
	DER HILL ROAD NORTH (CR170)		83.5	Normal wear & tear		1
	A LANE		91	Normal wear & tear		
4 EMN	MA LOOP	REUNION RANCH	100	Normal wear & tear		
4 EMM	MANUELLE COURT	CALITERRA	100	Normal wear & tear		
	PIRE COURT	BELTERRA	95	Normal wear & tear		1
	CHANTED OAKS DRIVE	ONION CREEK RANCH	91	Normal wear & tear		
				 		
	TATE CIRCLE	HILLS OF TEXAS ESTATES	94	Normal wear & tear		
	TES DRIVE	BELTERRA	92.5	Normal wear & tear		
4 EVE	ELYN COURT	CALITERRA	100	Normal wear & tear		
4 EVE	ERGREEN COVE	WHISPERING OAKS	88.5	Normal wear & tear		
4 EVE	ERGREEN WAY (FRIENDSHIP RANCH)	FRIENDSHIP RANCH	97.5	Normal wear & tear		
	ERGREEN WAY (WHISPERING OAKS)	WHISPERING OAKS	91.5	Normal wear & tear		
	RRELL LANE	Willion Extinto Office	63	Normal wear & tear		1
		LIAVO COLINTRY ACRES		 		
	NN MEADOW DRIVE	HAYS COUNTRY ACRES	97.5	Normal wear & tear		
	WNS CROSSING	WESTCAVE ESTATES	100	Normal wear & tear		
4 FIEL	LDSTONE LOOP	FIELDSTONE	95	Normal wear & tear		
4 FINI	INEL COVE	REUNION RANCH	100	Normal wear & tear		
4 FITZ	ZHUGH CORNERS	FITZHUGH CORNERS	100	Normal wear & tear		
	ZHUGH ROAD (CR101)		83.5	Normal wear & tear	İ	
	ZHUGH ROAD WEST (CR101)		86	Normal wear & tear		1
	, ,	CAMPUED DANIOU				+
	AT BOAT CIRCLE	SAWYER RANCH	100	Normal wear & tear		
	OTHILLS DRIVE	SUNSET CANYON	99	Normal wear & tear		
4 FOR	REST VIEW DRIVE	GOLDENWOOD WEST	95	Normal wear & tear		
4 FOU	UR STAR BOULEVARD	BUSH RANCH	100	Normal wear & tear		
	X HOUND COVE	SHADY VALLEY	95	Normal wear & tear		
	X ROAD (CR387)	THE HIGHLANDS EAST	95	Normal wear & tear		1
	X RUN DRIVE	FOX RUN ESTATES	92.5		<u> </u>	+
				Normal wear & tear		+
	ENDSWOOD LANE	FRIENDSHIP RANCH	97.5	Normal wear & tear		-
	LLOWAY LANE	BELTERRA	95	Normal wear & tear		
4 GAN	NT ROAD	LONGVIEW	92.5	Normal wear & tear	<u> </u>	
4 GAR	RRETT STREET	HERITAGE COUNTRY	87.5	Normal wear & tear		
	TLIN CREEK ROAD (CR191)		91	Normal wear & tear		
	TLIN CREEK ROAD EAST (CR191)		86	Normal wear & tear		1
		COLDENIMOOD		 		1
	EN HAVEN PATH	GOLDENWOOD	100	Normal wear & tear		+
	EN VALLEY DRIVE	MEADOW OAKS	100	Normal wear & tear		+
	ENN COVE	KOTHMANN	97.5	Normal wear & tear		1
4 GLO	OSSON RANCH ROAD		92.5	Normal wear & tear		

Control (Control)		Table 1 and	I		T	1	
4 OSEQUE MODE 10 Not	4	GOLDEN OAKS LANE	GOLDENWOOD	100	Normal wear & tear		
## SMATCH LARSE ## SMATCH LARS			GOLDENWOOD		_		
GROUND STREET COS BROKONS VIV. Novemal wave & hate					+		
4 ORASPET LANE 4 ORECTION FOR POWER 5 OREC	•				Normal wear & tear		
## OPPEN DATE FOR A FORCE STEEL OF THE CONTROL ## OPPEN DATE FOR A STEEL OF THE CONTROL ## OPPEN DATE FOR	4				Normal wear & tear		
4 OPPTSTODE FAILS	4		BELTERRA	100	Normal wear & tear		
4 NORPOSTOR BOOD	4	GREEN OAK DRIVE	DEER CREEK	95	Normal wear & tear		
4 HAMSON BRIVE 4 HAMSON BRILLS COPY CREATED 5 HORSON BRILLS CAPE (1994) 4 HAMSON BRILLS CAPE (1994) 5 HORSON BRILLS CAPE (1994) 5 HORSON BRILLS CAPE (1994) 6 HAMSON BRILLS CAPE (1994)	4	GREENRIDGE LANE	MEADOW OAKS	100	Normal wear & tear		
4 MARCH MILS DOAD (CREAD) MARCH MILS 100 Normal week is lear	4	GREYSTONE ROAD	GREYSTONE	94	Normal wear & tear		
4 MARCH MILS DOAD (CREAD) MARCH MILS 100 Normal week is lear	4	HANNAH DRIVE	DEERFIELD ESTATES	100	Normal wear & tear		
MARROWN NILLS ROAD (CEASIN) MARROWN NILLS 97.5 Normal work & load Normal work & loa	4						
4 MARRIER DRIVE DRIVE PRITTERIA 95 Normal war & face	4						1
4 NAMES REMY DISTRIBUTE							
4 HART LARE 4 HAS COUNTY ACRES (RIGID) 4 HAS COUNTY ACRES (RIGID) 4 HAS COUNTY ACRES (RIGID) 4 HEATTER HILLS (RIVE) 4 HEATTER HILLS (RIVE) 4 HEATTER HILLS (RIVE) 4 HEATTER HILLS (RIVE) 4 HEATTER HILLS (RIVE) 4 HEATTER HILLS (RIVE) 4 HEATTER HILLS (RIVE) 4 HEATTER HILLS (RIVE) 4 HEATTER HILLS (RIVE) 4 HEATTER HILLS (RIVE) 4 HEATTER HILLS (RIVE) 4 HEATTER HILLS (RIVE) 5 HEATTER HILLS (RIVE) 4 HEATTER HILLS (RIVE) 5 HEATTER HILLS (RIVE) 6 HEATTER HILLS (RIVE) 7 HEATTER HILLS (RIVE) 7 HEATTER HILLS (RIVE) 7 HEA					+		
MAYS COUNTRY ACRES SAND							+
MEATHER HILLS (PRIVE) HATHER HILLS 100 Normal week & face					+		+
HIN Y LOP (CRIVY)							_
HERTRACE DAYS PRIVE HERTRACE DAYS S. Normal week & level	•		HEATHER HILLS				
HERTI REC DANS PS							
HIDDEN HILLS DRIVE SURSET CARMON 92.5 Normal weer & lear							
HIDDEN SPRINGS LANE					+		
HIDENWAY COPE	•				·		_
MIGH PLANS DRIVE					_		
HIGH POINT TRAIL	4	HIDEAWAY COVE	HERITAGE WEST		Normal wear & tear		
HIGH VISTA CIRCLE	4	HIGH PLAINS DRIVE	SADDLETREE RANCH		Normal wear & tear		
HILL COVE	4	HIGH POINT TRAIL	MADRONE RANCH	100	Normal wear & tear		
A	4	HIGH VISTA CIRCLE	HERITAGE WEST	97.5	Normal wear & tear		
HILLIARD ROAD (CR222) MEADOW CASS 100 Normal weer & tear	4	HILL COVE	LONGVIEW	91	Normal wear & tear		
HILLIARD ROAD (CR222) MEADOW CASS 100 Normal weer & tear	4	HILL VIEW TRAIL	HURLBUT RANCH EAST	95	Normal wear & tear		
HILLSIDE DRIVE_PCT. 4)	4	HILLIARD ROAD (CR222)		86.5	Normal wear & tear		
A HILLTOP DRIVE SPRINGLAKE 100 Normal year & tear	4		MEADOW OAKS		+		1
HILLYIEW CIRCLE							1
4	4						
4					_		
4			TOOK GARG		+		+
HOMESTEAD LANE			RELTEDDA				+
4 HOMESTEAD ROAD					·		+
4 HORSESHOE DRIVE					+		+
4							_
4	<u> </u>				·	0.0171	_
4 HURLBUT ROAD DOUGLAS ESTATES 100 Normal wear & tear 4 JACKSDAW DRIVE REUNION RANCH 97.5 Normal wear & tear 4 JAMS HALL ROAD (CR193) 34 Normal wear & tear 4 JAYNE COVE REUNION RANCH 100 Normal wear & tear 4 JAYNE COVE REUNION RANCH 100 Normal wear & tear 5 JOE HARPER COURT SAWYER RANCH 100 Normal wear & tear 6 JULIEANNE COVE WALKING W RANCH 100 Normal wear & tear 7 JULIEANNE COVE WALKING W RANCH 100 Normal wear & tear 8 KELY COVE KOTHMANN 91 Normal wear & tear 9 Normal wear & tear 9 Normal wear & tear 10 Normal wear & tear 10 Normal wear & tear 10 Normal wear & tear 10 Normal wear & tear 10 Normal wear & tear 10 Normal wear & tear 11 Normal wear & tear 12 KEMP HILLS DRIVE HILLS OF TEXAS 97.5 Normal wear & tear 13 KENSINGTON LANE BELTERRA 95 Normal wear & tear 14 KIDS COVE FIELDSTONE 100 Normal wear & tear 15 KINGSTON WAY BELTERRA 95 Normal wear & tear 16 KINGSTON WAY BELTERRA 95 Normal wear & tear 17 KINLDCH COURT BELTERRA 95 Normal wear & tear 18 KIRAS COURT BELTERRA 95 Normal wear & tear 19 KIRAS COURT BELTERRA 95 Normal wear & tear 10 KIRAS COURT BELTERRA 95 Normal wear & tear 10 KIRAS COURT BELTERRA 95 Normal wear & tear 11 KIRAS COURT BELTERRA 95 Normal wear & tear 12 KIRAS COURT BELTERRA 95 Normal wear & tear 13 KIRAS COURT BELTERRA 95 Normal wear & tear 14 KARS COURT BELTERRA 95 Normal wear & tear 15 KIRAS COURT BELTERRA 95 Normal wear & tear 16 KIRAS COURT SADULTRE RANCH 100 Normal wear & tear 17 KIRAS COURT SADULTRE RANCH 100 Normal wear & tear 18 KIRAS COURT SADULTRE RANCH 100 Normal wear & tear 19 KIRAS COURT SADULTRE RANCH 100 Normal wear & tear 10 KIRAS COURT SADULTRE RANCH 100 Normal wear & tear 11 K						2 - 8'X/' precast concrete multiple box culverts	/
4 JACKSDAW DRIVE REUNION RANCH 97.5 Normal wear & tear 4 JANES HALL ROAD (CR193) 34 Normal wear & tear 4 JAYNE COVE REUNION RANCH 100 Normal wear & tear 4 JOE HARPER COURT SAWYER RANCH 100 Normal wear & tear 4 JULIEANNE COVE WALKING W RANCH 100 Normal wear & tear 4 KATIE DRIVE REUNION RANCH 100 Normal wear & tear 4 KELLY COVE KOTHMANN 91 Normal wear & tear 4 KELLY COVE KOTHMANN 91 Normal wear & tear 4 KENDISTONIE HILLS OF TEXAS 97.5 Normal wear & tear 4 KENSINGTON LANE BELTERRA 95 Normal wear & tear 4 KIDS COVE FIELDSTONE 100 Normal wear & tear 4 KINCSTON WAY BELTERRA 95 Normal wear & tear 4 KINCSTON WAY BELTERRA 95 Normal wear & tear 4 KIT CARSON (CR355)							
34 Normal wear & tear							
A			REUNION RANCH				
4 JOE HARPER COURT SAWYER RANCH 100 Normal wear & tear 4 JULIEANNE COVE WALKING W RANCH 100 Normal wear & tear 4 KATTE DRIVE REUNION RANCH 100 Normal wear & tear 4 KELLY COVE KOTHMANN 91 Normal wear & tear 4 KELLY COVE KOTHMANN 91 Normal wear & tear 4 KEMSINGTON LANE BELTERRA 95 Normal wear & tear 4 KENSINGTON LANE BELTERRA 95 Normal wear & tear 4 KIDS COVE FIELDSTONE 100 Normal wear & tear 4 KINSCOVE FIELDSTONE 100 Normal wear & tear 4 KINSCOVE BELTERRA 95 Normal wear & tear 4 KINSCOVE BELTERRA 95 Normal wear & tear 4 KINSCOVE BELTERRA 95 Normal wear & tear 4 KINCOCH COURT BELTERRA 95 Normal wear & tear 4 KINCOCH COURT BELTERRA 95 Normal wear & tear 5 Normal wear & tear 6 KIT CARSON (CR355) SILVER SPUR RANCHETTES 88.5 Normal wear & tear 6 KOTHMANN ROAD KOTHMANN 88.5 Normal wear & tear 7 KOTHMANN ROAD KOTHMANN 88.5 Normal wear & tear 8 LAKESHORE DRIVE WEST RIVER OAKS RANCH 90 Normal wear & tear 9 LARIAT LANE SADDLETREE RANCH 100 Normal wear & tear 1 LAUREN LANE SADDLETREE RANCH 100 Normal wear & tear 1 LAUREN LANE RYAN HILLS 100 Normal wear & tear 1 LAUREN LANE RYAN HILLS 100 Normal wear & tear 1 LAUREN LANE RYAN HILLS 100 Normal wear & tear 1 LAUREN LANE RYAN HILLS 100 Normal wear & tear 1 LAUREN LANE RYAN SWOODS 98 Normal wear & tear 1 LAUREN LANE RYANS WOODS 98 Normal wear & tear 1 LAUREN LANE RYANS WOODS 98 Normal wear & tear 1 LAUREN LANE RYANS WOODS 98 Normal wear & tear 1 LAUREN LANE RYANS WOODS 98 Normal wear & tear 1 LAUREN LANE RYANS WOODS 98 Normal wear & tear 1 LAUREN LANE RYANS WOODS 98 Normal wear & tear 1 LAUREN LANE RYANS WOODS 98 Normal wear & tear 1 LAUREN LANE RYANS WOODS 98 NORMAL WARREN & NORMAL RE							
4 JULIEANNE COVE WALKING W RANCH 100 Normal wear & tear 4 KATIE DRIVE REUNION RANCH 100 Normal wear & tear 4 KELLY COVE KOTHMANN 91 Normal wear & tear 4 KENP HILLS DRIVE HILLS OF TEXAS 97.5 Normal wear & tear 4 KENSINGTON LANE BELTERRA 95 Normal wear & tear 4 KIDS COVE FIELDSTONE 100 Normal wear & tear 4 KINGSTON WAY BELTERRA 95 Normal wear & tear 4 KINLOCH COURT BELTERRA 95 Normal wear & tear 4 KIRAS COURT BELTERRA 95 Normal wear & tear 4 KIT CARSON (CR355) SILVER SPUR RANCHETTES 88.5 Normal wear & tear 4 KOTHMANN ROAD KOTHMANN 88.5 Normal wear & tear 4 LAKESHORE DRIVE WEST RIVER OAKS RANCH 90 Normal wear & tear 4 LARIAT LANE SADDLETREE RANCH 100 Normal wear & tear	4				Normal wear & tear		
4 KATIE DRIVE REUNION RANCH 100 Normal wear & tear 4 KELLY COVE KOTHMANN 91 Normal wear & tear 4 KEMP HILLS DRIVE HILLS OF TEXAS 97.5 Normal wear & tear 4 KENSINGTON LANE BELTERRA 95 Normal wear & tear 4 KIDS COVE FIELDSTONE 100 Normal wear & tear 4 KINGSTON WAY BELTERRA 95 Normal wear & tear 4 KINGCH COURT BELTERRA 95 Normal wear & tear 4 KIRAS COURT BELTERRA 95 Normal wear & tear 4 KIT CARSON (CR355) SILVER SPUR RANCHETTES 88.5 Normal wear & tear 4 KOTHMANN ROAD KOTHMANN 88.5 Normal wear & tear 4 LAKESHORE DRIVE WEST RIVER OAKS RANCH 90 Normal wear & tear 4 LARIAT CIRCLE SOUTH SADDLETREE RANCH 100 Normal wear & tear 4 LARIAT LANE SADDLETREE RANCH 100 Normal wear & tear	•				+		
4 KELLY COVE KOTHMANN 91 Normal wear & tear 4 KEMP HILLS DRIVE HILLS OF TEXAS 97.5 Normal wear & tear 4 KENSINGTON LANE BELTERRA 95 Normal wear & tear 4 KIDS COVE FIELDSTONE 100 Normal wear & tear 4 KINGSTON WAY BELTERRA 95 Normal wear & tear 4 KINCH COURT BELTERRA 95 Normal wear & tear 4 KIRAS COURT BELTERRA 95 Normal wear & tear 4 KIRAS COURT BELTERRA 95 Normal wear & tear 4 KIT CARSON (CR355) SILVER SPUR RANCHETTES 88.5 Normal wear & tear 4 KOTHMANN ROAD KOTHMANN 88.5 Normal wear & tear 4 LAKESHORE DRIVE WEST RIVER OAKS RANCH 90 Normal wear & tear 4 LANDER LANE SADDLETREE RANCH 100 Normal wear & tear 4 LARIAT CIRCLE SOUTH SADDLETREE RANCH 100 Normal wear & tear 4 LAURAL TURE SADDLETREE RANCH 100 Normal wear & tear 4 LAURAL TURE SADDLETREE RANCH 100 Normal wear & tear 5 ADDLETREE RANCH 100 Normal wear & tear 6 LAURAL TURE SADDLETREE RANCH 100 Normal wear & tear 7 LAURAL HUNTER LANE RYAN HILLS 100 Normal wear & tear 8 LAURAL HUNTER LANE RYAN HILLS 100 Normal wear & tear 8 LAURAL HULLS TREET HERITAGE OAKS 100 Normal wear & tear 8 LAUREN LANE RYANS WOODS 98 Normal wear & tear	4	JULIEANNE COVE	WALKING W RANCH	100	Normal wear & tear		
4 KEMP HILLS DRIVE HILLS OF TEXAS 97.5 Normal wear & tear 4 KENSINGTON LANE BELTERRA 95 Normal wear & tear 4 KIDS COVE FIELDSTONE 100 Normal wear & tear 4 KINGSTON WAY BELTERRA 95 Normal wear & tear 4 KINGCH COURT BELTERRA 95 Normal wear & tear 4 KINLOCH COURT BELTERRA 95 Normal wear & tear 4 KINLOCH COURT BELTERRA 95 Normal wear & tear 4 KIT CARSON (CR355) SILVER SPUR RANCHETTES 88.5 Normal wear & tear 4 KIT CARSON (CR355) SILVER SPUR RANCHETTES 88.5 Normal wear & tear 4 KOTHMANN ROAD KOTHMANN 88.5 Normal wear & tear 4 LAKESHORE DRIVE WEST RIVER OAKS RANCH 90 Normal wear & tear 4 LARIAT CIRCLE SOUTH SADDLETREE RANCH 100 Normal wear & tear 4 LARIAT CIRCLE SOUTH SADDLETREE RANCH 100 Normal wear & tear 4 LARIAT LANE SADDLETREE RANCH 100 Normal wear & tear 5 ADDLETREE RANCH 100 Normal wear & tear 6 LAUREL HILLSTREET HERITAGE OAKS 100 Normal wear & tear 7 ALAUREL HILL STREET HERITAGE OAKS 100 Normal wear & tear 8 Normal wear & tear 9 Normal wear & tear 9 Normal wear & tear 9 Normal wear & tear 9 Normal wear & tear	4	KATIE DRIVE	REUNION RANCH	100	Normal wear & tear		
4 KENSINGTON LANE BELTERRA 95 Normal wear & tear 4 KIDS COVE FIELDSTONE 100 Normal wear & tear 4 KINSTON WAY BELTERRA 95 Normal wear & tear 4 KINCOCH COURT BELTERRA 95 Normal wear & tear 5 Normal wear & tear 6 KIRAS COURT BELTERRA 95 Normal wear & tear 7 KIRAS COURT BELTERRA 95 Normal wear & tear 8 KIT CARSON (CR355) SILVER SPUR RANCHETTES 88.5 Normal wear & tear 9 KOTHMANN ROAD KOTHMANN 88.5 Normal wear & tear 9 KOTHMANN ROAD KOTHMANN 88.5 NORMAL wear & tear 9 Normal wear & tear	4	KELLY COVE	KOTHMANN	91	Normal wear & tear		
4 KIDS COVE FIELDSTONE 100 Normal wear & tear 4 KINGSTON WAY BELTERRA 95 Normal wear & tear 4 KINLOCH COURT BELTERRA 95 Normal wear & tear 4 KIRAS COURT BELTERRA 95 Normal wear & tear 4 KIT CARSON (CR355) SILVER SPUR RANCHETTES 88.5 Normal wear & tear 4 KOTHMANN ROAD KOTHMANN 88.5 Normal wear & tear 4 LAKESHORE DRIVE WEST RIVER OAKS RANCH 90 Normal wear & tear 4 LANDER LANE SADDLETREE RANCH 100 Normal wear & tear 4 LARIAT CIRCLE SOUTH SADDLETREE RANCH 100 Normal wear & tear 4 LARIAT LANE SADDLETREE RANCH 100 Normal wear & tear 4 LAURA HUNTER LANE RYAN HILLS 100 Normal wear & tear 4 LAURE HILL STREET HERITAGE OAKS 100 Normal wear & tear 4 LAUREN LANE RYANN WOODS 98 Normal wear & tear	4	KEMP HILLS DRIVE	HILLS OF TEXAS	97.5	Normal wear & tear		
4 KIDS COVE FIELDSTONE 100 Normal wear & tear 4 KINGSTON WAY BELTERRA 95 Normal wear & tear 4 KINLOCH COURT BELTERRA 95 Normal wear & tear 4 KIRAS COURT BELTERRA 95 Normal wear & tear 4 KIT CARSON (CR355) SILVER SPUR RANCHETTES 88.5 Normal wear & tear 4 KOTHMANN ROAD KOTHMANN 88.5 Normal wear & tear 4 LAKESHORE DRIVE WEST RIVER OAKS RANCH 90 Normal wear & tear 4 LANDER LANE SADDLETREE RANCH 100 Normal wear & tear 4 LARIAT CIRCLE SOUTH SADDLETREE RANCH 100 Normal wear & tear 4 LARIAT LANE SADDLETREE RANCH 100 Normal wear & tear 4 LAURA HUNTER LANE RYAN HILLS 100 Normal wear & tear 4 LAURE HILL STREET HERITAGE OAKS 100 Normal wear & tear 4 LAUREN LANE RYANN WOODS 98 Normal wear & tear	4	KENSINGTON LANE	BELTERRA	95	Normal wear & tear		
4 KINGSTON WAY BELTERRA 95 Normal wear & tear 4 KINLOCH COURT BELTERRA 95 Normal wear & tear 4 KIRAS COURT BELTERRA 95 Normal wear & tear 4 KIT CARSON (CR355) SILVER SPUR RANCHETTES 88.5 Normal wear & tear 4 KOTHMANN ROAD KOTHMANN 88.5 Normal wear & tear 4 LAKESHORE DRIVE WEST RIVER OAKS RANCH 90 Normal wear & tear 4 LANDER LANE SADDLETREE RANCH 100 Normal wear & tear 4 LARIAT CIRCLE SOUTH SADDLETREE RANCH 100 Normal wear & tear 4 LARIAT LANE SADDLETREE RANCH 100 Normal wear & tear 4 LAURE HILL STREET HERITAGE OAKS 100 Normal wear & tear 4 LAUREN LANE RYANN WOODS 98 Normal wear & tear	4						İ
4 KINLOCH COURT BELTERRA 95 Normal wear & tear 4 KIRAS COURT BELTERRA 95 Normal wear & tear 4 KIRAS COURT BELTERRA 95 Normal wear & tear 4 KIT CARSON (CR355) SILVER SPUR RANCHETTES 88.5 Normal wear & tear 4 KOTHMANN ROAD KOTHMANN 88.5 Normal wear & tear 4 LAKESHORE DRIVE WEST RIVER OAKS RANCH 90 Normal wear & tear 4 LANDER LANE SADDLETREE RANCH 100 Normal wear & tear 4 LARIAT CIRCLE SOUTH SADDLETREE RANCH 100 Normal wear & tear 4 LARIAT LANE SADDLETREE RANCH 100 Normal wear & tear 4 LAURA HUNTER LANE SADDLETREE RANCH 100 Normal wear & tear 4 LAURA HUNTER LANE RYAN HILLS 100 Normal wear & tear 4 LAURA HUNTER LANE RYAN HILLS 100 Normal wear & tear 5 LAURE HILL STREET HERITAGE OAKS 100 Normal wear & tear 6 LAUREN LANE RYANS WOODS 98 Normal wear & tear							
4 KIRAS COURT BELTERRA 95 Normal wear & tear 4 KIT CARSON (CR355) SILVER SPUR RANCHETTES 88.5 Normal wear & tear 4 KOTHMANN ROAD KOTHMANN 88.5 Normal wear & tear 4 LAKESHORE DRIVE WEST RIVER OAKS RANCH 90 Normal wear & tear 4 LANDER LANE SADDLETREE RANCH 100 Normal wear & tear 4 LARIAT CIRCLE SOUTH SADDLETREE RANCH 100 Normal wear & tear 4 LARIAT LANE SADDLETREE RANCH 100 Normal wear & tear 4 LAURA HUNTER LANE RYAN HILLS 100 Normal wear & tear 4 LAURE HILL STREET HERITAGE OAKS 100 Normal wear & tear 4 LAUREN LANE RYANS WOODS 98 Normal wear & tear	4						İ
4 KIT CARSON (CR355) SILVER SPUR RANCHETTES 88.5 Normal wear & tear 4 KOTHMANN ROAD KOTHMANN 88.5 Normal wear & tear 4 LAKESHORE DRIVE WEST RIVER OAKS RANCH 90 Normal wear & tear 4 LANDER LANE SADDLETREE RANCH 100 Normal wear & tear 4 LARIAT CIRCLE SOUTH SADDLETREE RANCH 100 Normal wear & tear 4 LARIAT LANE SADDLETREE RANCH 100 Normal wear & tear 4 LAURA HUNTER LANE RYAN HILLS 100 Normal wear & tear 4 LAUREL HILL STREET HERITAGE OAKS 100 Normal wear & tear 4 LAUREN LANE RYANS WOODS 98 Normal wear & tear							1
4 KOTHMANN ROAD KOTHMANN 88.5 Normal wear & tear 4 LAKESHORE DRIVE WEST RIVER OAKS RANCH 90 Normal wear & tear 4 LANDER LANE SADDLETREE RANCH 100 Normal wear & tear 4 LARIAT CIRCLE SOUTH SADDLETREE RANCH 100 Normal wear & tear 4 LARIAT LANE SADDLETREE RANCH 100 Normal wear & tear 4 LAURA HUNTER LANE RYAN HILLS 100 Normal wear & tear 4 LAUREL HILL STREET HERITAGE OAKS 100 Normal wear & tear 4 LAUREN LANE RYANS WOODS 98 Normal wear & tear	4				+		†
4 LAKESHORE DRIVE WEST RIVER OAKS RANCH 90 Normal wear & tear 4 LANDER LANE SADDLETREE RANCH 100 Normal wear & tear 4 LARIAT CIRCLE SOUTH SADDLETREE RANCH 100 Normal wear & tear 4 LARIAT LANE SADDLETREE RANCH 100 Normal wear & tear 4 LAURA HUNTER LANE RYAN HILLS 100 Normal wear & tear 4 LAUREL HILL STREET HERITAGE OAKS 100 Normal wear & tear 4 LAUREN LANE RYANS WOODS 98 Normal wear & tear							†
4 LANDER LANE SADDLETREE RANCH 100 Normal wear & tear 4 LARIAT CIRCLE SOUTH SADDLETREE RANCH 100 Normal wear & tear 4 LARIAT LANE SADDLETREE RANCH 100 Normal wear & tear 4 LAURA HUNTER LANE RYAN HILLS 100 Normal wear & tear 4 LAUREL HILL STREET HERITAGE OAKS 100 Normal wear & tear 4 LAUREN LANE RYANS WOODS 98 Normal wear & tear	4	KIT CARSON (CR355)		88.5			1
4 LARIAT CIRCLE SOUTH SADDLETREE RANCH 100 Normal wear & tear 4 LARIAT LANE SADDLETREE RANCH 100 Normal wear & tear 4 LAURA HUNTER LANE RYAN HILLS 100 Normal wear & tear 4 LAURE HILL STREET HERITAGE OAKS 100 Normal wear & tear 4 LAUREN LANE RYANS WOODS 98 Normal wear & tear	4	KIT CARSON (CR355) KOTHMANN ROAD	KOTHMANN		+		
4 LARIAT LANE SADDLETREE RANCH 100 Normal wear & tear 4 LAURA HUNTER LANE RYAN HILLS 100 Normal wear & tear 4 LAUREL HILL STREET HERITAGE OAKS 100 Normal wear & tear 4 LAUREN LANE RYANS WOODS 98 Normal wear & tear	4 4 4	KIT CARSON (CR355) KOTHMANN ROAD LAKESHORE DRIVE WEST	KOTHMANN RIVER OAKS RANCH	90	Normal wear & tear		
4 LAURA HUNTER LANE RYAN HILLS 100 Normal wear & tear 4 LAUREL HILL STREET HERITAGE OAKS 100 Normal wear & tear 4 LAUREN LANE RYANS WOODS 98 Normal wear & tear	4 4 4 4	KIT CARSON (CR355) KOTHMANN ROAD LAKESHORE DRIVE WEST LANDER LANE	KOTHMANN RIVER OAKS RANCH SADDLETREE RANCH	90	Normal wear & tear Normal wear & tear		
4 LAUREL HILL STREET HERITAGE OAKS 100 Normal wear & tear 4 LAUREN LANE RYANS WOODS 98 Normal wear & tear	4 4 4 4	KIT CARSON (CR355) KOTHMANN ROAD LAKESHORE DRIVE WEST LANDER LANE LARIAT CIRCLE SOUTH	KOTHMANN RIVER OAKS RANCH SADDLETREE RANCH SADDLETREE RANCH	90 100 100	Normal wear & tear Normal wear & tear Normal wear & tear		
4 LAUREN LANE RYANS WOODS 98 Normal wear & tear	4 4 4 4 4	KIT CARSON (CR355) KOTHMANN ROAD LAKESHORE DRIVE WEST LANDER LANE LARIAT CIRCLE SOUTH LARIAT LANE	KOTHMANN RIVER OAKS RANCH SADDLETREE RANCH SADDLETREE RANCH SADDLETREE RANCH SADDLETREE RANCH	90 100 100 100	Normal wear & tear Normal wear & tear Normal wear & tear Normal wear & tear		
	4 4 4 4 4 4	KIT CARSON (CR355) KOTHMANN ROAD LAKESHORE DRIVE WEST LANDER LANE LARIAT CIRCLE SOUTH LARIAT LANE LAURA HUNTER LANE	KOTHMANN RIVER OAKS RANCH SADDLETREE RANCH SADDLETREE RANCH SADDLETREE RANCH RYAN HILLS	90 100 100 100 100	Normal wear & tear Normal wear & tear Normal wear & tear Normal wear & tear Normal wear & tear Normal wear & tear		
4 LEANING OAK TRAIL 97.5 Normal wear & tear	4 4 4 4 4 4 4	KIT CARSON (CR355) KOTHMANN ROAD LAKESHORE DRIVE WEST LANDER LANE LARIAT CIRCLE SOUTH LARIAT LANE LAURA HUNTER LANE LAUREL HILL STREET	KOTHMANN RIVER OAKS RANCH SADDLETREE RANCH SADDLETREE RANCH SADDLETREE RANCH RYAN HILLS HERITAGE OAKS	90 100 100 100 100 100	Normal wear & tear Normal wear & tear Normal wear & tear Normal wear & tear Normal wear & tear Normal wear & tear		
	4 4 4 4 4 4 4 4	KIT CARSON (CR355) KOTHMANN ROAD LAKESHORE DRIVE WEST LANDER LANE LARIAT CIRCLE SOUTH LARIAT LANE LAURA HUNTER LANE LAURE HILL STREET LAUREN LANE	KOTHMANN RIVER OAKS RANCH SADDLETREE RANCH SADDLETREE RANCH SADDLETREE RANCH RYAN HILLS HERITAGE OAKS	90 100 100 100 100 100 100 98	Normal wear & tear Normal wear & tear Normal wear & tear Normal wear & tear Normal wear & tear Normal wear & tear Normal wear & tear		

			•			
4	LEDGE STONE DRIVE	BUSH RANCH	100	Normal wear & tear		
4	LEXINGTON DRIVE	BELTERRA	95	Normal wear & tear		
4	LIME KILN ROAD (CR225)		75	Normal wear & tear		
4	LITTLE BARTON DRIVE	HILLS OF SPRINGLAKE	100	Normal wear & tear		
4	LITTLE SPRING LANE	GOLDENWOOD WEST	95	Normal wear & tear		i
4	LITTLETON DRIVE	BELTERRA	100	Normal wear & tear		
			_			1
4	LIVE OAK CIRCLE	SUNSET CANYON	97.5	Normal wear & tear		
4	LIVEOAK CANYON ROAD		80	Normal wear & tear		
4	LONE CYPRESS COVE	HOWARD RANCH	100	Normal wear & tear		
4	LONE DEER RUN	GOLDENWOOD WEST	95	Normal wear & tear		
4	LONG CREEK ROAD	HERITAGE OAKS	97.5	Normal wear & tear		
4	LONGMONT LANE	BELTERRA	100	Normal wear & tear		
4	LONGVIEW CIRCLE	LONGVIEW ADDITION	96.5	Normal wear & tear		
4	LONGVIEW ROAD	LONGVIEW ADDITION	77.5	Normal wear & tear		
4				 		
	LONGWOOD ROAD	HERITAGE OAKS	92.5	Normal wear & tear		
4	LOOKOUT HILL COVE	SUNSET CANYON	100	Normal wear & tear		
4	LOOP 165 (CR165)		86	Normal wear & tear		
4	LOST VALLEY ROAD	LOST VALLEY	66	Normal wear & tear		
4	LUPINE TRAIL (CR201)	THE HIGHLANDS	96.5	Normal wear & tear		
4	LYCKMAN LANE	SIGNAL HILLS	100	Normal wear & tear		
4	MADRONE MOUNTAIN WAY	HILLS OF TEXAS ESTATES	94	Normal wear & tear		İ
4	MADRONE RANCH TRAIL	MADRONE RANCH	100	Normal wear & tear		
4	MAEVES WAY		95			
		BELTERRA		Normal wear & tear		
4	MANCHESTER LANE	BELTERRA	95	Normal wear & tear		
4	MARGARET CIRCLE	REUNION RANCH	100	Normal wear & tear		
4	MARTIN ROAD (CR188)		86	Normal wear & tear		
4	MARY ELISE WAY	REUNION RANCH	100	Normal wear & tear		
4	MASON DIXON CIRCLE	WESTCAVE ESTATES	100	Normal wear & tear		
4	MCDOUGLAS COVE	SAWYER RANCH	100	Normal wear & tear		
4	MCGREGOR LANE (CR187)		81	Normal wear & tear	4 - 9'x9' precast concrete multiple box culverts	7
	WCGREGOR LANE (CR 107)				4 - 5 x5 precast condicts malapie box duvers	· '
4	MCKELLAD LANE	CDEEK BOAD BANCH	07 E	Marmadiusan 0 took		
4	MCKELLAR LANE	CREEK ROAD RANCH	97.5	Normal wear & tear		
4	MEADOW CREEK DRIVE	MEADOW CREEK RANCH	100	Normal wear & tear		
4	MEADOW CREEK DRIVE MEADOW OAKS DRIVE	MEADOW CREEK RANCH MEADOW OAKS	100 100	Normal wear & tear Normal wear & tear		
4	MEADOW CREEK DRIVE	MEADOW CREEK RANCH	100 100 98.5	Normal wear & tear		
4	MEADOW CREEK DRIVE MEADOW OAKS DRIVE	MEADOW CREEK RANCH MEADOW OAKS	100 100	Normal wear & tear Normal wear & tear		
4 4	MEADOW CREEK DRIVE MEADOW OAKS DRIVE MEADOW RIDGE DRIVE MEADOW VIEW DRIVE (GOLDENWOOD WEST)	MEADOW CREEK RANCH MEADOW OAKS MEADOW CREEK RANCH	100 100 98.5	Normal wear & tear Normal wear & tear Normal wear & tear		
4 4 4 4	MEADOW CREEK DRIVE MEADOW OAKS DRIVE MEADOW RIDGE DRIVE	MEADOW CREEK RANCH MEADOW OAKS MEADOW CREEK RANCH GOLDENWOOD WEST	100 100 98.5 95 100	Normal wear & tear Normal wear & tear Normal wear & tear Normal wear & tear Normal wear & tear Normal wear & tear		
4 4 4 4	MEADOW CREEK DRIVE MEADOW OAKS DRIVE MEADOW RIDGE DRIVE MEADOW VIEW DRIVE (GOLDENWOOD WEST) MEADOWS LANE MELINDA LANE	MEADOW CREEK RANCH MEADOW OAKS MEADOW CREEK RANCH GOLDENWOOD WEST MEADOW OAKS	100 100 98.5 95 100 94	Normal wear & tear Normal wear & tear Normal wear & tear Normal wear & tear Normal wear & tear Normal wear & tear		
4 4 4 4 4 4 4	MEADOW CREEK DRIVE MEADOW OAKS DRIVE MEADOW RIDGE DRIVE MEADOW VIEW DRIVE (GOLDENWOOD WEST) MEADOWS LANE MELINDA LANE MENDOCINO LANE	MEADOW CREEK RANCH MEADOW OAKS MEADOW CREEK RANCH GOLDENWOOD WEST MEADOW OAKS BELTERRA	100 100 98.5 95 100 94	Normal wear & tear Normal wear & tear Normal wear & tear Normal wear & tear Normal wear & tear Normal wear & tear Normal wear & tear		
4 4 4 4 4 4 4 4	MEADOW CREEK DRIVE MEADOW OAKS DRIVE MEADOW RIDGE DRIVE MEADOW VIEW DRIVE (GOLDENWOOD WEST) MEADOWS LANE MELINDA LANE MENDOCINO LANE MERION DRIVE	MEADOW CREEK RANCH MEADOW OAKS MEADOW CREEK RANCH GOLDENWOOD WEST MEADOW OAKS BELTERRA BELTERRA	100 100 98.5 95 100 94 100	Normal wear & tear Normal wear & tear Normal wear & tear Normal wear & tear Normal wear & tear Normal wear & tear Normal wear & tear Normal wear & tear Normal wear & tear		
4 4 4 4 4 4 4 4 4	MEADOW CREEK DRIVE MEADOW OAKS DRIVE MEADOW RIDGE DRIVE MEADOW VIEW DRIVE (GOLDENWOOD WEST) MEADOWS LANE MELINDA LANE MENDOCINO LANE MERION DRIVE MERRYWOOD LANE	MEADOW CREEK RANCH MEADOW OAKS MEADOW CREEK RANCH GOLDENWOOD WEST MEADOW OAKS BELTERRA BELTERRA VALLEY VIEW ESTATES	100 100 98.5 95 100 94 100 100	Normal wear & tear Normal wear & tear Normal wear & tear Normal wear & tear Normal wear & tear Normal wear & tear Normal wear & tear Normal wear & tear Normal wear & tear Normal wear & tear		
4 4 4 4 4 4 4 4 4 4	MEADOW CREEK DRIVE MEADOW OARS DRIVE MEADOW NIDGE DRIVE MEADOW VIEW DRIVE (GOLDENWOOD WEST) MEADOWS LANE MELINDA LANE MENDOCINO LANE MERION DRIVE MERRYWOOD LANE MERSA VERDE DRIVE	MEADOW CREEK RANCH MEADOW OAKS MEADOW CREEK RANCH GOLDENWOOD WEST MEADOW OAKS BELTERRA BELTERRA VALLEY VIEW ESTATES BELTERRA	100 100 98.5 95 100 94 100 100 94 92.5	Normal wear & tear Normal wear & tear Normal wear & tear Normal wear & tear Normal wear & tear Normal wear & tear Normal wear & tear Normal wear & tear Normal wear & tear Normal wear & tear Normal wear & tear		
4 4 4 4 4 4 4 4 4 4 4 4 4 4	MEADOW CREEK DRIVE MEADOW OAKS DRIVE MEADOW RIDGE DRIVE MEADOW SIEW DRIVE (GOLDENWOOD WEST) MEADOWS LANE MELINDA LANE MENDOCINO LANE MERION DRIVE MERRYWOOD LANE MESA VERDE DRIVE MILLER LANE (SIGNAL HILLS) (PCT. 4)	MEADOW CREEK RANCH MEADOW OAKS MEADOW CREEK RANCH GOLDENWOOD WEST MEADOW OAKS BELTERRA BELTERRA VALLEY VIEW ESTATES BELTERRA SIGNAL HILLS	100 100 98.5 95 100 94 100 100 94 92.5	Normal wear & tear Normal wear & tear Normal wear & tear Normal wear & tear Normal wear & tear Normal wear & tear Normal wear & tear Normal wear & tear Normal wear & tear Normal wear & tear Normal wear & tear Normal wear & tear Normal wear & tear		
4 4 4 4 4 4 4 4 4 4 4	MEADOW CREEK DRIVE MEADOW OAKS DRIVE MEADOW RIDGE DRIVE MEADOW VIEW DRIVE (GOLDENWOOD WEST) MEADOWS LANE MELINDA LANE MENDOCINO LANE MERION DRIVE MERRYWOOD LANE MESS VERDE DRIVE MILLER LANE (SIGNAL HILLS)(PCT. 4) MIRAFIELD LANE	MEADOW CREEK RANCH MEADOW OAKS MEADOW CREEK RANCH GOLDENWOOD WEST MEADOW OAKS BELTERRA BELTERRA VALLEY VIEW ESTATES BELTERRA SIGNAL HILLS BELTERRA BELTERRA	100 100 98.5 95 100 94 100 100 94 92.5 100 95	Normal wear & tear Normal wear & tear Normal wear & tear Normal wear & tear Normal wear & tear Normal wear & tear Normal wear & tear Normal wear & tear Normal wear & tear Normal wear & tear Normal wear & tear		
4 4 4 4 4 4 4 4 4 4 4 4 4 4	MEADOW CREEK DRIVE MEADOW OAKS DRIVE MEADOW RIDGE DRIVE MEADOW SIEW DRIVE (GOLDENWOOD WEST) MEADOWS LANE MELINDA LANE MENDOCINO LANE MERION DRIVE MERRYWOOD LANE MESA VERDE DRIVE MILLER LANE (SIGNAL HILLS) (PCT. 4)	MEADOW CREEK RANCH MEADOW OAKS MEADOW CREEK RANCH GOLDENWOOD WEST MEADOW OAKS BELTERRA BELTERRA VALLEY VIEW ESTATES BELTERRA SIGNAL HILLS	100 100 98.5 95 100 94 100 100 94 92.5	Normal wear & tear Normal wear & tear Normal wear & tear Normal wear & tear Normal wear & tear Normal wear & tear Normal wear & tear Normal wear & tear Normal wear & tear Normal wear & tear Normal wear & tear Normal wear & tear Normal wear & tear		
4 4 4 4 4 4 4 4 4 4 4	MEADOW CREEK DRIVE MEADOW OAKS DRIVE MEADOW RIDGE DRIVE MEADOW VIEW DRIVE (GOLDENWOOD WEST) MEADOWS LANE MELINDA LANE MENDOCINO LANE MERION DRIVE MERRYWOOD LANE MESS VERDE DRIVE MILLER LANE (SIGNAL HILLS)(PCT. 4) MIRAFIELD LANE	MEADOW CREEK RANCH MEADOW OAKS MEADOW CREEK RANCH GOLDENWOOD WEST MEADOW OAKS BELTERRA BELTERRA VALLEY VIEW ESTATES BELTERRA SIGNAL HILLS BELTERRA BELTERRA	100 100 98.5 95 100 94 100 100 94 92.5 100 95	Normal wear & tear Normal wear & tear Normal wear & tear Normal wear & tear Normal wear & tear Normal wear & tear Normal wear & tear Normal wear & tear Normal wear & tear Normal wear & tear Normal wear & tear Normal wear & tear Normal wear & tear Normal wear & tear		
4 4 4 4 4 4 4 4 4 4 4 4 4 4 4 4 4 4 4 4	MEADOW CREEK DRIVE MEADOW OARS DRIVE MEADOW RIDGE DRIVE MEADOW VIEW DRIVE (GOLDENWOOD WEST) MEADOWS LANE MELINDA LANE MELINDA LANE MERION DRIVE MERRYWOOD LANE MERSA VERDE DRIVE MILLER LANE (SIGNAL HILLS) (PCT. 4) MIRAFIELD LANE MIRAFIELD LANE MIRSA SASHLEY STREET	MEADOW CREEK RANCH MEADOW OAKS MEADOW CREEK RANCH GOLDENWOOD WEST MEADOW OAKS BELTERRA BELTERRA VALLEY VIEW ESTATES BELTERRA SIGNAL HILLS BELTERRA WERTH BELTERRA	100 100 98.5 95 100 94 100 100 94 92.5 100 95	Normal wear & tear Normal wear & tear Normal wear & tear Normal wear & tear Normal wear & tear Normal wear & tear Normal wear & tear Normal wear & tear Normal wear & tear Normal wear & tear Normal wear & tear Normal wear & tear Normal wear & tear Normal wear & tear Normal wear & tear Normal wear & tear		
4 4 4 4 4 4 4 4 4 4 4 4 4	MEADOW CREEK DRIVE MEADOW OAKS DRIVE MEADOW NIEW DRIVE MEADOW VIEW DRIVE (GOLDENWOOD WEST) MEADOWS LANE MELINDA LANE MELINDA LANE MENDOCINO LANE MERION DRIVE MERRYWOOD LANE MESA VERDE DRIVE MILLER LANE (SIGNAL HILLS) (PCT. 4) MIRAFIELD LANE MISS ASHLEY STREET MISS DONNA LANE	MEADOW CREEK RANCH MEADOW CAKS MEADOW CREEK RANCH GOLDENWOOD WEST MEADOW OAKS BELTERRA BELTERRA VALLEY VIEW ESTATES BELTERRA SIGNAL HILLS BELTERRA WERTH BELTERRA SILVERADO	100 100 98.5 95 100 94 100 100 94 92.5 100 95 100 95	Normal wear & tear Normal wear & tear Normal wear & tear Normal wear & tear Normal wear & tear Normal wear & tear Normal wear & tear Normal wear & tear Normal wear & tear Normal wear & tear Normal wear & tear Normal wear & tear Normal wear & tear Normal wear & tear Normal wear & tear Normal wear & tear Normal wear & tear Normal wear & tear		
4 4 4 4 4 4 4 4 4 4 4 4 4 4 4 4 4 4 4	MEADOW CREEK DRIVE MEADOW OAKS DRIVE MEADOW NIDGE DRIVE MEADOW VIEW DRIVE (GOLDENWOOD WEST) MEADOWS LANE MELINDA LANE MENDOCINO LANE MERION DRIVE MERRYWOOD LANE MERSA VERDE DRIVE MILLER LANE (SIGNAL HILLS)(PCT. 4) MIRAFIELD LANE MIRELA ANN ROAD MISS ASHLEY STREET MISS DONNA LANE MISTY SLOPE LANE	MEADOW CREEK RANCH MEADOW OAKS MEADOW CREEK RANCH GOLDENWOOD WEST MEADOW OAKS BELTERRA BELTERRA BELTERRA UALLEY VIEW ESTATES BELTERRA SIGNAL HILLS BELTERRA WERTH BELTERRA SILVERADO MEADOW OAKS	100 100 98.5 95 100 94 100 100 94 92.5 100 95 100 95 100 95	Normal wear & tear Normal wear & tear Normal wear & tear Normal wear & tear Normal wear & tear Normal wear & tear Normal wear & tear Normal wear & tear Normal wear & tear Normal wear & tear Normal wear & tear Normal wear & tear Normal wear & tear Normal wear & tear Normal wear & tear Normal wear & tear Normal wear & tear Normal wear & tear Normal wear & tear Normal wear & tear		
4 4 4 4 4 4 4 4 4 4 4 4 4 4 4 4 4 4 4	MEADOW CREEK DRIVE MEADOW OAKS DRIVE MEADOW RIDGE DRIVE MEADOW VIEW DRIVE (GOLDENWOOD WEST) MEADOWS LANE MELINDA LANE MENDOCINO LANE MERION DRIVE MERRYWOOD LANE MESA VERDE DRIVE MILLER LANE (SIGNAL HILLS) (PCT. 4) MIRAFIELD LANE MIRAFIELD LANE MIRS ASHLEY STREET MISS DONNA LANE MISTY SLOPE LANE MONARCH LANE	MEADOW CREEK RANCH MEADOW OAKS MEADOW CREEK RANCH GOLDENWOOD WEST MEADOW OAKS BELTERRA BELTERRA VALLEY VIEW ESTATES BELTERRA SIGNAL HILLS BELTERRA WERTH BELTERRA SILVERADO MEADOW OAKS BELTERRA	100 100 98.5 95 100 94 100 100 94 92.5 100 95 100 95 100 100 100 100 100 100	Normal wear & tear Normal wear & tear		
4 4 4 4 4 4 4 4 4 4 4 4 4 4 4 4 4 4 4	MEADOW CREEK DRIVE MEADOW OARS DRIVE MEADOW VIEW DRIVE (GOLDENWOOD WEST) MEADOWS LANE MELINDA LANE MELINDA LANE MERION DRIVE MERRYWOOD LANE MERRYWOOD LANE MILLER LANE (SIGNAL HILLS) (PCT. 4) MIRAFIELD LANE MIRAFIELD LANE MIRSA SASHLEY STREET MISS DONNA LANE MISTY SLOPE LANE MONARCH LANE MONARCH LANE MONARCH LANE	MEADOW CREEK RANCH MEADOW OAKS MEADOW CREEK RANCH GOLDENWOOD WEST MEADOW OAKS BELTERRA BELTERRA VALLEY VIEW ESTATES BELTERRA SIGNAL HILLS BELTERRA WESTH BELTERRA SILVERADO MEADOW OAKS BELTERRA SILVERADO MEADOW OAKS BELTERRA WESTCAVE ESTATES	100 100 98.5 95 100 94 100 100 94 92.5 100 95 100 95 100 100 100	Normal wear & tear Normal wear & tear		
4 4 4 4 4 4 4 4 4 4 4 4 4 4 4 4 4 4 4	MEADOW CREEK DRIVE MEADOW OAKS DRIVE MEADOW NIDGE DRIVE MEADOW VIEW DRIVE (GOLDENWOOD WEST) MEADOWS LANE MELINDA LANE MELINDA LANE MERION DRIVE MERRYWOOD LANE MERSA VERDE DRIVE MILLER LANE (SIGNAL HILLS) (PCT. 4) MIRAFIELD LANE MIRSEL ANN ROAD MISS ASHLEY STREET MISS DONNA LANE MISTY SLOPE LANE MONTECTO BOULEVARD MONTEVICTO BOULEVARD MONTEVICTO BOULEVARD	MEADOW CREEK RANCH MEADOW OAKS MEADOW CREEK RANCH GOLDENWOOD WEST MEADOW OAKS BELTERRA BELTERRA VALLEY VIEW ESTATES BELTERRA SIGNAL HILLS BELTERRA VERTH BELTERRA SILVERADO MEADOW OAKS BELTERRA SILVERADO MEADOW OAKS BELTERRA WESTCAVE ESTATES	100 100 98.5 95 100 94 100 100 94 100 95 100 95 100 95 100 95 100 100 100 100 100	Normal wear & tear Normal wear & tear		
4 4 4 4 4 4 4 4 4 4 4 4 4 4 4 4 4 4 4	MEADOW CREEK DRIVE MEADOW OAKS DRIVE MEADOW NIDGE DRIVE MEADOW VIEW DRIVE (GOLDENWOOD WEST) MEADOWS LANE MELINDA LANE MENDOCINO LANE MERION DRIVE MERRYWOOD LANE MESSA VERDE DRIVE MILLER LANE (SIGNAL HILLS)(PCT. 4) MIRAFIELD LANE MIRAFIELD LANE MISSA SHLEY STREET MISS DONNA LANE MISTY SLOPE LANE MONARCH LANE MONTECITO BOULEVARD MONTEVISTA COVE MORGAN HILL DRIVE	MEADOW CREEK RANCH MEADOW OAKS MEADOW CREEK RANCH GOLDENWOOD WEST MEADOW OAKS BELTERRA BELTERRA VALLEY VIEW ESTATES BELTERRA SIGNAL HILLS BELTERRA WESTH BELTERRA SILVERADO MEADOW OAKS BELTERRA SILVERADO MEADOW OAKS BELTERRA WESTCAVE ESTATES	100 100 98.5 95 100 94 100 100 94 92.5 100 95 100 95 100 100 100 100 100 100 100	Normal wear & tear Normal wear & tear		
4 4 4 4 4 4 4 4 4 4 4 4 4 4 4 4 4 4 4	MEADOW CREEK DRIVE MEADOW OAKS DRIVE MEADOW NIDGE DRIVE MEADOW VIEW DRIVE (GOLDENWOOD WEST) MEADOWS LANE MELINDA LANE MELINDA LANE MERION DRIVE MERRYWOOD LANE MERSA VERDE DRIVE MILLER LANE (SIGNAL HILLS) (PCT. 4) MIRAFIELD LANE MIRSEL ANN ROAD MISS ASHLEY STREET MISS DONNA LANE MISTY SLOPE LANE MONTECTO BOULEVARD MONTEVISTA COVE	MEADOW CREEK RANCH MEADOW OAKS MEADOW CREEK RANCH GOLDENWOOD WEST MEADOW OAKS BELTERRA BELTERRA VALLEY VIEW ESTATES BELTERRA SIGNAL HILLS BELTERRA VERTH BELTERRA SILVERADO MEADOW OAKS BELTERRA SILVERADO MEADOW OAKS BELTERRA WESTCAVE ESTATES	100 100 98.5 95 100 94 100 100 94 100 95 100 95 100 95 100 95 100 100 100 100 100	Normal wear & tear Normal wear & tear		
4 4 4 4 4 4 4 4 4 4 4 4 4 4 4 4 4 4 4	MEADOW CREEK DRIVE MEADOW OAKS DRIVE MEADOW NIDGE DRIVE MEADOW VIEW DRIVE (GOLDENWOOD WEST) MEADOWS LANE MELINDA LANE MENDOCINO LANE MERION DRIVE MERRYWOOD LANE MESSA VERDE DRIVE MILLER LANE (SIGNAL HILLS)(PCT. 4) MIRAFIELD LANE MIRAFIELD LANE MISSA SHLEY STREET MISS DONNA LANE MISTY SLOPE LANE MONARCH LANE MONTECITO BOULEVARD MONTEVISTA COVE MORGAN HILL DRIVE	MEADOW CREEK RANCH MEADOW OAKS MEADOW CREEK RANCH GOLDENWOOD WEST MEADOW OAKS BELTERRA BELTERRA VALLEY VIEW ESTATES BELTERRA SIGNAL HILLS BELTERRA VERTH BELTERRA SILVERADO MEADOW OAKS BELTERRA SILVERADO MEADOW OAKS BELTERRA WESTCAVE ESTATES	100 100 98.5 95 100 94 100 100 94 92.5 100 95 100 95 100 100 100 100 100 100 100	Normal wear & tear Normal wear & tear		
4 4 4 4 4 4 4 4 4 4 4 4 4 4 4 4 4 4 4	MEADOW CREEK DRIVE MEADOW OAKS DRIVE MEADOW VIEW DRIVE (GOLDENWOOD WEST) MEADOWS LANE MELINDA LANE MELINDA LANE MERION DRIVE MERRYWOOD LANE MERRYWOOD LANE MERSA VERDE DRIVE MILLER LANE (SIGNAL HILLS) (PCT. 4) MIRAFIELD LANE MIRAFIELD LANE MIRSTELD LANE MIRST SONNA LANE MIST SONNA LANE MONARCH LANE MONTEVITO BOULEVARD MONTEVITO BOULEVARD MONTEVISTA COVE MORGAN HILL DRIVE MIT GAINOR ROAD (CR220) (PCT. 4) MIT GAINOR ROAD (CR220) (PCT. 4) MIT GAINOR ROAD (CR220) (PCT. 4) MIT GAINOR ROAD EAST (CR194)	MEADOW CREEK RANCH MEADOW OAKS MEADOW CREEK RANCH GOLDENWOOD WEST MEADOW OAKS BELTERRA BELTERRA VALLEY VIEW ESTATES BELTERRA SIGNAL HILLS BELTERRA VERTH BELTERRA SILVERADO MEADOW OAKS BELTERRA SILVERADO MEADOW OAKS BELTERRA WESTCAVE ESTATES	100 100 98.5 95 100 94 100 100 94 92.5 100 95 100 95 100 100 100 100 100 100 100 100 100 10	Normal wear & tear Normal wear & tear		
4 4 4 4 4 4 4 4 4 4 4 4 4 4 4 4 4 4 4	MEADOW CREEK DRIVE MEADOW OAKS DRIVE MEADOW NIDGE DRIVE MEADOW VIEW DRIVE (GOLDENWOOD WEST) MEADOWS LANE MELINDA LANE MELINDA LANE MERION DRIVE MERRYWOOD LANE MERRYWOOD LANE MERSA VERDE DRIVE MILLER LANE (SIGNAL HILLS)(PCT. 4) MIRAFIELD LANE MIRLE ANN ROAD MISS ASHLEY STREET MISS DONNA LANE MISTY SLOPE LANE MONTECITO BOULEVARD MONTECITO BOULEVARD MONTEVISTA COVE MORGAN HILL DRIVE MT GAINOR ROAD (CR220)(PCT. 4) MT GAINOR ROAD CASTO (CR245)(PCT. 4) MT OLIVE SCHOOL ROAD (CR245)(PCT. 4)	MEADOW CREEK RANCH MEADOW OAKS MEADOW CREEK RANCH GOLDENWOOD WEST MEADOW OAKS BELTERRA BELTERRA VALLEY VIEW ESTATES BELTERRA SIGNAL HILLS BELTERRA SILVERADO MEADOW OAKS BELTERRA SILVERADO MEADOW OAKS BELTERRA WESTCAVE ESTATES	100 100 98.5 95 100 94 100 100 94 92.5 100 95 100 95 100 95 100 100 100 100 100 100 100 100 92.5 86	Normal wear & tear Normal wear & tear		
4 4 4 4 4 4 4 4 4 4 4 4 4 4 4 4 4 4 4	MEADOW CREEK DRIVE MEADOW OAKS DRIVE MEADOW VIEW DRIVE (GOLDENWOOD WEST) MEADOWS LANE MELINDA LANE MELINDA LANE MERION DRIVE MERRYWOOD LANE MERRYWOOD LANE MESSA VERDE DRIVE MILLER LANE (SIGNAL HILLS) (PCT. 4) MIRAFIELD LANE MIRAFIELD LANE MISSA SHLEY STREET MISS DONNA LANE MISTY SLOPE LANE MONARCH LANE MONARCH LANE MONTECITO BOULEVARD MONTEVISTA COVE MORGAN HILL DRIVE MT GAINOR ROAD (CR220) (PCT. 4) MT GAINOR ROAD LOOK (CR194) MT OLIVE SCHOOL ROAD (CR245) (PCT. 4) MYSTIC CREEK DRIVE	MEADOW CREEK RANCH MEADOW OAKS MEADOW CREEK RANCH GOLDENWOOD WEST MEADOW OAKS BELTERRA BELTERRA BELTERRA VALLEY VIEW ESTATES BELTERRA SIGNAL HILLS BELTERRA WERTH BELTERRA SILVERADO MEADOW OAKS BELTERRA WESTCAVE ESTATES MESTCAVE ESTATES MEADOW OAKS MEADOW OAKS MEADOW OAKS MEADOW OAKS	100 100 98.5 95 100 94 100 100 94 92.5 100 95 100 95 100 100 100 100 100 100 100 100 100 10	Normal wear & tear Normal wear & tear		
4 4 4 4 4 4 4 4 4 4 4 4 4 4 4 4 4 4 4	MEADOW CREEK DRIVE MEADOW OAKS DRIVE MEADOW VIEW DRIVE (GOLDENWOOD WEST) MEADOWS LANE MELINDA LANE MELINDA LANE MERION DRIVE MERRYWOOD LANE MERRYWOOD LANE MERSA VERDE DRIVE MILLER LANE (SIGNAL HILLS) (PCT. 4) MIRAFIELD LANE MIRAFIELD LANE MIRAFIELD LANE MIRAFIELD LANE MIRAFIELD LANE MIRAFIELD LANE MIRAFIELD LANE MIRAFIELD LANE MONACH LANE MONACH LANE MONACH LANE MONACH LANE MONACH LANE MONTECITO BOULEVARD MONTEVISTA COVE MORGAN HILL DRIVE MT GAINOR ROAD (CR220) (PCT. 4) MT GAINOR ROAD EAST (CR194) MT OLIVE SCHOOL ROAD (CR245) (PCT. 4) MYSTIC CREEK DRIVE MYSTIC CREEK DRIVE	MEADOW CREEK RANCH MEADOW OAKS MEADOW CREEK RANCH GOLDENWOOD WEST MEADOW OAKS BELTERRA BELTERRA VALLEY VIEW ESTATES BELTERRA SIGNAL HILLS BELTERRA WERTH BELTERRA SILVERADO MEADOW OAKS BELTERRA WESTCAVE ESTATES WESTCAVE ESTATES MEADOW OAKS MESTCAVE ESTATES MEADOW OAKS MESTCAVE ESTATES MEADOW OAKS MESTCAVE CONTROL OAKS MESTCAVE CONTROL OAKS MESTCAVE CONTROL OAKS MYSTIC OVERLOOK MYSTIC OVERLOOK	100 100 98.5 95 100 94 100 100 94 100 95 100 95 100 95 100 100 100 100 100 100 100 100 100 10	Normal wear & tear Normal wear & tear		
4 4 4 4 4 4 4 4 4 4 4 4 4 4 4 4 4 4 4	MEADOW CREEK DRIVE MEADOW OAKS DRIVE MEADOW VIEW DRIVE (GOLDENWOOD WEST) MEADOW SLANE MELINDA LANE MELINDA LANE MERION DRIVE MERRYWOOD LANE MERSA VERDE DRIVE MILLER LANE (SIGNAL HILLS) (PCT. 4) MIRAFIELD LANE MIRAFIELD LANE MIRAFIELD LANE MIRAFIELD LANE MIST SONNA LANE MIST SONNA LANE MONTECITO BOULEVARD MONTEVISTA COVE MONTEVISTA COVE MORGAN HILL DRIVE MT GAINOR ROAD (CR220) (PCT. 4) MT GAINOR ROAD EAST (CR194) MT OLIVE SCHOOL ROAD (CR245) (PCT. 4) MYSTIC OVERLOOK NANTUCKET CIRCLE	MEADOW CREEK RANCH MEADOW OAKS MEADOW CREEK RANCH GOLDENWOOD WEST MEADOW OAKS BELTERRA BELTERRA VALLEY VIEW ESTATES BELTERRA SIGNAL HILLS BELTERRA SILVERADO MEADOW OAKS BELTERRA SILVERADO MEADOW OAKS BELTERRA WESTCAVE ESTATES MEADOW OAKS MYSTIC OVERLOOK MYSTIC OVERLOOK BELTERRA	100 100 98.5 95 100 94 100 100 94 100 95 100 95 100 95 100 95 95 95 100 100 100 100 100 100 100 100 100 10	Normal wear & tear Normal wear & tear		
4 4 4 4 4 4 4 4 4 4 4 4 4 4 4 4 4 4 4	MEADOW CREEK DRIVE MEADOW OAKS DRIVE MEADOW NIDGE DRIVE MEADOW VIEW DRIVE (GOLDENWOOD WEST) MEADOWS LANE MELINDA LANE MELINDA LANE MERION DRIVE MERRYWOOD LANE MERSA VERDE DRIVE MILLER LANE (SIGNAL HILLS)(PCT. 4) MIRAFIELD LANE MIRLE ANN ROAD MISS ASHLEY STREET MISS DONNA LANE MISTY SLOPE LANE MONARCH LANE MONTECITO BOULEVARD MONTEVISTA COVE MORGAN HILL DRIVE MT GAINOR ROAD CR220)(PCT. 4) MT GAINOR ROAD CAST (CR194) MT OLIVE SCHOOL ROAD (CR245)(PCT. 4) MYSTIC CREEK DRIVE MYSTIC CREEK DRIVE MYSTIC CREEK DRIVE MANTUCKET CIRCLE NAPLES LANE	MEADOW CREEK RANCH MEADOW OAKS MEADOW CREEK RANCH GOLDENWOOD WEST MEADOW OAKS BELTERRA BELTERRA BELTERRA SIGNAL HILLS BELTERRA BELTERRA SILVERADO MEADOW OAKS BELTERRA SILVERADO MEADOW OAKS BELTERRA WESTCAVE ESTATES MEADOW OAKS BELTERRA WESTCAVE ESTATES MEADOW OAKS BELTERRA MEADOW OAKS BELTERRA BELTERRA WESTCAVE ESTATES MEADOW OAKS MEADOW OAKS BELTERRA BELTERRA BELTERRA BELTERRA BELTERRA BELTERRA BELTERRA BELTERRA BELTERRA BELTERRA BELTERRA BELTERRA BELTERRA BELTERRA	100 100 98.5 95 100 94 100 100 94 100 95 100 95 100 95 100 95 100 100 100 100 100 100 100 100 100 10	Normal wear & tear Normal wear & tear		
4 4 4 4 4 4 4 4 4 4 4 4 4 4 4 4 4 4 4	MEADOW CREEK DRIVE MEADOW OAKS DRIVE MEADOW VIEW DRIVE (GOLDENWOOD WEST) MEADOWS LANE MELINDA LANE MELINDA LANE MERION DRIVE MERRYWOOD LANE MERSY OR DRIVE MILLER LANE (SIGNAL HILLS) (PCT. 4) MIRAFIELD LANE MIRAFIELD LANE MISTY SLOPE LANE MONARCH LANE MONTECITO BOULEVARD MONTEVISTA COVE MORGAN HILL DRIVE MT GAINOR ROAD (CR220) (PCT. 4) MT GAINOR ROAD CR220 (PCT. 4) MT GAINOR ROAD LOOK (CR194) MT OLIVE SCHOOL ROAD (CR245) (PCT. 4) MYSTIC CREEK DRIVE MYSTIC OVERLOOK NANTUCKET CIRCLE NAPLES LANE NEWCASTLE COURT	MEADOW CREEK RANCH MEADOW OAKS MEADOW CREEK RANCH GOLDENWOOD WEST MEADOW OAKS BELTERRA BELTERRA VALLEY VIEW ESTATES BELTERRA VIERRA USIGNAL HILLS BELTERRA WERTH BELTERRA SILVERADO MEADOW OAKS BELTERRA WESTCAVE ESTATES MESTCAVE ESTATES MEADOW OAKS MEADOW OAKS MEADOW OAKS MESTCAVE ESTATES MEADOW OAKS MESTCAVE ESTATES MEADOW OAKS MESTCAVE ESTATES MEADOW OAKS MESTCAVE ESTATES MEADOW OAKS MESTCAVE ESTATES MEADOW OAKS MESTCAVE ESTATES MEADOW OAKS MESTCAVE ESTATES MEADOW OAKS MYSTIC OVERLOOK MYSTIC OVERLOOK BELTERRA BELTERRA BELTERRA BELTERRA BELTERRA	100 100 98.5 95 100 94 100 100 94 100 95 100 95 100 95 100 100 100 100 100 100 100 100 100 10	Normal wear & tear Normal wear & tear		
4 4 4 4 4 4 4 4 4 4 4 4 4 4 4 4 4 4 4	MEADOW CREEK DRIVE MEADOW OAKS DRIVE MEADOW NIDGE DRIVE MEADOW VIEW DRIVE (GOLDENWOOD WEST) MEADOWS LANE MELINDA LANE MELINDA LANE MERION DRIVE MERRYWOOD LANE MERSA VERDE DRIVE MILLER LANE (SIGNAL HILLS)(PCT. 4) MIRAFIELD LANE MIRLE ANN ROAD MISS ASHLEY STREET MISS DONNA LANE MISTY SLOPE LANE MONARCH LANE MONTECITO BOULEVARD MONTEVISTA COVE MORGAN HILL DRIVE MT GAINOR ROAD CR220)(PCT. 4) MT GAINOR ROAD CAST (CR194) MT OLIVE SCHOOL ROAD (CR245)(PCT. 4) MYSTIC CREEK DRIVE MYSTIC CREEK DRIVE MYSTIC CREEK DRIVE MANTUCKET CIRCLE NAPLES LANE	MEADOW CREEK RANCH MEADOW OAKS MEADOW CREEK RANCH GOLDENWOOD WEST MEADOW OAKS BELTERRA BELTERRA BELTERRA SIGNAL HILLS BELTERRA BELTERRA SILVERADO MEADOW OAKS BELTERRA SILVERADO MEADOW OAKS BELTERRA WESTCAVE ESTATES MEADOW OAKS BELTERRA WESTCAVE ESTATES MEADOW OAKS BELTERRA MEADOW OAKS BELTERRA BELTERRA WESTCAVE ESTATES MEADOW OAKS MEADOW OAKS BELTERRA BELTERRA BELTERRA BELTERRA BELTERRA BELTERRA BELTERRA BELTERRA BELTERRA BELTERRA BELTERRA BELTERRA BELTERRA BELTERRA	100 100 98.5 95 100 94 100 100 94 100 95 100 95 100 95 100 95 100 100 100 100 100 100 100 100 100 10	Normal wear & tear Normal wear & tear		
4 4 4 4 4 4 4 4 4 4 4 4 4 4 4 4 4 4 4	MEADOW CREEK DRIVE MEADOW OAKS DRIVE MEADOW VIEW DRIVE (GOLDENWOOD WEST) MEADOWS LANE MELINDA LANE MELINDA LANE MERION DRIVE MERRYWOOD LANE MERSY OR DRIVE MILLER LANE (SIGNAL HILLS) (PCT. 4) MIRAFIELD LANE MIRAFIELD LANE MISTY SLOPE LANE MONARCH LANE MONTECITO BOULEVARD MONTEVISTA COVE MORGAN HILL DRIVE MT GAINOR ROAD (CR220) (PCT. 4) MT GAINOR ROAD CR220 (PCT. 4) MT GAINOR ROAD LOOK (CR194) MT OLIVE SCHOOL ROAD (CR245) (PCT. 4) MYSTIC CREEK DRIVE MYSTIC OVERLOOK NANTUCKET CIRCLE NAPLES LANE NEWCASTLE COURT	MEADOW CREEK RANCH MEADOW OAKS MEADOW CREEK RANCH GOLDENWOOD WEST MEADOW OAKS BELTERRA BELTERRA VALLEY VIEW ESTATES BELTERRA VIERRA USIGNAL HILLS BELTERRA WERTH BELTERRA SILVERADO MEADOW OAKS BELTERRA WESTCAVE ESTATES MESTCAVE ESTATES MEADOW OAKS MEADOW OAKS MEADOW OAKS MESTCAVE ESTATES MEADOW OAKS MESTCAVE ESTATES MEADOW OAKS MESTCAVE ESTATES MEADOW OAKS MESTCAVE ESTATES MEADOW OAKS MESTCAVE ESTATES MEADOW OAKS MESTCAVE ESTATES MEADOW OAKS MESTCAVE ESTATES MEADOW OAKS MYSTIC OVERLOOK MYSTIC OVERLOOK BELTERRA BELTERRA BELTERRA BELTERRA BELTERRA	100 100 98.5 95 100 94 100 100 94 100 95 100 95 100 95 100 100 100 100 100 100 100 100 100 10	Normal wear & tear Normal wear & tear		
4 4 4 4 4 4 4 4 4 4 4 4 4 4 4 4 4 4 4	MEADOW CREEK DRIVE MEADOW OAKS DRIVE MEADOW NIDGE DRIVE MEADOW VIEW DRIVE (GOLDENWOOD WEST) MEADOWS LANE MELINDA LANE MELINDA LANE MERION DRIVE MERRYWOOD LANE MERRYWOOD LANE MILER LANE (SIGNAL HILLS)(PCT. 4) MIRAFIELD LANE MIRELA ANN ROAD MISSA SHLEY STREET MISS DONNA LANE MISTY SLOPE LANE MONTECITO BOULEVARD MONTEVISTA COVE MORGAN HILL DRIVE MT GAINOR ROAD (CR220)(PCT. 4) MT GAINOR ROAD CAST MYSTIC CREEK DRIVE MYSTIC CREEK DRIVE MYSTIC CREEK DRIVE MYSTIC CREEK DRIVE MYSTIC CREEK DRIVE MYSTIC CREEK DRIVE MYSTIC CREEK DRIVE MYSTIC CREEK DRIVE NANTUCKET CIRCLE NAPLES LANE NEWCASTLE COURT NORWOOD LOOP	MEADOW CREEK RANCH MEADOW CAKS MEADOW CREEK RANCH GOLDENWOOD WEST MEADOW OAKS BELTERRA BELTERRA BELTERRA VALLEY VIEW ESTATES BELTERRA SIGNAL HILLS BELTERRA SILVERADO MEADOW OAKS BELTERRA SILVERADO MEADOW OAKS BELTERRA WESTCAVE ESTATES MEADOW OAKS MESTCAVE ESTATES MEADOW OAKS MYSTIC OVERLOOK MYSTIC OVERLOOK BELTERRA BELTERRA BELTERRA BELTERRA BELTERRA MESTCAVE ESTATES MEADOW OAKS	100 100 98.5 95 100 94 100 100 94 100 95 100 95 100 95 100 100 100 100 100 100 100 100 100 10	Normal wear & tear Normal wear & tear		
4 4 4 4 4 4 4 4 4 4 4 4 4 4 4 4 4 4 4	MEADOW CREEK DRIVE MEADOW OAKS DRIVE MEADOW NIDGE DRIVE MEADOW VIEW DRIVE (GOLDENWOOD WEST) MEADOWS LANE MELINDA LANE MERION DRIVE MERONO DRIVE MERONO DRIVE MERONO DRIVE MERONO DRIVE MESA VERDE DRIVE MILLER LANE (SIGNAL HILLS) (PCT. 4) MIRAFIELD LANE MIRELA ANN ROAD MISS ASHLEY STREET MISS DONNA LANE MISTY SLOPE LANE MONARCH LANE MONTECITO BOULEVARD MONTEVISTA COVE MORGAN HILL DRIVE MT GAINOR ROAD (CR220) (PCT. 4) MT GAINOR ROAD EAST (CR194) MT OLIVE SCHOOL ROAD (CR245) (PCT. 4) MYSTIC CREEK DRIVE MYSTIC OVERLOOK NANTUCKET CIRCLE NAPLES LANE NEWCASTLE COURT NOAHS COURT NORWOOD LOOP NORWOOD LOOP	MEADOW CREEK RANCH MEADOW OAKS MEADOW CREEK RANCH GOLDENWOOD WEST MEADOW OAKS BELTERRA BELTERRA VALLEY VIEW ESTATES BELTERRA SIGNAL HILLS BELTERRA WERTH BELTERRA SILVERADO MEADOW OAKS BELTERRA WESTCAVE ESTATES WESTCAVE ESTATES MEADOW OAKS BELTERRA WESTCAVE CONTROL OF THE MEADOW OAKS MEADOW OAKS MEADOW OAKS BELTERRA WESTCAVE CONTROL OKS MEADOW OAKS MEADOW OAKS BELTERRA BELTERRA BELTERRA BELTERRA BELTERRA BELTERRA BELTERRA BELTERRA BELTERRA BELTERRA BELTERRA BELTERRA BELTERRA	100 100 98.5 95 100 94 100 100 94 100 94 92.5 100 95 100 100 100 100 100 100 100 100 100 10	Normal wear & tear Normal wear & tear		
4 4 4 4 4 4 4 4 4 4 4 4 4 4 4 4 4 4 4	MEADOW CREEK DRIVE MEADOW OAKS DRIVE MEADOW NIDGE DRIVE MEADOW VIEW DRIVE (GOLDENWOOD WEST) MEADOWS LANE MELINDA LANE MELINDA LANE MERION DRIVE MERRYWOOD LANE MERRYWOOD LANE MILER LANE (SIGNAL HILLS)(PCT. 4) MIRAFIELD LANE MIRELA ANN ROAD MISSA SHLEY STREET MISS DONNA LANE MISTY SLOPE LANE MONTECITO BOULEVARD MONTEVISTA COVE MORGAN HILL DRIVE MT GAINOR ROAD (CR220)(PCT. 4) MT GAINOR ROAD CAST MYSTIC CREEK DRIVE MYSTIC CREEK DRIVE MYSTIC CREEK DRIVE MYSTIC CREEK DRIVE MYSTIC CREEK DRIVE MYSTIC CREEK DRIVE MYSTIC CREEK DRIVE MYSTIC CREEK DRIVE NANTUCKET CIRCLE NAPLES LANE NEWCASTLE COURT NORWOOD LOOP	MEADOW CREEK RANCH MEADOW CAKS MEADOW CREEK RANCH GOLDENWOOD WEST MEADOW OAKS BELTERRA BELTERRA BELTERRA VALLEY VIEW ESTATES BELTERRA SIGNAL HILLS BELTERRA SILVERADO MEADOW OAKS BELTERRA SILVERADO MEADOW OAKS BELTERRA WESTCAVE ESTATES MEADOW OAKS MESTCAVE ESTATES MEADOW OAKS MYSTIC OVERLOOK MYSTIC OVERLOOK BELTERRA BELTERRA BELTERRA BELTERRA BELTERRA MESTCAVE ESTATES MEADOW OAKS	100 100 98.5 95 100 94 100 100 94 100 100 95 100 95 100 100 100 100 100 100 100 100 100 10	Normal wear & tear Normal wear & tear		

4	OAK CIRCLE	SUNSET CANYON	100	Normal wear & tear		
4	OAK COURT	RIVER OAKS RANCH	100	Normal wear & tear		
4	OAK CREST DRIVE	SUNSET CANYON	100	Normal wear & tear		
4	OAK FOREST DRIVE (RIVER OAKS RANCH) (PCT. 4)	RIVER OAKS RANCH	100	Normal wear & tear		
4	OAK FOREST DRIVE SOUTH	RIVER OAKS RANCH	97.5	Normal wear & tear		
4	OAK GROVE DRIVE	HILLS OF SPRINGLAKE	92.5	Normal wear & tear		
4	OAK GROVE ROAD (CR386)(PCT. 4)	THE HIGHLANDS EAST	95	Normal wear & tear		
4	OAK LANE	RIVER OAKS RANCH	100	Normal wear & tear		
4	OAK MEADOW DRIVE	SUNSET CANYON	97.5	Normal wear & tear		
4	OAK MEADOWS	OAK MEADOWS	98	Normal wear & tear		
4	OAK RIDGE DRIVE	RIVER OAKS RANCH	92.5	Normal wear & tear		
4	OAK THICKET	BLANCO RIVER CROSSING	95	Normal wear & tear		
4	OAKVIEW DRIVE	HILLS OF SPRINGLAKE	100	Normal wear & tear		
4	OAKWOOD LANE	SUNSET CANYON	92.5	Normal wear & tear		
4	OLD MILL DRIVE	SAWYER RANCH	100	Normal wear & tear		
4	OLD PARK ROAD (CR196)	SAWTER RANGIT	96	Normal wear & tear		
4	OLD RED RANCH ROAD	VISTA GRANDE	91	Normal wear & tear		
4	OLD SETTLER ROAD	BLANCO RIVER CROSSING	91.5			+
4		BLANCO RIVER CROSSING	85.5	Normal wear & tear	C:!	,
	OLD STAGECOACH ROAD SOUTH (CR136)	ONE III DANCII		Normal wear & tear	Single-span prestressed concrete beam bridge	6
4	ONEILL RANCH ROAD	ONEILL RANCH	100	Normal wear & tear		1
4	ONION CREEK RANCH ROAD	ONION CREEK RANCH	98.5	Normal wear & tear		1
4	OVERLOOK COVE	SYCAMORE VALLEY	82.5	Normal wear & tear		1
4	OWL HOLLOW ROAD	ROCKY RANCH ACRES	88	Normal wear & tear		1
4	OWL HOLLOW ROAD EAST	ROCKY RANCH ACRES	98	Normal wear & tear		
4	OXFORD COURT	BELTERRA	95	Normal wear & tear		
4	PAGOSA COURT	BELTERRA	95	Normal wear & tear		
4	PAISANO CIRCLE	BOONDOCKS	80	Normal wear & tear		
4	PAISANO PASS	BIG COUNTRY	69.5	Normal wear & tear		
4	PAISANO TRAIL	BIG COUNTRY	85	Normal wear & tear		
4	PALISADE DRIVE	BELTERRA	100	Normal wear & tear		
4	PALMER PATH	WILDWOOD HILLS	86	Normal wear & tear		
4	PANORAMA DRIVE	HILL CREEK WEST	90	Normal wear & tear		
4	PARK COVE	MEADOW CREEK RANCH	100	Normal wear & tear		
4	PARK PLACE		96.5	Normal wear & tear		
4	PATRICKS WAY DRIVE	HILLS OF SPRINGLAKE	100	Normal wear & tear		
4	PAULS VALLEY ROAD	PAULS VALLEY	92.5	Normal wear & tear		
4	PEABODY PLACE DRIVE		93.5	Normal wear & tear		
4	PERSIMMON GROVE	GOLDENWOOD WEST	95	Normal wear & tear		
4	PIEDRAS PASS	ROCKY RANCH ACRES	90	Normal wear & tear		1
4	PIER BRANCH ROAD	SUNSET CANYON	100	Normal wear & tear		
4	PIONEER TRAIL (PCT. 4)	PIONEER RANCH	82	Normal wear & tear		
4	PLANT LADY LANE	PIONEER RANCH 2	83.5	Normal wear & tear		
4	POLLYS POINT	SAWYER RANCH	100	Normal wear & tear		
4	POST OAK GLEN	GOLDENWOOD	100	Normal wear & tear		
4	POST OAK LANE	WOODLAND ESTATES	95	Normal wear & tear		_
4	POST ROAD (CR140)		80.5	Normal wear & tear	3-simple-span prestressed concrete slab beam bridge	8
4	POTTERS POINT	SAWYER RANCH	100	Normal wear & tear		1
4	PRESCOTT DRIVE	BELTERRA	100	Normal wear & tear	5'x4' precast concrete multiple box culverts	8
4	PROCHNOW ROAD (CR195)		91	Normal wear & tear		
4	PUG RIPPY ROAD	CREEK ROAD RANCH	97.5	Normal wear & tear		
4	PUMP HOUSE ROAD (CR135)		92.5	Normal wear & tear		
4	PURSLEY ROAD (CR198)		97.5	Normal wear & tear		
4	QUAIL RIDGE DRIVE	MEADOW CREEK RANCH	100	Normal wear & tear		
4	RAEFORD CROSSING	HURLBUT RANCH WEST	94	Normal wear & tear		
4	REAVES ROAD		100	Normal wear & tear		
4	RED OAK COVE	WHISPERING OAKS	100	Normal wear & tear		
4	REGAL OAKS	SIGNAL HILLS	95	Normal wear & tear		
4	REUNION BLVD	REUNION RANCH	97.5	Normal wear & tear	Single-span corrugated metal pipe arch bridge	7
4	RIGHTWATER PRESERVE	KUYKENDALL	97.5	Normal wear & tear	0 1 Jane 111-111 Eric 111-111	· ·
4	RIO BRAVO LANE	HILLS OF TEXAS	100	Normal wear & tear		1
4	RIO ROBLES	BLANCO RIVER CROSSING	99	Normal wear & tear		+
4	RIVENDELL LANE	GOLDENWOOD	100	Normal wear & tear		+
4	RIVER RUN	RIVER OAKS RANCH	100	Normal wear & tear Normal wear & tear		+
	KIVEK KON	KIVEK OAKS KANCH	100	ivormai wear a tear		

4	DODING DUN	WILDWOOD HILLS	100	Normal was 8 toos		Т
	ROBINS RUN	WILDWOOD HILLS	100	Normal wear & tear		<u> </u>
4	ROCKY RIDGE TRAIL	BUSH RANCH	100	Normal wear & tear		<u> </u>
4	ROLAND LANE (CR137)		82	Normal wear & tear		
4	ROY CREEK LANE	SUNSET CANYON	100	Normal wear & tear		
4	ROY CREEK LOOP	HURLBUT RANCH EAST	41.5	Normal wear & tear		
4	ROY CREEK TRAIL	HURLBUT RANCH EAST	96	Normal wear & tear		
4	RUGGED EARTH DRIVE	BLUE SKY RANCH	100	Normal wear & tear		
4	RYAN ROAD	RYANS WOODS	98	Normal wear & tear		
4	SADDLE BLANKET DRIVE	SADDLETREE RANCH	100	Normal wear & tear		1
4	SADDLEHORN DRIVE	SADDLETREE RANCH	100	Normal wear & tear		1
4	SADDLETREE LANE	SADDLETREE RANCH	100	Normal wear & tear		1
4	SAINT RICHIE LANE	BELTERRA	95	Normal wear & tear		+
4	SAND HILLS LANE	BELTERRA	100	Normal wear & tear		+
4	SANFORD LANE	BELTERRA	95			+
		BELTERRA		Normal wear & tear		+
4	SAWYER RANCH ROAD (CR164)		92.5	Normal wear & tear		4
4	SCARLET RIDGE	HERITAGE OAKS	100	Normal wear & tear		
4	SCENIC CIRCLE	HILL CREEK WEST	100	Normal wear & tear		
4	SCENIC OAKS DRIVE	GOLDENWOOD WEST	95	Normal wear & tear		
4	SCOTT STREET (CR186)		91.5	Normal wear & tear		
4	SENTINEL HILL DRIVE	HERITAGE OAKS	100	Normal wear & tear		
4	SERENITY COURT	BELTERRA	95	Normal wear & tear		
4	SHADYWOOD LANE	MEADOW OAKS	100	Normal wear & tear		
4	SHANTIVANA TRAIL	GOLDENWOOD	100	Normal wear & tear		1
4	SHELTON RANCH ROAD		83.5	Normal wear & tear		
4	SHEPHERDS CORRAL	WESTCAVE ESTATES	100	Normal wear & tear		+
4	SHOSHONI TRAIL	BIG COUNTRY	82.5	Normal wear & tear		+
· ·						+
4	SIGNAL HILL ROAD (CR354)	SIGNAL HILLS	100	Normal wear & tear		
4	SIGNAL HILL VIEW	SIGNAL HILLS	100	Normal wear & tear		4
4	SILVER CREEK ROAD (CR184)		100	Normal wear & tear		
4	SILVER SPUR DRIVE	SILVERADO	92.5	Normal wear & tear		
4	SIX PINES ROAD	SIX PINES	92.5	Normal wear & tear		
4	SPANISH OAK CIRCLE	BEAR CREEK ESTATES	95	Normal wear & tear		
4	SPANISH OAK LANE	SUNSET CANYON	100	Normal wear & tear		1
4	SPRING COVE	LONGVIEW	95	Normal wear & tear		
4	SPRING ROAD (CR141)		87.5	Normal wear & tear		1
4	SPRING VALLEY DRIVE	HILLS OF SPRINGLAKE	100	Normal wear & tear		1
4	SPRINGLAKE CIRCLE	SPRINGLAKE	100	Normal wear & tear		1
4	SPRINGLAKE DRIVE	SPRINGLAKE	81	Normal wear & tear		+
4	SPYGLASS COVE	BELTERRA	100	Normal wear & tear		+
4	STACEY ANN COVE	WALKING W RANCH	93	Normal wear & tear		+
						+
4	STAGELINE DRIVE	BLANCO RIVER CROSSING	96.5	Normal wear & tear		
4	STEAMBOAT CROSSING	SAWYER RANCH	100	Normal wear & tear		4
4	STIRRUP DRIVE	SADDLETREE RANCH	100	Normal wear & tear		
4	STRATTON COURT	BELTERRA	95	Normal wear & tear		
4	SULLIVAN RIDGE	DOUGLAS ESTATES	97.5	Normal wear & tear		
4	SUMMIT PASS	BIG COUNTRY	72	Normal wear & tear		
4	SUNDANCE RIDGE DRIVE	SUNSET CANYON	100	Normal wear & tear		
4	SUNDANCE TRAIL	SADDLETREE RANCH	100	Normal wear & tear		
4	SUNDOWN RIDGE	HERITAGE COUNTRY	90	Normal wear & tear		1
4	SUNNYWOOD LANE	VALLEY VIEW ESTATES	94	Normal wear & tear		1
4	SUNSET CANYON DRIVE NORTH	SUNSET CANYON	95	Normal wear & tear		†
4	SUNSET CANYON DRIVE NORTH SUNSET CANYON DRIVE SOUTH	SUNSET CANYON	98.5	Normal wear & tear		+
4	SWEETWOOD TRAIL	GOLDENWOOD	100	Normal wear & tear		+
4				 		+
	SYCAMORE CREEK DRIVE	SYCAMORE VALLEY	63.5	Normal wear & tear		+
4	SYCAMORE VALLEY ROAD	SYCAMORE VALLEY	86	Normal wear & tear		
4	TABAGO COURT	BELTERRA	100	Normal wear & tear		
4	TALL OAKS TRAIL	HERITAGE OAKS	97.5	Normal wear & tear		1
4	TAMARA TRAIL	RYANS WOODS	98	Normal wear & tear		
4	TAOS TRAIL	NORTHRIDGE	94	Normal wear & tear		
4	TED BURGER ROAD		90	Normal wear & tear		
4	TERRA SCENA TRAIL	WERTH	100	Normal wear & tear		1
4	TERRACE CANYON DRIVE	SUNSET CANYON	100	Normal wear & tear		1
4	TEXAS LONGHORN TRAIL	MADRONE RANCH	100	Normal wear & tear		†
	TEXAS TRAIL	HILLS OF TEXAS	100	Normal wear & tear		†
4					1	1

1 10 10 10 10 10 10 10				1			ı
Ministration Products (1997) Ministration (1997) Ministratio	4	THATCHERS COURT	SAWYER RANCH	100	Normal wear & tear		
H-MARIN MAN (ORDER) THE MEDICAND MATER CONTROL Married word in the many of the material word in the material	4	THOMASSEN RANCH ROAD	THOMASSEN RANCH	93.5	Normal wear & tear		
Month Mont	4	THOUSAND OAKS LOOP (CR380)	THOUSAND OAKS	87.5	Normal wear & tear		
Month Mont	4		THE HIGHLANDS EAST				
4 TRINFELL COME SANCE TURNED STORMEN 95 Normal sect a form	4			+			
## TOURIST COMPT SECURITY CONTINUES SECURITY CO	· ·		SUNSET CANYON				
4 GORGANIC SOND SONTIES SOND 90 Normal orang it flow							
## TORRINATORY BLACK ORNER (MOSSING) 95 Nermal years in tool							
4 COMMENDIA ON AND PROPERTY OF TRATES 100 Normal work & larger							
# TOTTICLE REALIZED LAWY	4						
FINAL PROPERTY OF THE PROPER	4	TORRINGTON DRIVE	BELTERRA	95	Normal wear & tear		
4 TRAIL_BRIVER SIS-COUNTRY 79 Normal ware 4 four	4	TORTUGA RACING LANE	WESTCAVE ESTATES	100	Normal wear & tear		
Mails 190 (BRITAGE COUNTRY) (NOT 195) Normal word is form Normal word in the	4	TOWERING OAKS DRIVE	OAKS AT GATLIN CREEK	100	Normal wear & tear		
Mails 190 (BRITAGE COUNTRY) (NOT 195) Normal word is form Normal word in the	4	TRAIL DRIVER	BIG COUNTRY	79	Normal wear & tear		
## TRAUTWORN ROOK (CR195) ## TREEDED WATERS TRAIL ## TREEDED WATERS TRAIL ## TREEDED WATERS TRAIL ## TREEDED WATERS TRAIL ## TREEDED WATERS TRAIL ## TREEDED WATERS TRAIL ## TREEDED WATERS TRAIN ## TREEDE WATERS TRAIN ## TREEDE WATERS TRAIN ## TREEDE WATERS TRAIN ## TREEDE WATERS TRAIN ## TREEDE WATERS TRAIN ## TREEDE WATERS TRAIN ## TREEDE WATERS TRAIN ## TREEDE WATERS TRAIN ## TREEDE WATERS TRAIN ## TREEDE WATERS TRAIN ## TREEDE WATERS TRAIN ## TREEDE WATERS TRAIN ## TREEDE WATERS TRAIN ## TREEDE WATERS TRAIN ## TREEDE WATERS TRAIN ## TREEDE WATERS TR	1						
PREBLED WATERS TRAIL			HERITAGE COUNTRY				
MINITY PILLS DRIVE			HOWARD BANCH				
MINITY PILLS (1994) MINITY PILLS (1994)	4	TREBBLED WATERS TRAIL	HOWARD RAINCH	100	Normal wear & tear	(Peider #4) 2 Ch2lessest seems willing her subjects (Peider	(Deidas #1) 7:
4 TWIN CREEK CRISCE	4				Normal wear & tear		
A	4	TWIDWELL DRIVE	SHADY VALLEY	95	Normal wear & tear		
4 UPLAND DRIVE SLASST CANYON 100 Normal wear & tour	4	TWIN CREEK CIRCLE	HILL CREEK WEST	100	Normal wear & tear		
4	4	TWIN CREEK ROAD	TWIN CREEK	78.5	Normal wear & tear		
VALE VIEW RIDGE DRIVE VALE VIEW STATES 94 Normal woor & tear	4						
4							
4 VALEY VIEW MEST DRIVE (CR382) VALEY VIEW WEST 90.5 Normal wear & tear							
4 WALLEY VIEW WIST DRIVE (CR383) WALLEY VIEW WIST 90.5 Normal wear & lear 4 VICTORIA COURT 85.TERRA 100 Normal wear & lear 4 VICTORIA COURT 85.TERRA 95 Normal wear & lear 4 VICTORIA COURT SILENT Normal wear & lear 4 VICEW RIDGE PRINCIPATI RANCH 71.5 Normal wear & lear 4 VICEW RIDGE PRINCIPATI RANCH 71.5 Normal wear & lear 4 VICEW RIDGE PRINCIPATI RANCH 71.5 Normal wear & lear 4 VICEW RIDGE PRINCIPATI RANCH 71.5 Normal wear & lear 4 VICEW RIDGE PRINCIPATI RANCH 71.5 Normal wear & lear 5 VICEW RIDGE PRINCIPATI RANCH 71.5 Normal wear & lear 6 VICEW RIDGE PRINCIPATI RANCH 71.5 Normal wear & lear 7 VICEW RIDGE PRINCIPATI RANCH 71.5 Normal wear & lear 8 VICEW RIDGE PRINCIPATI RANCH 71.5 Normal wear & lear 9 VICEW RIDGE PRINCIPATI RANCH 71.5 Normal wear & lear 10 Normal wear & lea							
4 VENICE COVE							
4 VICTORIA COURT 4 VISTORIA COURT 5 VISTORIA OAS LANE 5 VINSET CANYON 100 Normal wear & loar 4 VISTORIA COURT 4 VISTORIA COURT 5 VISTORIA COURT 5 VISTORIA COURT 6 VISTORIA COUR		` /					
4 VICTORIAN OAKS LANE SURSET CANYON 100 Normal wear & loar	4						
4 VIEW RIDGE	4	VICTORIA COURT	BELTERRA	95	Normal wear & tear		
4	4	VICTORIAN OAKS LANE	SUNSET CANYON	100	Normal wear & tear		
4	4	VIEW RIDGE	FRIENDSHIP RANCH	97.5	Normal wear & tear		
4	4	VINCAS SHADOW COURT	HOWARD RANCH	100	Normal wear & tear		
4 WATERS LOCK COURT CALITERRA 100 Normal word & lear	1						
A WATERS VIEW COURT CALITERRA 100 Normal wear & lear							
4 WELLINGTON DRIVE BELTERDA 100 Normal wear & lear							
WELLISTARGO TABIL SIG COUNTRY BILTERRA 100 Normal wear & tear							
MELLS FARGO TRAIL							
4 WELSTORECK DRIVE SUNSET CANYON 100 Normal wear & tear							
4 WEST CREKE DRIVE SUNSET CANYON 100 Normal wear & lear 4 WEST CAVE BODILEVARD WEST CAVE ESTATES 100 Normal wear & lear 4 WEST CAVE CORCE WEST CAVE ESTATES 100 Normal wear & lear 4 WEST CAVE COVE WEST CAVE ESTATES 100 Normal wear & lear 4 WEST CAVE COSSING WEST CAVE ESTATES 100 Normal wear & lear 4 WEST CAVE COOP WEST CAVE ESTATES 100 Normal wear & lear 4 WEST LAND RIDGE ROAD SUNSET CANYON 97.5 Normal wear & lear 4 WEST LAND RIDGE ROAD SUNSET CANYON 97.5 Normal wear & lear 4 WEST LAND RIDGE ROAD WEST CAVE LOST SET SET SET SET SET SET SET SET SET S	4	WELLS FARGO TRAIL	BIG COUNTRY		Normal wear & tear		
4 WESTCAVE BOULEVARD WESTCAVE ESTATES 100 Normal wear & tear 4 WESTCAVE CIRCLE WESTCAVE ESTATES 100 Normal wear & tear 4 WESTCAVE COYE WESTCAVE ESTATES 100 Normal wear & tear 4 WESTCAVE CROSSING WESTCAVE ESTATES 100 Normal wear & tear 4 WESTCAVE LOOP WESTCAVE ESTATES 100 Normal wear & tear 4 WESTLAND RIDGE ROAD SUNSET CANYON 97.5 Normal wear & tear 4 WESTLAND RIDGE ROAD SUNSET CANYON 97.5 Normal wear & tear 4 WESTLAVE STATES 100 Normal wear & tear 4 WESTLAVE STATES 100 Normal wear & tear 4 WESTLAVE STATES 100 Normal wear & tear 4 WESTLAVE STATES 100 Normal wear & tear 4 WESTLAVE STATES 100 Normal wear & tear 4 WESTLAVE STATES 100 Normal wear & tear 4 WESTLAVE STATES 100 Normal wear & tear	4	WELSHPOOL COURT	BELTERRA	100	Normal wear & tear		
4 WESTCAVE BOULEVARD WESTCAVE ESTATES 100 Normal wear & tear 4 WESTCAVE COVE WESTCAVE ESTATES 100 Normal wear & tear 4 WESTCAVE COVE WESTCAVE ESTATES 100 Normal wear & tear 4 WESTCAVE CROSSING WESTCAVE ESTATES 100 Normal wear & tear 4 WESTCAVE LOOP WESTCAVE ESTATES 100 Normal wear & tear 4 WESTLAND RIDGE ROAD SUNSET CANYON 97.5 Normal wear & tear 4 WESTLAND RIDGE ROAD SUNSET CANYON 97.5 Normal wear & tear 4 WESTLAVE RAIL GOLDENWOOD WEST 100 Normal wear & tear 4 WESTLAVE RAIL GOLDENWOOD WEST 100 Normal wear & tear 4 WESTLAVE SALVEY HAYS COUNTRY ACRES 100 Normal wear & tear 4 WHISPERING VALLEY HAYS COUNTRY ACRES 100 Normal wear & tear 4 WHITE ALI RIOSE ROAD 100 Normal wear & tear 4 WHITE ALI RIOSE ROAD 86 Normal wear & tear	4	WEST CREEK DRIVE	SUNSET CANYON	100	Normal wear & tear		
4 WESTCAVE CIRCLE WESTCAVE ESTATES 100 Normal wear & tear	4	WESTCAVE BOULEVARD		100			
4 WESTCAVE COVE	4						
4 WESTCAVE CROSSING WESTCAVE ESTATES 100 Normal wear & tear 4 WESTCAVE LOOP WESTCAVON 97.5 Normal wear & tear 4 WESTLAND RIDGE ROAD SUNSET CANYON 97.5 Normal wear & tear 4 WESTVIEW TRAIL GOLDENWOOD WEST 100 Normal wear & tear 4 WESTWARD LOOK WESTCAVE ESTATES 100 Normal wear & tear 4 WESTWARD LOOK WESTCAVE ESTATES 100 Normal wear & tear 4 WETWARD LANE BELTERA 95 Normal wear & tear 4 WHISPERING VALLEY HAYS COUNTRY ACRES 100 Normal wear & tear 4 WHITE ROKE COURT CALITERRA 95 Normal wear & tear 4 WHITE WASH WAY SAWER RANCH 97.5 Normal wear & tear 4 WHITETAIL RIDGE ROAD 86 Normal wear & tear 4 WHITETAIL RIDGE ROAD 86 Normal wear & tear 4 WILDWOOD CIRCLE (PCT. 4) GOLDENWOOD WEST 95 Normal wear & tear 4							
4 WESTCAVE LOOP WESTCAVE ESTATES 100 Normal wear & tear 4 WESTILAND RIDGE ROAD SUNSET CANYON 97.5 Normal wear & tear 4 WESTIVEW TRAIL GOLDENWOOD WEST 100 Normal wear & tear 4 WESTIVARD LOOK WESTICAVE ESTATES 100 Normal wear & tear 4 WETMORE LANE BELTERRA 95 Normal wear & tear 4 WHISPERING VALLEY HAYS COUNTRY ACRES 100 Normal wear & tear 4 WHITE ROCK COURT CALITERRA 100 Normal wear & tear 4 WHITE ROCK COURT CALITERRA 100 Normal wear & tear 4 WHITE ROCK COURT CALITERRA 100 Normal wear & tear 4 WHITETAIL RIDGE ROAD 86 Normal wear & tear 4 WHITETAIL RIDGE ROAD 86 Normal wear & tear 4 WHILDAY HOLLOW DRIVE (CRISO) LOMA VERDE 95 Normal wear & tear 4 WILDOAD HOLLOW DRIVE (CRISO) LOMA VERDE 96.5 Normal wear & tear				+			
4 WESTLAND RIDGE ROAD SUNSET CANYON 97.5 Normal wear & tear 4 WESTWIEW TRAIL GOLDENWOOD WEST 100 Normal wear & tear 4 WESTWARD LOOK WESTCARS 100 Normal wear & tear 4 WETMORE LANE BELTERRA 95 Normal wear & tear 4 WHISPERING VALLEY HAYS COUNTRY ACRES 100 Normal wear & tear 4 WHISPERING VALLEY HAYS COUNTRY ACRES 100 Normal wear & tear 4 WHISPERING VALLEY HAYS COUNTRY ACRES 100 Normal wear & tear 4 WHISPERING VALLEY HAYS COUNTRY ACRES 100 Normal wear & tear 4 WHISPERING VALLEY HAYS COUNTRY ACRES 100 Normal wear & tear 4 WHISPERING VALLEY HAYS COUNTRY CALLTERRA 100 Normal wear & tear 4 WHITETAL RIDGE ROAD SAWYER RANCH 97.5 Normal wear & tear 4 WHILTERLA RIDGE ROAD LOMA VERDE 96.5 Normal wear & tear 4 WILDOAT HOLLOW DRIVE (CR150)							
WESTVIEW TRAIL							
4 WESTWARD LOOK WESTCAVE ESTATES 100 Normal wear & tear 4 WETMORE LANE BELTERRA 95 Normal wear & tear 4 WHISPRING VALLEY HAYS COUNTRY ACRES 100 Normal wear & tear 4 WHITE ROCK COURT CALITERRA 100 Normal wear & tear 4 WHITE WASH WAY SAWYER RANCH 97.5 Normal wear & tear 4 WHITETAIL RIDGE ROAD 86 Normal wear & tear 4 WHITETAIL RUN GOLDENWOOD WEST 95 Normal wear & tear 4 WILDCAT HOLLOW DRIVE (CRISO) LOMA VERDE 96.5 Normal wear & tear 4 WILDWOOD CIRCLE (PCT. 4) GOLDENWOOD 100 Normal wear & tear 4 WILDWOOD HILLS LANE WILDWOOD HILLS 86 Normal wear & tear 4 WILLIAM COURT REUNION RANCH 100 Normal wear & tear 4 WINCHESTER DRIVE SADLETREE RANCH 100 Normal wear & tear 4 WINDY HILLS ROAD KOTHMANN 86 Normal wear & tear							
4 WETMORE LANE BELTERRA 95 Normal wear & tear 4 WHISPERING VALLEY HAYS COUNTRY ACRES 100 Normal wear & tear 4 WHITE ROCK COURT CALITERRA 100 Normal wear & tear 4 WHITE WASH WAY SAWYER RANCH 97.5 Normal wear & tear 4 WHITETAIL RUNGE ROAD 86 Normal wear & tear 4 WHILDCAT HOLLOW DRIVE (CR150) LOMA VERDE 95 Normal wear & tear 4 WILDWOOD CIRCLE (PCT. 4) GOLDENWOOD 100 Normal wear & tear 4 WILDWOOD HILLS LANE WILDWOOD HILLS 86 Normal wear & tear 4 WILLIAM COURT REUNION RANCH 100 Normal wear & tear 4 WINCHESTER DRIVE SADULETRE RANCH 100 Normal wear & tear 4 WINDY HILLS ROAD SUNSET CANYON 100 Normal wear & tear 4 WINDY HILLS ROAD KOTHMANN 86 Normal wear & tear 4 WINDY HILLS ROAD KOTHMANN 86 Normal wear & tear <td>4</td> <td></td> <td></td> <td></td> <td>Normal wear & tear</td> <td></td> <td></td>	4				Normal wear & tear		
4 WHISPERING VALLEY HAYS COUNTRY ACRES 100 Normal wear & tear 4 WHITE ROCK COURT CALITERRA 100 Normal wear & tear 4 WHITE WASH WAY SAWYER RANCH 97.5 Normal wear & tear 4 WHITETAIL RIDGE ROAD 86 Normal wear & tear 4 WHITETAIL RIDN GOLDENWOOD WEST 95 Normal wear & tear 4 WILDCAT HOLLOW DRIVE (CR150) LOMA VERDE 96.5 Normal wear & tear 4 WILDWOOD CIRCLE (PCT. 4) GOLDENWOOD 100 Normal wear & tear 4 WILDWOOD HILLS LANE WILDWOOD HILLS 86 Normal wear & tear 4 WILLIAM COURT REUNION RANCH 100 Normal wear & tear 4 WINCHESTER DRIVE SADBETREE RANCH 100 Normal wear & tear 4 WINDMILL ROAD SUNSET CANYON 100 Normal wear & tear 4 WINDMILLS ROAD KOTHMANN 86 Normal wear & tear 4 WOODLAND DRIVE WOODLAND STRAIL THE WOODLANDS 99	4	WESTWARD LOOK	WESTCAVE ESTATES	100	Normal wear & tear		
4 WHISPERING VALLEY HAYS COUNTRY ACRES 100 Normal wear & tear 4 WHITE ROCK COURT CALITERRA 100 Normal wear & tear 4 WHITE WASH WAY SAWYER RANCH 97.5 Normal wear & tear 4 WHITETAIL RIDGE ROAD 86 Normal wear & tear 4 WHITETAIL RUN GOLDENWOOD WEST 95 Normal wear & tear 4 WILDCAT HOLLOW DRIVE (CR150) LOMA VERDE 96.5 Normal wear & tear 4 WILDWOOD CIRCLE (PCT. 4) GOLDENWOOD 100 Normal wear & tear 4 WILDWOOD HILLS LANE WILDWOOD HILLS 86 Normal wear & tear 4 WILLIAM COURT REUNION RANCH 100 Normal wear & tear 4 WINCHESTER DRIVE SADBETREE RANCH 100 Normal wear & tear 4 WINDMILL ROAD SUNSET CANYON 100 Normal wear & tear 4 WINDY HILLS ROAD KOTHMANN 86 Normal wear & tear 4 WOODLAND DRIVE WOODLAND STRAIL THE WOODLANDS 99	4	WETMORE LANE	BELTERRA	95	Normal wear & tear		
4 WHITE ROCK COURT CALITERRA 100 Normal wear & tear 4 WHITE WASH WAY SAWYER RANCH 97.5 Normal wear & tear 4 WHITETAIL RIDGE ROAD 86 Normal wear & tear 4 WHITETAIL RUN GOLDENWOOD WEST 95 Normal wear & tear 4 WILDCAT HOLLOW DRIVE (CR150) LOMA VERDE 96.5 Normal wear & tear 4 WILDWOOD CIRCLE (PCT. 4) GOLDENWOOD 100 Normal wear & tear 4 WILDWOOD HILLS LANE WILDWOOD HILLS 86 Normal wear & tear 4 WILLIAM COURT REUNION RANCH 100 Normal wear & tear 4 WINCHESTER DRIVE SADDLETREE RANCH 100 Normal wear & tear 4 WINDWILL ROAD SUNSET CANYON 100 Normal wear & tear 4 WINDY HILLS ROAD KOTHMANN 86 Normal wear & tear 4 WOODLANDE STRAIL THE WOODLANDE STATES 95 Normal wear & tear 4 WOODLANDE STRAIL THE WOODLANDES 95 Normal wear & tear<	4	WHISPERING VALLEY	HAYS COUNTRY ACRES	100			
4 WHITE WASH WAY SAWYER RANCH 97.5 Normal wear & tear 4 WHITETAIL RIDGE ROAD 86 Normal wear & tear 4 WHITETAIL RUN GOLDENWOOD WEST 95 Normal wear & tear 4 WILDCAT HOLLOW DRIVE (CR150) LOMA VERDE 96.5 Normal wear & tear 4 WILDWOOD CIRCLE (PCT. 4) GOLDENWOOD 100 Normal wear & tear 4 WILDWOOD HILLS LANE WILDWOOD HILLS 86 Normal wear & tear 4 WILLIAM COURT REUNION RANCH 100 Normal wear & tear 4 WINCHESTER DRIVE SADDLETREE RANCH 100 Normal wear & tear 4 WINDMILL ROAD SUNSET CANYON 100 Normal wear & tear 4 WINDY HILLS ROAD KOTHMANN 86 Normal wear & tear 4 WOODLAND RIVE WOODLAND ESTATES 95 Normal wear & tear 4 WOODLANDS TRAIL THE WOODLANDS 99 Normal wear & tear 4 WREN HAVEN DRIVE Normal wear & tear Normal wear & tear <td></td> <td></td> <td></td> <td></td> <td></td> <td></td> <td></td>							
4 WHITETAIL RIDGE ROAD 86 Normal wear & tear 4 WHITETAIL RUN GOLDENWOOD WEST 95 Normal wear & tear 4 WILDCAT HOLLOW DRIVE (CR150) LOMA VERDE 96.5 Normal wear & tear 4 WILDWOOD CIRCLE (PCT. 4) GOLDENWOOD 100 Normal wear & tear 4 WILDWOOD HILLS LANE WILDWOOD HILLS 86 Normal wear & tear 4 WILLIAM COURT REUNION RANCH 100 Normal wear & tear 4 WINCHESTER DRIVE SADDLETREE RANCH 100 Normal wear & tear 4 WINDMILL ROAD SUNSET CANYON 100 Normal wear & tear 4 WINDY HILLS ROAD KOTHMANN 86 Normal wear & tear 4 WOOLAND DRIVE WOOLAND ESTATES 95 Normal wear & tear 4 WOOLANDS TRAIL THE WOODLANDS 99 Normal wear & tear 4 WREN HAVEN DRIVE Normal wear & tear Normal wear & tear							
4 WHITETAIL RUN GOLDENWOOD WEST 95 Normal wear & tear 4 WILDCAT HOLLOW DRIVE (CR150) LOMA VERDE 96.5 Normal wear & tear 4 WILDWOOD CIRCLE (PCT. 4) GOLDENWOOD 100 Normal wear & tear 4 WILDWOOD HILLS LANE WILDWOOD HILLS 86 Normal wear & tear 4 WILLIAM COURT REUNION RANCH 100 Normal wear & tear 4 WINCHESTER DRIVE SADDLETREE RANCH 100 Normal wear & tear 4 WINDMILL ROAD SUNSET CANYON 100 Normal wear & tear 4 WINDY HILLS ROAD KOTHMANN 86 Normal wear & tear 4 WOODLAND DRIVE WOODLAND ESTATES 95 Normal wear & tear 4 WOODLANDS TRAIL THE WOODLANDS 99 Normal wear & tear 4 WREN HAVEN DRIVE Normal wear & tear Normal wear & tear			S. W. P. E. W. WOLL				
4 WILDCAT HOLLOW DRIVE (CR150) LOMA VERDE 96.5 Normal wear & tear 4 WILDWOOD CIRCLE (PCT. 4) GOLDENWOOD 100 Normal wear & tear 4 WILDWOOD HILLS LANE WILDWOOD HILLS 86 Normal wear & tear 4 WILLIAM COURT REUNION RANCH 100 Normal wear & tear 4 WINCHESTER DRIVE SADDLETREE RANCH 100 Normal wear & tear 4 WINDMILL ROAD SUNSET CANYON 100 Normal wear & tear 4 WINDY HILLS ROAD KOTHMANN 86 Normal wear & tear 4 WOODLAND BRIVE WOODLAND ESTATES 95 Normal wear & tear 4 WOODLANDS TRAIL THE WOODLANDS 99 Normal wear & tear 4 WREN HAVEN DRIVE Normal wear & tear Normal wear & tear			COLDENIMOOD WEST				
4 WILDWOOD CIRCLE (PCT. 4) GOLDENWOOD 100 Normal wear & tear 4 WILDWOOD HILLS LANE WILDWOOD HILLS 86 Normal wear & tear 4 WILLIAM COURT REUNION RANCH 100 Normal wear & tear 4 WINCHESTER DRIVE SADDLETREE RANCH 100 Normal wear & tear 4 WINDMILL ROAD SUNSET CANYON 100 Normal wear & tear 4 WINDY HILLS ROAD KOTHMANN 86 Normal wear & tear 4 WOODLAND BRIVE WOODLAND ESTATES 95 Normal wear & tear 4 WOODLANDS TRAIL THE WOODLANDS 99 Normal wear & tear 4 WREN HAVEN DRIVE Normal wear & tear Normal wear & tear				+			
4 WILDWOOD HILLS LANE WILDWOOD HILLS 86 Normal wear & tear 4 WILLIAM COURT REUNION RANCH 100 Normal wear & tear 4 WINCHESTER DRIVE SADDLETREE RANCH 100 Normal wear & tear 4 WINDMILL ROAD SUNSET CANYON 100 Normal wear & tear 4 WINDY HILLS ROAD KOTHMANN 86 Normal wear & tear 4 WOODLAND DRIVE WOODLAND ESTATES 95 Normal wear & tear 4 WOODLANDS TRAIL THE WOODLANDS 99 Normal wear & tear 4 WREN HAVEN DRIVE THE WOODLANDS 95 Normal wear & tear							
4 WILLIAM COURT REUNION RANCH 100 Normal wear & tear 4 WINCHESTER DRIVE SADDLETREE RANCH 100 Normal wear & tear 4 WINDMILL ROAD SUNSET CANYON 100 Normal wear & tear 4 WINDY HILLS ROAD KOTHMANN 86 Normal wear & tear 4 WOODLAND DRIVE WOODLAND ESTATES 95 Normal wear & tear 4 WOODLANDS TRAIL THE WOODLANDS 99 Normal wear & tear 4 WREN HAVEN DRIVE 95 Normal wear & tear							
4 WINCHESTER DRIVE SADDLETREE RANCH 100 Normal wear & tear 4 WINDMILL ROAD SUNSET CANYON 100 Normal wear & tear 4 WINDY HILLS ROAD KOTHMANN 86 Normal wear & tear 4 WOODLAND DRIVE WOODLAND ESTATES 95 Normal wear & tear 4 WOODLANDS TRAIL THE WOODLANDS 99 Normal wear & tear 4 WREN HAVEN DRIVE 95 Normal wear & tear	4	WILDWOOD HILLS LANE	WILDWOOD HILLS	86	Normal wear & tear		
4 WINDMILL ROAD SUNSET CANYON 100 Normal wear & tear 4 WINDY HILLS ROAD KOTHMANN 86 Normal wear & tear 4 WOODLAND BRIVE WOODLAND ESTATES 95 Normal wear & tear 4 WOODLANDS TRAIL THE WOODLANDS 99 Normal wear & tear 4 WREN HAVEN DRIVE 95 Normal wear & tear	4	WILLIAM COURT	REUNION RANCH	100	Normal wear & tear		
4 WINDMILL ROAD SUNSET CANYON 100 Normal wear & tear 4 WINDY HILLS ROAD KOTHMANN 86 Normal wear & tear 4 WOODLAND BRIVE WOODLAND ESTATES 95 Normal wear & tear 4 WOODLANDS TRAIL THE WOODLANDS 99 Normal wear & tear 4 WREN HAVEN DRIVE 95 Normal wear & tear	4	WINCHESTER DRIVE	SADDLETREE RANCH	100	Normal wear & tear		
4 WINDY HILLS ROAD KOTHMANN 86 Normal wear & tear 4 WOODLAND DRIVE WOODLAND ESTATES 95 Normal wear & tear 4 WOODLANDS TRAIL THE WOODLANDS 99 Normal wear & tear 4 WREN HAVEN DRIVE 95 Normal wear & tear	4						
4 WOODLAND DRIVE WOODLAND ESTATES 95 Normal wear & tear 4 WOODLANDS TRAIL THE WOODLANDS 99 Normal wear & tear 4 WREN HAVEN DRIVE 95 Normal wear & tear							
4 WOODLANDS TRAIL THE WOODLANDS 99 Normal wear & tear 4 WREN HAVEN DRIVE 95 Normal wear & tear							
4 WREN HAVEN DRIVE 95 Normal wear & tear							
			THE WOODLANDS				
4 WYNNPAGE DRIVE CALITERRA 100 Normal wear & tear							
	4	WYNNPAGE DRIVE	CALITÉRRA	100	Normal wear & tear		

(2)

FY 2021 TOTAL ESTIMATED ROAD EXPENSES

AMOUNT

\$1,299,700.80
\$2,109,746.88
\$1,215,069.12
\$1,420,603.20

\$6,045,120.00

(3)

TRAFFIC CONTROL DEVICES DEFACED OR TORN DOWN.

Precinct 1	No traffic control devices defaced or torn down.
Precinct 2	No traffic control devices defaced or torn down.
Precinct 3	No traffic control devices defaced or torn down.
Precinct 4	No traffic control devices defaced or torn down.

(4)

NEW ROADS TO BE OPENED

Precinct 1	No new roads to accept in 2020.					
Precinct 2	Sunfield 2:8, Shadow Creek 9:2, Sunfiel	ld 2:11, Stonefield Sec. 12, Shadow Creek 8:2, Rutherford West Sec. 4, Windy Hill 11AC				
Precinct 3	La Cima Ph.1					
Precinct 4	Caliterra 2:8, Estates of Sawyer Ranch (Burba Ranch), Parten Ranch Ph.1, Reunion Ranch 3:2, Reunion Ranch 3:5, Belterra Village Ph.1					

(5)

BRIDGES, CULVERTS & OTHER IMPROVEMENTS NECESSARY FOR GOOD CONDITION

Precinct 1	All bridges, culverts & other improvements that are not listed on the FY 2021 Transportation Dept. Capital Improvement Projects List are in good condition.
Precinct 2	All bridges, culverts & other improvements that are not listed on the FY 2021 Transportation Dept. Capital Improvement Projects List are in good condition.
Precinct 3	All bridges, culverts & other improvements that are not listed on the FY 2021 Transportation Dept. Capital Improvement Projects List are in good condition.
Precinct 4	All bridges, culverts & other improvements that are not listed on the FY 2021 Transportation Dept. Capital Improvement Projects List are in good condition.

Hays County Commissioners Court Tuesdays at 9:00 AM

Request forms are due in Microsoft Word Format via email by 2:00 p.m. on Wednesday.

AGENDA ITEM

Budget Amendment:

Decrease Contract Services .5448

Increase Misc. Equipment_Ops .5719_400

Authorize the Historical Commission to purhcase outdoor furniture for the Kyle Depot utilizing donated funds and amend the budget accordingly

amend the budget accordingly.					
ITEM TYPE	ME	ETING DATE		AMOUN'	T REQUIRED
CONSENT	Ju	ne 30, 2020		\$3,019	
LINE ITEM NUMBER			J L		
141-676-00.5719_400					
	AUD	ITOR USE ONLY			
AUDITOR COMMENTS:					
PURCHASING GUIDELINES FOLLOWED:	YES	AUDITOR REV	/IEW:	MARISOL VIL	LARREAL-ALONZO
REQUESTED BY			S	PONSOR	CO-SPONSOR
Kate Johnson				JONES	N/A
SUMMARY					
The Historical Commission Director would to have outside seating options. Funds h required.					
Attachment: T.F. Harper & Associates Quote #06082020-103-tfh Buy Board Contract #592-19)				



BUYBOARD QUOTE

103 Red Bird Lane Austin, Texas 78745-3122

 TO:
 Hays County
 BUYBOARD CONTRACT# 592-19
 QUOTE #:
 06082020-103-tfh

 Attn:
 Chris Deichmann
 DATE:
 June 8, 2020

Attn: Chris Deichmann Address: San Marcos, Texas

Install Site: 712 S Stagecoach Trail, San Marcos

Phone: 512-393-7659 Outdoor Furniture

Email: <u>chris.deichmann@co.hays.tx.us</u>

QTY	DESCRIPTION OF EQUIPMENT	UNIT COST	TOTAL COST
	Belson Outdoors:		
I	PB6-Hex- Hex Picnic Table, Recycled Plastic, Resinwood w/Black Frame		\$ 918.7
I	CBTR-20HY-BK 24 Gallon Trash- Hinge Top Receptacle		\$ 501.2
I	WBS-48-R - Woodland Bench, 48" L- Recycled Plastic- Surface Mount - Black Powder Coated Frame		\$ 892.50
	Less Buyboard Discount		\$ (191.60
I	Freight on Belson Equipment		\$ 897.89
	Option: Install		
I	Installation on Belson Equipment Add: \$1,000.60		
		Sales Tax	Exempt
		TOTAL	\$ 3,018.79

QUOTE IS VALID FOR 45 DAYS FROM DATE OF QUOTE OR FROM DATE OF REVISION PRICING IS BASED ON FULL ACCESS TO INSTALL AREA BY TRUCK / BOBCAT.

NOT INCLUDED: Permits, Bonds/Fees (if required), Site Work in Excess of Normal Installation (example: site prep - excavation/infill, concrete slab, french drains, excess rock removal, landscaping).

Any installation charges quoted are based upon a soil work site (not rocky) that is freely accessible by truck, no fencing, tree/landscaping or utility obstacles, etc.), and level (+/- 1-2% max slope). Any site work not expressly described is excluded. All underground utilities must be located and clearly marked before any work can begin. Installation of all products (equipment, borders, ground cover, amenities) are as quoted and approved by acceptance of quote/drawings. The installer is not responsible for any damages or re-work resulting from after-hours events or activities during the work in progress period. The customer is responsible for maintaining the integrity of completed installation work until components have seated and/or cured (concrete footings, etc.).

Payment Terms: Balance due upon completion of work and receipt of invoice.

Estimated Delivery & Installation: 12-14 weeks after receipt of signed quote and color selections.

Accepted by:	
Date:	P.O. # (if applicable):

Thank you for giving us the opportunity to quote this equipment.

Shawn Cooper

^{*} SALES TAX EXEMPTION CERTIFICATE MUST BE RECEIVED TO AVOID SALES TAX CHARGES AT FINAL INVOICE





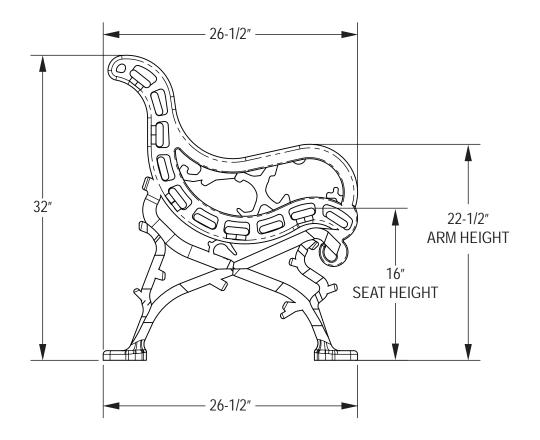


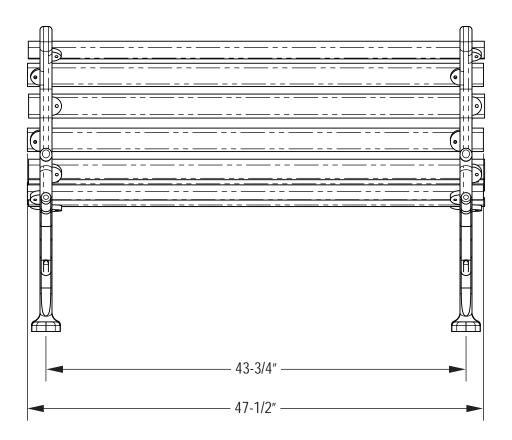


Model # WBS-48-R

Dimension Sheet

RECYCLED PLASTIC PARK BENCHES





Hays County Commissioners Court Tuesdays at 9:00 AM

Request forms are due in Microsoft Word Format via email by 2:00 p.m. on Wednesday.

AGENDA ITEM

Authorize the Justice of the Peace Pct. 4 Office to purchase one replacement Dell Latitude 5400 Laptop valued at \$1,050.16 utilizing the Justice Court Technology Fund and amend the budget accordingly.

ITEM TYPE	MEETING DATE	AMOUNT	REQUIRED
CONSENT	June 30, 2020	\$1	,051
LINE ITEM NUMBER			
112-629-00.5712_400			
	AUDITOR USE ONLY		
AUDITOR COMMENTS:			
PURCHASING GUIDELINES FOLLOWED:	YES AUDITOR REV	IEW: MARISOL VILL	ARREAL-ALONZO
REQUESTED BY		SPONSOR	CO-SPONSOR
Judge John Burns		SMITH	N/A
SUMMARY		_	
The JP4 Office is requesting approval to purchase. No General Funds are required.			
Budget Amendment:			

Decrease Data Supplies: 112-629-00.5202 Increase Computer_Ops: 112-629-00.5712_400

Attachment: Dell Quote No. 3000063279271.1

DIR-TSO-3763

Contract #C000000006841



A quote for your consideration.

Based on your business needs, we put the following quote together to help with your purchase decision. Below is a detailed summary of the quote we've created to help you with your purchase decision.

To proceed with this quote, you may respond to this email, order online through your **Premier page**, or, if you do not have Premier, use this **Quote to Order**.

Quote No. 3000063279271.1 Sales Rep Chris Minchew Total \$1,050.16 Phone (800) 456-3355, 5138843 Customer # 9657350 Email Chris_Minchew@Dell.com Quoted On Jun. 16, 2020 Billing To **ACCOUNTS PAYABLE** Expires by Jul. 16, 2020 HAYS COUNTY - AUDITORS 17318888 712 S STAGECOACH TRL STE Deal ID SAN MARCOS, TX 78666-6247

Message from your Sales Rep

Please contact your Dell sales representative if you have any questions or when you're ready to place an order. Thank you for shopping with Dell!

Regards, Chris Minchew

Shipping Group

Shipping To

MARVA PEARCE
HAYS COUNTY - AUDITORS
712 S STAGECOACH TRL STE 1206
INFORMATIONTECH
SAN MARCOS, TX 78666-6250
(512) 393-2273

Shipping Method

Standard Delivery

Product	Unit Price	Qty	Subtotal
Dell Adapter - USB-C to HDMI/VGA/Ethernet/USB 3.0	\$48.00	1	\$48.00
Dell Latitude 5400	\$963.47	1	\$963.47
Targus Drifter Slipcase - Laptop carrying case - 15.6-inch - gray, black	\$38.69	1	\$38.69

 Subtotal:
 \$1,050.16

 Shipping:
 \$0.00

 Non-Taxable Amount:
 \$1,050.16

 Taxable Amount:
 \$0.00

 Estimated Tax:
 \$0.00

 Total:
 \$1,050.16

Special lease pricing may be available for qualified customers. Please contact your DFS Sales Representative for details.

Shipping Group Details

Shipping To

Shipping Method

MARVA PEARCE HAYS COUNTY - AUDITORS 712 S STAGECOACH TRL STE 1206 INFORMATIONTECH SAN MARCOS, TX 78666-6250 (512) 393-2273 Standard Delivery

Dell Adapter - USB-C to HDMI/VGA/Ethernet/USB 3.0 Estimated delivery if purchased today: Jun. 23, 2020		\$48.00	Qty 1	Subtotal \$48.00
Contract # C00000006841 Customer Agreement # DIR-TSO-3763				
Description	SKU	Unit Price	Qty	Subtotal
Dell Adapter - USB-C to HDMI/VGA/Ethernet/USB 3.0	470-ABQN	-	1	-
Dell Latitude 5400 Estimated delivery if purchased today: Jul. 14, 2020 Contract # C000000006841 Customer Agreement # DIR-TSO-3763		\$963.47	Qty 1	Subtotal \$963.47
Description	SKU	Unit Price	Qty	Subtotal
Latitude 5400 BTX Base	210-ARXJ	-	1	-
I5-8365U Processor	379-BDLC	-	1	-
Win 10 Pro 64 English, French, Spanish	619-AHKN	-	1	-
No AutoPilot	340-CKSZ	-	1	-
Microsoft(R) Office 30 Days Trial	658-BCSB	-	1	-
Intel Core i5-8365U Processor with Integrated Intel UHD 620 Graphics	338-BRMF	-	1	-
Intel vPro Technology Enabled	631-ACBI	-	1	-
8GB, 1x8GB, DDR4 Non-ECC	370-AECX	-	1	-
M.2 256GB PCIe NVMe Class 35 Solid State Drive	400-BDXG	-	1	-
14" HD (1366 x 768) Anti-Glare Non-Touch, Camera & Mic, WLAN/WWAN Capable, Privacy Shutter	391-BEIO	-	1	-
Dual Pointing, Contacted SmartCard Reader, Displayport over Type-C	346-BFJQ	-	1	-
Dual Pointing US English Backlit Keyboard	583-BFKP	-	1	-
Driver for Intel® Dual Band Wireless AC 9560 (802.11ac) 2x2 + Bluetooth 5.0	555-BEUN	-	1	-
Intel Dual Band Wireless AC 9560 (802.11ac) 2x2, Bluetooth 5.0	555-BEDV	-	1	-
No Mobile Broadband Card	556-BBCD	-	1	-
4 Cell 68Whr ExpressCharge™ Capable Battery	451-BCIP	-	1	-
65W AC Adapter, 7.4mm Barrel	492-BBXF	-	1	-
No Anti-Virus Software	650-AAAM	-	1	-
OS-Windows Media Not Included	620-AALW	-	1	-
E5 US Power Cord	450-AAEJ	-	1	-
Latitude 5400 Quick Start Guide	340-CLYF	-	1	-

			Total:	\$1,050.16
	_	5	Subtotal: Shipping: ated Tax:	\$1,050.16 \$0.00 \$0.00
Targus Drifter Slipcase - Laptop carrying case - 15.6-inch - gray, black	A8685380	-	1	-
Description Targus Drifter Slipeces Lepton corpuing cope 15.6 inch grow block	SKU	Unit Price	Qty	Subtotal
black Estimated delivery if purchased today: Jun. 29, 2020 Contract # C00000006841 Customer Agreement # DIR-TSO-3763				
Targus Drifter Slipcase - Laptop carrying case - 15.6-inc	ch - gray,	\$38.69	1	\$38.69
. 1995pps. a. Hoke Saonisoo Say Ghollo, 2 Four Externation	007 000 1		Qty	Subtotal
ProSupport: Next Business Day Onsite, 1 Teal ProSupport: Next Business Day Onsite, 2 Year Extended	997-8354	-	1	-
ProSupport: Next Business Day Onsite, 1 Year	997-8349	-	1	_
Dell Limited Hardware Warranty ProSupport: 7x24 Technical Support, 3 Years	997-8317 997-8344	-	1	-
//support.dell.com/ProSupport	989-3449	-	1	-
Dell Limited Hardware Warranty Extended Year(s) Thank you choosing Dell ProSupport. For tech support, visit	975-3461	-	1	-
Latitude 5400 bottom door	321-BEKW	-	1	-
No Removable CD/DVD Drive	429-AATO	-	1	-
EAN label	389-BKKL	-	1	-
BTS/BTP Smart Selection Shipment (VS)	800-BBQH	-	1	-
ENERGY STAR Qualified	387-BBNO	-	1	-
No Resource DVD / USB	430-XXYG	-	1	-
No Mouse	570-AADK	-	1	-
No Option Included	340-ACQQ	-	1	-
8th Gen Intel Core i5 vPro processor label	389-CGJO	-	1	-
Smart Select MIN SHIP (DAO/BCC)	340-CMDY	-	1	-
Direct Ship Info	340-AAPP	-	1	-
Dell Latitude 5400 SRV	658-BEGG	-	1	-
Dell Power Manager	658-BDVK	-	1	-
Dell Developed Recovery Environment	658-BCUV	-	1	-
Waves Maxx Audio	658-BBRB	-	1	-
Dell Client System Update (Updates latest Dell Recommended BIOS, Drivers, Firmware and Apps)	658-BBMR	-	1	-
Dell(TM) Digital Delivery Cirrus Client	640-BBLW	-	1	-
SupportAssist	525-BBCL	-	1	-
Regulatory Label, FCC	389-DPGZ	-	1	-
Fixed Hardware Configuration	998-DNGJ	-	1	-
Safety/Environment and Regulatory Guide (English/French Multi- language)	340-AGIK	-	1	-
US Order	332-1286	-	1	-

Important Notes

Terms of Sale

This Quote will, if Customer issues a purchase order for the quoted items that is accepted by Supplier, constitute a contract between the entity issuing this Quote ("Supplier") and the entity to whom this Quote was issued ("Customer"). Unless otherwise stated herein, pricing is valid for thirty days from the date of this Quote. All product, pricing and other information is based on the latest information available and is subject to change. Supplier reserves the right to cancel this Quote and Customer purchase orders arising from pricing errors. Taxes and/or freight charges listed on this Quote are only estimates. The final amounts shall be stated on the relevant invoice. Additional freight charges will be applied if Customer requests expedited shipping. Please indicate any tax exemption status on your purchase order and send your tax exemption certificate to Tax Department@dell.com or ARSalesTax@emc.com, as applicable.

Governing Terms: This Quote is subject to: (a) a separate written agreement between Customer or Customer's affiliate and Supplier or a Supplier's affiliate to the extent that it expressly applies to the products and/or services in this Quote or, to the extent there is no such agreement, to the applicable set of Dell's Terms of Sale (available at www.dell.com/terms or www.dell.com/oemterms), or for cloud/as-a-Service offerings, the applicable cloud terms of service (identified on the Offer Specific Terms referenced below); and (b) the terms referenced herein (collectively, the "Governing Terms"). Different Governing Terms may apply to different products and services on this Quote. The Governing Terms apply to the exclusion of all terms and conditions incorporated in or referred to in any documentation submitted by Customer to Supplier.

Supplier Software Licenses and Services Descriptions: Customer's use of any Supplier software is subject to the license terms accompanying the software, or in the absence of accompanying terms, the applicable terms posted on www.Dell.com/eula. Descriptions and terms for Supplier-branded standard services are stated at www.dell.com/servicecontracts/global or for certain infrastructure products at www.dellemc.com/en-us/customer-services/product-warranty-and-service-descriptions.htm

Offer-Specific, Third Party and Program Specific Terms: Customer's use of third-party software is subject to the license terms that accompany the software. Certain Supplier-branded and third-party products and services listed on this Quote are subject to additional, specific terms stated on www.dell.com/offeringspecificterms ("Offer Specific Terms").

In case of Resale only: Should Customer procure any products or services for resale, whether on standalone basis or as part of a solution, Customer shall include the applicable software license terms, services terms, and/or offer-specific terms in a written agreement with the end-user and provide written evidence of doing so upon receipt of request from Supplier.

In case of Financing only: If Customer intends to enter into a financing arrangement ("Financing Agreement") for the products and/or services on this Quote with Dell Financial Services LLC or other funding source pre-approved by Supplier ("FS"), Customer may issue its purchase order to Supplier or to FS. If issued to FS, Supplier will fulfill and invoice FS upon confirmation that: (a) FS intends to enter into a Financing Agreement with Customer for this order; and (b) FS agrees to procure these items from Supplier. Notwithstanding the Financing Agreement, Customer's use (and Customer's resale of and the end-user's use) of these items in the order is subject to the applicable governing agreement between Customer and Supplier, except that title shall transfer from Supplier to FS instead of to Customer. If FS notifies Supplier after shipment that Customer is no longer pursuing a Financing Agreement for these items, or if Customer fails to enter into such Financing Agreement within 120 days after shipment by Supplier, Customer shall promptly pay the Supplier invoice amounts directly to Supplier.

Customer represents that this transaction does not involve: (a) use of U.S. Government funds; (b) use by or resale to the U.S. Government; or (c) maintenance and support of the product(s) listed in this document within classified spaces. Customer further represents that this transaction does not require Supplier's compliance with any statute, regulation or information technology standard applicable to a U.S. Government procurement.

For certain products shipped to end users in California, a State Environmental Fee will be applied to Customer's invoice. Supplier encourages customers to dispose of electronic equipment properly.

Electronically linked terms and descriptions are available in hard copy upon request.

^Dell Business Credit (DBC):

OFFER VARIES BY CREDITWORTHINESS AS DETERMINED BY LENDER. Offered by WebBank to Small and Medium Business customers with approved credit. Taxes, shipping and other charges are extra and vary. Minimum monthly payments are the greater of \$15 or 3% of account balance. Dell Business Credit is not offered to government or public entities, or business entities located and organized outside of the United States.

Hays County Commissioners Court

Tuesdays at 9:00 AM

Request forms are due in Microsoft Word Format via email by 2:00 p.m. on Wednesday.

AGENDA ITEM

Authorize the Justice of the Peace Pct. 1-1 Office to purchase two replacement Dell Latitude 5400 Laptops valued at \$2,100.32 utilizing the Justice Court Technology Fund and amend the budget accordingly.

ITEM TYPE	ME	ETING DATE		AMOU	NT REQUIRED
CONSENT	Ju	ne 30, 2020		\$2,101	
LINE ITEM NUMBER 112-625-00.5712_400					
AUDITOR COMMENTS:	AUD	ITOR USE ONLY			
PURCHASING GUIDELINES FOLLOWED:	YES	AUDITOR RE	VIEW:	MARISOL VI	LLARREAL-ALONZO
REQUESTED BY			S	PONSOR	CO-SPONSOR
Judge Joanne Prad	lo		IN	IGALSBE	N/A
SUMMARY					
The JP1-1 Office is requesting approval t					

The JP1-1 Office is requesting approval to purchase two replacement laptops for the Justice of the Peace and the Justice Court Administrator. The current laptops are no longer under warranty or repairable. Funds are available in the JP Technology Fund for this purchase. No General Funds are required.

Budget Amendment:

Decrease Data Supplies: 112-626-00.5202 Increase Computer_Ops: 112-626-00.5712_400

Attachment: Dell Quote No. 3000063925230.1

DIR-TSO-3763

Contract #C000000006841



A quote for your consideration.

Based on your business needs, we put the following quote together to help with your purchase decision. Below is a detailed summary of the quote we've created to help you with your purchase decision.

To proceed with this quote, you may respond to this email, order online through your **Premier page**, or, if you do not have Premier, use this **Quote to Order**.

Quote No. 3000063925230.1 Sales Rep Chris Minchew Total \$2,100.32 Phone (800) 456-3355, 5138843 Customer # 9657350 Email Chris_Minchew@Dell.com Quoted On Jun. 26, 2020 Billing To **ACCOUNTS PAYABLE** Expires by Jul. 26, 2020 HAYS COUNTY - AUDITORS 17318888 712 S STAGECOACH TRL STE Deal ID SAN MARCOS, TX 78666-6247

Message from your Sales Rep

Please contact your Dell sales representative if you have any questions or when you're ready to place an order. Thank you for shopping with Dell!

Regards, Chris Minchew

Shipping Group

Shipping To

MARVA PEARCE
HAYS COUNTY - AUDITORS
712 S STAGECOACH TRL STE 1206
INFORMATIONTECH
SAN MARCOS, TX 78666-6250
(512) 393-2273

Shipping Method

Standard Delivery

Product	Unit Price	Qty	Subtotal
Dell Adapter - USB-C to HDMI/VGA/Ethernet/USB 3.0	\$48.00	2	\$96.00
Dell Latitude 5400	\$963.47	2	\$1,926.94
Targus Drifter Slipcase - Laptop carrying case - 15.6-inch - gray, black	\$38.69	2	\$77.38

 Subtotal:
 \$2,100.32

 Shipping:
 \$0.00

 Non-Taxable Amount:
 \$2,100.32

 Taxable Amount:
 \$0.00

 Estimated Tax:
 \$0.00

Total: \$2,100.32

Special lease pricing may be available for qualified customers. Please contact your DFS Sales Representative for details.

Shipping Group Details

Shipping To

Shipping Method

MARVA PEARCE HAYS COUNTY - AUDITORS 712 S STAGECOACH TRL STE 1206 INFORMATIONTECH SAN MARCOS, TX 78666-6250 (512) 393-2273 Standard Delivery

			Qty	Subtotal
Dell Adapter - USB-C to HDMI/VGA/Ethernet/USB 3.0 Estimated delivery if purchased today: Jul. 06, 2020 Contract # C00000006841 Customer Agreement # DIR-TSO-3763		\$48.00	2	\$96.00
Description	SKU	Unit Price	Qty	Subtotal
Dell Adapter - USB-C to HDMI/VGA/Ethernet/USB 3.0	470-ABQN	-	2	-
			Qty	Subtotal
Dell Latitude 5400 Estimated delivery if purchased today: Jul. 24, 2020 Contract # C00000006841 Customer Agreement # DIR-TSO-3763		\$963.47	2	\$1,926.94
Description	SKU	Unit Price	Qty	Subtotal
Latitude 5400 BTX Base	210-ARXJ	-	2	-
I5-8365U Processor	379-BDLC	-	2	-
Win 10 Pro 64 English, French, Spanish	619-AHKN	-	2	-
No AutoPilot	340-CKSZ	-	2	-
Microsoft(R) Office 30 Days Trial	658-BCSB	-	2	-
Intel Core i5-8365U Processor with Integrated Intel UHD 620 Graphics	338-BRMF	-	2	-
Intel vPro Technology Enabled	631-ACBI	-	2	-
8GB, 1x8GB, DDR4 Non-ECC	370-AECX	-	2	-
M.2 256GB PCIe NVMe Class 35 Solid State Drive	400-BDXG	-	2	-
14" HD (1366 x 768) Anti-Glare Non-Touch, Camera & Mic, WLAN/WWAN Capable, Privacy Shutter	391-BEIO	-	2	-
Dual Pointing, Contacted SmartCard Reader, Displayport over Type-C	346-BFJQ	-	2	-
Dual Pointing US English Backlit Keyboard	583-BFKP	-	2	-
Driver for Intel® Dual Band Wireless AC 9560 (802.11ac) 2x2 + Bluetooth 5.0	555-BEUN	-	2	-
Intel Dual Band Wireless AC 9560 (802.11ac) 2x2, Bluetooth 5.0	555-BEDV	-	2	-
No Mobile Broadband Card	556-BBCD	-	2	-
4 Cell 68Whr ExpressCharge™ Capable Battery	451-BCIP	-	2	-
65W AC Adapter, 7.4mm Barrel	492-BBXF	-	2	-
No Anti-Virus Software	650-AAAM	-	2	-
OS-Windows Media Not Included	620-AALW	-	2	-
E5 US Power Cord	450-AAEJ	-	2	-
Latitude 5400 Quick Start Guide	340-CLYF	-	2	-

			Total:	\$2,100.32
	_	•	Subtotal: Shipping: ated Tax:	\$2,100.32 \$0.00 \$0.00
Targus Drifter Slipcase - Laptop carrying case - 15.6-inch - gray, black	A8685380	-	2	
Description Targus Prifter Slipease Lanton carrying case 15.6 inch. gray black	SKU	Unit Price	Qty	Subtotal
Estimated delivery if purchased today: Jul. 10, 2020 Contract # C000000006841 Customer Agreement # DIR-TSO-3763				
Targus Drifter Slipcase - Laptop carrying case - 15.6-in black	ch - gray,	\$38.69	2	\$77.38
			Qty	Subtotal
ProSupport: Next Business Day Onsite, 2 Year Extended	997-8354	-	2	-
ProSupport: Next Business Day Onsite, 1 Year	997-8349	-	2	-
ProSupport: 7x24 Technical Support, 3 Years	997-8344	-	2	-
Dell Limited Hardware Warranty	997-8317	-	2	-
Thank you choosing Dell ProSupport. For tech support, visit //support.dell.com/ProSupport	989-3449	-	2	-
Dell Limited Hardware Warranty Extended Year(s)	975-3461	-	2	-
Latitude 5400 bottom door	321-BEKW	-	2	-
No Removable CD/DVD Drive	429-AATO	-	2	-
EAN label	389-BKKL	-	2	-
BTS/BTP Smart Selection Shipment (VS)	800-BBQH	-	2	-
ENERGY STAR Qualified	387-BBNO	-	2	-
No Resource DVD / USB	430-XXYG	-	2	-
No Mouse	570-AADK	-	2	-
No Option Included	340-ACQQ	-	2	-
8th Gen Intel Core i5 vPro processor label	389-CGJO	-	2	-
Smart Select MIN SHIP (DAO/BCC)	340-CMDY	-	2	-
Direct Ship Info	340-AAPP	-	2	-
Dell Latitude 5400 SRV	658-BEGG	-	2	-
Dell Power Manager	658-BDVK	-	2	-
Dell Developed Recovery Environment	658-BCUV	_	2	_
Waves Maxx Audio	658-BBRB	-	2	-
Dell Client System Update (Updates latest Dell Recommended BIOS, Drivers, Firmware and Apps)	658-BBMR	-	2	-
Dell(TM) Digital Delivery Cirrus Client	640-BBLW	-	2	-
SupportAssist	525-BBCL	-	2	-
Regulatory Label, FCC	389-DPGZ	-	2	-
Fixed Hardware Configuration	998-DNGJ	-	2	-
SERI Guide (ENG/FR/Multi)	340-AGIK	-	2	-
US Order	332-1286	-	2	-

Important Notes

Terms of Sale

This Quote will, if Customer issues a purchase order for the quoted items that is accepted by Supplier, constitute a contract between the entity issuing this Quote ("Supplier") and the entity to whom this Quote was issued ("Customer"). Unless otherwise stated herein, pricing is valid for thirty days from the date of this Quote. All product, pricing and other information is based on the latest information available and is subject to change. Supplier reserves the right to cancel this Quote and Customer purchase orders arising from pricing errors. Taxes and/or freight charges listed on this Quote are only estimates. The final amounts shall be stated on the relevant invoice. Additional freight charges will be applied if Customer requests expedited shipping. Please indicate any tax exemption status on your purchase order and send your tax exemption certificate to Tax Department@dell.com or ARSalesTax@emc.com, as applicable.

Governing Terms: This Quote is subject to: (a) a separate written agreement between Customer or Customer's affiliate and Supplier or a Supplier's affiliate to the extent that it expressly applies to the products and/or services in this Quote or, to the extent there is no such agreement, to the applicable set of Dell's Terms of Sale (available at www.dell.com/terms or www.dell.com/oemterms), or for cloud/as-a-Service offerings, the applicable cloud terms of service (identified on the Offer Specific Terms referenced below); and (b) the terms referenced herein (collectively, the "Governing Terms"). Different Governing Terms may apply to different products and services on this Quote. The Governing Terms apply to the exclusion of all terms and conditions incorporated in or referred to in any documentation submitted by Customer to Supplier.

Supplier Software Licenses and Services Descriptions: Customer's use of any Supplier software is subject to the license terms accompanying the software, or in the absence of accompanying terms, the applicable terms posted on www.Dell.com/eula. Descriptions and terms for Supplier-branded standard services are stated at www.dell.com/servicecontracts/global or for certain infrastructure products at www.dellemc.com/en-us/customer-services/product-warranty-and-service-descriptions.htm

Offer-Specific, Third Party and Program Specific Terms: Customer's use of third-party software is subject to the license terms that accompany the software. Certain Supplier-branded and third-party products and services listed on this Quote are subject to additional, specific terms stated on www.dell.com/offeringspecificterms ("Offer Specific Terms").

In case of Resale only: Should Customer procure any products or services for resale, whether on standalone basis or as part of a solution, Customer shall include the applicable software license terms, services terms, and/or offer-specific terms in a written agreement with the end-user and provide written evidence of doing so upon receipt of request from Supplier.

In case of Financing only: If Customer intends to enter into a financing arrangement ("Financing Agreement") for the products and/or services on this Quote with Dell Financial Services LLC or other funding source pre-approved by Supplier ("FS"), Customer may issue its purchase order to Supplier or to FS. If issued to FS, Supplier will fulfill and invoice FS upon confirmation that: (a) FS intends to enter into a Financing Agreement with Customer for this order; and (b) FS agrees to procure these items from Supplier. Notwithstanding the Financing Agreement, Customer's use (and Customer's resale of and the end-user's use) of these items in the order is subject to the applicable governing agreement between Customer and Supplier, except that title shall transfer from Supplier to FS instead of to Customer. If FS notifies Supplier after shipment that Customer is no longer pursuing a Financing Agreement for these items, or if Customer fails to enter into such Financing Agreement within 120 days after shipment by Supplier, Customer shall promptly pay the Supplier invoice amounts directly to Supplier.

Customer represents that this transaction does not involve: (a) use of U.S. Government funds; (b) use by or resale to the U.S. Government; or (c) maintenance and support of the product(s) listed in this document within classified spaces. Customer further represents that this transaction does not require Supplier's compliance with any statute, regulation or information technology standard applicable to a U.S. Government procurement.

For certain products shipped to end users in California, a State Environmental Fee will be applied to Customer's invoice. Supplier encourages customers to dispose of electronic equipment properly.

Electronically linked terms and descriptions are available in hard copy upon request.

^Dell Business Credit (DBC):

OFFER VARIES BY CREDITWORTHINESS AS DETERMINED BY LENDER. Offered by WebBank to Small and Medium Business customers with approved credit. Taxes, shipping and other charges are extra and vary. Minimum monthly payments are the greater of \$15 or 3% of account balance. Dell Business Credit is not offered to government or public entities, or business entities located and organized outside of the United States.

Hays County Commissioners Court Tuesdays at 9:00 AM

Request forms are due in Microsoft Word Format via email by 2:00 p.m. on Wednesday.

AGENDA ITEM

Authorize the acceptance of a grant award from the Texas Veterans Commission for funding of the Hays County Veterans Services - Veterans Treatment Court in the amount of \$300,000.

ITEM TYPE	MEETING DATE	AMOUNT	REQUIRED
ACTION-MISCELLANEOUS	June 30, 2020		N/A
LINE ITEM NUMBER			
001-612-99-097]			
	AUDITOR USE ONLY		
AUDITOR COMMENTS:			
PURCHASING GUIDELINES FOLLOWED:	N/A AUDITOR RE	MEM. MADICAL VIII	_ARREAL-ALONZO
PURCHASING GUIDELINES FULLOWED:	N/A AUDITOR RE	VIEW: WARISOL VILL	ARREAL-ALONZO
REQUESTED BY		SPONSOR	CO-SPONSOR
Judge Chris Johnson	1	INGALSBE	N/A
SUMMARY	_		
Commissioners' Court authorized the subm Veterans Services - Veterans Treatment Co whose criminal cases are attributed to phys service.	ourt provides the opportun	ity of voluntary participat	ion for defendants
There is no cash match requirement. Once Enterprise Grant Management Systems. F			
Grant Number: GT-VTC20-011			
Grant Period: 7/1/2020 - 6/30/2021			
Attachment:			

Hays County Veterans Services - Veterans Treatment Court_Notice of Grant Award



Award View - Hays County Veterans Services

Grantee Organization

Grant ID

Status

AD-VTC20--11

Hays County

GT-VTC20-011

Sent to Grantee Review

Project Period 7/1/2020 To 6/30/2021

Overview

Award Information

Award Title

Grantor/Cognizant Agency

Project Type

Hays County Veterans Services

Texas Veterans Commission

Continuation

Award Issue Date

State Program

Application

7/1/2020

PG-VTC 20-0001

AP-VTC 20-012

Grantee Organization

Hays County

Details

Scope/Award Description

Budget

Payment Financials

Award Amount

Reimbursements Paid

Remaining Award

\$300,000.00

\$0.00

\$0.00

	Proposed Uses Of Total Funds					
#	Budget Category	Grantor Share				
1	Salaries and Wages	\$89,631.00				
2	Fringe Benefits	\$42,567.00				
3	Travel	\$15,092.00				
4	Supplies	\$4,480.00				
5	Client Services	\$145,902.00				
6	Other Direct Costs	\$2,328.00				



Page 1 of 3



7	Total Direct Costs :	\$300,000
8	Total Allowable Indirect Cost (Total Direct Costs * 10%):	\$0
9	Indirect Costs	\$0.00
10	Grand Total (Direct + Indirect Cost):	\$300,000

Performance

Key Outcomes							
Peformance Measure Project Target Actual Percent Compl							
Number of Veterans served	45.00						
Number of Dependents served	5.00						
Number of Surviving Spouses served	0.00						

Terms & Conditions

Terms And Conditions							
ID	Title	Source	Туре	Effective From	Effective Till		
TC-1721	Government Code Section 434.017		Term	1/1/2018			

Reporting Requirements						
ID	Report Name	Frequency	Reporting Start Date	Reporting End Date		
TC-1723	Quarterly Progress Report	Quarterly	7/1/2020	6/30/2021		

Payment Request Schedule					
ID Report Name Frequency Reporting Start Date Reporting End Date					
TC-1722	Monthly Reimbursement	Monthly	7/1/2020	6/30/2021	

Requests

Amendment Requests				
ID	Туре	Purpose	Status	



246 Page 2 of 3



Payment Requests						
ID	Туре	Net Amount This Action	Invoice Period Start - Finish	Status		

	Progress Reports						
ID	Title	Award	Report Period Start - Finish	Status			

Attachments							
Attachments							
Attachment Name Type Description Last Modified Owner							

		Notes	
Title	Description	Created Date	Created By

247



Page 3 of 3

Hays County Commissioners Court Tuesdays at 9:00 AM

Request forms are due in Microsoft Word Format via email by 2:00 p.m. on Wednesday.

AGENDA ITEM

CSCD Letter Agreement Extension

Authorize the execution of a renewal Letter Agreement with the Community Supervision and Corrections Department (CSCD) related to the FY2021 Veterans' Services - Veterans' Treatment Court grant for Adult Probation Services.

ITEM TYPE	MEETING DATE	AMOUN	T REQUIRED	
CONSENT	June 30, 2020		N/A	
LINE ITEM NUMBER				
001-612-99-097]				
	AUDITOR USE ONLY			
AUDITOR COMMENTS:				
PURCHASING GUIDELINES FOLLOWED:	N/A AUDITOR RE	VIEW: MARISOL VILI	LARREAL-ALONZO	
REQUESTED BY		SPONSOR	CO-SPONSOR	
Judge Chris Johnson	n	INGALSBE	N/A	
SUMMARY	_			
Commissioners' Court authorized the letter of agreement with CSCD related to Veterans' Treatment Court on August 6, 2019. Hays County receives grant funding from the Texas Veteran's Commission for the Veterans' Treatment Court. As part of this program, CSCD provides an Adult Probation officer to participate/collaborate in weekly staff meetings with the Veterans' Court team to discuss participants, supervise the participants in the program and utilize Texas Risk Assessment System (TRAS) case classification instruments per Community Justice Assistance Standards & Local Adult Probation procedure. The renewal grant period is July 1, 2020 through June 30, 2021 and will reimburse all costs associated with the Adult Probation officer assigned to these duties.				
Adult Probation officer assigned to these of Attachment:	iulies.			

Community Supervision and Corrections Department



Serving the Courts and Communities of Caldwell, Comal and Hays Counties

Michael Hartman - Director

1703 S. Colorado, Box 9 ~ Lockhart, Texas 78644 ~ (512) 398-4307 ~ Fax (512) 398-3297

Honorable Ruben Becerra Hays County Judge Hays County Courthouse 111 E. San Antonio St., Ste. 300 San Marcos, Texas 78666

Re: Veterans Treatment Court Extension of Letter Agreement

Dear Judge Becerra:

On August 6, 2019, a Letter of Agreement formally outlining the joint duties and responsibilities regarding the Hays County Veterans Treatment Court was approved by Hays County Commissioner's Court. The Agreement included compensation reimbursement from the County of Hays to the Community Supervision and Corrections Department (CSCD) for the salary and fringe benefits of the assigned Community Supervision Officer not to exceed \$51,880.00.

As per the agreement, and contingent on approval by Commissioner's Court and continued funding from the Texas Veterans Commission to Hays County, the CSCD requests that the agreement signed on August 6, 2019 be extended for the period of one year beginning on July 1, 2020 and ending on June 30, 2021.

Sincerely,

Michael Appla

Michael Hartman, CSCD Director

Counties of Caldwell, Comal, and Hays

Community Supervision and Corrections Department

Serving the Courts and Communities of Caldwell, Comal and Hays Counties

Michael Hartman - Director

1703 S. Colorado, Box 9 ~ Lockhart, Texas 78644 ~ (512) 398-4307 ~ Fax (512) 398-3297

Honorable Ruben Becerra Hays County Judge Hays County Courthouse 111 E. San Antonio St., Ste. 300 San Marcos, Texas 78666

Re: Veterans Treatment Court

Dear Judge Becerra:

By way of this letter of agreement I would like to formally outline the joint duties and responsibilities regarding the Hays County Veterans Treatment Court.

Duties: The Hays Division of the Caldwell Community Supervision and Corrections Department (CSCD) will assign a Community Supervision Officer (CSO) dedicated to the Hays County Veterans Treatment Court. The CSO will monitor and keep a file record of the participant's compliance with Court ordered conditions providing a service to the Courts, community and the participants. Job duties would also entail necessary office and field work including face to face contact with the participants; conducting appropriate risk/need assessments including alcohol and drug screenings; maintain case files; and defendant transportation. The assigned CSO would adhere to the Texas Department of Criminal Justice – Community Justice Assistance Division (TDCJ-CJAD) Standards, Departmental policies and authoritative statutes. CSO will participate and collaborate in staff meetings with the Hays County Veterans Treatment Court Team to discuss participants. The CSO providing services to the participants shall have and maintain all required certifications and other qualifications in order to maintain CSO Certification per TDCJ-CJAD Standards.

Compensation: Hays County agrees to reimburse the CSCD for the salary and fringe benefits of the assigned CSO. The total amounts of payment to the CSCD shall not exceed \$51,880.00 for the agreement period. The reimbursement salary amount presently meets the needs of the CSCD. If a revision in the salary amount is determined to be needed, the CSCD will approach the Veterans Commission and the Hays County Commissioner's Court for approval. Invoices shall be presented to Hays County on a monthly basis.

Agreement Period: This agreement is for a period of one year beginning on July 1, 2019 and ending on June 30, 2020. This agreement may be renewed in one-year increments by the mutual consent of the Hays County Judge and the CSCD Director or their designees.

Modifications: This agreement may be modified at any time with the mutual consent of the Hays County Judge and the CSCD Director or their designees.

Termination: This agreement is subject to termination, without penalty, either in whole or in part, if funds are not appropriated by the Texas Veterans Commission to Hays County. Hays County shall only be obligated to compensate the CSCD for services performed and payments earned up to the date of termination.

Confidentiality: When applicable, records of identity, diagnosis, prognosis, or treatment of any defendant through this agreement shall be confidential and may be disclosed only in accordance with applicable law. Absent specific statutory authority to the contrary, no confidential information may be released without the Defendant's written consent.

Agreed as to Substance and Form.

Spekal Spelmer

Michael Hartman Caldwell (Comal, Hays) CSCD Director Honorable Ruben Becerra

Hays County Judge

Hays County Commissioners Court

Tuesdays at 9:00 AM

Request forms are due in Microsoft Word Format via email by 2:00 p.m. on Wednesday.

AGENDA ITEM

Discussion and possible action to consider the release of the maintenance bond #1045245 in the amount of \$2,184,747.25, and the acceptance of roads into the county road maintenance system for Sunfield subdivision, Phase 2, Section 4.

ITEM TYPE	MEETING DATE		AMOUI	NT REQUIRED
ACTION-ROADS	June 30, 2020			
LINE ITEM NUMBER				
AUDITOR USE ONLY				
AUDITOR COMMENTS:				
PURCHASING GUIDELINES FOLLOWED:	N/A AUDITOR	REVIE	EW: N/A	
REQUESTED BY			SPONSOR	CO-SPONSOR
Jerry Borcherding			JONES	N/A

SUMMARY

Staff recommends acceptance of these roads into the county road maintenance system. It includes: Aura Drive (549 ft.), Shirley Drive (905 ft.), Joseph Drive (1,055 ft.), Tangerine Drive (1,433 ft.), Vista Gardens Drive (4,422 ft.), Parkrose Drive (1,047 ft.), Baker Lane (225 ft.), a segment of Sunbright Boulevard (1,893 ft.), and a segment of Campo Del Sol Parkway (2,331 ft.).

AGENDA ITEM REQUEST FORM

Hays County Commissioners Court

Tuesdays at 9:00 AM

Request forms are due in Microsoft Word Format via email by 2:00 p.m. on Wednesday.

AGENDA ITEM

Discussion and possible action to authorize the County Judge to execute a Professional Services Agreement/Contract between Hays County and Pape-Dawson Engineers, Inc to provide construction engineering, inspection & testing (CE&I) services related to Hays County Road Improvement Projects on an as-needed basis.

ITEM TYPE	MEETING DATE	AMOU	NT REQUIRED			
ACTION-ROADS	June 30, 2020	\$7	50,000.00			
LINE ITEM NUMBER						
AUDITOR USE ONLY						
AUDITOR COMMENTS:						
PURCHASING GUIDELINES FOLLOWED: N/A AUDITOR REVIEW: N/A						
REQUESTED BY	SPONSOR	CO-SPONSOR				
Jerry Borcherding, P.E., Transpo	SMITH	N/A				

SUMMARY

Pape-Dawson was awarded one of three on-call CE&I contracts as a respondent through RFQ 2020-Q03 for the requested services and was selected to negotiate a contract on February 25, 2020. The process to initially select an engineering consultant to negotiate a scope of work and fee proposal, with subsequent action by the Hays County Commissioners Court to approve the contract integrating the negotiated scope of work and fee proposal, follows the process set forth in the Hays County Purchasing Policy and Procedures Manual, revised May 30, 2017.

HAYS COUNTY CONTRACT FOR ENGINEERING SERVICES

FIRM: <u>Pape-Dawson Engineers Inc.</u> ("Engineer")

ADDRESS: 10801 N MoPac Expressway, Building 3 Suite 200 Austin, Texas 78759

PROJECT: Hays County CE&I On Call RFQ 2020 Q03("Project")

THE STATE OF TEXAS \$

COUNTY OF HAYS \$

THIS CONTRACT FOR ENGINEERING SERVICES ("Contract") is made and entered into, effective as the date of the last party's execution hereinbelow, by and between Hays County, Texas, a political subdivision of the State of Texas, whose offices are located at 111 E. San Antonio Street, Suite 300, San Marcos, Texas, 78666 (hereinafter referred to as "County"), and Engineer, and such Contract is for the purpose of contracting for professional engineering services.

RECITALS:

WHEREAS, V.T.C.A., Government Code §2254.002(2)(A)(vii) under Subchapter A entitled "Professional Services Procurement Act" provides for the procurement by counties of services of professional engineers; and

WHEREAS, County and Engineer desire to contract for such professional engineering services; and

WHEREAS, County and Engineer wish to document their agreement concerning the requirements and respective obligations of the parties;

NOW, THEREFORE, WITNESSETH:

That for and in consideration of the mutual promises contained herein and other good and valuable considerations, and the covenants and agreements hereinafter contained to be kept and performed by the respective parties hereto, it is agreed as follows:

ARTICLE 1 CONTRACT DOCUMENTS AND APPLICABLE PROJECT DOCUMENTS

- A. Contract Documents. The Contract Documents consist of this Contract, any exhibits attached hereto (which exhibits are hereby incorporated into and made a part of this Contract), any fully executed Work Authorizations; any fully executed Supplemental Work Authorizations and all fully executed Contract Amendments (as defined herein in Article 14) which are subsequently issued. These form the entire contract, and all are as fully a part of this Contract as if attached to this Contract or repeated herein.
- **B.** Project Documents. In addition to any other pertinent and necessary Project documents, the following documents shall be used in the development of the Project:
 - A. TxDOT 2011 Texas Manual of Uniform Traffic Control Devices for Streets and Highways, including latest revisions
 - B. Texas Department of Transportation's Standard Specifications for Construction of Highways, Streets, and Bridges, 2014 (English units)
 - C. National Environmental Policy Act (NEPA)
 - D. Texas Accessibility Standards (TAS) of the Architectural Barriers Act, Article 9102, Texas Civil Statutes, Effective April 4, 1994, including latest revisions
 - E. Americans with Disabilities Act (ADA) Regulations
 - F. U.S. Army Corps Regulations
 - G. International Building Code, current edition as updated
 - H. Hays County Design Criteria & Project Development Manual, latest edition
 - I. Hays County Multi-Corridor Transportation Plan Project Level Environmental Review and Compliance Protocol, latest edition
 - J. Hays County Protocol for Sustainable Roadsides, latest edition
 - K. TxDOT Bridge Design Manual LRFD, latest edition
 - L. TxDOT Geotechnical Manual, latest edition

ARTICLE 2 NON-COLLUSION; DEBARMENT; AND FINANCIAL INTEREST PROHIBITED

- A. Non-collusion. Engineer warrants that he/she/it has not employed or retained any company or persons, other than a bona fide employee working solely for Engineer, to solicit or secure this Contract, and that he/she/it has not paid or agreed to pay any company or engineer any fee, commission, percentage, brokerage fee, gifts, or any other consideration, contingent upon or resulting from the award or making of this Contract. For breach or violation of this warranty, County reserves and shall have the right to annul this Contract without liability or, in its discretion and at its sole election, to deduct from the contract price or compensation, or to otherwise recover, the full amount of such fee, commission, percentage, brokerage fee, gift or contingent fee.
- **B. Debarment Certification.** Engineer must sign the Debarment Certification enclosed herewith as **Exhibit A**.

C. Financial Interest Prohibited. Engineer covenants and represents that Engineer, his/her/its officers, employees, agents, consultants and subcontractors will have no financial interest, direct or indirect, in the purchase or sale of any product, materials or equipment that will be recommended or required for the construction of the Project.

ARTICLE 3 ENGINEERING SERVICES

Engineer shall perform Engineering Services as identified in **Exhibit B** entitled "Engineering Services."

County will prepare and issue Work Authorizations, in substantially the same form identified and attached hereto as **Exhibit C** and entitled "Work Authorization No. _____", to authorize the Engineer to perform one or more tasks of the Engineering Services. Each Work Authorization will include a description of the work to be performed, a description of the tasks and milestones, a work schedule for the tasks, definite review times by County and Engineer of all Engineering Services and a fee amount agreed upon by the County and Engineer. The amount payable for a Work Authorization shall be supported by the estimated cost of each work task as described in the Work Authorization. The Work Authorization will not waive the Engineer's responsibilities and obligations established in this Contract. The executed Work Authorizations shall become part of this Contract.

All work must be completed on or before the date specified in the Work Authorization. The Engineer shall promptly notify the County of any event which will affect completion of the Work Authorization, although such notification shall not relieve the Engineer from costs or liabilities resulting from delays in completion of the Work Authorization. Should the review times or Engineering Services take longer than shown on the Work Authorization, through no fault of Engineer, Engineer may submit a timely written request for additional time, which shall be subject to the approval of the County. Any changes in a Work Authorization shall be enacted by a written Supplemental Work Authorization before additional costs may be incurred. Any Supplemental Work Authorization must be executed by both parties within the period specified in the Work Authorization.

ARTICLE 4 CONTRACT TERM

A. Term. The Engineer is expected to complete the Engineering Services described herein in accordance with the above described Work Authorizations or any Supplemental Work Authorization related thereto. If Engineer does not perform the Engineering Services in accordance with each applicable Work Authorization or any Supplemental Work Authorization related thereto, then County shall have the right to terminate this Contract as set forth below in Article 20. So long as the County elects not to terminate this Contract, it shall continue from day to day until such time as the Engineering Services are completed in accordance with each applicable Work Authorization

or any Supplemental Work Authorization related thereto. Any Engineering Services performed or costs incurred after the date of termination shall not be eligible for reimbursement. Engineer shall notify County in writing as soon as possible if he/she/it determines, or reasonably anticipates, that the Engineering Services will not be completed in accordance with an applicable Work Authorization or any Supplemental Work Authorization related thereto.

- **B.** Work Authorizations. Engineer acknowledges that each Work Authorization is of critical importance, and agrees to undertake all reasonably necessary efforts to expedite the performance of Engineering Services required herein so that construction of the Project will be commenced and completed as scheduled. In this regard, and subject to adjustments in a particular Work Authorization, as provided in Article 3 herein, Engineer shall proceed with sufficient qualified personnel and consultants necessary to fully and timely accomplish all Engineering Services required under this Contract in a professional manner.
- **C.** Commencement of Engineering Services. After execution of this Contract, Engineer shall not proceed with Engineering Services until Engineer has been thoroughly briefed on the scope of the Project and has been notified in writing by the County to proceed, as provided in Article 8.

ARTICLE 5 COMPENSATION AND EXPENSES

County shall pay and Engineer agrees to accept up to the amount shown below as full compensation for the Engineering Services performed and to be performed under this Contract. The basis of compensation for the services of principals and employees engaged in the performance of the Engineering Services shall be based on the Rate Schedule set forth in the attached **Exhibit D**.

The maximum amount payable under this Contract, without modification, is <u>Seven Hundred Fifty Thousand Dollars</u> (\$750,000) (the "Compensation Cap"), provided that any amounts paid or payable shall be solely pursuant to a validly issued Work Authorization or any Supplemental Work Authorization related thereto. In no event may the aggregate amount of compensation authorized under Work Authorizations and Supplemental Work Authorizations exceed the Compensation Cap. The Compensation Cap shall be revised equitably only by written Contract Amendments executed by both parties in the event of a change the overall scope of the Engineering Services set forth in **Exhibit B**, as authorized by County.

The Compensation Cap is based upon all labor and non-labor costs estimated to be required in the performance of the Engineering Services provided for under this Contract. Should the actual costs of all labor and non-labor costs rendered under this Contract be less than the above stated Compensation Cap, then Engineer shall receive compensation for only actual fees and costs of the Engineering Services actually rendered and incurred, which may be less than the above stated Compensation Cap.



The Compensation Cap herein referenced may be adjusted for Additional Engineering Services requested and performed only if approved by a written Contract Amendment signed by both parties.

Engineer shall prepare and submit to County monthly progress reports in sufficient detail to support the progress of the Engineering Services and to support invoices requesting monthly payment. The format for such monthly progress reports and invoices must be in a format acceptable to County. Satisfactory progress of Engineering Services shall be an absolute condition of payment.

Engineer shall be reimbursed for actual non-labor and subcontract expenses incurred in the performance of the services under this Contract at the Engineer's invoice cost. Invoices requesting reimbursement for costs and expenditures related to the Project (reimbursables) must be accompanied by copies of the provider's invoice. The copies of the provider's invoice must evidence the actual costs billed to Engineer without mark-up.

ARTICLE 6 METHOD OF PAYMENT

Payments to Engineer shall be made while Engineering Services are in progress. Engineer shall prepare and submit to County's Road Bond Program Manager, not more frequently than once per month, a progress report as referenced in Article 5 above. Such progress report shall state the percentage of completion of Engineering Services accomplished for an applicable Work Authorization or any Supplemental Work Authorization related thereto during that billing period and to date. This submittal shall also include a progress assessment report in a form acceptable to the County Auditor.

Simultaneous with submission of such progress report, Engineer shall prepare and submit one (1) original of a certified invoice to the County Auditor in a form acceptable to the County Auditor. All invoices submitted to County must, at a minimum, be accompanied by an original complete packet of supporting documentation and time sheets detailing hours worked by staff persons with a description of the work performed by such persons. For Additional Engineering Services performed pursuant to this Contract, a separate invoice or itemization of the Additional Engineering Services must be presented with the same aforementioned requirements.

Payments shall be made by County based upon Engineering Services actually provided and performed. Upon timely receipt and approval of each statement, County shall make a good faith effort to pay the amount which is due and payable within thirty (30) days of the County Auditor's receipt. County reserves the right to reasonably withhold payment pending verification of satisfactory Engineering Services performed. Engineer has the responsibility to submit proof to County, adequate and sufficient in its determination, that tasks of an applicable Work Authorization or any Supplemental Work Authorization related thereto were completed.

The certified statements shall show the total amount earned to the date of submission and shall show the amount due and payable as of the date of the current statement. Final payment does

not relieve Engineer of the responsibility of correcting any errors and/or omissions resulting from his/her/its negligence.

Upon submittal of the initial invoice, Engineer shall provide the County Auditor with an Internal Revenue Form W-9, Request for Taxpayer Identification Number and Certification that is complete in compliance with the Internal Revenue Code, its rules and regulations.

ARTICLE 7 PROMPT PAYMENT POLICY

In accordance with Chapter 2251, V.T.C.A., Texas Government Code, payment to Engineer will be made within thirty (30) days of the day on which the performance of services was complete, or within thirty (30) days of the day on which the County Auditor receives a correct invoice for services, whichever is later.

Engineer may charge a late fee (fee shall not be greater than that which is permitted by Texas law) for payments not made in accordance with this prompt payment policy; however, this policy does not apply in the event:

- **A.** There is a bona fide dispute between County and Engineer concerning the supplies, materials, or equipment delivered or the services performed that causes the payment to be late; or
- **B.** The terms of a federal contract, grant, regulation, or statute prevent County from making a timely payment with federal funds; or
- C. There is a bona fide dispute between Engineer and a subcontractor/subconsultant or between a subcontractor/subconsultant and its supplier concerning supplies, materials, or equipment delivered or the Engineering Services performed which causes the payment to be late; or
- **D.** The invoice is not mailed to the County Auditor in strict accordance with instructions, if any, on the purchase order, or this Contract or other such contractual agreement.

The County Auditor shall document to Engineer the issues related to disputed invoices within ten (10) calendar days of receipt of such invoice. Any non-disputed invoices shall be considered correct and payable per the terms of Chapter 2251, V.T.C.A., Texas Government Code.

ARTICLE 8 COMMENCEMENT OF ENGINEERING SERVICES

The Engineer shall not proceed with any task of the Engineering Services until Engineer has been thoroughly briefed on the scope of the Project and instructed, in writing by the County, to proceed with the applicable Engineering Services. The County shall not be responsible for work performed or costs incurred by Engineer related to any task for which a Work Authorization or a Supplemental Work Authorization related thereto has not been issued and signed by both parties.

Engineer shall not be required to perform any work for which a Work Authorization or a Supplemental Work Authorization related thereto has not been issued and signed by both parties.

ARTICLE 9 PROJECT TEAM

County's Designated Representative for purposes of this Contract is as follows:

County's Road Bond Program Manager Attn: Michael Weaver HNTB Corporation 701 Brazos, Suite 450 Austin, Texas 78701

County shall have the right, from time to time, to change the County's Designated Representative by giving Engineer written notice thereof. With respect to any action, decision or determination which is to be taken or made by County under this Contract, the County's Designated Representative may take such action or make such decision or determination or shall notify Engineer in writing of an individual responsible for and capable of taking such action, decision or determination and shall forward any communications and documentation to such individual for response or action. Actions, decisions or determinations by the County's Designated Representative on behalf of County shall be done in his or her reasonable business judgment unless express standards or parameters therefor are included in this Contract, in which case, actions taken by the County's Designated Representative shall be in accordance with such express standards or parameters. Any consent, approval, decision or determination hereunder by the County's Designated Representative shall be binding on County; provided, however, the County's Designated Representative shall not have any right to modify, amend or terminate this Contract, an Executed Work Authorization, an executed Supplemental Work Authorization or executed Contract Amendment. County's Designated Representative shall not have any authority to execute a Contract Amendment, Work Authorization or any Supplemental Work Authorization unless otherwise granted such authority by the Hays County Commissioners Court.

Engineer's Designated Representative for purposes of this Contract is as follows:

Howard Lyons, P.E.
Pape-Dawson Engineers, Inc.
10801 N. MoPac Expwy., Bldg. 3, Ste. 200
Austin, Texas 78759

Engineer shall have the right, from time to time, to change the Engineer's Designated Representative by giving County written notice thereof. With respect to any action, decision or determination which is to be taken or made by Engineer under this Contract, the Engineer's Designated Representative may take such action or make such decision or determination or shall notify County in writing of an individual responsible for and capable of taking such action, decision or determination and shall forward any communications and documentation to such

individual for response or action. Actions, decisions or determinations by the Engineer's Designated Representative on behalf of Engineer shall be done in his or her reasonable business judgment unless express standards or parameters therefor are included in this Contract, in which case, actions taken by the Engineer's Designated Representative shall be in accordance with such express standards or parameters. Any consent, approval, decision or determination hereunder by the Engineer's Designated Representative shall be binding on Engineer. Engineer's Designated Representative shall have the right to modify, amend and execute Work Authorizations, Supplemental Work Authorizations and Contract Amendments on behalf of Engineer.

ARTICLE 10 PROGRESS EVALUATION

Engineer shall, from time to time during the progress of the Engineering Services, confer with County at County's election. Engineer shall prepare and present such information as may be pertinent and necessary, or as may be reasonably requested by County, in order for County to evaluate features of the Engineering Services. At the request of County or Engineer, conferences shall be provided at Engineer's office, the offices of County, or at other locations designated by County. When requested by County, such conferences shall also include evaluation of the Engineering Services. County may, from time to time, require Engineer to appear and provide information to the Hays County Commissioners Court.

Should County determine that the progress in Engineering Services does not satisfy an applicable Work Authorization or any Supplemental Work Authorization related thereto, then County shall review same with Engineer to determine corrective action required.

Engineer shall promptly advise County in writing of events which have or may have a significant impact upon the progress of the Engineering Services, including but not limited to the following:

- **A.** Problems, delays, adverse conditions which may materially affect the ability to meet the objectives of an applicable Work Authorization or any Supplemental Work Authorization related thereto, or preclude the attainment of Project Engineering Services units by established time periods; and such disclosure shall be accompanied by statement of actions taken or contemplated, and County assistance needed to resolve the situation, if any; and
- **B.** Favorable developments or events which enable meeting goals sooner than anticipated in relation to an applicable Work Authorization's or any Supplemental Work Authorization related thereto.

ARTICLE 11 SUSPENSION

Should County desire to suspend the Engineering Services, but not to terminate this Contract, then such suspension may be effected by County giving Engineer thirty (30) calendar days' verbal notification followed by written confirmation to that effect. Such thirty-day notice may be waived in writing by agreement and signature of both parties. The Engineering Services may be reinstated and resumed in full force and effect within sixty (60) days of receipt of written notice from County to resume the Engineering Services. Such sixty-day (60) notice may be waived in writing by agreement and signature of both parties. If this Contract is suspended for more than thirty (30) days, Engineer shall have the option of terminating this Contract and, in the event, Engineer shall be compensated for all Engineering Services performed and reimbursable expenses incurred, provided such Engineering Services and reimbursable expenses have been previously authorized and approved by County, to the effective date of suspension.

If County suspends the Engineering Services, the contract period as determined in Article 4, and the Work Authorization or any Supplemental Work Authorization related thereto, shall be extended for a time period equal to the suspension period.

County assumes no liability for Engineering Services performed or costs incurred prior to the date authorized by County for Engineer to begin Engineering Services, and/or during periods when Engineering Services is suspended, and/or subsequent to the completion date.

ARTICLE 12 ADDITIONAL ENGINEERING SERVICES

If Engineer forms a reasonable opinion that any work he/she/it has been directed to perform is beyond the overall scope of this Contract, as set forth in **Exhibit B**, and as such constitutes extra work ("Additional Engineering Services"), he/she/it shall promptly notify County in writing. In the event County finds that such work does constitute Additional Engineering Services, County shall so advise Engineer and a written Contract Amendment will be executed between the parties as provided in Article 14. Any increase to the Compensation Cap due to Additional Engineering Services must be set forth in such Contract Amendment. Engineer shall not perform any proposed Additional Engineering Services nor incur any additional costs prior to the execution, by both parties, of a written Contract Amendment. Following the execution of a Contract Amendment that provides for Additional Engineering Services, a written Work Authorization, which sets forth the Additional Engineering Services to be performed, must be executed by the parties. County shall not be responsible for actions by Engineer nor for any costs incurred by Engineer relating to Additional Engineering Services not directly associated with the performance of the Engineering Services authorized in this Contract, by a fully executed Work Authorization or a fully executed Contract Amendment thereto.

ARTICLE 13 CHANGES IN COMPLETED ENGINEERING SERVICES

If County deems it necessary to request changes to previously satisfactorily completed Engineering Services or parts thereof which involve changes to the original Engineering Services or character of Engineering Services under this Contract, then Engineer shall make such revisions as requested and as directed by County. Such revisions shall be considered as Additional Engineering Services and paid for as specified under Article 12.

Engineer shall make revisions to Engineering Services authorized hereunder as are necessary to correct errors appearing therein, when required to do so by County. No additional compensation shall be due for such Engineering Services.

ARTICLE 14 CONTRACT AMENDMENTS

The terms set out in this Contract may be modified by a written fully executed Contract Amendment. Changes and modifications to a fully executed Work Authorization shall be made in the form of a Supplemental Work Authorization. To the extent that such changes or modifications to a Work Authorization do not also require modifications to the terms of this Contract (i.e. changes to the overall scope of Engineering Services set forth in **Exhibit B**, modification of the Compensation Cap, etc.) a Contract Amendment will not be required.

ARTICLE 15 USE OF DOCUMENTS

All documents, including but not limited to drawings, specifications and data or programs stored electronically, (hereinafter referred to as "Engineering Work Products") prepared by Engineer and its subcontractors/subconsultants are related exclusively to the services described in this Contract and are intended to be used with respect to this Project. However, it is expressly understood and agreed by and between the parties hereto that all of Engineer's designs under this Contract (including but not limited to tracings, drawings, estimates, specifications, investigations, studies and other documents, completed or partially completed), shall be the property of County to be thereafter used in any lawful manner as County elects. Any such subsequent use made of documents by County shall be at County's sole risk and without liability to Engineer.

By execution of this Contract and in confirmation of the fee for services to be paid under this Contract, Engineer hereby conveys, transfers and assigns to County all rights under the Federal Copyright Act of 1976 (or any successor copyright statute), as amended, all common law copyrights and all other intellectual property rights acknowledged by law in the Project Designs and work product developed under this Contract. Copies may be retained by Engineer. Engineer shall be liable to County for any loss or damage to any such documents while they are in the possession of or while being worked upon by Engineer or anyone connected with Engineer, including agents, employees, Engineers or subcontractors/subconsultants. All documents so lost

or damaged shall be replaced or restored by Engineer without cost to County.

Upon execution of this Contract, Engineer grants to County permission to reproduce Engineer's work and documents for purposes of constructing, using and maintaining the Project, provided that County shall comply with its obligations, including prompt payment of all sums when due, under this Contract. Engineer shall obtain similar permission from Engineer's subcontractors/subconsultants consistent with this Contract. If and upon the date Engineer is adjudged in default of this Contract, County is permitted to authorize other similarly credentialed design professionals to reproduce and, where permitted by law, to make changes, corrections or additions to the work and documents for the purposes of completing, using and maintaining the Project.

County shall not assign, delegate, sublicense, pledge or otherwise transfer any permission granted herein to another party without the prior written consent of Engineer. However, County shall be permitted to authorize the contractor, subcontractors and material or equipment suppliers to reproduce applicable portions of the Engineering Work Products appropriate to and for use in the execution of the Work. Submission or distribution of Engineering Work Products to meet official regulatory requirements or for similar purposes in connection with the Project is permitted. Any unauthorized use of the Engineering Work Products shall be at County's sole risk and without liability to Engineer and its Engineers.

Prior to Engineer providing to County any Engineering Work Products in electronic form or County providing to Engineer any electronic data for incorporation into the Engineering Work Products, County and Engineer shall by separate written contract set forth the specific conditions governing the format of such Engineering Work Products or electronic data, including any special limitations not otherwise provided in this Contract. Any electronic files are provided by Engineer for the convenience of County, and use of them is at County's sole risk. In the case of any defects in electronic files or any discrepancies between them and any hardcopy of the same documents prepared by Engineer, the hardcopy shall prevail. Only printed copies of documents conveyed by Engineer shall be relied upon.

Engineer shall have no liability for changes made to the drawings by other engineers subsequent to the completion of the Project. Any such change shall be sealed by the engineer making that change and shall be appropriately marked to reflect what was changed or modified.

ARTICLE 16 PERSONNEL, EQUIPMENT AND MATERIAL

Engineer shall furnish and maintain, at its own expense, quarters for the performance of all Engineering Services, and adequate and sufficient personnel and equipment to perform the Engineering Services as required. All employees of Engineer shall have such knowledge and experience as will enable them to perform the duties assigned to them. Any employee of Engineer who, in the reasonable opinion of County, is incompetent or whose conduct becomes detrimental to the Engineering Services shall immediately be removed from association with the Project when so instructed by County. Engineer certifies that it presently has adequate qualified personnel in

its employment for performance of the Engineering Services required under this Contract, or will obtain such personnel from sources other than County. Engineer may not change the Project Manager without prior written consent of County.

ARTICLE 17 SUBCONTRACTING

Engineer shall not assign, subcontract or transfer any portion of the Engineering Services under this Contract without prior written approval from County. All subcontracts shall include the provisions required in this Contract. No subcontract shall relieve Engineer of any responsibilities under this Contract.

ARTICLE 18 REVIEW OF ENGINEERING SERVICES

Engineer's Engineering Services will be reviewed by County under its applicable technical requirements and procedures.

A. Completion. Reports, plans, specifications, and supporting documents shall be submitted by Engineer on or before the dates specified in the applicable Work Authorization or Supplemental Work Authorization related thereto. Upon receipt of same, the submission shall be checked for completion. "Completion" or "Complete" shall be defined as all of the required items, as set out in the applicable Work Authorization, have been included in compliance with the requirements of this Contract. The completeness of any Engineering Services submitted to County shall be determined by County within thirty (30) days of such submittal and County shall notify Engineer in writing within such thirty (30) day period if such Engineering Services have been found to be incomplete. If the submission is Complete, County shall notify Engineer and County's technical review process will begin.

If the submission is not Complete, County shall notify Engineer, who shall perform such professional services as are required to complete the Engineering Services and resubmit it to County. This process shall be repeated until a submission is Complete.

- **B.** Acceptance. County shall review the completed Engineering Services for compliance with this Contract. If necessary, the completed Engineering Services shall be returned to Engineer, who shall perform any required Engineering Services and resubmit it to County. This process shall be repeated until the Engineering Services are Accepted. "Acceptance" or "Accepted" shall mean that in the County's reasonable opinion, substantial compliance with the requirements of this Contract has been achieved.
- **C. Final Approval.** After Acceptance, Engineer shall perform any required modifications, changes, alterations, corrections, redesigns, and additional work necessary to receive Final Approval by the County. "Final Approval" in this sense shall mean formal recognition that the Engineering Services have been fully carried out.

- **D.** Errors and Omissions. After Final Approval, Engineer shall, without additional compensation, perform any work required as a result of Engineer's development of the work which is found to be in error or omission due to Engineer's negligence. However, any work required or occasioned for the convenience of County after Final Approval shall be paid for as Additional Engineering Services.
- **E. Disputes Over Classifications.** In the event of any dispute over the classification of Engineer's Engineering Services as Complete, Accepted, or having attained Final Approved under this Contract, the decision of the County shall be final and binding on Engineer, subject to any civil remedy or determination otherwise available to the parties and deemed appropriate by the parties.
- F. County's Reliance on Engineer. Engineer's duties as set forth herein shall at no time be in any way diminished by reason of any review, evaluation or approval by the County nor shall the Engineer be released from any liability by reason of such review, evaluation or approval by the County, it being understood that the County at all times is ultimately relying upon the Engineer's skill, ability and knowledge in performing the Engineering Services required hereunder.

ARTICLE 19 <u>VIOLATION OF CONTRACT TERMS/BREACH OF CONTRACT</u>

Violation of contract terms or breach of contract by Engineer shall be grounds for termination of this Contract, and any increased costs arising from Engineer's default, breach of contract, or violation of contract terms shall be paid by Engineer.

ARTICLE 20 TERMINATION

This Contract may be terminated as set forth below.

- **A.** By mutual agreement and consent, in writing, of both parties.
- **B.** By County, by notice in writing to Engineer, as a consequence of failure by Engineer to perform the Engineering Services set forth herein in a satisfactory manner.
- C. By either party, upon the failure of the other party to fulfill its obligations as set forth herein.
- **D.** By County, for reasons of its own and not subject to the mutual consent of Engineer, upon not less than thirty (30) days' written notice to Engineer.
- **E.** By satisfactory completion of all Engineering Services and obligations described herein.

Should County terminate this Contract as herein provided, no fees other than fees due and

payable at the time of termination plus reimbursable expenses incurred shall thereafter be paid to Engineer. In determining the value of the Engineering Services performed by Engineer prior to termination, County shall be the sole judge. Compensation for Engineering Services at termination will be based on a percentage of the Engineering Services completed at that time. Should County terminate this Contract under Subsection (D) immediately above, then the amount charged during the thirty-day notice period shall not exceed the amount charged during the preceding thirty (30) days.

If Engineer defaults in the performance of this Contract or if County terminates this Contract for fault on the part of Engineer, then County shall give consideration to the actual costs incurred by Engineer in performing the Engineering Services to the date of default, the amount of Engineering Services required which was satisfactorily completed to date of default, the value of the Engineering Services which are usable to County, the cost to County of employing another firm to complete the Engineering Services required and the time required to do so, and other factors which affect the value to County of the Engineering Services performed at the time of default.

The termination of this Contract and payment of an amount in settlement as prescribed above shall extinguish all rights, duties, and obligations of County under this Contract. If the termination of this Contract is due to the failure of Engineer to fulfill his/her/its contractual obligations, then County may take over the Project and prosecute the Engineering Services to completion. In such case, Engineer shall be liable to County for any additional and reasonable costs incurred by County.

Engineer shall be responsible for the settlement of all contractual and administrative issues arising out of any procurements made by Engineer in support of the Engineering Services under this Contract.

ARTICLE 21 COMPLIANCE WITH LAWS

A. Compliance. Engineer shall comply with all applicable federal, state and local laws, statutes, codes, ordinances, rules and regulations, and the orders and decrees of any court, or administrative bodies or tribunals in any manner affecting the performance of this Contract, including without limitation, minimum/maximum salary and wage statutes and regulations, and licensing laws and regulations. Engineer shall furnish County with satisfactory proof of his/her/its compliance.

Engineer shall further obtain all permits and licenses required in the performance of the Engineering Services contracted for herein.

B. Taxes. Engineer will pay all taxes, if any, required by law arising by virtue of the Engineering Services performed hereunder. County is qualified for exemption pursuant to the provisions of Section 151.309 of the Texas Limited Sales, Excise, and Use Tax Act.

ARTICLE 22 INDEMNIFICATION

ENGINEER AGREES, TO THE FULLEST EXTENT PERMITTED BY LAW, TO INDEMNIFY AND HOLD THE COUNTY HARMLESS FROM AND AGAINST ANY AND ALL LIABILITIES, LOSSES, PENALTIES, JUDGMENTS, CLAIMS, LAWSUITS, DAMAGES, COSTS AND EXPENSES, INCLUDING, BUT NOT LIMITED TO, ATTORNEYS' FEES, ("LOSSES") TO THE EXTENT SUCH LOSSES ARE CAUSED BY OR RESULTS FROM A NEGLIGENT ACT OR OMISSION, NEGLIGENCE, OR INTENTIONAL TORT COMMITTED BY ENGINEER, ENGINEER'S EMPLOYEES, AGENTS, OR ANY OTHER PERSON OR ENTITY UNDER CONTRACT WITH ENGINEER INCLUDING, WITHOUT LIMITATION, ENGINEER'S SUBCONSULTANTS, OR ANY OTHER ENTITY OVER WHICH ENGINEER EXERCISES CONTROL.

ENGINEER FURTHER AGREES, TO THE FULLEST EXTENT PERMITTED BY LAW, TO INDEMNIFY AND HOLD THE COUNTY HARMLESS FROM ANY AND ALL LIABILITIES, LOSSES, PENALTIES, JUDGMENTS, CLAIMS, LAWSUITS, DAMAGES, COSTS AND EXPENSES, INCLUDING, BUT NOT LIMITED TO, ATTORNEYS' FEES, ("LOSSES") TO THE EXTENT SUCH LOSSES ARE CAUSED BY OR RESULTS FROM ENGINEER'S FAILURE TO PAY ENGINEER'S EMPLOYEES, SUBCONTRACTORS, SUBCONSULTANTS, OR SUPPLIERS, IN CONNECTION WITH ANY OF THE WORK PERFORMED OR TO BE PERFORMED UNDER THIS CONTRACT BY ENGINEER.

ENGINEER FURTHER AGREES TO INDEMNIFY AND HOLD THE COUNTY HARMLESS FROM ANY AND ALL LIABILITIES, LOSSES, PENALTIES, CLAIMS, LAWSUITS, DAMAGES, COSTS AND EXPENSES, INCLUDING, BUT NOT LIMITED TO, ATTORNEYS' FEES, ("LOSSES") TO THE EXTENT SUCH LOSSES ARE CAUSED BY OR RESULTS FROM THE INFRINGEMENT OF ANY INTELLECTUAL PROPERTY ARISING OUT OF THE USE OF ANY PLANS, DESIGN, DRAWINGS, OR SPECIFICATIONS FURNISHED BY ENGINEER IN THE PERFORMANCE OF THIS CONTRACT.

The limits of insurance required in this Contract and/or the Contract Documents shall not limit Engineer's obligations under this section. The terms and conditions contained in this section shall survive the termination of the Contract and/or Contract Documents or the suspension of the work hereunder. To the extent that any liabilities, penalties, demands, claims, lawsuits, losses, damages, costs and expenses are caused in part by the acts of the County or third parties for whom Engineer is not legally liable, Engineer's obligations shall be in proportion to Engineer's fault. The obligations herein shall also extend to any actions by the County to enforce this indemnity obligation.

In the event that contractors initiate litigation against the County in which the contractor alleges damages as a result of any negligent acts, errors or omissions of Engineer, its employees, agents, subcontractors, subconsultants, or suppliers, or other entities over which Engineer exercises control, including, but not limited to, defects, errors, or omissions, then the County shall have the right to join Engineer in any such proceedings at the county's cost. Engineer shall also hold the County harmless and indemnify the County to the extent that Engineer, any of its employees, agents, subcontractors, subconsultants, or suppliers, or other entities over which Engineer exercises control, caused such damages to contractor,

INCLUDING ANY AND ALL COSTS AND ATTORNEYS' FEES INCURRED BY THE COUNTY IN CONNECTION WITH THE DEFENSE OF ANY CLAIMS WHERE ENGINEER, ITS EMPLOYEES, AGENTS, SUBCONTRACTORS, SUBCONSULTANTS, OR SUPPLIERS, OR OTHER ENTITIES OVER WHICH ENGINEER EXERCISES CONTROL, ARE ADJUDICATED AT FAULT.

ARTICLE 23 ENGINEER'S RESPONSIBILITIES

Engineer shall be responsible for the accuracy of his/her/its Engineering Services and shall promptly make necessary revisions or corrections to its work product resulting from errors, omissions, or negligent acts, and same shall be done without compensation. County shall determine Engineer's responsibilities for all questions arising from design errors and/or omissions, subject to the dispute resolution provisions of Article 33. Engineer shall not be relieved of responsibility for subsequent correction of any such errors or omissions in its work product, or for clarification of any ambiguities until after the construction phase of the Project has been completed.

ARTICLE 24 ENGINEER'S SEAL

The responsible engineer shall sign, seal and date all appropriate engineering submissions to County in accordance with the Texas Engineering Practice Act and the rules of the State Board of Registration for Professional Engineers.

ARTICLE 25 INSURANCE

Engineer must comply with the following insurance requirements at all times during this Contract:

- **A.** Coverage Limits. Engineer, at Engineer's sole cost, shall purchase and maintain during the entire term while this Contract is in effect the following insurance:
 - 1. Worker's Compensation in accordance with statutory requirements.
 - 2. Commercial General Liability Insurance with a combined minimum Bodily Injury and Property Damage limits of \$1,000,000.00 per occurrence and \$2,000,000.00 in the aggregate.
 - **3.** Automobile Liability Insurance for all owned, non-owned, and hired vehicles with combined minimum limits for Bodily Injury and Property Damage limits of \$500,000.00 per occurrence and \$1,000,000.00 in the aggregate.
 - **4.** Professional Liability Errors and Omissions Insurance in the amount of \$2,000,000.00 per claim.
- **B.** Additional Insureds; Waiver of Subrogation. County, its directors, officers and employees shall be added as additional insureds under policies listed under (2) and (3) above, and

on those policies where County, its directors, officers and employees are additional insureds, such insurance shall be primary and any insurance maintained by County shall be excess and not contribute with it. Such policies shall also include waivers of subrogation in favor of County.

- C. Premiums and Deductible. Engineer shall be responsible for payment of premiums for all of the insurance coverages required under this section. Engineer further agrees that for each claim, suit or action made against insurance provided hereunder, with respect to all matters for which the Engineer is responsible hereunder, Engineer shall be solely responsible for all deductibles and self-insured retentions. Any deductibles or self-insured retentions over \$50,000 in the Engineer's insurance must be declared and approved in writing by County in advance.
- **D.** Commencement of Work. Engineer shall not commence any field work under this Contract until he/she/it has obtained all required insurance and such insurance has been approved by County. As further set out below, Engineer shall not allow any subcontractor/subconsultant(s) to commence work to be performed in connection with this Contract until all required insurance has been obtained and approved and such approval shall not be unreasonably withheld. Approval of the insurance by County shall not relieve or decrease the liability of Engineer hereunder.
- **E.** Insurance Company Rating. The required insurance must be written by a company approved to do business in the State or Texas with a financial standing of at least an Arating, as reflected in Best's insurance ratings or by a similar rating system recognized within the insurance industry at the time the policy is issued.
- F. Certification of Coverage. Engineer shall furnish County with a certification of coverage issued by the insurer. Engineer shall not cause any insurance to be canceled nor permit any insurance to lapse. In addition to any other notification requires set forth hereunder, Engineer shall also notify County, within twenty-four (24) hours of receipt, of any notices of expiration, cancellation, non-renewal, or material change in coverage it receives from its insurer.
- **G. No Arbitration.** It is the intention of the County and agreed to and hereby acknowledged by the Engineer, that no provision of this Contract shall be construed to require the County to submit to mandatory arbitration in the settlement of any claim, cause of action or dispute, except as specifically required in direct connection with an insurance claim or threat of claim under an insurance policy required hereunder or as may be required by law or a court of law with jurisdiction over the provisions of this Contract.
- H. Subcontractor/Subconsultant's Insurance. Without limiting any of the other obligations or liabilities of Engineer, Engineer shall require each subcontractor/subconsultant performing work under this Contract (to the extent a subcontractor/subconsultant is allowed by County) to maintain during the term of this Contract, at the subcontractor/subconsultant's own expense, the same stipulated minimum insurance required in this Article above, including the required provisions and additional policy conditions as shown below in this Article.

Engineer shall obtain and monitor the certificates of insurance from each subcontractor/subconsultant in order to assure compliance with the insurance requirements. Engineer must retain the certificates of insurance for the duration of this Contract, and shall have the responsibility of enforcing these insurance requirements among its subcontractor/subconsultants. County shall be entitled, upon request and without expense, to receive copies of these certificates of insurance.

- **I. Insurance Policy Endorsements.** Each insurance policy shall include the following conditions by endorsement to the policy:
 - 1. County shall be notified thirty (30) days prior to the expiration, cancellation, non-renewal or any material change in coverage, and such notice thereof shall be given to County by certified mail to:

Hays County Auditor c/o: Vickie G. Dorsett 712 S. Stagecoach Trail, Suite 1071 San Marcos, Texas 78666

With copy to: HNTB Corporation

Attn: Michael Weaver 701 Brazos, Suite 450 Austin, Texas 78701

- 2. The policy clause "Other Insurance" shall not apply to any insurance coverage currently held by County, to any such future coverage, or to County's Self-Insured Retentions of whatever nature.
- J. Cost of Insurance. The cost of all insurance required herein to be secured and maintained by Engineer shall be borne solely by Engineer, with certificates of insurance evidencing such minimum coverage in force to be filed with County. Such Certificates of Insurance are evidenced as **Exhibit F** herein entitled "Certificates of Insurance."

ARTICLE 26 COPYRIGHTS

County shall have the royalty-free, nonexclusive and irrevocable right to reproduce, publish or otherwise use, and to authorize others to use, any reports developed by Engineer for governmental purposes.

ARTICLE 27 SUCCESSORS AND ASSIGNS

This Contract shall be binding upon and inure to the benefit of the parties hereto, their

successors, lawful assigns, and legal representatives. Engineer may not assign, sublet or transfer any interest in this Contract, in whole or in part, by operation of law or otherwise, without obtaining the prior written consent of County.

ARTICLE 28 SEVERABILITY

In the event any one or more of the provisions contained in this Contract shall for any reason be held to be invalid, illegal or unenforceable in any respect, then such invalidity, illegality or unenforceability shall not affect any other provision thereof and this Contract shall be construed as if such invalid, illegal or unenforceable provision had never been contained herein.

ARTICLE 29 PRIOR AGREEMENTS SUPERSEDED

This Contract constitutes the sole agreement of the parties hereto, and supersedes any prior understandings or written or oral contracts between the parties respecting the subject matter defined herein. This Contract may only be amended or supplemented by mutual agreement of the parties hereto in writing.

ARTICLE 30 ENGINEER'S ACCOUNTING RECORDS

Engineer agrees to maintain, for a period of three (3) years after final payment under this Contract, detailed records identifying each individual performing the Engineering Services, the date or dates the services were performed, the applicable hourly rates, the total amount billed for each individual and the total amount billed for all persons, records of reimbursable costs and expenses of other providers and provide such other details as may be requested by the County Auditor for verification purposes. Engineer agrees that County or its duly authorized representatives shall, until the expiration of three (3) years after final payment under this Contract, have access to and the right to examine and photocopy any and all books, documents, papers and records of Engineer which are directly pertinent to the services to be performed under this Contract for the purposes of making audits, examinations, excerpts, and transcriptions. Engineer further agrees that County shall have access during normal working hours to all necessary Engineer facilities and shall be provided adequate and appropriate work space in order to conduct audits in compliance with the provisions of this section. County shall give Engineer reasonable advance notice of intended audits.

ARTICLE 31 NOTICES

All notices to either party by the other required under this Contract shall be personally delivered or mailed to such party at the following respective addresses:

County: Hays County Judge

111 E. San Antonio Street, Suite 300

San Marcos, Texas 78666

With copy to: HNTB Corporation

701 Brazos, Suite 450 Austin, Texas 78701 Attn: Michael Weaver

and to: Office of General Counsel

Hays County

111 E. San Antonio Street, Room 202

San Marcos, Texas 78666

Engineer: Howard Lyons, P.E.

Pape-Dawson Engineers, Inc.

10801 N. MoPac Expwy., Bldg. 3, Ste. 200

Austin, Texas 78759

ARTICLE 32 GENERAL PROVISIONS

- A. Time is of the Essence. Subject to Article 3 hereof, Engineer understands and agrees that time is of the essence and that any failure of Engineer to complete the Engineering Services for each phase of this Contract within the agreed work schedule set out in the applicable Work Authorization may constitute a material breach of this Contract. Engineer shall be fully responsible for his/her/its delays or for failures to use his/her/its reasonable efforts in accordance with the terms of this Contract and the Engineer's standard of performance as defined herein. Where damage is caused to County due to Engineer's negligent failure to perform County may accordingly withhold, to the extent of such damage, Engineer's payments hereunder without waiver of any of County's additional legal rights or remedies.
- **B.** Force Majeure. Neither County nor Engineer shall be deemed in violation of this Contract if prevented from performing any of their obligations hereunder by reasons for which they are not responsible or circumstances beyond their control. However, notice of such impediment or delay in performance must be timely given, and all reasonable efforts undertaken

to mitigate its effects.

- C. Enforcement and Venue. This Contract shall be enforceable in San Marcos, Hays County, Texas, and if legal action is necessary by either party with respect to the enforcement of any or all of the terms or conditions herein, exclusive venue for same shall lie in Hays County, Texas. This Contract shall be governed by and construed in accordance with the laws and court decisions of the State of Texas excluding, however, its choice of law rules.
- **D.** Standard of Performance. The standard of care for all professional engineering, consulting and related services performed or furnished by Engineer and its employees under this Contract will be the care and skill ordinarily used by members of Engineer's profession practicing under the same or similar circumstances at the same time and in the same locality.
- E. Opinion of Probable Cost. Any opinions of probable Project cost or probable construction cost provided by Engineer are made on the basis of information available to Engineer and on the basis of Engineer's experience and qualifications and represents its judgment as an experienced and qualified professional engineer. However, since Engineer has no control over the cost of labor, materials, equipment or services furnished by others, or over the contractor(s') methods of determining prices, or over competitive bidding or market conditions, Engineer does not guarantee that proposals, bids or actual Project or construction cost will not vary from opinions of probable cost Engineer prepares.
- **F. Opinions and Determinations.** Where the terms of this Contract provide for action to be based upon opinion, judgment, approval, review, or determination of either party hereto, such terms are not intended to be and shall never be construed as permitting such opinion, judgment, approval, review, or determination to be arbitrary, capricious, or unreasonable.
- G. Reports of Accidents. Within 24 hours after Engineer becomes aware of the occurrence of any accident or other event which results in, or might result in, injury to the person or property of any third person (other than an employee of the Engineer), whether or not it results from or involves any action or failure to act by the Engineer or any employee or agent of the Engineer and which arises in any manner from the performance of this Contract, the Engineer shall send a written report of such accident or other event to the County, setting forth a full and concise statement of the facts pertaining thereto. The Engineer shall also immediately send the County a copy of any summons, subpoena, notice, or other documents served upon the Engineer, its agents, employees, or representatives, or received by it or them, in connection with any matter before any court arising in any manner from the Engineer's performance of work under this Contract.
- **H. Gender, Number and Headings.** Words of any gender used in this Contract shall be held and construed to include any other gender, and words in the singular number shall be held to include the plural, unless the context otherwise requires. The headings and section numbers are for convenience only and shall not be considered in interpreting or construing this Contract.
- I. Construction. Each party hereto acknowledges that it and its counsel have reviewed this Contract and that the normal rules of construction are not applicable and there will

be no presumption that any ambiguities will be resolved against the drafting party in the interpretation of this Contract.

- **J. Independent Contractor Relationship.** Both parties hereto, in the performance of this Contract, shall act in an individual capacity and not as agents, employees, partners, joint ventures or associates of one another. The employees or agents of one party shall not be deemed or construed to be the employees or agents of the other party for any purposes whatsoever.
- **K.** No Waiver of Immunities. Nothing in this Contract shall be deemed to waive, modify or amend any legal defense available at law or in equity to County, its past or present officers, employees, or agents or employees, nor to create any legal rights or claim on behalf of any third party. County does not waive, modify, or alter to any extent whatsoever the availability of the defense of governmental immunity under the laws of the State of Texas and of the United States.
- L. Texas Public Information Act. To the extent, if any, that any provision in this Contract is in conflict with Tex. Gov't Code 552.001 et seq., as amended (the "Public Information Act"), the same shall be of no force or effect. Furthermore, it is expressly understood and agreed that County, its officers and employees may request advice, decisions and opinions of the Attorney General of the State of Texas in regard to the application of the Public Information Act to any items or data furnished to County as to whether or not the same are available to the public. It is further understood that County's officers and employees shall have the right to rely on the advice, decisions and opinions of the Attorney General, and that County, its officers and employees shall have no liability or obligation to any party hereto for the disclosure to the public, or to any person or persons, of any items or data furnished to County by a party hereto, in reliance of any advice, decision or opinion of the Attorney General of the State of Texas.
- M. Governing Terms and Conditions. If there is an irreconcilable conflict between the terms and conditions set forth in this Contract or any Contract Amendment and the terms and conditions set forth in any Exhibit, Appendix, Work Authorization or Supplemental Work Authorization to this Contract, the terms and conditions set forth in this Contract or any Contract Amendment shall control over the terms and conditions set forth in any Exhibit, Appendix, Work Authorization or Supplemental Work Authorization to this Contract.
- **N. Meaning of Day.** For purposes of this Contract, all references to a "day" or "days" shall mean a calendar day or calendar days.
- **O.** Appropriation of Funds by County. County believes it has sufficient funds currently available and authorized for expenditure to finance the costs of this Contract. Engineer understands and agrees that County's payment of amounts under this Contract is contingent on the County receiving appropriations or other expenditure authority sufficient to allow the County, in the exercise of reasonable administrative discretion, to continue to make payments under this Contract. It is further understood and agreed by Engineer that County shall have the right to terminate this Contract at the end of any County fiscal year if the governing body of County does not appropriate sufficient funds as determined by County's budget for the fiscal year in question. County may effect such termination by giving written notice of termination to Engineer.

ARTICLE 33 DISPUTE RESOLUTION

Except as otherwise specifically set forth herein, County and Engineer shall work together in good faith to resolve any controversy, dispute or claim between them which arises out of or relates to this Contract, whether stated in tort, contract, statute, claim for benefits, bad faith, professional liability or otherwise ("Claim"). If the parties are unable to resolve the Claim within thirty (30) days following the date in which one party sent written notice of the Claim to the other party, and if a party wishes to pursue the Claim, such Claim shall be addressed through non-binding mediation. A single mediator engaged in the practice of law, who is knowledgeable about subject matter of this Contract, shall be selected by agreement of the parties and serve as the mediator. Any mediation under this Contract shall be conducted in Hays County, Texas. The mediator's fees shall be borne equally between the parties. Such non-binding mediation is a condition precedent to seeking redress in a court of competent jurisdiction, but this provision shall not preclude either party from filing a lawsuit in a court of competent jurisdiction prior to completing a mediation if necessary to preserve the statute of limitations, in which case such lawsuit shall be stayed pending completion of the mediation process contemplated herein. This provision shall survive the termination of the Contract.

ARTICLE 34 EQUAL OPPORTUNITY IN EMPLOYMENT

During the performance of this Contract and to the extent the Project is a federally funded project, Engineer, for itself, its assignees and successors in interest agrees as follows:

- **A.** Compliance with Regulations. The Engineer shall comply with the Regulations relative to nondiscrimination in Federally-assisted programs of the Department of Transportation (hereinafter, "DOT") Title 49, Code of Federal Regulations, Part 21, as they may be amended from time to time, (hereinafter referred to as the Regulations), which are herein incorporated by reference and made a part of this Contract.
- **B.** Nondiscrimination. The Engineer, with regard to the work performed by it during the Contract, shall not discriminate on the grounds of race, color, or national origin in the selection and retention of subcontractors/subconsultants, including procurements of materials and leases of equipment. The Engineer shall not participate either directly or indirectly in the discrimination prohibited by section 21.5 of the Regulations, including employment practices when the contract covers a program set forth in Appendix B of the Regulations.
- C. Solicitations for Subcontracts, Including Procurements of Materials and Equipment. In all solicitations either by competitive bidding or negotiation made by the Engineer for work to be performed under a subcontract, including procurements of materials or leases of equipment, each potential subcontractor/subconsultant or supplier shall be notified by the Engineer of the Engineer's obligations under this Contract and the Regulations relative to nondiscrimination on the grounds of race, color, or national origin.

- **D.** Information and Reports. The Engineer shall provide all information and reports required by the Regulations or directives issued pursuant thereto, and shall permit access to its books, records, accounts, other sources of information, and its facilities as may be determined by the County (referred to in this Article as the "Recipient") or the Texas Department of Transportation to be pertinent to ascertain compliance with such Regulations, orders and instructions. Where any information required of a contractor is in the exclusive possession of another who fails or refuses to furnish this information the Engineer shall so certify to the Recipient, or the Texas Department of Transportation as appropriate, and shall set forth what efforts it has made to obtain the information.
- **E.** Sanctions for Noncompliance. In the event of the Engineer's noncompliance with the nondiscrimination provisions of this contract, the Recipient shall impose such contract sanctions as it or the Texas Department of Transportation may determine to be appropriate, including, but not limited to:
 - 1. withholding of payments to the Engineer under the contract until the Engineer complies, and/or;
 - 2. cancellation, termination or suspension of the Contract, in whole or in part.
- F. Incorporation of Provisions. The Engineer shall include the provisions of Subsections (A) through (F) above in every subcontract, including procurements of materials and leases of equipment, unless exempt by the Regulations, or directives issued pursuant thereto. The Engineer shall take such action with respect to any subcontract or procurement as the Recipient or the Texas Department of Transportation may direct as a means of enforcing such provisions including sanctions for non-compliance: Provided, however, that, in the event a contractor becomes involved in, or is threatened with, litigation with a subcontractor/subconsultant or supplier as a result of such direction, the Engineer may request the Recipient to enter into such litigation to protect the interests of the Recipient, and, in addition, the Engineer may request the United States to enter into such litigation to protect the interests of the United States.

SIGNATORY WARRANTY

The undersigned signatory for Engineer hereby represents and warrants that the signatory is an officer of the organization for which he/she has executed this Contract and that he/she has full and complete authority to enter into this Contract on behalf of the firm. The above-stated representations and warranties are made for the purpose of inducing County to enter into this Contract.

IN WITNESS WHEREOF, County has caused this Contract to be signed in its name by its duly authorized County Judge, as has Engineer, signing by and through its duly authorized representative(s), thereby binding the parties hereto, their successors, assigns and representatives for the faithful and full performance of the terms and provisions hereof, to be effective as of the date of the last party's execution below. NO OFFICIAL, EMPLOYEE, AGENT, OR REPRESENTATIVE OF THE COUNTY HAS ANY AUTHORITY, EITHER EXPRESS OR IMPLIED, TO AMEND, TERMINATE OR MODIFY THIS CONTRACT, EXCEPT PURSUANT TO SUCH EXPRESS AUTHORITY AS MAY BE GRANTED BY THE HAYS COUNTY COMMISSIONERS COURT.

COUNTY

Date: June

By: Ruben Bece	rra, County Judge
Date:	, 20
ENGINEER Pape-Dawson Fr	Reineers, Inc.
By MR	
	Mark A. Ramseur, P.E.

06/23/2020

 $O: \ MARKETING \ PROPOSALS \ LETTERS \ 2020 \ 2006 \ 200622a7 \ (W0783-19) \ (20-02230) \ AUS \ R1\ 51180-00. docx$

22, 2020

LIST OF EXHIBITS ATTACHED

(1) **Exhibit A** Debarment Certification

(2) **Exhibit B** Engineering Services

(3) **Exhibit C** Work Authorization

(4) **Exhibit D** Rate Schedule

(5) **Exhibit E** Certificates of Insurance

EXHIBIT A DEBARMENT CERTIFICATION

STATE OF TEXAS §
COUNTY OF HAYS §

I, the undersigned, being duly sworn or under penalty of perjury under the laws of the United States and the State of Texas, certifies that Engineer and its principals:

- (a) Are not presently debarred, suspended, proposed for debarment, declared ineligible or voluntarily excluded from covered transactions by any federal department or agency:
 - (b) Have not within a three-year period preceding this proposal been convicted of or had a civil judgment rendered against them for commission of fraud or a criminal offense in connection with obtaining, attempting to obtain, or performing a public* transaction or contract under a public transaction; violation of federal or state antitrust statutes or commission of embezzlement, theft, forgery, bribery, falsification or destruction of records, making false statements, or receiving stolen property;
 - (c) Are not presently indicted for or otherwise criminally or civilly charged by a governmental entity* with commission of any of the offenses enumerated in paragraph (1)(b) of this certification;
 - (d) Have not within a three-year period preceding this application/proposal had one or more public transactions* terminated for cause or default; and
 - (e) Have not been disciplined or issued a formal reprimand by any State agency for professional accreditation within the past three years.

Pape-Dawson Engineers, Inc.

Name of Firm

Signature of Certifying Official

Mark A. Ramseur, P.E.

Printed Name of Certifying Official

Managing Principal – Central Texas

Title of Certifying Official

June 22, 2020

Date

(2) Where the PROVIDER is unable to certify to any of the statements in this certification, such PROVIDER shall attach an explanation to this certification.

^{*} federal, state, or local

SUBSCRIBED and sworn to before me the undersigned authority by <u>Mark A. Ramseur</u> the <u>Managing Principal – Central Texas</u> of <u>Pape-Dawson Engineers, Inc.</u>, on behalf of said firm.



Rhonda Karcher Notary Public in and for the State of Texas

My commission expires: September 12, 2022

EXHIBIT B

ENGINEERING SERVICES

General Work Description: Provide engineering services and planning to develop <u>Hays County</u> <u>CE&I On Call RFQ 2020 Q03</u> Planning & Design.

The Engineer may perform the following tasks including, but not limited to, the tasks below as described and detailed in each Work Authorization:

- TASK 01 PROJECT MANAGEMENT AND ADMINISTRATION
- TASK 02 ROADWAY DESIGN AND CONSTRUCTABILITY
- TASK 03 PUBLIC INVOLVEMENT AND ENVIRONMENTAL
- TASK 04 PROJECT SUPERVISION
- TASK 05 SURVEYING
- TASK 06 RIGHT-OF-WAY (ROW) MAPPING
- TASK 07 INSPECTION OF WORK IN PROGRESS AND PROJECT RECORDS
- TASK 08 UTILITY CONSTRUCTION MANAGEMENT AND VERIFICATION
- TASK 09 JOB CONTROL AND QUALITY CONTROL OF MATERIALS
- TASK 10 DESIGN VERIFICATIONS/CHANGES/ALTERATIONS
- TASK 11 FINAL CONSTRUCTION DOCUMENTS
- TASK 12 CONSTRUCTION ENGINEERING NOT OTHERWISE CLASSIFIED



EXHIBIT C

WORK AUTHORIZATION

(To Be Completed and Executed After Contract Execution)

WORK AUTHORIZATION NO PROJECT:
This Work Authorization is made pursuant to the terms and conditions of the Hays County Contract for Engineering Services, being dated, 20 and entered into by and between Hays County, Texas, a political subdivision of the State of Texas, (the "County") and (the "Engineer").
Part1. The Engineer will provide the following Engineering Services set forth in Attachment "B" of this Work Authorization.
Part 2. The maximum amount payable for services under this Work Authorization without modification is
Part 3. Payment to the Engineer for the services established under this Work Authorization shall be made in accordance with the Contract.
Part 4. This Work Authorization shall become effective on the date of final acceptance and full execution of the parties hereto and shall terminate on
Part 5. This Work Authorization does not waive the parties' responsibilities and obligations provided under the Contract.
Part 6. County believes it has sufficient funds currently available and authorized for expenditure to finance the costs of this Work Authorization. Engineer understands and agrees that County's payment of amounts under this Work Authorization is contingent on the County receiving appropriations or other expenditure authority sufficient to allow the County, in the exercise of reasonable administrative discretion, to continue to make payments under this Contract. It is further understood and agreed by Engineer that County shall have the right to terminate this Contract at the end of any County fiscal year if the governing body of County does not appropriate sufficient funds as determined by County's budget for the fiscal year in question. County may

Part 7. This Work Authorization is hereby accepted and acknowledged below.

effect such termination by giving written notice of termination to Engineer.

EXECUTED this day of	, 20
ENGINEER:	COUNTY:
[Insert Company Name HERE]	Hays County, Texas
By:	By:
Signature	Signature
Printed Name	Printed Name
Title	Title
LIST OF ATTACHMENTS	
Attachment A - Services to be Provided by	County
Attachment B - Services to be Provided by	Engineer
Attachment C - Work Schedule	
Attachment D - Fee Schedule	

EXHIBIT D

Fee/Rate Schedule

FEE SCHEDULE SHALL BE INSERTED AT THE TIME OF AGREEMENT/CONTRACT EXECUTION

EXHIBIT E

CERTIFICATES OF INSURANCE

ATTACHED BEHIND THIS PAGE



CERTIFICATE OF LIABILITY INSURANCE

DATE (MWDD/YYYY) 02/20/2020

THIS CERTIFICATE IS ISSUED AS A MATTER OF INFORMATION ONLY AND CONFERS NO RIGHTS UPON THE CERTIFICATE HOLDER. THIS CERTIFICATE DOES NOT AFFIRMATIVELY OR NEGATIVELY AMEND, EXTEND OR ALTER THE COVERAGE AFFORDED BY THE POLICIES BELOW. THIS CERTIFICATE OF INSURANCE DOES NOT CONSTITUTE A CONTRACT BETWEEN THE ISSUING INSURER(S), AUTHORIZED REPRESENTATIVE OR PRODUCER, AND THE CERTIFICATE HOLDER.

IMPORTANT: If the certificate holder is an ADDITIONAL INSURED, the policy(ies) must have ADDITIONAL INSURED provisions or be endorsed. If SUBROGATION IS WAIVED, subject to the terms and conditions of the policy, certain policies may require an endorsement. A statement on this certificate does not confer rights to the certificate holder in lieu of such endorsement(s).

	CER			CONTACT NAME:	Judy Sum	mers				
The B	ank of San Antonio Insurance Group, Inc.			PHONE	(240)92		FAX (A/C, No):	(210)82	2-6027	
900	NW Loop 410, Suite 200			(A/C, No. I E-MAIL ADDRESS	. judy.sumn	ners@thebank	ofsainsurance.com	V. V. V. V. V. V. V. V. V. V. V. V. V. V	- C. A.	
	2 - 2			ADDRESS					NAIC #	
San Antonio TX 78213		INSURER	INSURER(S) AFFORDING COVERAGE INSURER A. Continental Insurance Co				35289			
SUR	ED .			INSURER	Modfessal	Fire Ins. Co of	Hartford	- +	20478	
Pape-Dawson Consulting Engineers, Inc.		INSURER	INSURER B.				20508			
Pape-Dawson Engineers, Inc.			INSURER				- 1			
2000 NW Loop 410		INSURER E :								
San Antonio TX 78213				INSURER F:						
OVE	RAGES CER	TIFICA	TE NUMBER: CL202201				REVISION NUMBER:			
CEF	S IS TO CERTIFY THAT THE POLICIES OF ICATED. NOTWITHSTANDING ANY REQUI ITIFICATE MAY BE ISSUED OR MAY PERT. FLUSIONS AND CONDITIONS OF SUCH PO	REMENT AIN, THE OLICIES	TERM OR CONDITION OF AI INSURANCE AFFORDED BY LIMITS SHOWN MAY HAVE BE	NY CONTRAC THE POLICIE EEN REDUCE	T OR OTHER S DESCRIBE D BY PAID CL	DOCUMENT OF THE PROPERTY OF TH	WITH RESPECT TO WHICH T	HIS		
SR FR	TYPE OF INSURANCE	ADDL SI	JBR IVD POLICY NUMBER		POLICY EFF MM/DD/YYYY)	POLICY EXP (MM/DD/YYYY)	LIMIT			
2	CLAIMS-MADE COCUR	-	SS WVS			EACH OCCURRENCE DAMAGE TO RENTED PREMISES (Ea occurrence)	DAMAGE TO RENTED 500 00			
			A STATE OF THE STA			Assessment of	MED EXP (Any one person) \$ 15,00			
			5099445087		02/28/2020	02/28/2021	PERSONAL & ADV INJURY \$ 1,000			
	GEN'L AGGREGATE LIMIT APPLIES PER:		11/2				GENERAL AGGREGATE \$ 2,0			
F	POLICY PRO- LOC				PRODUCTS - COMP/OP AGG \$ 2,000,		0,000			
B AUTOMOBIL ANY AUTOS HIRED	AUTOMOBILE LIABILITY			02/28/2020		COMBINED SINGLE LIMIT (Ea accident)	s 1,000,000			
	ANY AUTO					02/28/2021	BODILY INJURY (Per person)	s	\$	
	OWNED SCHEDULED AUTOS ONLY		5099445106		02/28/2020		BODILY INJURY (Per accident)	s	S	
					7.20	PROPERTY DAMAGE (Per accident)	\$			
	ACTOCONE!						(2.7.2.2.3.1.0)	\$		
1	WINDRELLA LIAB COCCUR		The same and		renormal to	100	EACH OCCURRENCE \$ 10,0		00,000	
1	EXCESS LIAB CLAIMS-MADE		5099445123	17	02/28/2020	02/28/2021	AGGREGATE.	\$ 10,00	00,000	
	DED RETENTION \$ 10,000				100			s		
	ORKERS COMPENSATION						X PER STATUTE ER	12.3711		
	AND EMPLOYERS LIABILITY ANY PROPRIETOR/PARTNER/EXECUTIVE PFICER/MEMBER EXCLUDED? N N/A 5 99445090 1 yes, describe under 1 yes, describe under 1 yes, describe under		E 0044E000		02/28/2020	02/28/2021	E L EACH ACCIDENT	s 1,000	,000	
10			3 33443030	1					,000	
If D							E.L. DISEASE - POLICY LIMIT	\$ 1,000	,000	
(I	Mandatory in NH)						E L. DISEASE - POLICY LIMIT	4.000		

© 1988-2015 ACORD CORPORATION. All rights reserved.

SHOULD ANY OF THE ABOVE DESCRIBED POLICIES BE CANCELLED BEFORE THE EXPIRATION DATE THEREOF, NOTICE WILL BE DELIVERED IN ACCORDANCE WITH THE POLICY PROVISIONS.

James with

ACORD 25 (2016/03)

Office of General County Hays County Courthouse

110 East San Antonio, Ste 202

San Marcos

The ACORD name and logo are registered marks of ACORD

AUTHORIZED REPRESENTATIVE

TX 78666

Additional Named Insureds				
Other Named Insureds				
portest Engineering & Surveying, Enc.				
2410 Parthers, LE				
up—Causan consulting				
FE-LAWSON WASHIERS ILL				
ense consultants, blc				
OFAPPINF (02/2007)	COPYRIGHT 2007, AMS SERVICES INC			

CNA Paramount Excess and Umbrella Liability



Policy

or organization which may be liable to the **Insured** because of injury or damage to which this insurance may also apply; and

vi. will not voluntarily make a payment, except at its own cost, assume any obligation, or incur any expense, other than for first aid, without the Insurer's prior consent.

3. Cooperation

With respect to both Coverage A - Excess Follow Form Liability and Coverage B - Umbrella Liability, the Named Insured will cooperate with the Insurer in addressing all claims required to be reported to the Insurer in accordance with this paragraph O. Notice of Claims/Crisis Management Event/Covered Accident, and refuse, except solely at its own cost, to voluntarily, without the Insurer's approval, make any payment, admit liability, assume any obligation or incur any expense related thereto.

P. Notices

Any notices required to be given by an Insured shall be submitted in writing to the Insurer at the address set forth in the Declarations of this Policy.

O. Other Insurance

If the **Insured** is entitled to be indemnified or otherwise insured in whole or in part for any **damages** or **defense costs** by any valid and collectible **other insurance** for which the **Insured** otherwise would have been indemnified or otherwise insured in whole or in part by this Policy, the limits of insurance specified in the Declarations of this Policy shall apply in excess of, and shall not contribute to a **claim**, **incident** or such event covered by such **other insurance**.

With respect to Coverage A - Excess Follow Form Liability only, if:

- a. the Named Insured has agreed in writing in a contract or agreement with a person or entity that this insurance would be primary and would not seek contribution from any other insurance available:
- b. Underlying Insurance includes that person or entity as an additional insured; and
- Underlying Insurance provides coverage on a primary and noncontributory basis as respects that
 person or entity:

then this insurance is primary to and will not seek contribution from any insurance policy where that person or entity is a named insured.

R. Premium

All premium charges under this Policy will be computed according to the Insurer's rules and rating plans that apply at the inception of the current **policy period**. Premium charges may be paid to the Insurer or its authorized representative.

S. In Rem Actions

A quasi *in rem* action against any vessel owned or operated by or for a **Named Insured**, or chartered by or for a **Named Insured**, will be treated in the same manner as though the action were *in personam* against the **Named Insured**.

T. Separation of Insureds

Except with respect to the limits of insurance, and any rights or duties specifically assigned in this Policy to the First Named Insured, this insurance applies:

- 1. as if each Named Insured were the only Named Insured; and
- 2. separately to each Insured against whom a claim is made.

U. Transfer of Interest

Form No: CNA75504XX (03-2015)

Policy Page: 21 of 32

Underwriting Company: The Continental Insurance Company, 151 N Franklin St, Chicago, IL 80806

Policy No: CUE 5099445123 Policy Effective Date: 02/28/2020

Policy Page: 33 of 56

Copyright CNA All Rights Reserved.



Workers Compensation And Employers Liability Insurance

Policy Endorsement



TEXAS WAIVER OF OUR RIGHT TO RECOVER FROM OTHERS ENDORSEMENT

This endorsement applies only to the insurance provided by the policy because Texas is shown in Item 3.A. of the Information Page.

We have the right to recover our payments from anyone liable for an injury covered by this policy. We will not enforce our right against the person or organization named in the Schedule, but this waiver applies only with respect to bodily injury arising out of the operations described in the Schedule where you are required by a written contract to obtain this waiver from us.

This endorsement shall not operate directly or indirectly to benefit anyone not named in the Schedule.

The premium for this endorsement is shown in the Schedule.

Schedule

1. Specific Waiver

Name of person or organization

X Blanket Waiver

Any person or organization for whom the Named Insured has agreed by written contract to furnish this waiver.

- 2. Operations: All Texas Operations
- 3. Premium:

The premium charge for this endorsement shall be 2% percent of the premium developed on payroll in connection with work performed for the above person(s) or organization(s) arising out of the operations described.

4. Advance Premium: Refer to Schedule of Operations

All other terms and conditions of the policy remain unchanged.

This endorsement, which forms a part of and is for attachment to the policy issued by the designated Insurers, takes effect on the Policy Effective Date of said policy at the hour stated in said policy, unless another effective date (the Endorsement Effective Date) is shown below, and expires concurrently with said policy unless another expiration date is shown below.

Form No: WC 42 03 04 B (06-2014) Endorsement Effective Date: Endorsement No: 8; Page: 1 of 1

Endorsement Expiration Date:

Underwriting Company: Valley Forge Insurance Company, 151 N Franklin St, Chicago, IL 60606

Policy No: WC 5 99445090 Policy Effective Date: 02/28/2020 Policy Page: 40 of 44

Copyright 2014 National Council on Compensation Insurance, Inc. All Rights Reserved.



Workers Compensation And Employers Liability Insurance

Policy Endorsement

In this part, "our manuals" means manuals approved or prescribed by the Texas Department of Insurance.

C. Remuneration

Number 2 is amended to read:

All other persons engaged in work that would make us liable under Part One (Workers Compensation Insurance) of this policy. This paragraph 2 will not apply if you give us proof that the employers of these persons lawfully secured workers compensation insurance.

E. Final Premium

Number 2 is amended to read:

If you cancel, final premium will be calculated pro rata based on the time this policy was in force. Final premium will not be less than the pro rata share of the minimum premium.

PART SIX-CONDITIONS

A. Inspection is amended by adding this sentence:

Your failure to comply with the safety recommendations made as a result of an inspection may cause the policy to be canceled by us.

C. Transfer of Your Rights and Duties is amended to read:

Your rights and duties under this policy may not be transferred without our written consent. If you die, coverage will be provided for your surviving spouse or your legal representative. This applies only with respect to their acting in the capacity as an employer and only for the workplaces listed in Items 1 and 4 on the Information Page.

- D. Cancelation is amended to read:
 - You may cancel this policy. You must mail or deliver advance notice to us stating when the cancelation is to take effect.
 - We may cancel this policy. We may also decline to renew it. We must give you written notice of
 cancelation or nonrenewal. That notice will be sent certified mail or delivered to you in person. A copy
 of the written notice will be sent to the Texas Department of Insurance—Division of Workers'
 Compensation.
 - 3. Notice of cancelation or nonrenewal must be sent to you not later than the 30th day before the date on which the cancelation or nonrenewal becomes effective, except that we may send the notice not later than the 10th day before the date on which the cancelation or nonrenewal becomes effective if we cancel or do not renew because of:
 - a. Fraud in obtaining coverage;
 - b. Misrepresentation of the amount of payroll for purposes of premium calculation;
 - c. Failure to pay a premium when payment was due;
 - d. An increase in the hazard for which you seek coverage that results from an action or omission and that would produce an increase in the rate, including an increase because of failure to comply with reasonable recommendations for loss control or to comply within a reasonable period with recommendations designed to reduce a hazard that is under your control;
 - A determination by the Commissioner of Insurance that the continuation of the policy would place
 us in violation of the law, or would be hazardous to the interests of subscribers, creditors, or the
 general public.

Form No: WC 42 03 01 H (07-2016) Endorsement Effective Date:

Endorsement Expiration Date:

Policy No: WC 5 99445090 Policy Effective Date: 02/28/2020 Policy Page: 36 of 44

Endorsement No; 6; Page: 2 of 4 Underwriting Company: Valley Forge Insurance Company, 151 N Franklin St, Chicago, IL 60606

Copyright 2015 National Council on Compensation Insurance, Inc. All Rights Reserved.



Architects, Engineers and Surveyors General Liability **Extension Endorsement**

It is understood and agreed that this endorsement amends the COMMERCIAL GENERAL LIABILITY COVERAGE PART as follows. If any other endorsement attached to this policy amends any provision also amended by this endorsement, then that other endorsement controls with respect to such provision, and the changes made by this endorsement with respect to such provision do not apply.

TAB	LE C	F C	ONT	ENTS

- 1. Additional Insureds
- 2. Additional Insured Primary And Non-Contributory To Additional Insured's Insurance
- 3. Additional Insured Extended Coverage
- 4. Boats
- 5. Bodily Injury Expanded Definition
- 6. Broad Knowledge of Occurrence/ Notice of Occurrence
- 7. Broad Named Insured
- 8. Contractual Liability Railroads
- 9. Estates, Legal Representatives and Spouses
- 10. Expected Or Intended Injury Exception for Reasonable Force
- 11. General Aggregate Limits of Insurance Per Location
- 12. In Rem Actions
- 13. Incidental Health Care Malpractice Coverage
- 14. Joint Ventures/Partnership/Limited Liability Companies
- 15. Legal Liability Damage To Premises
- 16. Liquor Liability
- 17. Medical Payments
- 18. Non-owned Aircraft Coverage
- 19. Non-owned Watercraft
- 20. Personal And Advertising Injury Discrimination or Humiliation
- 21. Personal And Advertising Injury Contractual Liability
- 22. Property Damage Elevators
- 23. Retired Partners, Members, Directors And Employees
- 24. Supplementary Payments
- 25. Unintentional Failure To Disclose Hazards
- 26. Waiver of Subrogation Blanket
- 27. Wrap-Up Extension: OCIP, CCIP or Consolidated (Wrap-Up) Insurance Programs

CNA74858XX (1-15)

Page 1 of 18

CONTINENTAL CASUALTY COMPANY

Insured Name: PAPE DAWSON CONSULTING ENGINEERS, INC.

Policy No: 5099445087

Endorsement No:

Effective Date: 02/28/2020





Architects, Engineers and Surveyors General Liability **Extension Endorsement**

1. ADDITIONAL INSUREDS

- WHO IS AN INSURED is amended to include as an Insured any person or organization described in paragraphs A. through I. below whom a Named Insured is required to add as an additional insured on this Coverage Part under a written contract or written agreement, provided such contract or agreement:
 - (1) is currently in effect or becomes effective during the term of this Coverage Part; and
 - (2) was executed prior to:
 - (a) the bodily injury or property damage; or
 - (b) the offense that caused the personal and advertising injury,

for which such additional insured seeks coverage.

- b. However, subject always to the terms and conditions of this policy, including the limits of insurance, the Insurer will not provide such additional insured with:
 - (1) a higher limit of insurance than required by such contract or agreement; or
 - (2) coverage broader than required by such contract or agreement, and in no event broader than that described by the applicable paragraph A. through I. below.

Any coverage granted by this endorsement shall apply only to the extent permissible by law.

A. Controlling Interest

Any person or organization with a controlling interest in a Named Insured, but only with respect to such person or organization's liability for bodily injury, property damage or personal and advertising injury arising out of:

- 1. such person or organization's financial control of a Named Insured; or
- premises such person or organization owns, maintains or controls while a Named Insured leases or occupies such premises;

provided that the coverage granted by this paragraph does not apply to structural alterations, new construction or demolition operations performed by, on behalf of, or for such additional insured.

B. Co-owner of Insured Premises

A co-owner of a premises co-owned by a Named Insured and covered under this insurance but only with respect to such co-owner's liability for bodily injury, property damage or personal and advertising injury as co-owner

C. Engineers, Architects or Surveyors Engaged By You

An architect, engineer or surveyor engaged by the Named Insured, but only with respect to liability for bodily injury, property damage or personal and advertising injury caused in whole or in part by the Named Insured's acts or omissions, or the acts or omissions of those acting on the Named Insured's behalf:

- in connection with the Named Insured's premises; or
- b. in the performance of the Named Insured's ongoing operations.

But the coverage hereby granted to such additional insureds does not apply to bodily injury, property damage or personal and advertising injury arising out of the rendering of or failure to render any professional services by, on behalf of, or for the Named Insured, including but not limited to:

CNA74858XX (1-15)

Page 2 of 18

CONTINENTAL CASUALTY COMPANY

Insured Name: PAPE DAWSON CONSULTING ENGINEERS, INC.

Policy No: 5099445087

Endorsement No: Effective Date: 02/28/2020



Architects, Engineers and Surveyors General Liability **Extension Endorsement**

- 1. the preparing, approving, or failing to prepare or approve, maps, shop drawings, opinions, reports, surveys, field orders, change orders or drawings and specifications; or
- 2. supervisory, inspection, architectural or engineering activities.

D. Lessor of Equipment

Any person or organization from whom a Named Insured leases equipment, but only with respect to liability for bodily injury, property damage or personal and advertising injury caused, in whole or in part, by the Named Insured's maintenance, operation or use of such equipment, provided that the occurrence giving rise to such bodily injury, property damage or the offense giving rise to such personal and advertising injury takes place prior to the termination of such lease.

E. Lessor of Land

Any person or organization from whom a Named Insured leases land but only with respect to liability for bodily injury, property damage or personal and advertising injury arising out of the ownership, maintenance or use of such land, provided that the occurrence giving rise to such bodily injury, property damage or the offense giving rise to such personal and advertising injury takes place prior to the termination of such lease. The coverage granted by this paragraph does not apply to structural alterations, new construction or demolition operations performed by, on behalf of, or for such additional insured.

F. Lessor of Premises

An owner or lessor of premises leased to the Named Insured, or such owner or lessor's real estate manager, but only with respect to liability for bodily injury, property damage or personal and advertising injury arising out of the ownership, maintenance or use of such part of the premises leased to the Named Insured, and provided that the occurrence giving rise to such bodily injury or property damage, or the offense giving rise to such personal and advertising injury, takes place prior to the termination of such lease. The coverage granted by this paragraph does not apply to structural alterations, new construction or demolition operations performed by, on behalf of, or for such additional insured.

G. Mortgagee, Assignee or Receiver

A mortgagee, assignee or receiver of premises but only with respect to such mortgagee, assignee or receiver's liability for bodily injury, property damage or personal and advertising injury arising out of the Named Insured's ownership, maintenance, or use of a premises by a Named Insured.

The coverage granted by this paragraph does not apply to structural alterations, new construction or demolition operations performed by, on behalf of, or for such additional insured.

H. State or Governmental Agency or Subdivision or Political Subdivisions - Permits

A state or governmental agency or subdivision or political subdivision that has issued a permit or authorization but only with respect to such state or governmental agency or subdivision or political subdivision's liability for bodily injury, property damage or personal and advertising injury arising out of:

- 1. the following hazards in connection with premises a Named Insured owns, rents, or controls and to which this insurance applies:
 - the existence, maintenance, repair, construction, erection, or removal of advertising signs, awnings, canopies, cellar entrances, coal holes, driveways, manholes, marquees, hoistaway openings, sidewalk vaults, street banners, or decorations and similar exposures; or
 - the construction, erection, or removal of elevators; or
 - c. the ownership, maintenance or use of any elevators covered by this insurance; or

CNA74858XX (1-15)

Page 3 of 18

CONTINENTAL CASUALTY COMPANY

Insured Name: PAPE DAWSON CONSULTING ENGINEERS, INC.

Policy No: 5099445087 Endorsement No:

Effective Date: 02/28/2020







Architects, Engineers and Surveyors General Liability **Extension Endorsement**

the permitted or authorized operations performed by a Named Insured or on a Named Insured's behalf.

The coverage granted by this paragraph does not apply to:

- a. Bodily injury, property damage or personal and advertising injury arising out of operations performed for the state or governmental agency or subdivision or political subdivision; or
- Bodily injury or property damage included within the products-completed operations hazard.

With respect to this provision's requirement that additional insured status must be requested under a written contract or agreement, the Insurer will treat as a written contract any governmental permit that requires the Named Insured to add the governmental entity as an additional insured.

Trade Show Event Lessor

- 1. With respect to a Named Insured's participation in a trade show event as an exhibitor, presenter or displayer, any person or organization whom the Named Insured is required to include as an additional insured, but only with respect to such person or organization's liability for bodily injury, property damage or personal and advertising injury caused by:
 - a. the Named Insured's acts or omissions; or
 - b. the acts or omissions of those acting on the Named Insured's behalf,

in the performance of the Named Insured's ongoing operations at the trade show event premises during the trade show event.

The coverage granted by this paragraph does not apply to bodily injury or property damage included within the products-completed operations hazard.

2. ADDITIONAL INSURED - PRIMARY AND NON-CONTRIBUTORY TO ADDITIONAL INSURED'S INSURANCE

The Other Insurance Condition in the COMMERCIAL GENERAL LIABILITY CONDITIONS Section is amended to add the following paragraph:

If the Named Insured has agreed in writing in a contract or agreement that this insurance is primary and noncontributory relative to an additional insured's own insurance, then this insurance is primary, and the Insurer will not seek contribution from that other insurance. For the purpose of this Provision 2., the additional insured's own insurance means insurance on which the additional insured is a named insured. Otherwise, and notwithstanding anything to the contrary elsewhere in this Condition, the insurance provided to such person or organization is excess of any other insurance available to such person or organization.

3. ADDITIONAL INSURED - EXTENDED COVERAGE

When an additional insured is added by this or any other endorsement attached to this Coverage Part, WHO IS AN INSURED is amended to make the following natural persons Insureds.

If the additional insured is:

- a. An individual, then his or her spouse is an Insured;
- b. A partnership or joint venture, then its partners, members and their spouses are Insureds;
- c. A limited liability company, then its members and managers are Insureds; or
- d. An organization other than a partnership, joint venture or limited liability company, then its executive officers, directors and shareholders are Insureds;

CNA74858XX (1-15)

Page 4 of 18

CONTINENTAL CASUALTY COMPANY

Insured Name: PAPE DAWSON CONSULTING ENGINEERS, INC.

Policy No: 5099445087

Endorsement No:

Effective Date: 02/28/2020



Architects, Engineers and Surveyors General Liability Extension Endorsement

by the indemnitee at the Insurer's request will be paid as **defense costs**. Such payments will not be deemed to be **damages** for **personal and advertising injury** and will not reduce the limits of insurance.

C. This PERSONAL AND ADVERTISING INJURY - LIMITED CONTRACTUAL LIABILITY Provision does not apply if Coverage B –Personal and Advertising Injury Liability is excluded by another endorsement attached to this Coverage Part

This PERSONAL AND ADVERTISING INJURY - CONTRACTUAL LIABILITY Provision does not apply to any person or organization who otherwise qualifies as an additional insured on this Coverage Part.

22. PROPERTY DAMAGE - ELEVATORS

- A. Under COVERAGES, Coverage A Bodily Injury and Property Damage Liability, the paragraph entitled Exclusions is amended such that the Damage to Your Product Exclusion and subparagraphs (3), (4) and (6) of the Damage to Property Exclusion do not apply to property damage that results from the use of elevators.
- B. Solely for the purpose of the coverage provided by this PROPERTY DAMAGE ELEVATORS Provision, the Other Insurance conditions is amended to add the following paragraph:

This insurance is excess over any of the other insurance, whether primary, excess, contingent or on any other basis that is Property insurance covering property of others damaged from the use of elevators.

23. RETIRED PARTNERS, MEMBERS, DIRECTORS AND EMPLOYEES

WHO IS INSURED is amended to include as Insureds natural persons who are retired partners, members, directors or employees, but only for bodily injury, property damage or personal and advertising injury that results from services performed for the Named Insured under the Named Insured's direct supervision. All limitations that apply to employees and volunteer workers also apply to anyone qualifying as an Insured under this Provision.

24. SUPPLEMENTARY PAYMENTS

The section entitled SUPPLEMENTARY PAYMENTS - COVERAGES A AND B is amended as follows:

- A. Paragraph 1.b. is amended to delete the \$250 limit shown for the cost of bail bonds and replace it with a \$5,000. limit and
- B. Paragraph 1.d. is amended to delete the limit of \$250 shown for daily loss of earnings and replace it with a \$1,000. limit.

25. UNINTENTIONAL FAILURE TO DISCLOSE HAZARDS

If the Named Insured unintentionally fails to disclose all existing hazards at the inception date of the Named Insured's Coverage Part, the Insurer will not deny coverage under this Coverage Part because of such failure.

26. WAIVER OF SUBROGATION - BLANKET

Under CONDITIONS, the condition entitled Transfer Of Rights Of Recovery Against Others To Us is amended to add the following:

The Insurer waives any right of recovery the Insurer may have against any person or organization because of payments the Insurer makes for injury or damage arising out of:

- 1. the Named Insured's ongoing operations; or
- 2. your work included in the products-completed operations hazard.

However, this waiver applies only when the **Named Insured** has agreed in writing to waive such rights of recovery in a written contract or written agreement, and only if such contract or agreement:

CNA74858XX (1-15)

Page 16 of 18

CONTINENTAL CASUALTY COMPANY

Insured Name: PAPE DAWSON CONSULTING ENGINEERS, INC.

Policy No: 5

5099445087

Endorsement No:

Effective Date: 02/28/2020



Blanket Additional Insured - Owners, Lessees or Contractors - with Products-Completed Operations Coverage Endorsement

This endorsement modifies insurance provided under the following:

COMMERCIAL GENERAL LIABILITY COVERAGE PART

It is understood and agreed as follows:

- WHO IS AN INSURED is amended to include as an Insured any person or organization whom you are required by written contract to add as an additional insured on this coverage part, but only with respect to liability for bodily injury, property damage or personal and advertising injury caused in whole or in part by your acts or omissions, or the acts or omissions of those acting on your behalf:
 - A. in the performance of your ongoing operations subject to such written contract; or
 - B. in the performance of your work subject to such written contract, but only with respect to bodily injury or property damage included in the products-completed operations hazard, and only if:
 - 1. the written contract requires you to provide the additional insured such coverage; and
 - 2. this coverage part provides such coverage.
- II. But if the written contract requires:
 - A. additional insured coverage under the 11-85 edition, 10-93 edition, or 10-01 edition of CG2010, or under the 10-01 edition of CG2037; or
 - B. additional insured coverage with "arising out of" language; or
 - C. additional insured coverage to the greatest extent permissible by law;

then paragraph I. above is deleted in its entirety and replaced by the following:

WHO IS AN INSURED is amended to include as an Insured any person or organization whom you are required by written contract to add as an additional insured on this coverage part, but only with respect to liability for bodily injury, property damage or personal and advertising injury arising out of your work that is subject to such written contract

- III. Subject always to the terms and conditions of this policy, including the limits of insurance, the Insurer will not provide such additional insured with:
 - A. coverage broader than required by the written contract; or
 - B. a higher limit of insurance than required by the written contract.
- IV. The insurance granted by this endorsement to the additional insured does not apply to bodily injury, property damage, or personal and advertising injury arising out of:
 - A. the rendering of, or the failure to render, any professional architectural, engineering, or surveying services,
 - the preparing, approving, or failing to prepare or approve maps, shop drawings, opinions, reports, surveys, field orders, change orders or drawings and specifications; and
 - 2. supervisory, inspection, architectural or engineering activities; or
 - B. any premises or work for which the additional insured is specifically listed as an additional insured on another endorsement attached to this coverage part.
- Under COMMERCIAL GENERAL LIABILITY CONDITIONS, the Condition entitled Other Insurance is amended to add the following, which supersedes any provision to the contrary in this Condition or elsewhere in this coverage part

CNA75079XX (10-16)

Page 1 of 2

CONTINENTAL CASUALTY COMPANY

Insured Name: PAPE DAWSON CONSULTING ENGINEERS, INC.

Policy No: 5099445087 Endorsement No: Effective Date: 02/28/2020

Copyright CNA All Rights Reserved. Includes copyrighted material of Insurance Services Office, Inc., with its permission.

0020008750994450872207





Blanket Additional Insured - Owners, Lessees or Contractors - with Products-Completed Operations Coverage Endorsement

Primary and Noncontributory Insurance

With respect to other insurance available to the additional insured under which the additional insured is a named insured, this insurance is primary to and will not seek contribution from such other insurance, provided that a written contract requires the insurance provided by this policy to be:

- 1. primary and non-contributing with other insurance available to the additional insured; or
- 2. primary and to not seek contribution from any other insurance available to the additional insured.

But except as specified above, this insurance will be excess of all other insurance available to the additional insured,

VI. Solely with respect to the insurance granted by this endorsement, the section entitled COMMERCIAL GENERAL LIABILITY CONDITIONS is amended as follows:

The Condition entitled Duties In The Event of Occurrence, Offense, Claim or Suit is amended with the addition of the following:

Any additional insured pursuant to this endorsement will as soon as practicable:

- 1. give the Insurer written notice of any claim, or any occurrence or offense which may result in a claim;
- 2. send the Insurer copies of all legal papers received, and otherwise cooperate with the Insurer in the investigation, defense, or settlement of the claim; and
- make available any other insurance, and tender the defense and indemnity of any claim to any other insurer or self-insurer, whose policy or program applies to a loss that the Insurer covers under this coverage part. However, if the written contract requires this insurance to be primary and non-contributory, this paragraph 3. does not apply to insurance on which the additional insured is a named insured.

The Insurer has no duty to defend or indemnify an additional insured under this endorsement until the Insurer receives written notice of a claim from the additional insured.

VII. Solely with respect to the insurance granted by this endorsement, the section entitled DEFINITIONS is amended to add the following definition:

Written contract means a written contract or written agreement that requires you to make a person or organization an additional insured on this coverage part, provided the contract or agreement:

- A. is currently in effect or becomes effective during the term of this policy; and
- B. was executed prior to:
 - the bodily injury or property damage; or
 - 2. the offense that caused the personal and advertising injury;

for which the additional insured seeks coverage.

Any coverage granted by this endorsement shall apply solely to the extent permissible by law.

All other terms and conditions of the Policy remain unchanged.

This endorsement, which forms a part of and is for attachment to the Policy issued by the designated Insurers, takes effect on the effective date of said Policy at the hour stated in said Policy, unless another effective date is shown below, and expires concurrently with said Policy.

CNA75079XX (10-16)

Page 2 of 2

CONTINENTAL CASUALTY COMPANY

Insured Name: PAPE DAWSON CONSULTING ENGINEERS, INC.

Policy No: 5099445087

Endorsement No:

Effective Date: 02/28/2020



Waiver of Transfer of Rights of Recovery Against Others to the Insurer Endorsement

This endorsement modifies insurance provided under the following:

COMMERCIAL GENERAL LIABILITY COVERAGE PART PRODUCTS/COMPLETED OPERATIONS LIABILITY COVERAGE PART

SCHEDULE

Name Of Person Or Organization:

ANY PERSON OR ORGANIZATION WHOM THE NAMED INSURED HAS AGREED IN WRITING IN A CONTRACT OR AGREEMENT TO WAIVE SUCH RIGHTS OF RECOVERY, BUT ONLY IF SUCH CONTRACT OR AGREEMENT:

1.IS IN EFFECT OR BECOMES EFFECTIVE DURING THE TERM OF THIS COVERAGE PART; AND 2. WAS EXECUTED PRIOR TO THE BODILY INJURY, PROPERTY DAMAGE OR PERSONAL AND ADVERTISING INJURY GIVING RISE TO THE CLAIM.

(Information required to complete this Schedule, if not shown above, will be shown in the Declarations.)

Under COMMERCIAL GENERAL LIABILITY CONDITIONS, it is understood and agreed that the condition entitled Transfer Of Rights Of Recovery Against Others To Us is amended by the addition of the following:

With respect to the person or organization shown in the Schedule above, the Insurer waives any right of recovery the Insurer may have against such person or organization because of payments the Insurer makes for injury or damage arising out of the Named Insured's ongoing operations or your work included in the products-completed operations hazard.

All other terms and conditions of the Policy remain unchanged.

This endorsement, which forms a part of and is for attachment to the Policy issued by the designated Insurers, takes effect on the effective date of said Policy at the hour stated in said Policy, unless another effective date is shown below, and expires concurrently with said Policy.



CNA75008XX (10-16)

Page 1 of 1 CONTINENTAL CASUALTY COMPANY

Insured Name: PAPE DAWSON CONSULTING ENGINEERS, INC.

Policy No: 5099445087 Endorsement No:

Effective Date: 02/28/2020





DESIGNATED INSURED FOR COVERED AUTOS LIABILITY COVERAGE

THIS ENDORSEMENT CHANGES THE POLICY. PLEASE READ IT CAREFULLY.

This endorsement modifies insurance provided under the following:

AUTO DEALERS COVERAGE FORM

BUSINESS AUTO COVERAGE FORM

MOTOR CARRIER COVERAGE FORM

With respect to coverage provided by this endorsement, the provisions of the Coverage Form apply unless modified by this endorsement.

This endorsement identifies person(s) or organization(s) who are "insureds" for Covered Autos Liability Coverage under the Who Is An Insured provision of the Coverage Form. This endorsement does not alter coverage provided in the Coverage Form.

This endorsement changes the policy effective on the inception date of the policy unless another date is indicated below.

Named Insured: PAPE DAWSON CONSULTING ENGINEERS, INC.

Endorsement Effective Date: 02/28/2020

SCHEDULE

Name Of Person(s) Or Organization(s):

ANY PERSON OR ORGANIZATION THAT THE NAMED INSURED IS OBLIGATED TO PROVIDE INSURANCE WHERE REQUIRED BY A WRITTEN CONTRACT OR AGREEMENT IS AN INSURED, BUT ONLY WITH RESPECT TO LEGAL RESPONSIBILITY FOR ACTS OR OMISSIONS OF A PERSON/ORGANIZATION FOR WHOM LIABILITY COVERAGE IS AFFORDED UNDER THIS POLICY

Information required to complete this Schedule, if not shown above, will be shown in the Declarations.

Each person or organization shown in the Schedule is an "insured" for Covered Autos Liability Coverage, but only to the extent that person or organization qualifies as an "insured" under the Who Is An Insured provision contained in Paragraph A.1. of Section II - Covered Autos Liability Coverage in the Business Auto and Motor Carrier Coverage Forms and Paragraph D.2. of Section I - Covered Autos Coverages of the Auto Dealers Coverage Form.

Form No: CA 20 48 10 13 Endorsement Effective Date: Endorsement No: 5; Page: 1 of 1

Endorsement Expiration Date:

Policy No: BUA 5099445106 Policy Effective Date: 02/28/2020 Policy Page: 64 of 235

Underwriting Company: National Fire Insurance Company of Hartford, 151 N Franklin St, Chicago, IL 60606

Copyright Insurance Services Office, Inc., 2011





WAIVER OF TRANSFER OF RIGHTS OF RECOVERY AGAINST OTHERS TO US (WAIVER OF SUBROGATION)

THIS ENDORSEMENT CHANGES THE POLICY. PLEASE READ IT CAREFULLY.

This endorsement modifies insurance provided under the following:

AUTO DEALERS COVERAGE FORM

BUSINESS AUTO COVERAGE FORM

MOTOR CARRIER COVERAGE FORM

With respect to coverage provided by this endorsement, the provisions of the Coverage Form apply unless modified by the endorsement.

This endorsement changes the policy effective on the inception date of the policy unless another date is indicated below.

Named Insured: PAPE DAWSON CONSULTING ENGINEERS, INC.

Endorsement Effective Date: 02/28/2020

SCHEDULE

Name(s) Of Person(s) Or Organization(s):

ANY PERSON OR ORGANIZATION FOR WHOM OR WHICH YOU ARE REQUIRED BY WRITTEN CONTRACT OR AGREEMENT TO OBTAIN THIS WAIVER FROM US. YOU MUST AGREE TO THAT REQUIREMENT PRIOR TO LOSS.

Information required to complete this Schedule, if not shown above, will be shown in the Declarations.

The Transfer Of Rights Of Recovery Against Others To Us condition does not apply to the person(s) or organization(s) shown in the Schedule, but only to the extent that subrogation is waived prior to the "accident" or the "loss" under a contract with that person or organization.

Form No: CA 04 44 10 13 Endorsement Effective Date: Endorsement No: 3; Page: 1 of 1

Endorsement Expiration Date:

Policy No: BUA 5099445106 Policy Effective Date: 02/28/2020 Policy Page: 61 of 235

Underwriting Company: National Fire Insurance Company of Hartford, 151 N Franklin St, Chicago, IL

[©] Copyright Insurance Services Office, Inc., 2011





NOTICE OF CANCELLATION TO CERTIFICATEHOLDERS

It is understood and agreed that:

If you have agreed under written contract to provide notice of cancellation to a party to whom the Agent of Record has issued a Certificate of Insurance, and if we cancel a policy term described on that Certificate of Insurance for any reason other than nonpayment of premium, then notice of cancellation will be provided to such Certificateholders at least 30 days in advance of the date cancellation is effective.

If notice is mailed, then proof of mailing to the last known mailing address of the Certificateholder on file with the Agent of Record will be sufficient to prove notice.

Any failure by us to notify such persons or organizations will not extend or invalidate such cancellation, or impose any liability or obligation upon us or the Agent of Record.

All other terms and conditions of the policy remain unchanged

This endorsement, which forms a part of and is for attachment to the policy issued by the designated Insurers, takes effect on the Policy Effective date of said policy at the hour stated in said policy, unless another effective date (the Endorsement Effective Date) is shown below, and expires concurrently with said policy.

Form No: CNA68021XX (02-2013) Endorsement Effective Date; Endorsement No: 12; Page; 1 of 1

Underwriting Company: National Fire Insurance Company of Hartford, 151 N Franklin St, Chicago, IL

Policy No: BUA 5099445106 Policy Effective Date: 02/28/2020 Policy Page: 78 of 235

Copyright CNA All Rights Reserved.

Endorsement Expiration Date:

Client#: 158373 **PAPEDAWS**

ACORD. **CERTIFICATE OF LIABILITY INSURANCE**

DATE (MM/DD/YYYY) 2/20/2020

FAX (A/C, No): 713-490-4700

THIS CERTIFICATE IS ISSUED AS A MATTER OF INFORMATION ONLY AND CONFERS NO RIGHTS UPON THE CERTIFICATE HOLDER. THIS CERTIFICATE DOES NOT AFFIRMATIVELY OR NEGATIVELY AMEND, EXTEND OR ALTER THE COVERAGE AFFORDED BY THE POLICIES BELOW. THIS CERTIFICATE OF INSURANCE DOES NOT CONSTITUTE A CONTRACT BETWEEN THE ISSUING INSURER(S), AUTHORIZED REPRESENTATIVE OR PRODUCER, AND THE CERTIFICATE HOLDER.

IMPORTANT: If the certificate holder is an ADDITIONAL INSURED, the policy(les) must have ADDITIONAL INSURED provisions or be endorsed. If SUBROGATION IS WAIVED, subject to the terms and conditions of the policy, certain policies may require an endorsement. A statement on this certificate does not confer any rights to the certificate holder in lieu of such endorsement(s). CONTACT Callie Renaud

PHONE (A/C, No, Ext): 713 490-4600 E-MAIL ADDRESS: Callie.Renaud@usi.com

1	713 490-4600				INSURER(S) AFFORDING COVERAGE				NAIC#	
713	490-4600				INSURE	R A : Berkley Insu	rance Company			32603
INSU				4	INSURE	RB:				
l	Pape-Dawson Consulting Engineers, Inc.				INSURE	RC:				
l	2000 NW Loop 410					RD:				
l	San Antonio, TX 78213-4640				INSURE	RE:				
					INSURE	RF:				
COV	ERAGES CEF	RTIFIC	ATE	NUMBER:				REVISION NUMBER:		
IN CE EX	IS IS TO CERTIFY THAT THE POLICIE: DICATED. NOTWITHSTANDING ANY RE RTIFICATE MAY BE ISSUED OR MAY CLUSIONS AND CONDITIONS OF SUCI	QUIRE PERTA I POL	MEN IN, 1 ICIES.	IT, TERM OR CONDITION O THE INSURANCE AFFORDEI . LIMITS SHOWN MAY HAN	F ANY D BY T	CONTRACT OF HE POLICIES N REDUCED	R OTHER DO DESCRIBED I BY PAID CLAI	CUMENT WITH RESPECT TO A	TO WH	ICH THIS
INSR LTR	TYPE OF INSURANCE	INSR	SUBR WVD	POLICY NUMBER		(MM/DD/YYYY)	POLICY EXP (MM/DD/YYYY)	LIMITS	3	
	COMMERCIAL GENERAL LIABILITY							EACH OCCURRENCE	\$	
	CLAIMS-MADE OCCUR							DAMAGE TO RENTED PREMISES (Ea occurrence)	\$	
								MED EXP (Any one person)	\$	
								PERSONAL & ADV INJURY	\$	
ı	GEN'L AGGREGATE LIMIT APPLIES PER:							GENERAL AGGREGATE	\$	
l	POLICY PRO- JECT LOC							PRODUCTS - COMP/OP AGG	\$	
	OTHER:								\$	
	AUTOMOBILE LIABILITY							COMBINED SINGLE LIMIT (Ea accident)	\$	
	ANY AUTO							BODILY INJURY (Per person)	\$	
	OWNED SCHEDULED AUTOS ONLY								\$	
	HIRED AUTOS ONLY NON-OWNED AUTOS ONLY							PROPERTY DAMAGE (Per accident)	\$	
									\$	
	UMBRELLA LIAB OCCUR							EACH OCCURRENCE	\$	
	EXCESS LIAB CLAIMS-MADE							AGGREGATE	\$	
	DED RETENTION \$								\$	
	WORKERS COMPENSATION AND EMPLOYERS' LIABILITY							PER OTH- STATUTE ER		
	ANY PROPRIETOR/PARTNER/EXECUTIVE OFFICER/MEMBER EXCLUDED?	N/A						E.L. EACH ACCIDENT	\$	
l	(Mandatory in NH)							E.L. DISEASE - EA EMPLOYEE	\$	
	If yes, describe under DESCRIPTION OF OPERATIONS below							E.L. DISEASE - POLICY LIMIT		
Α	Professional			AEC903513104		02/28/2020	02/28/2021	\$5,000,000 per claim		
	Liability							\$5,000,000 annl agg	r. ·	
Si	RIPTION OF OPERATIONS / LOCATIONS / VEHI IPPLEMENTAL NAME e-Dawson Consulting Engineers e-Dawson Engineers, Inc.	•) 101, Additional Remarks Sched	ule, may	be attached if mo	ore space is requ	ired)		

CERTIFICATE HOLDER

USI Southwest

9811 Katy Freeway, Suite 500

CANCELLATION

Office of General County **Hays County Courthouse** 110 East San Antonio, Suite 202 San Marcos, TX 78666

SHOULD ANY OF THE ABOVE DESCRIBED POLICIES BE CANCELLED BEFORE THE EXPIRATION DATE THEREOF, NOTICE WILL BE DELIVERED IN ACCORDANCE WITH THE POLICY PROVISIONS.

AUTHORIZED REPRESENTATIVE

© 1988-2015 ACORD CORPORATION. All rights reserved.

ACORD 25 (2016/03) 1 of 1 #S27968205/M27967173

The ACORD name and logo are registered marks of ACORD

Hays County House Bill 89 Verification

I, Mark A. Ramseur	(Person name), the undersigned
representative of (Compa	any or Business name)
Pape-Dav	vson Engineers , Inc.
A CONTRACTOR OF THE PARTY OF TH	(hereafter referred to as company) being an adult over the age of
verify under oath that the	company named-above, under the provisions of Subtitle F, Title 10,
1. Does not boycott	Israel currently; and
2. Will not boycott Is	rael during the term of the contract.
Pursuant to Section 2270.0	01, Texas Government Code:
any action that is in specifically with Isra territory, but does n 2. "Company" means of joint venture, limite including a wholly o	tended to penalize, inflict economic harm on, or limit commercial relations rel, or with a person or entity doing business in Israel or in an Israeli-controlled not include an action made for ordinary business purposes; and a for-profit sole proprietorship, organization, association, corporation, partnership, a partnership, limited liability partnership, or any limited liability company, wned subsidiary, majority-owned subsidiary, parent company or affiliate of those
June 22, 2020	
DATE	SIGNATURE OF COMPANY REPRESENTATIVE
On this the 22nd day o	
(hereafter referred to as company) being an adult over the age of eighteen (18) years of age, after being duly sworn by the undersigned notary, do hereby depose and verify under oath that the company named-above, under the provisions of Subtitle F, Title 10, Government Code Chapter 2270: 1. Does not boycott Israel currently; and 2. Will not boycott Israel during the term of the contract. Pursuant to Section 2270.001, Texas Government Code: 1. "Boycott Israel" means refusing to deal with, terminating business activities with, or otherwise taking any action that is intended to penalize, inflict economic harm on, or limit commercial relations specifically with Israel, or with a person or entity doing business in Israel or in an Israeli-controlled territory, but does not include an action made for ordinary business purposes; and 2. "Company" means a for-profit sole proprietorship, organization, association, corporation, partnership, joint venture, limited partnership, limited liability partnership, or any limited liability company, including a wholly owned subsidiary, majority-owned subsidiary, parent company or affiliate of those entities or business associations that exist to make or profit. SIGNATURE OF COMPANY REPRESENTATIVE On this the 22nd day of June , 20 20 , personally appeared Mark A. Ramseur , the above-named person, who after by me being fully sworn, did swear and confirm that the above is true and correct.	
NOTARY SEAL	NOTARY SIGNATURE
RHONDA KARCHI	lune 22, 2020

CODE OF ETHICS FOR HAYS COUNTY

Public employment is a public trust. It is the policy of Hays County to promote and balance the objective of protecting government integrity and the objective of facilitating the recruitment and retention of personnel needed by Hays County. Such a policy implemented by prescribing essential standards of ethical conduct without creating unnecessary obstacles to entering public services.

Public servants must discharge their duties impartially so as to assure fair competitive access to governmental procurement by responsible contractors. Moreover, they should conduct themselves in such a manner as to foster public confidence in the integrity of the Hays County procurement organization.

To achieve the purpose of this article, it is essential that those doing business with Hays County also observe the ethical standards prescribed here.

- 1. It shall be a breach of ethics to attempt to influence any public employee, elected official or department head to breach the standards of ethical conduct set forth in this code.
- 2. It shall be a breach of ethics for any employee of Hays County or a vendor doing business with the county to participate directly or indirectly in a procurement when the employee or vendor knows that:
 - A. The employee or any member of the employee's immediate family, or household has a substantial financial interest pertaining to the procurement. This means ownership of 10% or more of the company involved and/or ownership of stock or other interest or such valued at \$2500.00 or more.
 - B. A business or organization in which the employee, or any member of the employee's immediate family, has a financial interest pertaining to the procurement.
 - C. Gratuities: It shall be a breach of ethics to offer, give or agree to give any employee of Hays County or for any employee to solicit, demand, accept or agree to accept from a vendor, a gratuity of consequence or any offer of employment in connection with any decision approval, disapproval, recommendation, preparation or any part of a program requirement or purchase request influencing the content of any specification or procurement standard, rendering of advice, investigation, auditing, or in any other advisory capacity in any proceeding or controversy, any particular matter pertaining to any program requirement or a contract or subcontract, or to any solicitation or proposal therefore pending before this government.

- D. Kickbacks: It shall be a breach of ethics for any payment, gratuity or offer of employment to be made by or on behalf of a subcontractor under a contract to the prime contractor or higher tier subcontractor for any contract for Hays County as an inducement for the award of a contract or order.
- E. Contract Clause: The prohibition against gratuities and kickbacks prescribed above shall be conspicuously set forth in every contract and solicitation therefore.
- F. Any effort to influence any employee, elected official, or department head to violate the standards of the code is grounds to void the contract. Please certify, by your signature below, that you understand the ethics policy of Hays County and in no way will attempt to violate the code.

SIGNATURE:	

PRINT NAME & TITLE: Mark A. Ramseur / Managing Principal - Central Texas

COMPANY NAME: Pape-Dawson Engineers, Inc.



Related Party Disclosure Form

Hays County strives to provide financial transparency to its taxpayers. Completion of this form will allow for added transparency into the procurement process by disclosing Vendor relationships with current or former Hays County employees. The existence of a relationship may not present a legal or ethical conflict for a Vendor. However, disclosure will allow for consideration of potential conflicts and/or ways to eliminate conflicts.

A Vendor who Employs any of the following is required to disclose the relationship on this form:

- Current Hays County employee (including elected or appointed official)(Complete Section A)
- Former Hays County employee who has been separated from Hays County for no less than four (4) years (including elected or appointed official) (Complete Section B)
- Person related within the 2nd degree of consanguinity or affinity to either of the above⁽¹⁾ (Complete Section C)

If no known relationships exist, complete Section D.

This form is required to be completed in full and submitted with the proposal package. A submitted proposal package that does not include this completed form will be considered non-responsive and will not be eligible for an award.

Employee Name	Title		
Section B: Former Hays Cou	inty Employee		
Employee Name	Title		Date of Separation from County
Section C: Person Related to	o Current or Former	Hays County Employe	<u>e</u>
Employee or Former Emplo	yee Name	Title	
Name of Related Person		Title	Relationship
Section D: No Known Relati	onships		
If no relationships in accord	lance with the above	e exist or are known to	exist, provide a written explanation below

Attach additional pages if necessary.

	nformation provided is true and complete to the best of my knowledge.
Pape-Dawson Engineers, Inc.	
Name of Vendor	
	DANCE IN LONG CONTRACTOR AND ADDRESS OF THE PARTY OF THE
	Managing Principal – Central Texas
Signature of Certifying Official	Title of Certifying Official
Mark A. Ramseur	June 22, 2020
Printed Name of Certifying Official	Date

⁽¹⁾A degree of relationship is determined under Texas Government Code Chapter 573. (as outlined below)

		Relationship of Cons	sanguinity		
	1st Degree	2nd Degree	3rd Degree*	4th Degree*	
Person	child or parent	grandchild, sister, brother or grand- parent	great-grandchild, niece, nephew, aunt,* uncle* or great-grandparent	great-great- grandchild, grandniece, grandnephew, first cousin, great aunt,* great uncle* or great great-grandparent	

^{*} An aunt, uncle, great aunt or great uncle is related to a person by consanguinity only if he or she is the sibling of the person's parent or grandparent.

	Relationship of A	Affinity
	1st Degree	2nd Degree
Person	spouse, mother-in-law, father-in-law, son-in- law, daughter-in-law, stepson, stepdaughter, stepmother or stepfather	brother-in-law, sister-in-law, spouse's grandparent, spouse's grandchild, grandchild's spouse or spouse of grandparent

[&]quot;Vendor" shall mean any individuals or entity that seeks to enter into a contract with Hays County.

[&]quot;Employs" shall mean any relationship wherein Vendor has made arrangements to compensate an individual, directly or by way of a business organization in which the individual has a sharehold or ownership interest, even if that arrangement is contractual and/or on an hourly-charge basis.

CONFLICT OF INTEREST QUESTIONNAIRE

FORM CIQ

For vendor doing business with local governmental entity

This questionnaire reflects changes made to the law by H.B. 23, 84th Leg., Regular Session.	OFFICE USE ONLY
This questionnaire is being filed in accordance with Chapter 176, Local Government Code, by a vendor who has a business relationship as defined by Section 176.001(1-a) with a local governmental entity and the vendor meets requirements under Section 176.006(a).	Date Received
By law this questionnaire must be filed with the records administrator of the local governmental entity not later than the 7th business day after the date the vendor becomes aware of facts that require the statement to be filed. See Section 176.006(a-1), Local Government Code.	
A vendor commits an offense if the vendor knowingly violates Section 176.006, Local Government Code. An offense under this section is a misdemeanor.	
Name of vendor who has a business relationship with local governmental entity.	
Pape-Dawson Engineers, Inc.	
Check this box if you are filing an update to a previously filed questionnaire. (The law recompleted questionnaire with the appropriate filing authority not later than the 7th busine you became aware that the originally filed questionnaire was incomplete or inaccurate.	ss day after the date on which
Name of local government officer about whom the information is being disclosed.	
Not Applicable	
Name of Officer	
A. Is the local government officer or a family member of the officer receiving or other than investment income, from the vendor? Yes No B. Is the vendor receiving or likely to receive taxable income, other than investmer of the local government officer or a family member of the officer AND the taxable local governmental entity? Yes No	nt income, from or at the direction
Describe each employment or business relationship that the vendor named in Section 1 rother business entity with respect to which the local government officer serves as an ownership interest of one percent or more.	
Check this box if the vendor has given the local government officer or a family member as described in Section 176.003(a)(2)(B), excluding gifts described in Section 176.	of the officer one or more gifts 003(a-1).
	TO COL
	22/2020
organization of version during bearings with the governmental entity	Date

CERTIFICATE OF INTERESTED PARTIES

FORM **1295**

1 of 2

	Complete Nos. 1 - 4 and 6 if there are interested parties. Complete Nos. 1, 2, 3, 5, and 6 if there are no interested parties.	OFFICE USE ONLY CERTIFICATION OF FILING
1	Name of business entity filing form, and the city, state and country of the business entity's place of business.	Certificate Number: 2020-634990
	Pape-Dawson Engineers, Inc. Austin, TX United States	Date Filed:
2	Name of governmental entity or state agency that is a party to the contract for which the form is being filed.	06/22/2020
	Hays County	Date Acknowledged:

Provide the identification number used by the governmental entity or state agency to track or identify the contract, and provide a description of the services, goods, or other property to be provided under the contract.

06/22/2020

Hays County CE&I On Call RFQ 2020 Q03

4 Name of Interested Party	City, State, Country (place of business)	Nature of interest (check applicable)		
		Controlling	Intermediary	
Dawson, Sr., Eugene H.	San Antonio, TX United States	х		
Dawson, Jr., Eugene H.	San Antonio, TX United States	х		
Dawson, III, Eugene H.	San Antonio, TX United States	х		
Dawson, Samuel G.	San Antonio, TX United States	х		
Dawson , Taylor G.	San Antonio, TX United States	х		
Rion, Dennis R.	San Antonio, TX United States	×		
Wood, William R.	San Antonio, TX United States	х		
Cowles, Patrick M.	San Antonio, TX United States	х		
Davis, Steven B.	Dallas, TX United States	х		
Preiss, Robert M.	Houston, TX United States	х		
Ramseur, Mark A.	Austin, TX United States	х		
Gaston, Gilmer D.	San Antonio, TX United States	х		
Tackett, Cara C.	San Antonio, TX United States	×		
Shipman, Chuck	San Antonio, TX United States		×	

CERTIFICATE OF INTERESTED PARTIES FORM 1295 OFFICE USE ONLY Complete Nos. 1 - 4 and 6 if there are interested parties. Complete Nos. 1, 2, 3, 5, and 6 if there are no interested parties. CERTIFICATION OF FILING Name of business entity filing form, and the city, state and country of the business entity's place Certificate Number: of business. 2020-634990 Pape-Dawson Engineers, Inc. Austin, TX United States Date Filed: 06/22/2020 Name of governmental entity or state agency that is a party to the contract for which the form is being filed. Date Acknowledged: Hays County Provide the identification number used by the governmental entity or state agency to track or identify the contract, and provide a description of the services, goods, or other property to be provided under the contract. 06/22/2020 Hays County CE&I On Call RFQ 2020 Q03 Nature of interest Name of Interested Party City, State, Country (place of business) (check applicable) Controlling Intermediary

73 4 4 45						
Check only if t	here is NO Interested Party.					
UNSWORN DE	CLARATION					
My name is	Mark A. Ramseur		, and	my date of birth is _	03/01/19	965
My address is 1	10801 N. MoPac Expwy., Bldg. 3, Ste.	200	Austin	, _TX,_	78759	USA
	(street)		(city)	(state)	(zip code)	(country)
I declare under	penalty of perjury that the foregoing is true and	correct.				
Executed in	Travis	County, State of_	Texas	on the 22nd day	y of June	_, 20_20
		111			(month)	(year
		///	1			
	_	Signatur		gent of contracting b	usiness entity	

AGENDA ITEM REQUEST FORM

Hays County Commissioners Court

Tuesdays at 9:00 AM

Request forms are due in Microsoft Word Format via email by 2:00 p.m. on Wednesday.

AGENDA ITEM

Discussion and possible action to authorize the County Judge to execute Change Order No.4 M&S Engineering, LLC on the Low Water Crossings, Precinct 4 (Bear Creek Pass/Sycamore Creek Road) project as part of the 2016 Road Bond Program.

ITEM TYPE	MEETING DATE	AMOU	INT REQUIRED		
ACTION-ROADS	June 30, 2020	\$0.00			
LINE ITEM NUMBER					
AUDITOR USE ONLY AUDITOR COMMENTS:					
PURCHASING GUIDELINES FOLLOWED: N/A AUDITOR REVIEW: N/A					
REQUESTED BY		SPONSOR	CO-SPONSOR		
Jerry Borcherding, P.E., Transportation Director		SMITH	N/A		

SUMMARY

A change order requesting 74 additional project calendar days on the Low Water Crossing, Precinct 4 (Bear Creek Pass/Sycamore Creek Road) [25-870-034] Road Bond Project due to delays in processing model data due to COVID-19 restrictions limiting staff availability and efficiency.



Hays County Transportation Department Change Order Request Form

Date: <u>June 16, 2020</u>	Pate: June 16, 2020 Contract Performance Date: 12/19/2017					
Project Name: Hays County Low Wat	er Crossings, Precin	nct 4	(Bear Creek	Pass/Sy	camore	Ck. Rd.)
Contract number:						
Contractor/Consultant: M&S Enginee	ering, LLC					
Change Order Number: 4						
Change in Scope Necessitating Chang	ge-Order:					
Experiencing delays in processing mo	odel data due to CO	VID-	19 restrictio	ns limiti	ng staff	availability
and efficiency.						
Attach Supporting Documentation fo	r Change Order to t	this I	Form			
Original Contract Amount:		\$:	109,500.00			
Net Amount of Previously Authorized Change Order:		\$	8,750.00			
Net Amount for this requested change order:		\$	0.00			
Total Contract Amount with all change orders:		<u>\$</u>	118,250.00			
Original Contract Performance Length:		_		120	Days	
Net previous schedule change orders:		_		919	Days	
Net Schedule adjustment requested this change order:				74*	Days	
Total performance days with change orders:		_		993 Days		
	1		. 1.0			
Contractor: Craig Wilson, PE	Sign:	4	Will	Da	te <u>: 06/1</u> 6	5/2020
Hays County:	Sign:		1	Da	te <u>:</u>	
(Hays County Employee-attach to age Court)	enda request form,	CO a	approval cor	ntingent	on Com	missioners



Change in scope necessitating Change-Order (Continued):
Net Schedule Adjustment Requested this Change-Order*:
• * - 74 days requested is calculated from the date of the previous allotted time which ends

June 25, 2020 and has a new termination date of September 7, 2020.

AGENDA ITEM REQUEST FORM

Hays County Commissioners Court

Tuesdays at 9:00 AM

Request forms are due in Microsoft Word Format via email by 2:00 p.m. on Wednesday.

AGENDA ITEM

Discussion and possible action to authorize the County Judge to execute Contract Amendment No. 2 for Doucet & Associates, Inc. for the Old Bastrop Road (Centerpoint Rd to Rattler Rd)/CR 266 project as part of the 2016 Road Bond Program.

ITEM TYPE	MEETIN	G DATE	_	AMOUNT	REQUIRED
ACTION-ROADS	June 30), 2020		\$95,0	00.00
LINE ITEM NUMBER 034-801-522					
AUDITOR USE ONLY AUDITOR COMMENTS:					
PURCHASING GUIDELINES FOLLOWED:	YES A	UDITOR RE	VIEW: MAR	ISOL VILL	ARREAL-ALONZO
REQUESTED BY			SPONSO	R	CO-SPONSOR
Jerry Borcherding, Transportation Director			INGALSBE N/A		N/A

SUMMARY

This Contract Amendment increases the contract compensation cap by \$95,000.00 from \$435,000.00 to \$530,000.00. This will allow for the execution of Supplemental #2 to Work Authorization #1 for the Old Bastrop Road (CR 266) project which authorizes the development of metes and bounds descriptions and sketches for utility easements so that signed and sealed easement plats and descriptions may be provided. This effort will be funded through the 2016 Road Bond Program project number 1-522-034.

CONTRACT AMENDMENT NO. 2 **HAYS COUNTY CONTRACT FOR ENGINEERING SERVICES**

HAYS COUNTY ROAD BOND PROJECT: Old Bastrop Road (Centerpoint Rd to Rattler Rd)/CR 266 ("Project")

THIS CONTRACT AMENDMENT NO. 2 to Hays County Contract for Engineering Services is by and between Hays County, Texas, a political subdivision of the State of Texas, (the "County") and Doucet & Associates, Inc. (the "Engineer") and becomes effective as of the date of the last party's execution below.

WHEREAS, the County and the Engineer executed the Hays County Contract for Engineering Services dated effective February 13, 2018 (the "Contract");

WHEREAS, pursuant to Article 14 of the Contract, the terms of the Contract may be modified by a written fully executed Contract Amendment;

WHEREAS, the "Compensation Cap" under Article 5 of the Contract limits the maximum amount payable under the Contract to \$435,000.00 through Contract Amendment No. 1 executed April 10, 2019; and,

WHEREAS, the Rate Schedule in Exhibit D of the Contract are limited to the rates noted in said Exhibit D; and,

WHEREAS, it has become necessary to amend the Contract.

AGREEMENT

NOW, THEREFORE, premises considered, the County and the Engineer agree that the Contract is amended as follows:

- I. The Compensation Cap under Article 5 of the Contract is hereby increased from \$435,000.00 to \$530,000.00.
- II. The hourly Rates in the original Exhibit D of the Contract are hereby amended as shown in the attached revised Exhibit D (must be attached).

All other terms of the Contract are unchanged and will remain in full force and effect.

IN WITNESS WHEREOF, the County and the Engineer have executed this Contract Amendment, in duplicate, to be effective as of the date of the last party's execution below.

COUNTY:				
By:				
Signature				
Printed Name				
Title				
Date				
	By: Signature			

06/23/2020

TO WORK AUTHORIZATION NO. 1

PROJECT: Old Bastrop Hwy. (Centerpoint Rd. to Rattle Rd.)/CR 266 ("Project")

This Supplemental Work Authorization No. 2 to Work Authorization No. 1 is made pursuant to the terms and conditions of the Hays County Contract for Engineering Services, being dated February 13, 2018 ("Contract") and entered into by and between Hays County, Texas, a political subdivision of the State of Texas, (the "County") and <u>Doucet & Associates, Inc.</u> (the "Engineer").

WHEREAS, the County and the Engineer executed Work Authorization No. 1 dated effective February 13, 2018 (the "Work Authorization"); and a Supplemental No. 1 dated effective <u>April 16, 2019</u>.

WHEREAS, pursuant to Article 14 of the Contract, amendments, changes and modifications to a fully executed Work Authorization shall be made in the form of a Supplemental Work Authorization; and

WHEREAS, it has become necessary to amend, change and modify the Work Authorization.

AGREEMENT

NOW, THEREFORE, premises considered, the County and the Engineer agree that the Work Authorization shall be amended, changed and modified as follows:

- I. The Services to be Provided by the Engineer that were set out in the original Work Authorization are hereby amended, changed and modified as shown in the attached revised Attachment "A".
- II. The Termination Date of the Work Authorization is extended to 12/31/2021.
- III. The maximum amount payable for services under the Work Authorization is hereby increased from \$433,684.00 to \$486,818.40.

Except as otherwise amended by prior or future Supplemental Work Authorizations, all other terms of the Work Authorization are unchanged and will remain in full force and effect.

This Supplemental Work Authorization does not waive the parties' responsibilities and obligations provided under the Contract.

IN WITNESS WHEREOF, the County and the Engineer have executed this Contract Amendment, in duplicate, to be effective as of the date of the last party's execution below.

ENGINEER:	COUNTY:
By: Signature	By:Signature
C. L. Roy MyMer Printed Name	Printed Name
DIVISION MANAGER Title	Title
Co parto	Date
LIST OF ATTACHMENTS	06/23/2020

Attachment A – Additional Services to be Provided by Engineer

Attachment A

BASE SURVEY SCOPE OF SERVICES – SOUTH EASEMENT

PROJECT AREA

The County Road 266 (Old Bastrop Highway) easement survey limits near San Marcos in Hays County begin approximately 500 feet northeast of County Road 233 (Rattler Road) and extend approximately 1.32 miles southwest to 500 feet southwest of County Road 234 (Centerpoint Road).

This survey data and deliverables shall be used for the purpose of preparing <u>twenty-four (24)</u> <u>Easement Parcels on the South side</u> of the proposed ROW.

SERVICES TO BE PROVIDED

The purpose of this task is to provide Hays County with metes and bounds descriptions and sketches for utility easements. All work shall conform to Doucet design specifications, including, but not limited to: field book format, data collection techniques, digital file formats and deliverables. Surveys will conform to TSPS standards and specifications for a Category 1B, Condition II Land Boundary Survey.

Based on our previous ROW and Topographic Surveys, the Surveyor shall:

- 1. Update necessary research to secure ownership records and property deeds affecting the project limits, plot Client provided existing easements.
- 2. Update a project abstract map and perform field reconnaissance to verify right-ofway and intersecting property lines controlling the proposed easement descriptions.
- 3. Prepare easement plats and descriptions for 24 properties adjoining the south CR 266 right-of-way to facilitate utility relocation.

DELIVERABLES:

1. Signed and sealed Easement Plats and Descriptions.

OPTIONAL SERVICES – NORTH EASEMENT

PROJECT AREA

The County Road 266 (Old Bastrop Highway) easement survey limits near San Marcos in Hays County begin approximately 500 feet northeast of County Road 233 (Rattler Road) and extend approximately 1.32 miles southwest to 500 feet southwest of County Road 234 (Centerpoint Road).

This survey data and deliverables shall be used for the purpose of preparing <u>four (4) Easement Parcels on the North side</u> of the proposed ROW.

SERVICES TO BE PROVIDED

The purpose of this task is to provide Hays County with metes and bounds descriptions and sketches for utility easements. All work shall conform to Doucet design specifications, including, but not limited to: field book format, data collection techniques, digital file formats and deliverables. Surveys will conform to TSPS standards and specifications for a Category 1B, Condition II Land Boundary Survey.

Based on our previous ROW and Topographic Surveys, the Surveyor shall:

- 1. Update necessary research to secure ownership records and property deeds affecting the project limits, plot Client provided existing easements.
- 2. Update a project abstract map and perform field reconnaissance to verify right-ofway and intersecting property lines controlling the proposed easement descriptions.
- 3. Prepare easement plats and descriptions for 4 properties adjoining the CR 266 right-of-way to facilitate utility relocation.

DELIVERABLES:

1. Signed and sealed Easement Plats and Descriptions.

EXHIBIT A

Fee/Rate Schedule

FEE SCHEDULE SHALL BE INSERTED AT THE TIME OF AGREEMENT/CONTRACT EXECUTION

AGENDA ITEM REQUEST FORM

Hays County Commissioners Court

Tuesdays at 9:00 AM

Request forms are due in Microsoft Word Format via email by 2:00 p.m. on Wednesday.

AGENDA ITEM

Discussion and possible action to approve Advance Funding Agreement Amendment No. 4 between Hays County and the Texas Department of Transportation (TxDOT) for the Hays County-TxDOT Partnership Program and authorize the County Judge to execute Amendment No. 4 on behalf of Hays County.

ITEM TYPE	MEETING DATE		AMOUI	NT REQUIRED	
ACTION-ROADS	June 30, 2020		\$0.00		
LINE ITEM NUMBER					
	AUDITOR USE ONL	.Y			
AUDITOR COMMENTS:					
PURCHASING GUIDELINES FOLLOWED:	N/A AUDITOR	REVIE	:W: N/A		
REQUESTED BY		_	SPONSOR	CO-SPONSOR	
BORCHERDING			JONES	N/A	
1		1			

SUMMARY

On December 18, 2013, Hays County and the Texas Department of Transportation (TxDOT) entered into an Advance Funding Agreement (AFA) which outlined the roles and fiscal responsibilities of both parties regarding the project development and construction of various roadway improvements included in the Hays County-TxDOT Partnership Program. The AFA was amended on September 12, 2014 to address changes to the RM 12 project; amended on December 16, 2015 to address changes to the I-35 Ramp Reversal project; and amended on November 10, 2017 to address TxDOT assuming responsibility for the environmental clearance task for the FM 150 Corridor Study between RM 2770 and I-35 and the removal of local participation for construction for the I-35 at Posey Road project.

TxDOT and Hays County have determined that TxDOT will fund the construction of FM 2001 West with a portion of the construction funds originally identified for the FM 2001 Corridor between I-35 and SH 21 and apply the remaining construction funds originally identified for the FM 2001 Corridor between I-35 and SH 21 toward the construction of the Robert S. Light Blvd. Extension project. The County's local participation requirement for the FM 2001 Corridor project will no longer include preparation of construction design; design preparation for FM 2001 will be completed under the Hays County 2016 Road Bond Program. Also, the FM 150 Corridor Study between RM 2770 & IH 35 was canceled by mutual agreement and consent of Hays County and TxDOT and TxDOT has agreed to waive any costs were that incurred for the Study.

The AFA Amendment No.4 reflects these determinations and updated project costs. Amending the AFA for these projects will allow for the completion of necessary approvals and the construction funding authorization for the FM 2001 West and Robert S. Light Blvd. Extension projects, which are anticipated to be let for construction by TxDOT in 2021.



A Resolution of the Hays County Commissioners Court
Approving Amendment No. 4 to the Local Transportation Project
Advance Funding Agreement for Strategic Priority Projects On-System between Hays County
and Texas Department of Transportation and Authorizing the County Judge to execute the
Amendment No. 4 on behalf of Hays County

STATE OF TEXAS & S
COUNTY OF HAYS & S

WHEREAS, on December 18, 2013, Hays County and the Texas Department of Transportation (TxDOT) entered into an Advance Funding Agreement (AFA) which outlined the roles and fiscal responsibilities of both parties regarding the project development and construction of various roadway improvements included in the Hays County-TxDOT Partnership Program; and

WHEREAS, on September 12, 2014 the AFA was amended to address changes to the RM 12 project, amended on December 16, 2015 to address changes to the I-35 Ramp Reversal project, amended on November 10, 2017 to address transfer of the environmental clearance task for the FM 150 Corridor Study between RM 2770 and I-35 to TxDOT and the removal of local participation for construction for the I-35 at Posey Road project; and

WHEREAS, the Corridor Study at FM 150 between RM 2770 & IH 35 Project (CSJ 0805-04-028 and 0016-17-013) is canceled by mutual agreement and consent of both parties, Attachment C-6c Project Budget is deleted in its entirety, and the State agrees to waive any costs that incurred for this Corridor Study - CSJ 0805-04-028 and 0016-17-013; and

WHERAS, the Truck Bypass project, CSJ 0914-33-068 is renamed Robert S Light Extension Project; CSJs are added for the adjacent work on FM 2770 (CSJ 3210-01-014) and RM 967 (0016-16-029); the Local Government participation toward design & environmental, right of way and utility coordination is increased; and \$10,000,000.00 is moved from the FM 2001 Project. As a result, Attachment C-2 Project Budget is deleted in its entirety and replaced with Attachment C-2A Project Budget which is made part of the AFA Amendment; and

WHEREAS, for the project FM 2001 Project (CSJ 1776-02-018) the budgets for schematic, environmental, ROW Mapping, Right of Way and Utility coordination are reduced; the budget for PS&E and Construction are deleted; and Hays County is responsible only for 100% of the development costs (schematic, environmental, ROW mapping, Right of Way and Utility coordination); and Attachment C-3 Project Budget is deleted in its entirety and replaced with Attachment C-3A Project Budget which is made part of the AFA Amendment; and

WHEREAS, new project FM 2001 Phase 1 (West), CSJ 1776-02-019, has been added to AFA with Hays County responsible for right of way, utility coordination and PS&E; the State will be responsible for construction funded from the Category 12 of \$6,000,000 which is the remaining amount from \$16,000,000 subtracted by \$10,000,000 as described above; and Attachment C-3B Project Budget has been added and made part of the AFA Amendment; and

WHEREAS, Attachment C-9A Total Budget is deleted in its entirety and replaced with Attachment C-9B Total Budget which is made part of the AFA Amendment; and

WHEREAS, Hays County will responsible for one hundred percent (100%) of the development costs and construction overruns for the FM 2001 Phase 1 (West) project, CSJ 1776-02-019; and

WHEREAS, Hays County will responsible for one hundred percent (100%) of the development costs and construction overruns for the Robert S. Light Blvd. Extension project, CSJ 0914-33-068 and adjacent work on FM 2770 (CSJ 3210-01-014) and RM 967 (0016-16-029); and

WHEREAS, it is the intent of TxDOT and Hays County to memorialize the above in an Amendment to the Advance Funding Agreement;

NOW, THEREFORE, BE IT RESOLVED by the Hays County Commissioners Court:

(a)	Projects On-System provided by the	Advance Funding Agreement for the Texas Department of Transportate the Texas Department of Hays Commended to the Comment No. 4 on behalf of Hays Comment No. 4	Strategic Priority ion and authorizes
	RESOLVED, ORDERED, AND DI	ECLARED thisday of	, 2020.
		Ruben Becerra Vs County Judge	
	Debbie Gonzales Ingalsbe Commissioner, Pct. 1	Mark Jones Commissioner, Pct. 2	
	Lon Shell Commissioner, Pct. 3	Walt Smith Commissioner, Pct. 4	
AT	ΓEST:		
	ne H. Cárdenas rs County Clerk		
Partne	ershin AFA Amend#4 resolution rev5 docx		

CSJ #1776-02-018, 0016-03-103, 0016-02-145, 0914-33-068, 0805-01-020, 0285-03-055, 1776-01-032, 1197-01-019, 0805-04-027, 0016-16-029, 1776-02-019, 3210-01-014 District #14-AUS

Code Chart 64 #50106

Project: Multiple projects County-wide

Federal Highway Administration

CFDA Title: Highway Planning & Construction

CFDA No.: 20.205

Not Research and Development

STATE OF TEXAS §

COUNTY OF TRAVIS §

ADVANCE FUNDING AGREEMENT AMENDMENT #4

THIS AMENDMENT is made by and between the State of Texas, acting through the Texas Department of Transportation, called the State, and the County of Hays, acting by and through its duly authorized officials, called the Local Government.

WITNESSETH

WHEREAS, the State and the Local Government executed a contract on the 18th of December 2013 to effectuate their agreement to design and construct roadway widenings, bridge replacement, and provide corridor studies; and,

WHEREAS, Amendment #1 was executed on the 12th of September 2014 that revised the scope and budget for the RM 12 Project, CSJ 0285-03-055 and revised the budget for the IH-35 and Posey Rd. Project, CSJ 0016-03-103; and

WHEREAS, Amendment #2 was executed on the 16th of December 2015 that revised the scope, limits, and budget for the IH-35 Project, CSJ 0016-02-145; and

WHEREAS, Amendment #3 was executed on the 10th of November 2017 that revised the scope and budget for the IH-35 at Posey Rd. Project, CSJ 0016-03-103; revised the scope, responsibilities and budget for the FM 150 Corridor Study between RM 2770 and IH-35 Project, CSJs 0805-04-028 and 0016-17-013; updated the total estimated participation table of all projects; revised Articles 12, 17 and 22; deleted Article 18; and added Article 23; and

WHEREAS, it has become necessary to amend that contract due to removal of several projects as agreed by both parties, reallocation of funding Category 12 Strategic Priority funds between several projects, and the segmentation of the FM 2001 project, which required shifting of the Category 12 funds.

NOW THEREFORE, in consideration of the premises and of the mutual covenants and agreements of the parties, the State and the Local Government do agree as follows:

CSJ #1776-02-018, 0016-03-103, 0016-02-145, 0914-33-068, 0805-01-020, 0285-03-055, 1776-01-032, 1197-01-019, 0805-04-027, 0016-16-029, 1776-02-019, 3210-01-014 District #14-AUS

Code Chart 64 #50106

Project: Multiple projects County-wide

Federal Highway Administration

CFDA Title: Highway Planning & Construction

CFDA No.: 20.205

Not Research and Development

AGREEMENT

1. Description of Amended Items

- A. **Article 4. Scope of Work** is deleted in its entirety and replaced with the following: The scope of work for this LPAFA is described as multiple projects below combined under one program:
 - Add two-way, left turn lane and shoulders on FM 967 from Cole Springs Road to FM 1626 (CSJ: 1776-01-032);
 - Construction of a new roadway called Robert S Light Extension Project, between IH 35 and FM 1626 (CSJ: 0914-33-068), and adjacent work for FM 2770 (CSJ: 3210-01-014), and RM 967 (CSJ: 0016-16-029);
 - On FM 2001 from IH 35 to SH 21 (CSJ: 1776-02-018) the Local Government will only perform schematic, environmental, ROW mapping, Right of Way and Utility coordination.
 - 4. Add center turn lane and shoulders on FM 150 from Lehman Road to SH 21 (CSJ: 0805-01-020):
 - 5. Replace bridge and approaches at Posey Road and IH 35 (CSJ: 0016-03-103)
 - Corridor study at FM 150 between RR 12 and RM 2770 (CSJs: 1197-01-019 and 0805-04-027);
 - 7. Improve and add shoulders on RM 12 from RM 32 to Wonder World Dr. (CSJ: 0285-03-055); and
 - Construct Northbound ramp configuration on IH 35 from Blanco River to Yarrington Rd. (CSJ: 0016-02-145);
 - On FM 2001 upgrade to four-lanes divided roadway with new traffic signals and pedestrian improvements from Sun Bright Blvd to FM 2001, called FM 2001 Phase 1 (West) (CSJ: 1776-02-019); as shown on Attachment B-4.
- B. Article 8. Compliance with Texas Accessibility Standards and ADA is deleted in its entirety and replaced with the following:
 - Article 8. Compliance with Texas Accessibility Standards and ADA
 - All parties to this Agreement shall ensure that the plans for and the construction of all projects subject to this Agreement are in compliance with standards issued or approved by the Texas Department of Licensing and Regulation (TDLR) as meeting or consistent with minimum accessibility requirements of the Americans with Disabilities Act (P.L. 101-336) (ADA).
- C. Corridor Study at FM 150 between RM 2770 & IH 35 Project (CSJ#0805-04-028 and 0016-17-013) is canceled by mutual agreement and consent of both parties, Attachment C-6c Project Budget is deleted in its entirety. The State agrees to waive any costs that were incurred for this Corridor Study CSJ 0805-04-028 and 0016-17-013.
- D. For the Truck Bypass project, CSJ# 0914-33-068, the project is renamed Robert S Light Extension Project; CSJs are added for the adjacent work on FM 2770 (CSJ 3210-01-014) and RM 967 (0016-16-029); the Local Government participation toward design & environmental, right of way and utility coordination is increased; and \$10,000,000.00 is moved from the FM 2001 Project. As a result, Attachment C-2 Project Budget is deleted in its entirety and replaced with Attachment C-2A Project Budget which is attached to and made part of this Amendment.

AFA Amend Page 2 of 3 Revised 02/20/2019

CSJ #1776-02-018, 0016-03-103, 0016-02-145. 0914-33-068, 0805-01-020, 0285-03-055, 1776-01-032, 1197-01-019, 0805-04-027, 0016-16-029. 1776-02-019. 3210-01-014 District #14-AUS

Code Chart 64 #50106

Project: Multiple projects County-wide

Federal Highway Administration

CFDA Title: Highway Planning & Construction

CFDA No.: 20.205

Not Research and Development

- E. For the FM 2001 Project, CSJ 1776-02-018, the budgets for schematic, environmental, ROW Mapping, Right of Way and Utility coordination are reduced; the budget for PS&E and Construction are deleted; and the Local Government is responsible only for 100% of the development costs (schematic, environmental, ROW mapping, Right of Way and Utility coordination). Attachment C-3 Project Budget is deleted in its entirety and replaced with Attachment C-3A Project Budget which is attached to and made part of this Amendment.
- F. New project FM 2001 Phase 1 (West), CSJ 1776-02-019, has been added to this LPAFA with Local Government responsibilities for right of way, utility coordination and PS&E; the State will be responsible for construction funded from the Category 12 of \$6,000,000 which is the remaining amount from \$16,000,000 subtracted by \$10,000,000 as described in point D above. **Attachment C-3B**, Project Budget has been added and made part of this Amendment.
- G. Attachment A. Resolution or Ordinance is amended by adding Attachment A-4. Resolution or Ordinance
- H. Attachment C-9A Total Budget is deleted in its entirety and replaced with Attachment C-9B Total Budget which is attached to and made part of this Amendment.

All other provisions of the original contract are unchanged and remain in full force and effect.

CSJ #1776-02-018, 0016-03-103, 0016-02-145, 0914-33-068, 0805-01-020, 0285-03-055, 1776-01-032, 1197-01-019, 0805-04-027, 0016-16-029, 1776-02-019, 3210-01-014 District #14-AUS

Code Chart 64 #50106

Project: Multiple projects County-wide

Federal Highway Administration

CFDA Title: Highway Planning & Construction

CFDA No.: 20.205

Not Research and Development

2. Signatory Warranty

THE LOCAL GOVERNMENT

Each signatory warrants that the signatory has necessary authority to execute this agreement on behalf of the entity represented.

Each party is signing this agreement on the date stated under that party's signature.

Ruben Becerra Hays County Judge Date THE STATE OF TEXAS Kenneth Stewart Director of Contract Services

Texas Department of Transportation

Date

CSJ #1776-02-018, 0016-03-103, 0016-02-145, 0914-33-068, 0805-01-020, 0285-03-055, 1776-01-032, 1197-01-019, 0805-04-027, 0016-16-029, 1776-02-019, 3210-01-014

District #14-AUS Code Chart 64 #50106

Project: Multiple projects County-wide

Federal Highway Administration
CFDA Title: Highway Planning & Construction

CFDA No.: 20.205

Not Research and Development

ATTACHMENT A-4 RESOLUTION OR ORDINANCE

CSJ #1776-02-018, 0016-03-103, 0016-02-145, 0914-33-068, 0805-01-020, 0285-03-055, 1776-01-032, 1197-01-019, 0805-04-027, 0016-16-029, 1776-02-019, 3210-01-014

District #14-AUS Code Chart 64 #50106

Project: Multiple projects County-wide

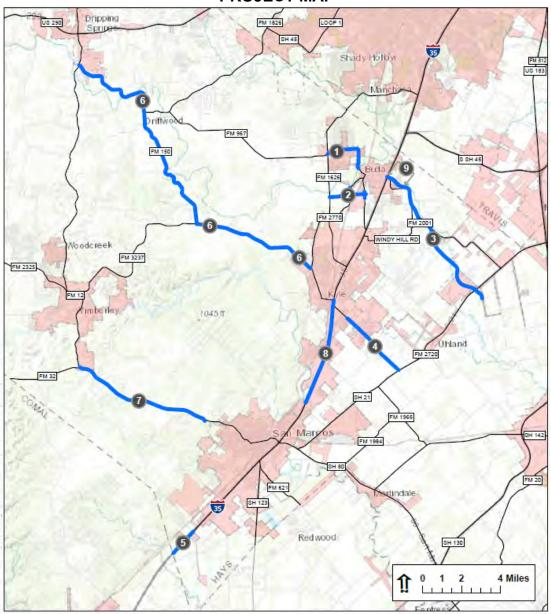
Federal Highway Administration

CFDA Title: Highway Planning & Construction

CFDA No.: 20.205

Not Research and Development

ATTACHMENT B-4 PROJECT MAP



- FM 967 from Cole Springs Road to FM 1626 (CSJ: 1776-01-032)
 Robert S. Light Extension Project from IH 35 to FM 1626 (CSJ: 0914-33-068); adjacent work on FM 2770 (CSJ: 3210-01-014) and RM 967 (CSJ: 0016-16-029)
- 3 FM 2001 from IH 35 to SH 21 (CSJ: 1776-02-018)
- 4 FM 150 from Lehman Road to SH 21 (CSJ: 0805-01
- 5 Posey Road and IH 35 (CSJ: 0016-03-103)
- 6 FM 150 between RR 12 and RM 2770 (CSJs: 1197-01-019 and 0805-04-027)
 7 RM 12 from RM 32 to Wonder World Dr. (CSJ: 0285-03-055)
- 8 IH 35 from Blanco River to Yarrington Rd. (CSJ: 0016-02-145) 9 FM 2001 from Sun Bright Blvd to FM 2001 (FM 2001 Phase 1 (West) (CSJ: 1776-02-019)

CSJ #1776-02-018, 0016-03-103, 0016-02-145, 0914-33-068, 0805-01-020, 0285-03-055, 1776-01-032, 1197-01-019, 0805-04-027, 0016-16-029, 1776-02-019, 3210-01-014

District #14-AUS Code Chart 64 #50106

Project: Multiple projects County-wide Federal Highway Administration

CFDA Title: Highway Planning & Construction

CFDA No.: 20.205

Not Research and Development

ATTACHMENT C-2A PROJECT BUDGET

Construction costs will be allocated based on 80% Federal funding and 20% State funding until the Federal and State funding reaches the maximum obligated amount. The Local Government will then be responsible for 100% of the Construction costs. The Local Government will be responsible for 100% of the development costs (Design & Environmental, Right of Way and Utility Coordination).

100 /0 01 11	ne development cos	, ,		· U		, ,		mation).
	Robert S. Light	t Extension CS	J 091	14-33-068, 32	<u> 10-01-</u>	014, 0016-1	6-029	
Description		Total Estimated			State Partici	pation	Local Participation	
		Cost	%	Cost	%	Cost	%	Cost
Design & l (by Local)	Environmental	\$2,600,000	0%	\$0	0%	\$0	100%	\$2,600,000
Right of W	/ay (By Local)	\$5,500,000	0%	\$0	0%	\$0	100%	\$5,500,000
Utility Coordination (By Local)		\$2,000,000	0%	\$0	0%	\$0	100%	\$2,000,000
Construction Cat.12 (By State)		\$18,000,000	80%	\$14,400,000	20%	\$3,600,000	0%	\$0
Subtotal		\$28,100,000		\$14,400,000		\$3,600,000		\$10,100,000
	Environmental	\$140,500	0%	\$0	100%	\$140,500	0%	\$0
Direct State	Right of Way	\$35,125	0%	\$0	100%	\$35,125	0%	\$0
Costs	Engineering	\$210,750	0%	\$0	100%	\$210,750	0%	\$0
	Utility	\$35,125	0%	\$0	100%	\$35,125	0%	\$0
Construction Direct State Costs		\$983,500	0%	\$0	100%	\$983,500	0%	\$0
Indirect State Costs (5.33%)		\$1,497,730	0%	\$0	100%	\$1,497,730	0%	\$0
Subtotal		\$2,902,730	\$0		\$2,902,730		\$0	
TOTAL		\$31,002,730		\$14,400,000	\$6,502,703		\$10,100,000	

Initial payment by the Local Government to the State: \$0
Payment by the Local Government to the State before construction: \$0
Estimated total payment by the Local Government to the State \$0.

This is an estimate. The final amount of Local Government participation will be based on actual costs.

CSJ #1776-02-018, 0016-03-103, 0016-02-145, 0914-33-068, 0805-01-020, 0285-03-055, 1776-01-032, 1197-01-019, 0805-04-027, 0016-16-029, 1776-02-019, 3210-01-014

District #14-AUS Code Chart 64 #50106

Project: Multiple projects County-wide Federal Highway Administration

CFDA Title: Highway Planning & Construction

CFDA No.: 20.205

Not Research and Development

ATTACHMENT C-3A PROJECT BUDGET

When Federal funds are included, costs will be allocated based on 80% Federal funding and 20% State funding until the federal funding reaches the maximum obligated amount. The State will then be responsible for 100% of the costs. The Local Government will be responsible for 100% of the development costs (Schematic, Environmental, ROW Mapping, Right of Way and Utility Coordination).

	FM 2001 CSJ 1776-02-018							
Description				State Partici	pation	Local I	Participation	
		Cost	%	Cost	%	Cost	%	Cost
Schematic, Environmental, ROW Mapping (by Local)		\$1,650,000	0%	\$0	0%	\$0	100%	\$1,650,000
Right of Way and Utility Coordination (By Local)		\$1,500,000	0%	\$0	0%	\$0	100%	\$1,500,000
Subtotal		\$3,150,000		\$0		\$0		\$3,150,000
	Environmental 33.33%	\$64,000	0%	\$0	100%	\$64,000	0%	\$0
Costs = \$192,000	Right of Way 33.33%	\$64,000	0%	\$0	100%	\$64,000	0%	\$0
	Utility 33.33%	\$64,000	0%	\$0	100%	\$64,000	0%	\$0
Indirect State Cost		\$79,950)		\$79,950		50	
Subtotal		\$271,950	\$0		\$271,950		0 \$0	
TOTAL		\$3,421,950		\$0		\$271,950		\$3,150,000

Initial payment by the Local Government to the State: \$0
Payment by the Local Government to the State before construction: \$0
Estimated total payment by the Local Government to the State \$0.

This is an estimate. The final amount of Local Government participation will be based on actual costs.

0914-33-068, 0805-01-020, 0285-03-055, 1776-01-032, 1197-01-019, 0805-04-027, 0016-16-029, 1776-02-019, 3210-01-014

District #14-AUS Code Chart 64 #50106

Project: Multiple projects County-wide Federal Highway Administration

CFDA Title: Highway Planning & Construction

CFDA No.: 20.205

Not Research and Development

ATTACHMENT C-3B PROJECT BUDGET

Construction costs will be allocated based on 80% Federal funding and 20% State funding until the Federal and State funding reaches the maximum obligated amount. The Local Government will then be responsible for 100% of the Construction costs. The Local Government will be responsible for 100% of the development costs (PS&E, Environmental, Right of Way and Utility Coordination).

	FM 2001 Phase 1 (West) CSJ 1776-02-019							
		Total Estimated	Fede Parti	eral cipation	State Partici	pation	Local Participation	
		Cost	%	Cost	%	Cost	%	Cost
	ay and Utility on (By Local)	\$2,050,000	0%	\$0	0%	\$0	100%	\$2,050,000
PS&E (By	Local)	\$450,000	0%	\$0	0%	\$0	100%	\$450,000
Environme	ental (By Local)	\$55,000	0%	\$0	0%	\$0		\$55,000
Construction (By State) CAT		\$6,000,000	80%	\$4,800,000	20%	\$1,200,000	0%	\$0
Subtotal		\$8,555,000	\$4,800,000		\$1,200,000		\$2,555,000	
Direct	Environmental	\$42,775	0%	\$0	100%	\$42,775	0%	\$0
State Costs	Right of Way	\$10,694	0%	\$0	100%	\$10,694	0%	\$0
	Engineering	\$64,163	0%	\$0	100%	\$64,163	0%	
	Utility Coordination	\$10,694	0%	\$0	100%	\$10,694		\$0
Construction Direct State Costs		\$299,425	0%	\$0	100%	\$299,425	0%	\$0
Indirect State Costs (5.33%)		\$455,982	0%	\$0	100%	\$455,982	0%	\$0
Subtotal		\$883,732	\$0		\$883,732		\$0	
TOTAL		\$9,438,732	\$4,800,000		\$2,083,732		\$2,555,000	

Initial payment by the Local Government to the State: \$0
Payment by the Local Government to the State before construction: \$0
Estimated total payment by the Local Government to the State \$0.

This is an estimate. The final amount of Local Government participation will be based on actual costs.

0914-33-068, 0805-01-020, 0285-03-055, 1776-01-032, 1197-01-019, 0805-04-027, 0016-16-029, 1776-02-019, 3210-01-014

District #14-AUS Code Chart 64 #50106

Project: Multiple projects County-wide

Federal Highway Administration
CFDA Title: Highway Planning & Construction

CFDA No.: 20.205

Not Research and Development

ATTACHMENT C-9B Total Budget

	TOTAL FOR PROGRAM OF PROJECTS						
CSJ	Total	Federal	State	Local			
	Estimated	Participation	Participation	Participation			
	Cost						
1776-01-032	\$6,121,500	\$304,000	\$817,500	\$5,000,000			
0914-33-068, 3210-	\$31,002,703	\$14,400,000	\$6,502,703	\$10,100,000			
01-014, 0016-16-029							
1776-02-018	\$3,421,950	\$0	\$271,950	\$3,150,000			
1776-02-019	\$9,433,732	\$4,800,000	\$2,083,732	\$2,550,000			
0805-01-020	\$6,022,860	\$0	\$622,860	\$5,400,000			
0016-03-103	\$33,224,500	\$26,100,000	\$5,124,500	\$2,000,000			
1197-01-019 and	\$3,136,600	\$0	\$136,600	\$3,000,000			
0805-04-027							
0285-03-055	\$3,096,600	\$2,000,000	\$796,600	\$300,000			
0016-02-145	\$1,177,960	\$800,000	\$377,960	\$0			
Totals:	\$96,638,405	\$48,404,000	\$16,734,405	\$31,500,000			

AGENDA ITEM REQUEST FORM

Hays County Commissioners Court

Tuesdays at 9:00 AM

Request forms are due in Microsoft Word Format via email by 2:00 p.m. on Wednesday.

AGENDA ITEM

Discussion and possible action to authorize the County Judge to execute Change Order #2 to a Professional Services Agreement (PSA) between Hays County and LJA Engineering, Inc. for right of way services on Old Bastrop Rd (CR 266), from Centerpoint Road to Rattler Road, Precinct 1 as part of the Road Bond Program.

ITEM TYPE	N	IEETING DATE		AMOU	INT	REQUIRED
ACTION-ROADS	·	lune 30, 2020			\$35	,805
LINE ITEM NUMBER						
034-801-522						
	٨١١	DITOR USE ONLY	,			
AUDITOR COMMENTS:	AU	DITOR USE ONLY				
PURCHASING GUIDELINES FOLLOWED:	YES	AUDITOR R	ΕV	/IEW: MARISOL V	ILL/	ARREAL-ALONZO
REQUESTED BY			_	SPONSOR	, ,	CO-SPONSOR
BORCHERDING				INGALSBE		N/A

SUMMARY

The PSA was executed on or about February 12, 2019. This Change order is for easement acquisitions on an additional 21 parcels, the resulting increase in appraisal fees and the acquisition of one additional parcel. There is no additional time requested. The additional funding will be allocated from the Road Bond Project Number 1-522-034.

Hays County Transportation Department Change Order Request Form

Date: 6-8-2020	020 Contract Performance Date: Current						
Project Name: CR 266 Project, from Centerpoint Road to Rattler Road							
Contract number: N/A							
Contractor/Consultant: LJA Engineer	ing, Inc.						
Change Order Number: 2							
Change in Scope Necessitating Chang	ge-Order:						
LJA Engineering, Inc. is requesting an	additional \$35,805	due	e to	the need	for ease	ement	
acquisitions on 21 additional parcels,	including an increa	se c	of\$	250/parce	el in app	raisal fee	s, and
one additional appraisal (as there are	e now 22 parcels wit	th fe	ee s	simple acq	uisition	s). This in	cludes
labor and expenses.							
Attach Supporting Documentation fo Original Contract Amount: Net Amount of Previously Authorized	-	his <u>\$</u> <u>\$</u>		-0-			
Net Amount for this requested chang	ge order:	\$	3	35,805			
Total Contract Amount with all chang	ge orders:	<u>\$</u>	28	39,245			
Original Contract Performance Lengt	h:				365	Days	
Net previous schedule change orders	:	_			365	Days	
Net Schedule adjustment requested	_			-0-	Days		
Total performance days with change	orders:	_			730	Days	
Contractor: LJA Engineering, Inc. Hays County: Ruben Becerra	Sign:	L,	رلا	School	Dat Dat	e: <u>06/08/</u> e:	2020

(Hays County Employee-attach to agenda request form, CO approval contingent on Commissioners

Court)



June 8, 2020

SUPPLEMENTAL PROPOSAL/CHANGE ORDER No. 2

Debbie Gonzales Ingalsbe Hays County County Commissioner, Precinct 1 111 E. San Antonio St., Ste. 304 San Marcos, TX 78666

Sent via email: debbiei@co.hays.tx.us

cc: cylvia.boasi@hays.tx.us; cc: vickie.dorsett@hays.co.hays.tx.us

Re: Supplemental Proposal/Change Order No. 2 for CR 266, from Centerpoint Road to Rattler Road

LJA Proposal No.: 19-00628 CO2

Dear Commissioner Ingalsbe:

LJA Engineering, Inc. (LJA) is pleased to submit this supplemental proposal to provide services for the above referenced project.

This Proposal is made pursuant to the terms and conditions of the Professional Services Agreement (PSA) entered into on February 12, 2019 by and between LJA Engineering, Inc. (LJA) and Hays County (Client). As well as Change Order No. 1, entered into on January 7, 2020 by and between LJA Engineering, Inc. (LJA) and Hays County (Client).

It has become necessary to amend this proposal by including/amending the following:

- I. Exhibit A is amended by adding Exhibit A-1 Scope of Services
- II. Exhibit B is amended by adding Exhibit B-1 Fee Schedule

COMPENSATION

Our compensation for these professional services will be amended by adding \$35,805 for the addition of the acquisition of easements on all parcels where there is also a fee simple acquisition and the addition of one appraisal as there are now 22 parcels with fee simple acquisitions. The new Not to Exceed total will be \$289,245 which represents an addition in the total contract amount. Should work outside the attached scope of services be required, a separate proposal will be submitted to the Client for approval prior to our beginning any additional services.

If this proposal meets with your approval, your signature below will be sufficient authorization to commence the stated work.

LJA appreciates the opportunity and look forward to working with you again. If you have any questions regarding this proposal, please do not hesitate to contact me at 512-439-4738.

Sincerely, Kenseth & Selroch	Accepted By: Hays County, Texas
Kenneth G. Schrock, PE Senior Vice President	By:
	Title:
	Date:

Exhibit "A-1" Right of Way Services

Right of Way Services for CR 266, From Centerpoint Road to Rattler Road Hays County and LJA Engineering, Inc. Scope of Services

SERVICE REQUIREMENTS OF LJA: Services shall include, but are not limited to the following activities:

1.0 Project Administration

- 1.1 Communication
 - 1.1.1 Maintain current status reports of all parcel and project activities and provide monthly to Hays County / designee.
 - 1.1.2 Participate in monthly project review meetings at dates and times determined by Hays County / designee.
- 1.2 File Management
 - 1.2.1 Primary project and parcel files will be kept in LJA's Round Rock office.
 - 1.2.2 Prepare monthly invoices, with any applicable supporting documentation.
 - 1.2.3 Maintain records of all payment amounts.
 - 1.2.4 Maintain copies of all correspondence and contacts with property owners.
 - 1.2.5 Deliver to Hays County at completion of the project the final parcel files in electronic format.

2.0 Title Services

- 2.1 Obtain preliminary title commitment or preliminary title search, and five-year sales data from the selected title company providing title insurance. Any cost of preliminary title commitments will be paid by Hays County / designee and is not included in this scope of work.
- 2.2 Secure title commitment updates in accordance with insurance rules and requirements for parcel payment submissions. Cost of title commitment updates will be paid by Hays County / designee and is not included in this scope of work or fee schedule.
- 2.3 Ensure title company provides title insurance for all parcels acquired, insuring acceptable title to Hays County. Written approval by Hays County / designee required for any exception. Cost of title insurance is paid by Hays County / designee and is not included in this scope of work or fee schedule.
- 2.4 The cost of all curative work necessary to provide clear title to Hays County is the responsibility of LJA and is included in the negotiated fee schedule for this service with the exception of recording fees outside the parcel closing handled by the title company. Any recording fees paid by LJA are reimbursable as a miscellaneous expense in the following fee estimate.

3.0 Initial Appraisal

- 3.1 Secure written permission from the owner to enter the property from which land is to be acquired. If either LJA or its' subconsultant, after diligent effort, is unable to secure the necessary letter of permission from the property owner, a waiver must be obtained, in writing from Hays County / designee. Maintain permission letters with appraisal reports.
- 3.2 Prepare and conduct personal pre-appraisal contact with interest owner(s) for each parcel.

- 3.3 Contact property owners or their designated representative to offer opportunity to accompany the appraiser on the appraiser's inspection of subject property.

 Maintain record of contact in file.
- 3.4 Prepare complete appraisal report for each parcel to be acquired. These reports shall conform to the Uniform Standards of Professional Appraisal Practice (USPAP).
- 3.5 As necessary, prepare written notification to Hays County / designee of any known environmental concerns associated with the ROW to be acquired, which could require environmental re-mediation.
- 3.6 All completed appraisals will be administratively reviewed and approved by Hays County / designee prior to offers being made.
- 3.7 As necessary, the appraiser will appear and/or testify as an Expert Witness in eminent domain proceedings, and be available for pre-hearing or pre-trial meetings. The fee schedule does not include the cost for any preparation and/or testimony by the appraiser in Eminent Domain proceedings.

4.0 Negotiation Services

- 4.1 Contact owners to obtain a right of entry agreement for surveying and other required due diligence.
- 4.2 Analyze appraisal reports and confirm Hays County / designee approved value prior to making an offer for each parcel.
- 4.3 Analyze preliminary title report to determine potential title problems, propose methods to cure title deficiencies.
- 4.4 Provide property owners with a Notice of Intent to Acquire letter and Landowner's Bill of Rights, sent to the address for the owner indicated by County Tax Office.
- 4.5 An attempt will be made to meet with the property owner in person to make the initial offer, based on the appraisal. Should landowner preference or COVID-19 restrictions and precautions dictate, offers will only be mailed. Prepare initial offer letter and mail initial offer package with appraisal by certified mail, return receipt requested (CMRRR), and include the Landowner's Bill of Rights.
- 4.6 Attend a maximum of three (3) meetings with each property owner during the initial offer period.
- 4.7 Maintain follow-up contacts and secure the necessary instruments upon acceptance of the offer for the closing.
- 4.8 Respond to property owner inquiries within two business days.
- 4.9 Prepare a separate negotiator contact report for each parcel.
- 4.10 Maintain parcel files of original documentation related to the purchase of the real property or property interests.
- 4.11 Transmit to Hays County / designee any written counter offer from property owners including supporting documentation, and LJA recommendation with regard to counter offer.
- 4.12 If necessary, prepare final offer letter and documents of conveyance and mail final offer letter package by certified mail, return receipt requested (CMRRR). Attend a maximum of one (1) meeting with each property owner during the final offer period.
- 4.13 Appear and provide Expert Witness testimony, when requested.
- 4.14 Securing a Possession and Use Agreement, as needed, is part of general Negotiation Services.

5.0 Closing Services

- 5.1 Coordinate with title company and landowners/lenders to obtain release of liens. This includes the preparation of partial release of lien or subordination/consent of lienholder form as required to clear title. Pay the necessary application fees required by lenders as a pass-through expense to Hays County.
- 5.2 Coordinate with title company to obtain an updated title commitment along with other forms and landowner-signed instrument of conveyance and/or fully-

- executed purchase contract necessary to request a check from Hays County / designee.
- 5.3 Order HUD closing statement from the title company and request check for the full acquisition and closing costs from the Hays County.
- 5.4 Attend closings if not a "mail-out" and provide closing services in conjunction with title company.

6.0 Condemnation Support Services

- 6.1 Upon issuance of the final offer, request an updated title commitment for Eminent Domain from the title company.
- 6.2 Use the information from the title commitment to join all interested parties.
- 6.3 Prepare a packet including but not limited to copies of the following documents: Commitment, Negotiator's Reports / Logs, Appraisal Acknowledgment, appraiser's pre-appraisal contact sheet, appraisal, signed and sealed property description, survey plat, Notice of Intent with Landowner's Bill of Rights, Offer Letter, Final Offer Letter, any correspondence from the landowner or their representatives, along with one copy of the appraisal report. Submit packet to Hays County Attorney / designee.

7.0 Items to be Provided by the Hays County/designee

- 7.1 Hays County will provide any appraisal prepared for or obtained by the Hays County in the last 10 years related to the whole property impacted by the taking.
- 7.2 Hays County will provide templates for any documents to be used in the performance of the services to be signed by landowners to include the deed, easement, other applicable conveyance instruments, and the purchase contract/agreement. Hays County will also provide templates or approve documents LJA prepares for Notice of Intent to Acquire, Initial Offer Letter, and Final Offer Letter prior to submittal to the landowner.
- 7.3 Hays County will immediately notify LJA in writing of any changes in the project design, policies, procedures, processes or documents approved for use that would impact ongoing negotiations or closings of parcels.
- 7.4 Hays County will provide a summary of prior communications with impacted landowners had by the Hays County, related to this project.
- 7.5 Hays County will provide field notes and survey plats in final form, a set of plans and profile pages, specifications of the size and scope of project and a summary of prior communications with impacted landowners had by the Hays County.
- 7.6 Survey plats provided by Hays County shall show exceptions listed on the title commitment that impact the area of the taking.
- 7.7 Should Hays County elect to make offers first with Broker's Price Opinions first on minimally impacted parcels, the cost of Broker's Price Opinions will be borne by Hays County.

EXHIBIT B

Fee/Rate Schedule

FEE SCHEDULE SHALL BE INSERTED AT THE TIME OF AGREEMENT/CONTRACT EXECUTION

AGENDA ITEM REQUEST FORM

Hays County Commissioners Court

Tuesdays at 9:00 AM

Request forms are due in Microsoft Word Format via email by 2:00 p.m. on Wednesday.

AGENDA ITEM

PLN-1490-PC; Woodcreek, Section 11, Lots 79 & 80, Amended (2 Lots). Discussion and possible action to consider a variance from Table 705.05.01 of the Hays County Development Regulations.

ITEM TYPE	MEETING DATE	AMOUI	NT REQUIRED
ACTION-SUBDIVISIONS	June 30, 2020		
LINE ITEM NUMBER			
	AUDITOR USE ONL	V	
AUDITOR COMMENTS:	AUDIT OR USE ON L	. Y	
PURCHASING GUIDELINES FOLLOWED:	N/A AUDITOR	REVIEW: N/A	
REQUESTED BY		SPONSOR	CO-SPONSOR
PACHECO		SHELL	N/A

SUMMARY

Woodcreek, Section 11 is a recorded subdivision located off Valley Spring Road in Precinct 3.

Current Hays County minimum lot size requirements dictate that new lots in this area which are served by public groundwater and public wastewater services is 0.5 acres. Given the date that the parcels were created, the lot size requirements in place at that time, and that they are going through this plat amendment to correct a surveying error, a variance to the county's minimum lot size requirements has been requested. The owner's justification for the variance is provided in backup.

The proposed amended plat will move the lot line between existing lots 79 & 80. Water and Wastewater service will be provided by Aqua Texas.



Hays County Commissioners Court Agenda Request

Meeting Date: June 30th, 2020

Requested By: Marcus Pacheco, County Planner **Prepared By:** Marcus Pacheco, County Planner

Department Director: Caitlyn Strickland, Development Services Director

Sponsoring Court Member: Commissioner Lon Shell, Precinct 3

AGENDA ITEM LANGUAGE:

Discussion and possible action to consider a variance from Table 705.05.01 of the Hays County Development Regulations.

BACKGROUND/SUMMARY OF REQUEST:

- A) Woodcreek Section 11 is a recorded subdivision located off of Valley Spring Road. The recorded Lots 79 and 80 are 0.258 and 0.230 acre lots that front off Long Bow Lane, a county maintained road in Hays County. The proposed amended plat will move the lot line of the recorded lots 79 and 80. This will result in a new acreage amount of 0.236 for Lot 79A and 0.252 for Lot 80A.
- B) The applicants, Somerset Homes, LLC and CSK Homes, LLC, are requesting a variance from our Hays County Development Regulations, specifically, from Table 705.05.01 of the regulations pertaining to minimum lot size requirements. The regulations state new lots in this area which are served by public groundwater service and public wastewater service are required to be 0.5 acres in size.

STAFF COMMENTS:

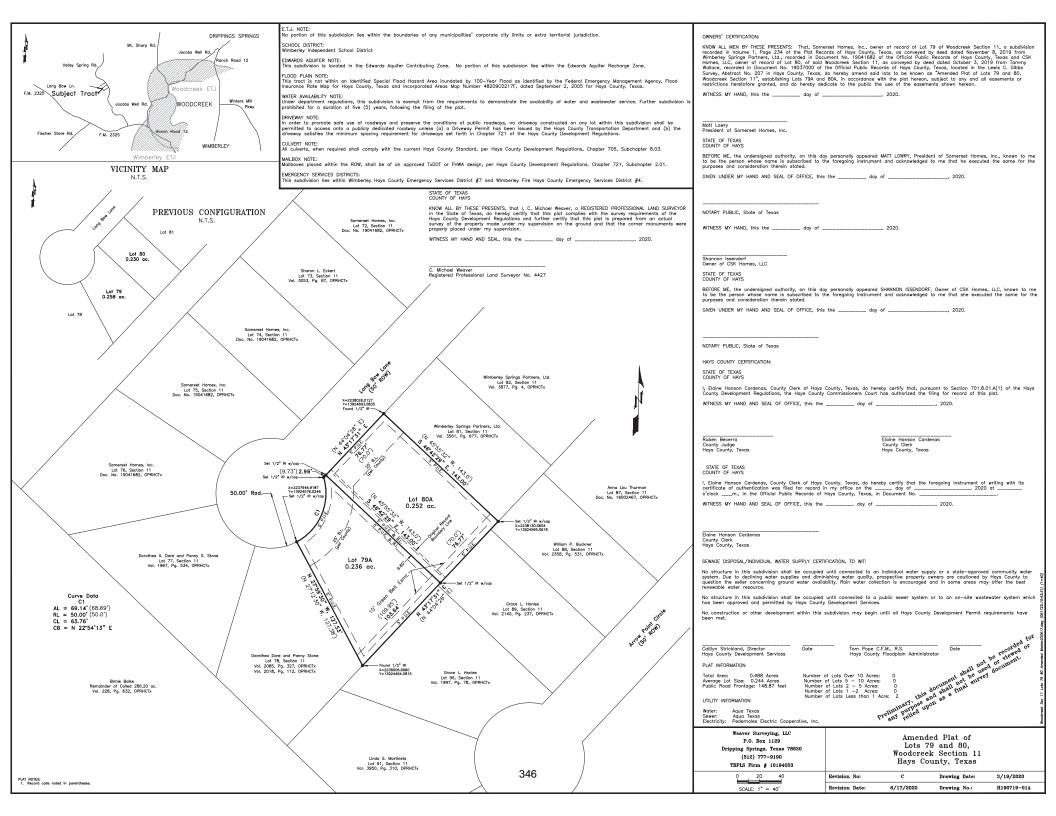
Staff is finalizing the administrative review of the subdivision plat for the Woodcreek Section 11, Lots 79 & 80, Amended. One of the last item remaining is the variance approval or disapproval for the request for minimum lot size of both lots. Staff does not recommend nor support any variance request applications. These applications and/or requests must be permitted or allowed by the Commissioners Court.

ATTACHMENTS/EXHIBITS:

Property Location Map

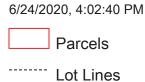
Subdivision Plat

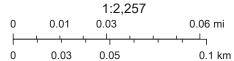
Variance Request Application



Woodcreek, Section 11, Lots 79 & 80, Amended







Sources: Esri, HERE, Garmin, FAO, NOAA, USGS, © OpenStreetMap contributors, and the GIS User Community, Source: Esri, DigitalGlobe, GeoEye, Earthstar Geographics, CNES/Airbus DS, USDA, USGS, AeroGRID, IGN, and the GIS User Community



REQUEST FOR VARIANCE APPLICATION PACKET

NOTICE TO APPLICANTS: IT IS YOUR RESPONSIBILITY TO THOROUGHLY READ AND UNDERSTAND THIS APPLICATION PACKET AND TO PROVIDE ALL INFORMATION REQUIRED HEREIN BEFORE THIS APPLICATION WILL BE ACCEPTED. INCOMPLETE APPLICATIONS WILL

WHAT IS A VARIANCE?

A variance is an adjustment in the application of the Hays County Development Regulations to a specific project based on special conditions or circumstances peculiar (unique) to the project where a literal enforcement of the Regulations will result in unnecessary hardship. A variance is in the nature of a waiver of the strict letter of the Regulations but in substantial compliance with them and without sacrificing their spirit and purpose where the variance is necessary to allow the property owner to enjoy the same or similar rights enjoyed by other similarly submitted applications for Development Authorizations.

WHO MAY SEEK A VARIANCE?

Variances may be requested by the Owner of the Subject Property (the holder(s) of a legal or equitable interest in real property as shown by the deed records of Hays County) or the Applicant (the person seeking approval of an Application on behalf of an Owner). If an application is submitted by an Applicant other than the Owner, the Owner must certify that the Applicant has his permission to submit the application on his behalf.

ON WHAT GROUNDS MAY I SEEK A VARIANCE?

Variances may be granted from any provision of the Hays County Development Regulations when the public interest or the requirements of justice demands relaxation of the strict requirements thereof or to avoid a regulatory taking. However, the Commissioners Court cannot grant any variance which conflicts with State or Federal law.

UNDER WHAT CIRCUMSTANCE MIGHT A REQUEST FOR VARIANCE NOT BE GRANTED?

Pecuniary hardship standing alone shall not be deemed to constitute undue hardship.

HOW DO I APPLY FOR A VARIANCE?

- 1. COMPLETE THE APPLICATION FOR A VARIANCE: After reviewing the entire Application packet carefully, prepare all the information requested on the Application. A complete Application must include all the information
- 2. SUBMIT APPLICATION: Submit all the required application materials, along with a Subdivision Plat Submittal Form or Application for Development Authorization, to the Hays County Development Services Division at 2171 Yarrington Road, San Marcos, Texas. The Development Services staff cannot accept an incomplete application.

HOW LONG DOES IT TAKE TO COMPLETE THE VARIANCE PROCESS?

Variances are approved along the same timeline as the Applicant's Subdivision Plan Submittal or Application for Development Permit. Refer to those application packets for more information. If the Development Services Division determines that a proposed administrative variance does not or may not meet the criteria identified in Sec. 701.08.06 of the Regulations, approval of such proposed administrative variance will be deferred to the Commissioners Court.

HOW MUCH DOES A VARIANCE REQUEST COST?

A fee of \$100.00 must be paid at the time of the application is submitted and is non-refundable even if the application is denied.

Request for Variance



REQUEST FOR VARIANCE Hays County, Texas

To be included with Plat Submittal or Application for Development Authorization

For Office Use Only
Tracking Number:
Date App. Received:
Precinct # in which located:

INSTRUCTIONS: Complete all questions in this application. If an item does not apply, indicate by placing "NA" in the blank. Do not leave any blank empty.

OWNER INFORMATION - Lot 79:
Property Owner's Full Legal Name: Somerset Homes, Inc.
Property Owner's Mailing Address: 105 Skyline Dr., Suite A, Wimberley, Tx 78676
Home Phone: <u>512.787.6886</u> Work Phone:
Cell Phone: e-Mail Address: somersethomes86@gmail.com
IF APPLICABLE: Owner hereby gives C. Michael Weaver, of Weaver Surveying, LLC, permission to seek the variance stated herein, and any appeals thereof, if necessary, and to represent him/her at the meeting of the Hays County Commissioners Court. I hereby certify that the above statements are true and correct to the best of my knowledge. Owner's Signature STATE OF TEXAS COUNTY OF Subscribed and sworn to before me this
Notary Public My Commission expires: My Notary ID # 132147130 Expires August 27, 2023
ITLICANT IN ORDER N (if different from Owner):
pplicant's Full Legal Name:
pplicant's Mailing Address:
ome Phone: Work Phone:
ell Phone: e-Mail Address:
ROPERTY INFORMATION:
roposed Name of Subdivision (if applicable):
1 street address for the Subject Property, if established:

Request for Variance

OWNER INFORMATION - Lot 80: Property Owner's Full Legal Name: CSK Homes, LLC Property Owner's Mailing Address: 10108 Thomas Ln., Dripping Springs, Tx 78620 Home Phone: 512.567.9810 Work Phone: _____ Cell Phone: e-Mail Address: shannon.issendorf@gmail.com IF APPLICABLE: Owner hereby gives C. Michael Weaver, of Weaver Surveying, LLC, permission to seek the variance stated herein, and any appeals thereof, if necessary, and to represent him/her at the meeting of the Hays County Commissioners Court. I hereby certify that the above statements are true and correct to the best of my knowledge. Owner's Signature STATE OF TEXAS COUNTY OF Subscribed and sworn to before me this ______ day of ________, 20______ (seal) Notary Public My Commission expires: APPLICANT INFORMATION (if different from Owner): Applicant's Full Legal Name: _____ Applicant's Mailing Address: Home Phone: Work Phone: Cell Phone: e-Mail Address: PROPERTY INFORMATION: Proposed Name of Subdivision (if applicable):

911 street address for the Subject Property, if established:

Legal de	scription:	
Lots 79 &	& 80, Block, Subdivision Woodcreek	0 11
	If not located in a subdivision: Survey	, Sec 11, Phase
	Abstract R	decorded (Vol/Page)
Hays Cer	inal Appraisal District Property ID Numbers, Decease	D.5000.4
•	This number can be obtained by searching the on- www.hayscad.com or by calling the HCAD at (512) 268	<i>1</i> :
Hays Cou	anty Precinct in which the subject property is located: Property is located: Property is located of this information can be obtained by calling (512) 393-2	recinct 3
ACTION	REQUESTED:	
tt It V V V V Variat Other	Variance in the design and construction associated with Chapters 711 and 735 of the Regulations that does not revariance in the design, construction, and operation for the Regulations that is specifically authorized under requirements under County regulations for existing residuariance in the design, construction, and operation of a nder Chapters 711 and 745 of the Regulations that involvariance in the alignment, design, and materials of construction that other regulations that other variance for Conservation Developments issued under 01.8.05 (1) through (8). Incee from the Regulations as they apply to the subdivision (specify): Leants complete the following: Evariance from the Hays County Development Regulations	an OSSF permitted under Chapters 711 and 741 of ICEQ regulations and involves minimum lot size ential OSSFs that are required to be re-certified. Manufactured Home Rental Community permitted live roadway alignments and widths. uction for Minor County Facility Use permits issued rwise comply with those Chapters. Chapter 765 of the Regulations as allowed in Sec.
Section of Regulations being		
Appealed	Requirements of Regulations	Variance Sought from Requirements
Chapter 05 §5.05	Minimum lot size for public groundwater system	== Wall with minimum lot size of
	and TCEQ permitted public wastewater system	0.236 acre, for Lot 79, previously 0.258 acre, and
	within Edwards Aquifer Contributing Zone is 0.50	provided to the second series of the second series
	acre	
		public wastewater system within EACZ
	<u>'</u>	

Section of Regulations being Appealed	Parada	
	Requirements of Regulations	Variance Sought from Requirements
		-

HARDSHIP FINDINGS (attach additional sheets if necessary):

1. Describe the actual situation of the Subject Property and any special or unique condition(s) found thereon which may cause unusual and practical difficulty or unnecessary hardship if Applicant is made to comply with strict enforcement of the Development Regulations:

Applicants wish to relocate the common property line between Lots 79 and 80, a distance of 6.80 feet, taken from Lot 79, decreasing the lot size from 0.258 acre to 0.236 acre, and adding to Lot 80, increasing the lot size from 0.230 acre to 0.252 acre, to accommodate an encroachment of a residence under construction caused by a surveying discrepancy between two existing sets of monuments, both found to match the record dimensions except that they were offset one to the other by 10.65 feet. The action requested is to relocate the common property line so as to allow for a 5-foot wide building setback and utility easement between the house and the adjusted property line. Since these lots were developed prior to the regulation, they were allowed to exist for building on the smaller size; however, any revisions to the original subdivision plat must adhere to the new regulation. In this case, it seems reasonable to allow a variance to relocate the property line to resolve the encroachment, without an encroachment agreement, with no increased density and with the lot sizes remaining nearly the same, only switched.

2. Describe how strict enforcement of the provisions of the Development Regulations that are sought to be varied will (a) deny the Applicant the privileges or safety commonly enjoyed by neighboring or similarly situated property in Hays County with similarly timed development and (b) deprive the Applicant the reasonable use of his land, and that failure to approve the variance would result in undue hardship to the Applicant and/or a regulatory taking:

It seems reasonable to allow the applicants the ability to resolve an encroachment without resorting to an encroachment agreement, that lenders tend to avoid, and that does not really change the lot sizes except to switch them. 3. Described how the granting of a variance will not be detrimental to public health, safety, and welfare, will not be injurious to other property, or will not prevent the orderly development of the land in the area in accordance with the As explained in paragraph 2, the requested action resolves the encroachment without the undesirable encroachment agreement and without any real change to what already existed. 4. The hardship sought to be avoided is NOT the result of (a) the Applicant's own actions (self-imposed or selfcreated) and/or (b) economic or financial hardship because: The existing conditions that caused the encroachment were completely unknown to all parties involved and the proposed resolution does no harm to the spirit of the regulations. 5. Describe how the variance will improve the functionality of the development on the Subject Property: The existing building, which is under construction, lies on two lots with different ownership. Clear title can only be gained after the encroachment has been resolved and any other option would be an extreme hardship to the applicants. 6. Describe how the variance will improve the viability or sustainability of the conservation space for the purposes for which it is set aside, if applicable: 7. Describe how the variance will resolve a conflict between the provisions of the Development Regulations and any other applicable governmental requirements (specify the source of the other requirements): PRE-SUBMITTAL CHECKLIST CHECK EACH ITEM TO INDICATE THAT IS HAS BEEN COMPLETED. IF AN ITEM DOES NOT APPLY, INDICATE BY PLACING "NA" IN THE CHECK BOX. Completed Subdivision Plat Submittal Form or Application for Development Authorization.

on the check.

Request for Variance

Review fee. Make checks payable to the "Hays County Treasurer" and write your Driver's License Number

Page 6 of 8 Revised 5/8/2013

	Other – List any other supplemental information submitted with this Application:
•	Amended Plat of Lots 79 and 80, Woodcreek Section 11
*****	****************

OWNER'S/APPLICANT'S CERTIFICATION:

I hereby certify that I have carefully read the complete application and know the same is true and correct. I hereby agree to comply with all provisions of local, State, and Federal Laws whether they are herein specified or not. As the Owner of the above property or a duly authorized Applicant, I hereby grant permission to the County to enter the premises and make all necessary inspections and to take all other actions necessary to review and act upon this Application.

		1/2/1/20	
		Print Name	CV
STATE OF TEXAS COUNTY OF HAYS	§ §		
Subscribed and sworn to l	pefore me this day o	f,20	
(seal)			
		Notary Public, State of Texas My Commission expires:	

MONICA FUENTES
My Notary ID # 132147130
Expires August 27, 2023



REQUEST FOR VARIANCE APPLICATION PACKET

NOTICE TO APPLICANTS: IT IS YOUR RESPONSIBILITY TO THOROUGHLY READ AND UNDERSTAND THIS APPLICATION PACKET AND TO PROVIDE ALL INFORMATION REQUIRED HEREIN BEFORE THIS APPLICATION WILL BE ACCEPTED. INCOMPLETE APPLICATIONS WILL BE RETURNED.

WHAT IS A VARIANCE?

A variance is an adjustment in the application of the Hays County Development Regulations to a specific project based on special conditions or circumstances peculiar (unique) to the project where a literal enforcement of the Regulations will result in unnecessary hardship. A variance is in the nature of a waiver of the strict letter of the Regulations but in substantial compliance with them and without sacrificing their spirit and purpose where the variance is necessary to allow the property owner to enjoy the same or similar rights enjoyed by other similarly submitted applications for Development Authorizations.

WHO MAY SEEK A VARIANCE?

Variances may be requested by the Owner of the Subject Property (the holder(s) of a legal or equitable interest in real property as shown by the deed records of Hays County) or the Applicant (the person seeking approval of an Application on behalf of an Owner). If an application is submitted by an Applicant other than the Owner, the Owner must certify that the Applicant has his permission to submit the application on his behalf.

ON WHAT GROUNDS MAY I SEEK A VARIANCE?

Variances may be granted from any provision of the Hays County Development Regulations when the public interest or the requirements of justice demands relaxation of the strict requirements thereof or to avoid a regulatory taking. However, the Commissioners Court cannot grant any variance which conflicts with State or Federal law.

UNDER WHAT CIRCUMSTANCE MIGHT A REQUEST FOR VARIANCE NOT BE GRANTED?

Pecuniary hardship standing alone shall not be deemed to constitute undue hardship.

HOW DO LAPPLY FOR A VARIANCE?

- 1. COMPLETE THE APPLICATION FOR A VARIANCE: After reviewing the entire Application packet carefully, prepare all the information requested on the Application. A complete Application must include all the information listed therein.
- 2. SUBMIT APPLICATION: Submit all the required application materials, along with a Subdivision Plat Submittal Form or Application for Development Authorization, to the Hays County Development Services Division at 2171 Yarrington Road, San Marcos, Texas. The Development Services staff cannot accept an incomplete application.

HOW LONG DOES IT TAKE TO COMPLETE THE VARIANCE PROCESS?

Variances are approved along the same timeline as the Applicant's Subdivision Plan Submittal or Application for Development Permit. Refer to those application packets for more information. If the Development Services Division determines that a proposed administrative variance does not or may not meet the criteria identified in Sec. 701.08.06 of the Regulations, approval of such proposed administrative variance will be deferred to the Commissioners Court.

HOW MUCH DOES A VARIANCE REQUEST COST?

A fee of \$100.00 must be paid at the time of the application is submitted and is non-refundable even if the application is denied.

Request for Variance



REQUEST FOR VARIANCE Hays County, Texas

To be included with Plat Submittal or Application for Development Authorization

For Office Use Only
Tracking Number:
Date App. Received:
Precinct # in which located:

INSTRUCTIONS: Complete all questions in this application. If an item does not apply, indicate by placing "NA" in the blank. Do not leave any blank empty. OWNER INFORMATION - Lot 79: Property Owner's Full Legal Name: Somerset Homes, Inc. Property Owner's Mailing Address: 105 Skyline Dr., Suite A, Wimberley, Tx. 78676 Home Phone: <u>512.787.6886</u> Work Phone: ____ Cell Phone: _______e-Mail Address: somersethomes86@gmail.com IF APPLICABLE: Owner hereby gives C. Michael Weaver, of Weaver Surveying, LLC, permission to seek the variance stated herein, and any appeals thereof, if necessary, and to represent him/her at the meeting of the Hays County Commissioners Court. I hereby certify that the above statements are true and correct to the best of my knowledge. Owner's Signature STATE OF TEXAS COUNTY OF (seal) Notary Public My Commission expires: APPLICANT INFORMATION (if different from Owner): Applicant's Full Legal Name: Applicant's Mailing Address: Home Phone: Work Phone: Cell Phone: _______e-Mail Address: ______

Request for Variance

PROPERTY INFORMATION:

Page 2 of 8 Revised 5/8/2013

Proposed Name of Subdivision (if applicable):

911 street address for the Subject Property, if established:

OWNER INFORMATION – Lot 80:	
Property Owner's Full Legal Name: <u>CSK Homes, LLC</u>	
Property Owner's Mailing Address: 10108 Thomas Ln.	Dripping Springs, Tx 78620
Home Phone: 512.567.9810	Work Phone:
Cell Phone:	e-Mail Address: shannon.issendorf@gmail.com
IF APPLICABLE: Owner hereby gives <u>C. Michael V</u> permission to seek the variance stated herein, and any meeting of the Hays County Commissioners Court. Thereby certify that the above statements are true and	appeals thereof, if necessary, and to represent him/her at the
	Owner's Signature
STATE OF TEXAS COUNTY OF HOUS Subscribed and sworn to before me this 10 House (seal) CREYES MONROY All Motary Public, State of Texas My Comm. Exp. 04-24-2022 ID No. 13154745-5 COLORDON OF COLORDON	
APPLICANT INFORMATION (if different from Ow Applicant's Full Legal Name:	
Applicant's Mailing Address:	
Home Phone:	Work Phone:
Cell Phone:	e-Mail Address:
PROPERTY INFORMATION:	
Proposed Name of Subdivision (if applicable):	
911 street address for the Subject Property, if established	:

Legal des	cription:			
Lots 79 &	80, Block, Subd	livision Woodcreek		Sec 11 Phace
ï	f not located in a subdiv	ision: Survey		, Thase
	•	Abstract	Recorded (Vol/Page))
I	nis number can be ot	roperty ID Numbers: R5037	3, R50324	for the Subject Property at
Hays Cou	ity Precinct in which the	e subject property is located: obtained by calling (512) 393	Precinct 3	
ACTION	REQUESTED:			
V th re v un V V V V V All Applie	ariance in the design, ce Regulations that is a quirements under Countries of the design, conder Chapters 711 and 7 ariance in the alignment of the Chapters 711 and 7 ariance for Conservatio 21.8.05 (1) through (8), are from the Regulation (specify):	the Regulations that does not construction, and operation for specifically authorized under the regulations for existing respective to the Regulations that in the design, and materials of construction, and materials of construction, and materials of construction and materials of construction and materials of construction. The Regulations that off the Developments issued under the sast they apply to the subdivicuous as they apply to the subdivicuous.	result in a change of class an OSSF permitted un TCEQ regulations and idential OSSFs that are placed to Manufactured Home wolve roadway alignment struction for Minor Counterwise comply with those Chapter 765 of the Resision of property in Hays	nder Chapters 711 and 741 of I involves minimum lot size required to be re-certified. Rental Community permitted ats and widths. aty Facility Use permits issued ase Chapters. egulations as allowed in Sec.
Section of Regulations being Appealed	Require	ements of Regulations	Varie	ance Sought from Requirements
Chapter 705 §5.05	Minimum for size and TCEQ permitte within Edwards Aquacre	for public groundwater system d public wastewater system nifer Contributing Zone is 0	temVariance sor 0.236 acre, for 0.252 acre, for (relocate comm for public group public wastewa	ught to allow minimum lot size of Lot 79, previously 0.258 acre, and Lot 80, previously 0.230 acre non lot line between lots by 6.80 fee undwater and TCEQ permitted ater system within EACZ

Section of Regulations being Appealed	Requirements of Regulations	Variance Cought Same D
	E CONTRACTOR OF THE PROPERTY O	Variance Sought from Requirements
and the second section of the second section is because the second section of the section of the second section of the second section of the second section of the second section of the second section of the second section of the second section of the second section of the second section of the second section of the second section of the section of the second section of the second section of the second section of the second section of the second section of the second section of the second section of the second section of the second section of the second section of the s	The state of the s	
,		
\$\frac{1}{2}\ldots\rightarrow\rig		
St. N. 10 Comment and		
A STATE OF THE PROPERTY OF THE		
nove activity		The state of the s
Ÿ		
in extra comment		
n on an and an an an an an an an an an an an an an		

HARDSHIP FINDINGS (attach additional sheets if necessary):

1. Describe the actual situation of the Subject Property and any special or unique condition(s) found thereon which may cause unusual and practical difficulty or unnecessary hardship if Applicant is made to comply with strict enforcement of the Development Regulations:

Applicants wish to relocate the common property line between Lots 79 and 80, a distance of 6.80 feet, taken from Lot 79, decreasing the lot size from 0.258 acre to 0.236 acre, and adding to Lot 80, increasing the lot size from 0.230 acre to 0.252 acre, to accommodate an encroachment of a residence under construction caused by a surveying discrepancy between two existing sets of monuments, both found to match the record dimensions except that they were offset one to the other by 10.65 feet. The action requested is to relocate the common property line so as to allow for a 5-foot wide building setback and utility easement between the house and the adjusted property line. Since these lots were developed prior to the regulation, they were allowed to exist for building on the smaller size; however, any revisions to the original subdivision plat must adhere to the new regulation. In this case, it seems reasonable to allow a variance to relocate the property line to resolve the encroachment, without an encroachment agreement, with no increased density and with the lot sizes remaining nearly the same, only switched.

2. Describe how strict enforcement of the provisions of the Development Regulations that are sought to be varied will (a) deny the Applicant the privileges or safety commonly enjoyed by neighboring or similarly situated property in Hays County with similarly timed development and (b) deprive the Applicant the reasonable use of his land, and that failure to approve the variance would result in undue hardship to the Applicant and/or a regulatory taking:

Request for Variance

Page 5 of 8 Revised 5/8/2013 It seems reasonable to allow the applicants the ability to resolve an encroachment without resorting to an encroachment agreement, that lenders tend to avoid, and that does not really change the lot sizes except to switch them.

3. Described how the granting of a variance will not be detrimental to public health, safety, and welfare, will not be injurious to other property, or will not prevent the orderly development of the land in the area in accordance with the Development Regulations:

As explained in paragraph 2, the requested action resolves the encroachment without the undesirable encroachment agreement and without any real change to what already existed.

4. The hardship sought to be avoided is NOT the result of (a) the Applicant's own actions (self-imposed or self-created) and/or (b) economic or financial hardship because:

The existing conditions that caused the encroachment were completely unknown to all parties involved and the proposed resolution does no harm to the spirit of the regulations.

5. Describe how the variance will improve the functionality of the development on the Subject Property:

The existing building, which is under construction, lies on two lots with different ownership. Clear title can only be gained after the encroachment has been resolved and any other option would be an extreme hardship to the applicants.

6. Describe how the variance will improve the viability or sustainability of the conservation space for the purpose for which it is set aside. if applicable:
7. Describe how the variance will resolve a conflict between the provisions of the Development Regulations and any other applicable governmental requirements (specify the source of the other requirements):
净投资应表示影应证单设施的表示要求的 对常规企业类和企业的企业企业企业企业企业企业企业企业企业企业企业企业企业企业企业企业企业企业
PRE-SUBMITTAL CHECKLIST
CUCCY EACH ITEM TO INDICATE THAT IS HAS BEEN ASSESSED.

CRECK EACH ITEM TO INDICATE THAT IS HAS BEEN COMPLETED. IF AN ITEM DOES NOT APPLY, INDICATE BY PLACING "NA" IN THE CHECK BOX.

Committee Commit	Completed Subdivision Plat Submittal Form or Application for Development for Make checks payable to the "Hays County Treasurer" and on the check.	opment Authorization. d write your Driver's License Number
Request f	for Variance	Page 6 of 3

Page 6 of 8 Revised 5/8/2013

	Other - List any other supplemental information submitted with this Application:	
	Amended Plat of Lots 79 and 80, Woodcreek Section 11	
		_
计论章表示论	。 1. 化普勒特拉克斯特特特特特特特特特特特特特特特特特特特特特特特特特特特特特特特特特特特	rår:

Request for Variance

OWNER'S/APPLICANT'S CERTIFICATION:

I hereby certify that I have carefully read the complete application and know the same is true and correct. I hereby agree to comply with all provisions of local, State, and Federal Laws whether they are herein specified or not. As the Owner of the above property or a duly authorized Applicant, I hereby grant permission to the County to enter the premises and make all necessary inspections and to take all other actions necessary to review and act upon this Application.

Print Mame

STATE OF TEXAS COUNTY OF HAYS

Subscribed and sworn to before me this Mil

107/1 ____day of __

April 12 3/20

>(senl)

Notary Public, State of Texas My Commission expires:

GALDEROCOPTE STRONG COAST DECRESON O REYES MONROY

Movary Public, State of Texas

My Comm. Exp. 04-24-2021

ID No. 13154245-5

AGENDA ITEM REQUEST FORM

Hays County Commissioners Court Tuesdays at 9:00 AM

Request forms are due in Microsoft Word Format via email by 2:00 p.m. on Wednesday.

AGENDA ITEM

Discussion and possible action to authorize the County Judge to execute a modified Facility Use Agreement between Hays County and Texas State University regarding a location to quarantine Hays County First Responders related to COVID-19 response & recovery; and to identify the source of funding for the Agreement.

ITEM TYPE	MEETING DATE	AMOUN	T REQUIRED
ACTION-MISCELLANEOUS	June 30, 2020		
LINE ITEM NUMBER			
AUDITOR COMMENTS.	AUDITOR USE ONLY		
AUDITOR COMMENTS:			
PURCHASING GUIDELINES FOLLOWED:	N/A AUDITOR REV	/IEW: N/A	
REQUESTED BY		SPONSOR	CO-SPONSOR
VILLALOBOS		BECERRA	N/A
SUMMARY			
See attached Facility Use Agreement			

Texas State University Facility Use Agreement

Agreement Date: June _____, 2020

Organization: Hays County

Facility: Bobcat Village Building #6

18 one-bedroom apartments12 two-bedroom apartments

Date(s) of Use: June ___, 2020 to July 31, 2020

Purpose: For the purpose of quarantine of Hays County First Responders. This

includes all first responders within municipalities, Emergency Services

Districts and county government.

This document reflects the agreement between Texas State University ("Texas State") and the Organization for potential use of 30 bedrooms in the Facility on the dates of use.

1. Terms and Conditions

- 1.01 Texas State grants the Organization permission to use Building #6 in its facility, see Exhibit "A" attached, on the dates of use and for the purpose set forth above. The Organization agrees to use Texas State's facility according to the terms of this agreement. This permission to use the facility does not include dining services, security, housekeeping, or maintenance.
- 1.02 The Organization will pay Texas State for use of the facility as follows: \$35.00 per night per bedroom actually used, according to the following terms:
 - 1. Apartments are fully furnished with a double-bed, desk and desk chair, sofa and side chair, kitchen seating, full appliance package (stove, refrigerator, microwave, dishwasher, washer, and dryer).
 - 2. Each bedroom has its own bathroom (sink, toilet, shower/bath). Units will be clean upon arrival; however, no cleaning will be performed during the individual's stay. Cleaning will only be performed 24 hours after unit has been vacated; cleaning services are not provided on weekends. Spaces can be made available again within 72 hours of vacancy, depending upon the day of the week.
 - 3. No pillows, linens, towels, or other bedding is available.
 - 4. No kitchen accessories are available (including dishware, silverware, drinkware, pots, pans, etc. nor any hand, dish, dishwasher, or laundry soap)
 - 5. No housing staff are available to assist in daily health monitoring.

- 6. Department of Housing and Residential Life (DHRL) Staff are only available from 8 am to 10 pm for check in; DHRL will be contacted directly by Raymond Loriaux, at Raymond.Loriaux@txstate.edu or 512-245-8255, cell 210-380-8541, acting as an intermediary between Texas and Hays County. Once arrangements have been made DHRL staff will meet the Hays County representative at Building.
- 7. Key management will be processed and administered by DHRL Staff only, within the hours stated above.
- 8. After hours unit requests, will be handled on a case by case basis to accommodate the request.
- 9. Keys will only be issued out upon request when a unit is needed. Only one key will be checked out for each bedroom. Texas State will need to know to whom the key will be given; if key is not returned, a lock-replacement charge of \$40.55 will be assessed. Check-out is not confirmed until the key is returned to the DHRL Main Office, and signed in. Failure to return the key may result in additional daily charges as well as a lock replacement.
- 10. Upon request a Parking permit will be issued for those occupying a unit. Contact for a parking permit is: Melissa Stein, 512-245-6630, ms48@txstate.edu.
- 11. Individuals making food or other deliveries to someone occupying a unit, <u>may not enter the unit</u>, but must leave the delivery at the door of the unit.
- 12. Hays County will provide bedding, food services and other needs as necessary during the period of the quarantine.
- 13. A personnel tracking data sheet will be provided by the Hays County staff listed below, to DHRL Staff and designated university staff to ensure the proper identification of the first responders who are utilizing a unit for quarantine:

The data sheet will include:

Name

Department

Department Badge Number or ID number

Vehicle information (License plate).

Check-in Date: Check-out Date:

A data sheet will be provided by Hays County Staff; includes the following:

Alex Villalobos (Hays County POC) cell#512-618-8742

Mike Jones (Hays County POC) cell#512-618-0302

Chief Jim Swisher (key management) cell # 512-757-9033

Hays County Health Director Tammy Crumley 512-618-1527

1.03 Organization agrees to pay Texas State all final charges within thirty (30) days of receipt of an invoice for such charges. Invoices are to be mailed to: Hays County Accounts Payable, Attn.: Kimberly Andrews, 712 S. Stagecoach Trail, Suite 1071, San Marcos, Texas 78666. Payment of the invoices is to be mailed to: Texas State University, c/o Department of Housing and Residential Life, 601 University Dr., San Marcos, TX 78666.

- 1.04 If Organization requests in writing, Texas State will arrange, at Organization's expense, security, police, and other personnel as Texas State deems necessary. Organization may use volunteer or paid staff other than those furnished by Texas State except for physical plant personnel and university police which Texas State may provide as Texas State deems necessary.
- Organization may not sublease or allow any other person or organization to use the facility under this agreement without Texas State's prior written consent.
- 1.06 Organization agrees to pay Texas State within thirty (30) calendar days of receipt of Texas State's invoice for its costs incurred in preparation for the Organization's event.

Texas State reserves the right to cancel this agreement for cause. Such cause is defined as breach of this agreement.

2. <u>Insurance and Indemnification</u>

- Organization will purchase and maintain during the event public liability and property damage insurance in at least the minimum amounts of \$1,000,000 per occurrence and \$3,000,000 aggregate. The insurance will name Texas State and the Texas State University System as an additional named insured. Organization will provide Texas State with evidence of such insurance before the event and at any other time that Texas State may request.
- 2.02 ORGANIZATION RELEASES THE TEXAS STATE UNIVERSITY SYSTEM BOARD OF REGENTS, THE TEXAS STATE UNIVERSITY SYSTEM, TEXAS STATE UNIVERSITY, AND THEIR RESPECTIVE REGENTS, EMPLOYEES, AGENTS, AND OFFICERS (HEREAFTER REFERRED TO IN THIS PARAGRAPH AS RELEASEES) FROM ANY AND ALL CLAIMS AND CAUSES OF ACTION OF ANY KIND WHATSOEVER, INCLUDING BUT NOT LIMITED TO CLAIMS AND CAUSES OF ACTION FOR PERSONAL INJURY, INCLUDING DEATH, **PROPERTY** DAMAGE, LOSS **OF USE** \mathbf{AT} **COMMON-LAW**, STATUTORY, OR OTHERWISE, KNOWN OR UNKNOWN, NOW EXISTING OR THAT MIGHT ARISE HEREAFTER, DIRECTLY OR INDIRECTLY ARISING FROM THE ORGANIZATION'S USE OF THE FACILITY PURSUANT TO THIS AGREEMENT.
- 2.03 TO THE EXTENT PERMITTED BY LAW, THE ORGANIZATION AGREES TO INDEMNIFY AND HOLD HARMLESS THE TEXAS STATE UNIVERSITY SYSTEM BOARD OF REGENTS, THE TEXAS STATE UNIVERSITY SYSTEM, TEXAS STATE UNIVERSITY, AND THEIR RESPECTIVE REGENTS, EMPLOYEES, AGENTS, AND OFFICERS (HEREAFTER REFERRED TO IN THIS PARAGRAPH AS RELEASEES) FROM ANY AND ALL CLAIMS, CAUSES OF ACTION OR DEMANDS

FROM ANY AND ALL CLAIMANTS THAT MAY OCCUR OR ARISE FROM THE ORGANIZATION'S USE OF THE FACILITY. IT IS EXPRESSLY UNDERSTOOD AND AGREED THAT THIS INDEMNITY AGREEMENT APPLIES TO ALL CLAIMS, CAUSES OF ACTION, DEMANDS, KNOWN OR UNKNOWN, BASED IN STATUTE, CONTRACT, COMMON LAW, OR OTHERWISE AND INCLUDING BUT NOT LIMITED TO THOSE CLAIMS, CAUSES OF ACTION OR DEMANDS BASED ON THE ALLEGED NEGLIGENCE OR OTHER WRONGFUL ACT OR OMISSION OF RELEASEES. THE ORGANIZATION INTENDS TO INDEMNIFY RELEASEES FROM THE CONSEQUENCES OF THEIR OWN NEGLIGENCE. THIS INDEMNITY CLAUSE SHALL NOT BE CONSTRUED AS A WAIVER OF SOVEREIGN IMMUNITY BY ORGANIZATION AS TO THIRD PARTIES.

3. Facility

- Organization accepts the facility "as is." Neither Texas State nor its representatives have made promises with respect to the facility except as set forth in this agreement.
- Organization will leave the facility in the same condition as it was when the Organization began its use, except for normal wear and tear. The Organization will use the facility only for the purposes described herein. The Organization will not alter the facility in any way, including but not limited to driving nails, hooks, tacks, or screws into the facility, without Texas State's prior written consent. If the facility suffers property damage from any cause during the Organization's use of the facility, the Organization will, at Texas State's option, either repair the damage or pay Texas State the amount necessary for Texas State to repair the facility. Organization agrees that Texas State will determine the monetary amount necessary to repair the facility. Organization agrees to pay Texas State within thirty (30) calendar days of receipt of Texas State's invoice for repairs to the facility.
- 3.03 Texas State will provide standard lighting, heating, cooling, electrical power, water, and normal custodial services after check-out. However, if Texas State is unable to provide any of these due to circumstances beyond its control, such inability will not be a breach of this agreement.
- 3.04 Texas State will clean the Facility after check out at no additional expense unless there is damage or replacement costs that go beyond fair wear and tear. Organization will remove its equipment and property from the Facility within 24 hours after check-out.

4. General Provisions

4.01 This document reflects the only agreement between Texas State and Organization regarding this subject. It supersedes any prior written or oral agreements and can

be amended only by a subsequent writing signed by both Texas State and Organization.

- 4.02 This Agreement and all claims arising from this Agreement shall be interpreted and construed in accordance with the laws of the State of Texas, without regard to its conflict of laws principles. Any judicial action or proceeding between the parties relating to this Agreement and all claims arising from this Agreement shall be brought in the federal or state courts serving Hays County in the State of Texas.
- 4.03 The dispute resolution process provided for in Chapter 2260 of the Texas Government Code shall be used to resolve a dispute arising under this Agreement.
- 4.04 Notwithstanding any provision of this contract, nothing herein shall be construed as a waiver by Texas State of its constitutional, statutory, or common law rights, privileges, immunities, or defenses. To the extent the terms of this paragraph conflicts with any other provision in this contract, the terms of this paragraph shall control.
- 4.05 Nothing in this Agreement permits the Organization to use any of Texas State's logos and or trademarks and the Organization understands and agrees that such use is strictly prohibited.

Organization understands and agrees that Texas State is not sponsoring the event to be held in its facility by Organization. Organization is prohibited from referencing Texas State as a sponsor of the event in any form of marketing or media, including websites, social media and print media.

Texas State may immediately terminate this agreement in the event of a breach of this provision by the Organization. This provision shall remain in effect after the termination or expiration of this Agreement.

- 4.06 The Organization will not permit alcoholic beverage at the facility during the Organization's use and will not permit a nuisance at the facility. Prior written approval required for any alcoholic beverage activity, per UPPS 05.03.03.
- 4.07 Organization agrees that it will ensure that all its Employees, Subcontractors and Agents whose duties bring them upon Texas State's premises will obey the rules and regulations that are established by Texas State and the Texas State University System and will comply with reasonable directions Texas State's representatives may give to the Organization.

Organization is responsible for acts of its Employees, Subcontractors and Agents while on Texas State's premises. Accordingly, Organization agrees to take all necessary measures to prevent injury and loss to persons and property located on Texas State's premises.

- 4.08 Texas State strictly adheres to all statutes, court decisions and the opinions of the Texas Attorney General with respect to disclosure of public information under the Texas Public Information Act, Chapter 552, Texas Government Code. Organization is required to make any information created or exchanged with the state pursuant to this contract that is not otherwise excepted from disclosure under the Texas Public Information Act, available in a format that is accessible by the public at no additional charge to the state. The following format(s) shall be deemed to be in compliance with this provision: electronic files in Word, PDF, or similar generally accessible format.
- 4.09 Organization agrees to comply with all Texas State Policies including but not limited to the following and, at a minimum, shall apply to the Organization's employees, subcontractors, and agents while on the Texas State campus:
 - a. On-campus driving and parking;
 - b. Prohibition on smoking or tobacco use;
 - c. Fire safety;
 - d. Hazardous Materials;
 - e. Drug-free workplace; and,
 - f. Prohibition of sexual harassment, or harassment or discrimination based on race, color, national origin, veteran's status, age, sex, religion, disability, sexual orientation, gender identity or expression.

All University Policies and Procedures Statements may be viewed at http://www.txstate.edu/effective/upps/

- 4.10 In their execution of this agreement the parties and others acting by or through them shall comply with all federal and state laws prohibiting discrimination, harassment, and sexual misconduct. To the extent not in conflict with federal or state law, the parties agree not to discriminate on the basis of race, color, national origin, age, sex, religion, disability, veterans' status, sexual orientation, gender identity or gender expression. Any breach of this covenant may result in termination of this agreement.
- 4.11 Organization will provide representation that it has conducted the following background checks on its officers, employees, or other persons it causes to be on the campus:
 - a. Sex offender and criminal history databases where the above individuals will be placed on the campus, working with or around students;
 - b. Criminal history and credit history background checks where the above individuals will be handling money, informational technology, or other security- sensitive areas as determined by University;
 - c. Organization will not knowingly assign any individual to provide services on University's premises who has a history of criminal conduct unacceptable for a university campus or healthcare center, including violent or sexual offenses.

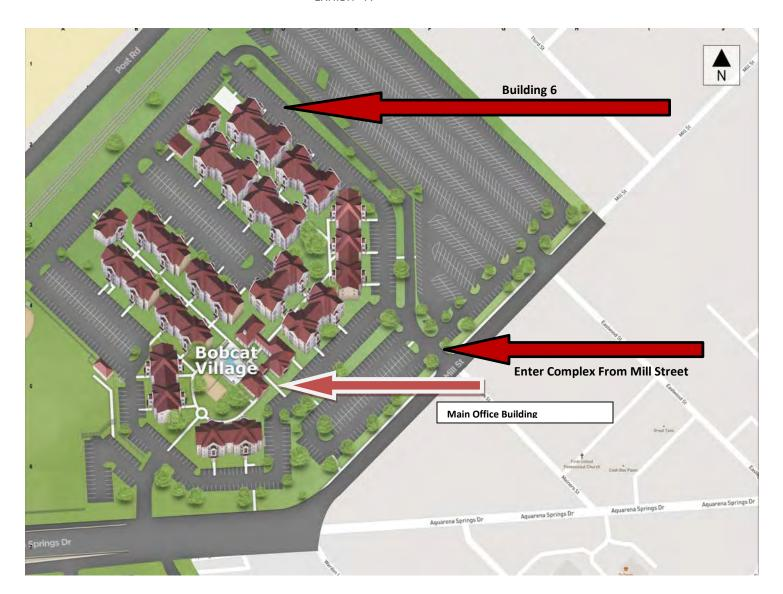
Organization will provide the University a letter signed by an authorized representative of the Organization certifying compliance with this Section.

- 4.12 In accordance with Texas Education Code Section 51.9335 (h), any Contract for the acquisition of goods and services to which an institution of higher education is a party, a provision required by applicable law to be included in the Agreement or Contract is considered to be a part of the executed Agreement or Contract without regard to:
 - a. Whether the provision appears on the face of the Agreement or Contract; or
 - b. Whether the Agreement or Contract includes any provision to the contrary.
- 4.13 Pursuant to Texas Government Code, Section 2270.002, Organization represents and warrants that: 1) it does not boycott Israel; and 2) will not boycott Israel during the term of the Agreement.

Effective as of June___, 2020.

Have County

11uys County		
By:	Date:	_
Texas State University		
By:	Date:	
Eric Algoe,		
Vice President, Finance and Support Services		



AGENDA ITEM REQUEST FORM

Hays County Commissioners Court

Tuesdays at 9:00 AM

Request forms are due in Microsoft Word Format via email by 2:00 p.m. on Wednesday.

AGENDA ITEM

Discussion and possible action to accept the initial 20% (\$966,152) Coronavirus Relief Funds (CRF) for COVID-19 Response and Recovery efforts and amend the budget accordingly.

ITEM TYPE	MEETING DATE	AMOU	NT REQUIRED
ACTION-MISCELLANEOUS	June 30, 2020		N/A
LINE ITEM NUMBER			
Fund 009			
	AUDITOR USE ONL		
AUDITOR COMMENTS:			
PURCHASING GUIDELINES FOLLOWED:	N/A AUDITOR F	REVIEW: N/A	
REQUESTED BY		SPONSOR	CO-SPONSOR
VILLALOBOS		BECERRA	N/A

SUMMARY

On June 9, 2020 the Commissioners Court authorized the submission of certifications to the Texas Department of Emergency Management (TDEM) related to the CRF funds. Under the CARES Act, pursuant to section 601 of the Social Security Act, as added by section 5001 of the Coronavirus Aid, Relief, and Economic Security Act, Pub. L. No. 116-136, div. A, Title V (Mar. 27, 2020), Hays County is eligible to receive grant payments from the State of Texas related to COVID-19 recovery and response efforts.

The initial funding has been received in our bank (\$966,152) and will be utilized for response and recovery efforts related to the COVID-19 Pandemic. A detailed plan and recommended programs will be submitted to the Court for review and approval.

A minimum of 75% of this allotment (\$724,884) must be spent in the following categories:

- 1. Medical expenses
- 2. Public health expenses
- 3. Payroll expenses for employees substantially dedicated to mitigating or responding to the public emergency

The remaining 25% allotment (\$241,628) may be spent in any of the following categories:

- 4. Expenses of actions to facilitate compliance with COVID-19-related public health measures,
- 5. Expenses associated with the provision of economic support in connection with the COVID-19 public health emergency
- 6. Any other COVID-19-related expenses reasonably necessary to the function of government that satisfy the Fund's eligibility criteria.

Funds will be budgeted appropriately, upon court approval of program expenditures.

AGENDA ITEM REQUEST FORM

Hays County Commissioners Court

Tuesdays at 9:00 AM

Request forms are due in Microsoft Word Format via email by 2:00 p.m. on Wednesday.

AGENDA ITEM

Discussion and possible action to accept a grant award under the 2020 Help America Vote Act (HAVA) Cares Act Elections Security Sub-grant to Texas Counties and amend the budget accordingly.

ITEM TYPE	MEETING DATE		AMOUN	T REQUIRED
ACTION-MISCELLANEOUS	June 30, 2020		\$	16,000
LINE ITEM NUMBER				
008-655-99-137				
	AUDITOR USE ON	ILY		
AUDITOR COMMENTS:				
PURCHASING GUIDELINES FOLLOWED:	N/A AUDITOR	REVIEW:	MARISOL VIL	LARREAL-ALONZO
REQUESTED BY			SPONSOR	CO-SPONSOR
Jennifer Anderson	1	В	BECERRA	N/A

SUMMARY

As authorized under Section 101 of the Help America Vote Act of 2002 (P.L. 107-252) (HAVA) and provided for in the Consolidated Appropriations Acts, 2018 (Public Law 115-141) and 2020 (Public Law 116-93), the purpose of this award is to "improve the administration of elections for Federal office, including to enhance election technology and make election security improvements" to the systems, equipment and processes used in federal elections. Total expenditures exceeding \$40,000 must be matched at 20% using county funds, e.g., if a county requests \$120,000, \$80,000 must be matched at 20%.

Contract: TX18101001-01-105

Grant Period: 12/21/2019 - 12/31/2021

Federal Share \$120,000

County Matching Funds \$16,000

Budget Amendment:

Increase Intergovernmental_Capital: .4304 - (\$120,000) - federal funds Increase Permanent Transfer-GEN .4904_001 - (\$16,000) - county match

Increase Software Capital .5718 700 - \$136,000

Decrease GEN Co-Wide Contingencies .5399 - \$(16,000)

Increase GEN Permanent Transfer-HAVA .5901 008 - \$16,000

2020 HELP AMERICA VOTE ACT (HAVA) ELECTION SECURITY SUB-GRANT TO TEXAS COUNTIES

Notice of Grant Award

Grantee: Hays

Grantee: Hays

Grantor: Texas Secretary of State
P.O. Box 12887
Austin, TX 78711

Obligation Information

Funds Description

This obligation of funds constitutes the subgrantee's allocation of funds provided by the State of Texas under its grants from the U.S. Election Assistance Commission (52 U.S.C. §§ 20901, 20903-20905) authorized by the U.S. Congress under the Consolidated Appropriations Act, 2018 (Public Law 115-141) and U.S. Congress under the Consolidated Appropriations Act, 2020 (Public Law 116-93).

Funding Information	Are you requesting more than \$40,00	00?	
	Maximum Award Requested Amount		
Federal Share	\$120,000	\$	120,000
Required Matching Funds	\$16,000	\$	16,000

Purpose

As authorized under Section 101 of the Help America Vote Act of 2002 (P.L. 107-252) (HAVA) and provided for in the Consolidated Appropriations Acts, 2018 (Public Law 115-141) and 2020 (Public Law 116-93), the purpose of this award is to "improve the administration of elections for Federal office, including to enhance election technology and make election security improvements" to the systems, equipment and processes used in federal elections.

Receipt of Funds

All funds must be deposited into an interest-bearing account in a fund designated for HAVA funds. Interest earned on this award's funds and any net program income shall be retained in the fund and used for allowable activities described in Section 101 of HAVA. Program income is defined as revenue received from a grant-supported activity during the grant period, such as fees from the use or rental of real or personal property acquired with grant funds.

Matching Funds

Total expenditures exceeding \$40,000 must be matched at 20% using county funds, e.g., if a county requests \$120,000, \$80,000 must be matched at 20%.

Grant Administration

Award recipients and sub-recipients must adhere to all applicable federal and state requirements including Office of Management and Budget (OMB) guidance: <u>Title 2 C.F.R. Subtitle A, Chapter II, Part 200-Uniform Administrative</u>

Requirements, Cost Principles, and Audit Requirements for Federal Awards (2 C.F.R. § 200) and the <u>Texas Uniform Grant Management Standards (UGMS)</u> maintained by the Texas Comptroller of Public Accounts.

Reporting Requirements

- 1. The county must comply with all expenditure reporting requirements prescribed by the Secretary of State and other reports deemed necessary by the Secretary of State or the federal government.
- 2. The final expenditure report must be submitted to the Secretary of State no later than January 31, 2022. Any unexpended funds will revert back to the state.
- 3. Failure to comply with any and all reporting requirements may result in the Secretary of State withholding any funds distributed to the county, including, but not limited to, Chapter 19 funds, Primary Finance funds issued pursuant to Chapter 173, Texas Election Code, and any other HAVA funding awarded to the county.

Award Contingencies

This award is contingent upon the completion of the following activities:

- 1. Completion of the data entry fields in this agreement, including the electronic signature of the county judge.
- 2. A resolution from the county commissioners court acknowledging certain terms and conditions.
- 3. Implement or have implemented the Drug-Free Workplace Requirements of 2 C.F.R. § 182.200 and comply with subpart C of 2 C.F.R. Part 180- Debarment & Suspension & include in lower-tier covered transactions.

Acknowledgement

By signing this award agreement, the county agrees to comply with all terms and conditions in this Notice, including the attached HAVA Assurances.

PAK			
	06/10/2020		
Ruth R. Hughs		Ruben Becerra	
Texas Secretary of State		Hays	County Judge

Required County Match
Describe how the county will meet the required match.
County Funds will be used to meet the required match.
Funding Purpose Areas
Describe how the county will use the funds outlined in this award to "improve the administration of elections for federal office, including enhancements to elections related information systems and technologies and election security improvements" to include systems, equipment and processes used in federal elections. Where applicable, identify the method or tool used to arrive at the election security need, including but not limited to, an election security assessment, SOS-prescribed policies and templates, federal election security resources, etc.
Voting Equipment: Upgrades and replacement equipment – must be HAVA-compliant and paper verifiable
Proposed Activities:
Election Auditing: Costs to conduct review after polls close for the purpose of determining whether the votes were counted
accurately
Proposed Activities:
Voter Registration Systems: Costs to enhance voter registration system security
Proposed Activities:
The proposed activities include new voter registration software.
Cyber Security: Security enhancements to protect the election process (e.g., remediation from election security assessments)
Proposed Activities:
Communications: Costs needed to communicate with the public regarding election security
Proposed Activities:

SINGLE POINT OF CONTACT AND PAYMENT INFORMATION

Name _	Jennifer Anderson			
Title	Elections Administrator			
Phone _	(512) 393-7310	Fax _	(512) 878-6699	
Email _	elections@co.hays.tx.us			
Address	712 S. Stagecoach Trail Ste.	102 San Ma	arcos, TX 78666-62	294-
Mail Co	ode*029			
provide	ents will be issued using the county the three-digit mail code in the spa contact your county treasurer/audito	ace provided	17460022415 d above. If you are	_

HAVA GRANT ASSURANCES

Resolution from the Governing Body

A resolution from the county Commissioners Court must be on file with the Secretary of State that includes, at a minimum, the following statements (the same resolution may be used for any HAVA funds awarded to the county provided the statements remain true and correct):

Commissioners Court agrees that the expenditure of the funds will be in accordance with applicable federal
and state law and any agreement between County and the State of Texas, Office of the Secretary of State as
authorized under Section 101 of the Help America Vote Act of 2002 and in consultation and agreement with the county
election official(s) as defined in Sections 12.001 and 31.091 of the Texas Election Code.
Commissioners Court agrees to assign a single point of contact (SPOC) to act on behalf of the county in
communicating with the Office of the Secretary of State, including the submission of all necessary reports.
Commissioners Court agrees claims against the fund shall be audited and approved in the same manner as
other claims against the county before they are paid.
Commissioners Court agrees that it will not consider the availability of the funds in adopting the county
budget.
Commissioners Court agrees that in the event of loss, misuse, or noncompliance pursuant to any grant award
agreement with the Secretary of State, Commissioners Court assures that the funds will be returned to the
Office of the Secretary of State in full.

State Voting System Certification

If equipment or software is being acquired that requires Secretary of State prior approval pursuant to Section 123.035 of the Texas Election Code, the county must comply with the following:

- 1. Provide a copy of the relevant portions of the contract containing the identifying information that the Secretary of State needs to determine whether the version of what is being acquired under the contract complies with the applicable requirements.
- 2. The county may not expend funds unless it has received a letter from the Secretary of State confirming that the acquisition under the contract satisfies the applicable requirements for approval.

Financial Management Standards

The financial management system of the county must meet the following standards:

- 1. Financial reporting. Accurate, current, and complete disclosure of the financial results of financially assisted activities must be made in accordance with the financial reporting requirements of the grant award.
- 2. Accounting records. The county must maintain records which adequately identify the source and application of funds provided for financially-assisted activities. These records must contain information pertaining to grant awards and authorizations, obligations, unobligated balances, assets, liabilities, outlays or expenditures, and income.
- 3. Internal control. Effective control and accountability must be maintained for all grant award cash, real and personal property, and other assets. The county must adequately safeguard all such property and must assure that it is used solely for authorized purposes.
- 4. Budget control. Actual expenditures or outlays must be compared with budgeted amounts for each grant award. Financial information must be related to performance or productivity data, including the development of unit cost information whenever appropriate or specifically required in the grant award agreement. If unit cost data are required, estimates based on available documentation will be accepted whenever possible.
- 5. Allowable cost. Applicable OMB cost principles, agency program regulations, and the terms of grant award agreement will be followed in determining the reasonableness, allowability, and allocability of costs.
- 6. Source documentation. Accounting records must be supported by such source documentation as canceled checks, paid bills, payrolls, time and attendance records, contract and grant award documents, etc.
- 7. The Secretary of State or its designee may review the adequacy of the financial management system of any applicant for financial assistance as part of a pre-award review or at any time subsequent to award.

Procurement

The county shall use its own procurement procedures and regulations, provided that the procurement conforms to applicable laws and the standards identified in Chapter III (State Uniform Administrative Requirements for Grants and Cooperative Agreements), Subpart C, Section 36 of the Uniform Grant Management Standards.

Property Management

Procedures for managing equipment (including replacement equipment), whether acquired in whole or in part with grant funds, until disposition takes place will, at a minimum, meet the following requirements:

- 1. Property records must be maintained that include a description of the property, a serial number or other identification number, the source of property, who holds title, the acquisition date and cost of the property, percentage of the Secretary of State participation in the cost of the property, the location, use and condition of the property, and any ultimate disposition data including the date of disposal and sale price of the property.
- 2. A physical inventory of the property must be taken and the results reconciled with the property records at least once every two years.
- 3. A control system must be developed to ensure adequate safeguards to prevent loss, damage, or theft of the property. Any loss, damage, or theft shall be investigated. Certain types of equipment are classified as "controlled assets". The Comptroller's State Property Accounting User Manual, available on the Internet, contains the most current listing.

- 4. Adequate maintenance procedures must be developed to keep the property in good condition.
- 5. Counties should attempt to get trade-in value or sell HAVA-funded equipment after it is no longer needed for its original intended purpose, and use the proceeds toward replacement equipment or other related activities. Proper sales procedures must be established to ensure the highest possible return.

Records Retention

- 1. The county must maintain records for at least three years following the submission of the final expenditure report.
- 2. If any litigation, claim, negotiation, audit or other action involving the records has been started before the expiration of the 3-year period, the records must be retained until completion of the action and resolution of all issues which arise from it, or until the end of the regular 3-year period, whichever is later.

Compliance Reviews

- 1. Compliance reviews include programmatic and financial auditing.
- 2. The Secretary of State reserves the right to conduct its own audit or contract with another entity to audit the county.
- 3. The Secretary of State or its designee may conduct compliance reviews throughout the existence of a grant or conduct an audit after the grant period has ended. The county must make all grant-related records available to the Secretary of State or its representatives unless the information is sealed by law.
- 4. Compliance reviews may be on-site or desk reviews and may include any information that the Secretary of State deems relevant to the project.

Remedies for Noncompliance

If a county fails to comply with any term or condition of this award agreement or any applicable statutes, rules, regulations, or guidelines, Secretary of State may take one or more of the following actions:

- 1. Require the return of funds if disbursements have already been made.
- 2. Temporarily withhold all payment to the county pending correction of the deficiency by the county.
- 3. Temporarily withhold all payments for other HAVA grant funds awarded to the county pending correction of the deficiency by the county.
- 4. Disallow all or part of the cost of the activity or action that is not in compliance.
- 5. Impose administrative sanctions, other than fines, on the county.
- 6. Withhold further HAVA grant funds from the county.
- 7. Terminate the award agreement in whole or in part.
- 8. Exercise other remedies that may be legally available.

Collection of Amount Due

Any funds paid to the county in excess of the amount to which the county is finally determined to be entitled under the terms of the award constitute a debt to the Secretary of State. If not paid within 30 days after demand, the federal or state agency may reduce the debt by:

- 1. Making an administrative offset against other requests for reimbursements;
- 2. Withholding payments otherwise due to the county; or
- 3. Other action permitted by law.

Except where otherwise provided by statutes or regulations, the federal government may charge interest on an overdue debt in accordance with the Federal Claims Collection Standards (4 CFR Ch. II). The date from which interest is computed is not extended by litigation or the filing of any form of appeal.

Standard Federal Assurances

Certification Regarding Lobbying for Contracts, Grants, Loans and Cooperative Agreements

The signing authority certifies, to the best of his or her knowledge and belief, that:

- (1) No Federal appropriated funds have been paid or will be paid, by or on behalf of the signing authority, to any person for influencing or attempting to influence an officer or employee of an agency, a Member of Congress, an officer or employee of Congress, or an employee of a Member of Congress in connection with the awarding of any Federal contract, the making of any Federal grant, the making of any Federal loan, the entering into of any cooperative agreement, and the extension, continuation, renewal, amendment, or modification of any Federal contract, grant, loan, or cooperative agreement.
- (2) If any funds other than Federal appropriated funds have been paid or will be paid to any person for influencing or attempting to influence an officer or employee of any agency, a Member of Congress, an officer or employee of Congress, or an employee of a Member of Congress in connection with this Federal contract, grant, loan, or cooperative agreement, the signing authority shall complete and submit Standard Form-LLL, "Disclosure of Lobbying Activities," in accordance with its instructions.
- (3) The signing authority shall require that the language of this certification be included in the award documents for all subawards at all tiers (including subcontracts, subgrants, and contracts under grants, loans, and cooperative agreements) and that all subrecipients shall certify and disclose accordingly. This certification is a material representation of fact upon which reliance was placed when this transaction was made or entered into. Submission of this certification is a prerequisite for making or entering into this transaction

imposed by Section 1352, Title 31, U.S. Code. Any person who fails to file the required certification shall be subject to a civil penalty of not less than \$10,000 and not more than \$100,000 for each such failure.

Certification Regarding Trafficking in Persons

The signing authority certifies to his or her understanding that this grant is subject to the requirements of Section 106(g) of the Trafficking Victims Protection Act of 2000, as amended (22 U.S.C. § 7104) as follows:

- I. Provisions applicable to a recipient that is a private entity.
 - A. You as the recipient, your employees, subrecipients under this award, and subrecipients' employees may not:
 - 1. Engage in severe forms of trafficking in persons during the period of time that the award is in effect;
 - 2. Procure a commercial sex act during the period of time that the award is in effect; or
 - 3. Use forced labor in the performance of the award or subawards under the award.
 - B. We as the federal awarding agency may unilaterally terminate this award, without penalty, if you or a subrecipient that is a private entity
 - 1. Violates a prohibition in paragraph A of this award term; or
 - 2. Has an employee who violates a prohibition in paragraph A of this award term through conduct that is either:
 - a) Associated with performance under this award; or
 - b) Imputed to you or the subrecipient using the standards and due process for imputing the conduct of an individual to an organization that are provided in 2 CFR Part 180, "OMB guidelines to Agencies on Government-wide Debarment and Suspension (Nonprocurement)".
- II. Provisions applicable to a recipient other than a private entity. We as the Federal awarding agency may unilaterally terminate this award, without penalty, if a subrecipient that is not a private entity—
 - A. Is determined to have violated an applicable prohibition of paragraph I.A of this award
 - B. term; or
 - C. Has an employee who is determined by the agency official authorized to terminate the award to have violated an applicable prohibition in paragraph I.A of this award term through conduct that is—
 - 1. Associated with performance under this award; or
 - 2. Imputed to you using the standards and due process for imputing conduct of an individual to an organization that are provided in 2 CFR Part 180, "OMB 12 Guidelines to Agencies on Government-wide Debarment and Suspension (Nonprocurement)," as implemented by our agency at 2 CFR Part 2200.
- III. Provisions applicable to any recipient.
 - A. You must inform us immediately of any information you receive from any source alleging a violation of a prohibition in paragraph I A of this award term.
 - B. Our right to terminate unilaterally that is described in paragraph (1) and (2) of this section:
 - Implements section 106(g) of the Trafficking Victims Protection Act of 2000 (TVPA), as amended (22 U.S.C. 7104(g)), and
 - 2. Is in addition to all other remedies for noncompliance that are available to us under this award.
 - C. You must include the requirements of paragraph I A of this award term in any subaward you make to a private entity.
- IV. Definitions. For purposes of this award term:
 - A. "Employee" means either:

- 1. An individual employed by you or a subrecipient who is engaged in the performance of the project or program under this award; or
- 2. Another person engaged in the performance of the project or program under this award and not compensated by you including, but not limited to, a volunteer or individual whose service are contributed by a third party as an in-kind contribution toward cost sharing or matching requirements.
- B. "Forced labor" means labor obtained by any of the following methods: the recruitment, harboring, transportation, provision, or obtaining of a person for labor or services, through the use of force, fraud, or coercion for the purpose of subjection to involuntary servitude, peonage, debt bondage, or slavery.
- C. "Private entity":
 - 1. Means any entity other than a State, local government, Indian tribe, or foreign public entity, as those terms are defined in 2 CFR §175.25.
 - 2. Includes:
 - a) A nonprofit organization, including any non-profit institution of higher education, hospital, or tribal organization other than one included in the definition of Indian tribe at 2 CFR § 175.25(b).
 - b) A for-profit organization.
- D. "Severe forms of trafficking in persons," "commercial sex act," and "coercion" have the meanings given at section 103 of the TVPA, as amended (22 U.S.C. § 7102).

AGENDA ITEM REQUEST FORM

Hays County Commissioners Court

Tuesdays at 9:00 AM

Request forms are due in Microsoft Word Format via email by 2:00 p.m. on Wednesday.

AGENDA ITEM

Discussion and possible action to authorize On-Site Sewage System Permit for the Barton Springs Mill and grant a variance to Section 10. W. 1. of the Hays County Rules for On-Site Sewage Facilities at 16604 Fitzhugh Road, Dripping Springs, Texas 78620.

MEETING DATE		AMOU	NT REQUIRED			
June 30, 2020						
LINE ITEM NUMBER						
AUDITOR USE ONLY						
PURCHASING GUIDELINES FOLLOWED: N/A AUDITOR REVIEW: N/A						
	SI	PONSOR	CO-SPONSOR			
oment Services		SMITH	N/A			
	June 30, 2020 AUDITOR USE ONLY	June 30, 2020 AUDITOR USE ONLY N/A AUDITOR REVIEW:	June 30, 2020 AUDITOR USE ONLY N/A SPONSOR			

SUMMARY

James Brown, owner of Barton Springs Mill, is proposing an On-Site Sewage System to serve a new proposed flour mill and bakery building. This business is on a 2.5 acre tract of land that the owners will soon be platted. The water supply for the business will be a TCEQ permitted public water supply that uses trucked in water.

The system designer, David McGhee, R.S., has designed a non-standard treatment system with flow equalization. After treatment, the effluent will be dispersed via drip irrigation for a maximum daily rate of 600 gallons.

The property owner is requesting a variance to Section 10. W. 1. of the Hays County Rules for On-Site Sewage Facilities which specify that "A permit will not be issued for an On-Site Sewage Facility that is on a tract of land that is found to be in violation of the Hays County Development (Subdivision) Regulations." Their justification for the variance request is to allow for the construction to commence while the review process of the subdivision plat is concluded. Due to the length of time estimated remaining for the subdivision plat process to be fully executed, this is causing delays on the construction of the OSSF system.



REQUEST FOR VARIANCE APPLICATION PACKET

NOTICE TO APPLICANTS: IT IS YOUR RESPONSIBILITY TO THOROUGHLY READ AND UNDERSTAND THIS APPLICATION PACKET AND TO PROVIDE ALL INFORMATION REQUIRED HEREIN BEFORE THIS APPLICATION WILL BE ACCEPTED. INCOMPLETE APPLICATIONS WILL BE RETURNED.

WHAT IS A VARIANCE?

A variance is an adjustment in the application of the Hays County Development Regulations to a specific project based on special conditions or circumstances peculiar (unique) to the project where a literal enforcement of the Regulations will result in unnecessary hardship. A variance is in the nature of a waiver of the strict letter of the Regulations but in substantial compliance with them and without sacrificing their spirit and purpose where the variance is necessary to allow the property owner to enjoy the same or similar rights enjoyed by other similarly submitted applications for Development Authorizations.

WHO MAY SEEK A VARIANCE?

Variances may be requested by the Owner of the Subject Property (the holder(s) of a legal or equitable interest in real property as shown by the deed records of Hays County) or the Applicant (the person seeking approval of an Application on behalf of an Owner). If an application is submitted by an Applicant other than the Owner, the Owner must certify that the Applicant has his permission to submit the application on his behalf.

ON WHAT GROUNDS MAY I SEEK A VARIANCE?

Variances may be granted from any provision of the Hays County Development Regulations when the public interest or the requirements of justice demands relaxation of the strict requirements thereof or to avoid a regulatory taking. However, the Commissioners Court cannot grant any variance which conflicts with State or Federal law.

UNDER WHAT CIRCUMSTANCE MIGHT A REQUEST FOR VARIANCE NOT BE GRANTED?

Pecuniary hardship standing alone shall not be deemed to constitute undue hardship.

HOW DO I APPLY FOR A VARIANCE?

- 1. COMPLETE THE APPLICATION FOR A VARIANCE: After reviewing the entire Application packet carefully, prepare all the information requested on the Application. A complete Application must include all the information listed therein.
- 2. SUBMIT APPLICATION: Submit all the required application materials, along with a Subdivision Plat Submittal Form or Application for Development Authorization, to the Hays County Development Services Division at 2171 Yarrington Road, San Marcos, Texas. The Development Services staff cannot accept an incomplete application.

HOW LONG DOES IT TAKE TO COMPLETE THE VARIANCE PROCESS?

Variances are approved along the same timeline as the Applicant's Subdivision Plan Submittal or Application for Development Permit. Refer to those application packets for more information. If the Development Services Division determines that a proposed administrative variance does not or may not meet the criteria identified in Sec. 701.08.06 of the Regulations, approval of such proposed administrative variance will be deferred to the Commissioners Court.

HOW MUCH DOES A VARIANCE REQUEST COST?

A fee of \$100.00 must be paid at the time of the application is submitted and is non-refundable even if the application is denied.



REQUEST FOR VARIANCE Hays County, Texas

To be included with Plat Submittal or Application for Development Authorization

For Office Use Only	
Tracking Number:	
Date App. Received:	_
Precinct # in which located:	

INSTRUCTIONS: Complete all questions in this application. If an item does not apply, indicate by placing "NA" in the blank. Do not leave any blank empty.

OWNER INFORMATION:		
Property Owner's Full Legal Name: Barton Sp	rings Mill, Inc.	
Property Owner's Mailing Address: 16604 Fitz	hugh Rd., Unit B, Drip	pping Springs, Texas 78620
Home Phone: <u>512-554-5981</u>	Work Phone:	
Cell Phone: <u>512-554-5981</u>		
IF APPLICABLE: Owner hereby gives <u>Jo</u> to seek the variance stated herein, and any appear the Hays County Commissioners Court.		permission to represent him/her at the meeting of
I hereby certify that the above statements are true		
STATE OF TEXAS 1444	,	
Subscribed and sworn to before me this	_ day of ILNE	, 20 20
(seal) SARLY LAUNG	Notary Public My Commiss	
	ivry Commissi	
APPLICANT INFORMATION (if different fro	*	
Applicant's Full Legal Name:		
Applicant's Mailing Address:		
Home Phone:		
Cell Phone:	e-Mail Address:	
PROPERTY INFORMATION:		
Proposed Name of Subdivision (if applicable):		
911 street address for the Subject Property, if estal	blished:	

Legal description:		
Lot, Block	, Subdivision	, Sec, Phase
If not located	l in a subdivision: Survey	
	Abstract	, Recorded (Vol/Page)
This number	al District Property ID Number: <u>10</u> can be obtained by searching d.com or by calling the HCAD at (the on-line property records for the Subject Property a
•	in which the subject property is letion can be obtained by calling (5	
ACTION REQUEST	TED:	
Variance in the Regulation requirements Variance in the Regulation requirements Variance in the under Chapte Variance in the under Chapte Variance for 701.8.05 (1) Variance from the	and 735 of the Regulations that define design, construction, and oper ons that is specifically authorize under County regulations for exist the design, construction, and operers 711 and 745 of the Regulations the alignment, design, and materialisers 711 and 751 of the Regulations Conservation Developments issue through (8).	apply): ated with a Flood Hazard Area Permit (FHAP) issued under ones not result in a change of classification for the FHAP. ation for an OSSF permitted under Chapters 711 and 741 of dunder TCEQ regulations and involves minimum lot size sting residential OSSFs that are required to be re-certified. That involve roadway alignments and widths. It is of construction for Minor County Facility Use permits issued that otherwise comply with those Chapters. The defendance of the Regulations as allowed in Section 11 and 12 and 13 and 14 and 15 a

Seeking a variance from the Hays County Development Regulations as follows (attach additional sheets if necessary):

Section of Regulations being Appealed	Requirements of Regulations	Variance Sought from Requirements
Section 10.W.1 of the Hays County Rules for On-Site Sewage Facilities	A permit will be required for all On-Site Sewage Facilities, regardless of the size of the lot or acreage onto which it is installed. A permit will not be issued for an On-Site Sewage Facility that is on a tract of land that is found to be in violation of the Hays County (Subdivision) Regulations. Any structure or property used for residential, institutional, or commercial purposes shall be connected to an On- Site Sewage Facility permitted by the Department or a centralized sewage treatment facility permitted by the Texas Commission on Environmental Quality.	Variance to obtain approval of OSSF prior to approval of subdivision plat.

Section of Regulations being Appealed	Requirements of Regulations	Variance Sought from Requirements

HARDSHIP FINDINGS (attach additional sheets if necessary):

1. Describe the actual situation of the Subject Property and any special or unique condition(s) found thereon which may cause unusual and practical difficulty or unnecessary hardship if Applicant is made to comply with strict enforcement of the Development Regulations:

Applicant wishes to obtain a permit to begin installation of OSSF prior to plat approval, which is in process. Applicant, Applicant's counsel and Applicant's engineer have had multiple meetings with Hays County Development staff as well as a meeting with representatives from Dripping Springs Development. The landowners are working together and have mutual interest in gaining final subdivision approval.

2. Describe how strict enforcement of the provisions of the Development Regulations that are sought to be varied will (a) deny the Applicant the privileges or safety commonly enjoyed by neighboring or similarly situated property in Hays County with similarly timed development and (b) deprive the Applicant the reasonable use of his land, and that failure to approve the variance would result in undue hardship to the Applicant and/or a regulatory taking:

Applicant and the adjacent landowner are working together to get a subdivision approved by Hays County Development. Applicant wishes to have a septic system which meets the county and city requirements as is required of him and neighboring businesses similarly situated. Strict enforcement would deny the Applicant the ability to operate his business and would put undue hardship on Applicant by impairing Applicant's ability to generate income. Applicant is using a portion of such income to pay lawyers, an engineer, septic designers and contractors to help him get into compliance on all matters related to his property.

3. Described how the granting of a variance will not be detrimental to public health, safety, and welfare, will not be injurious to other property, or will not prevent the orderly development of the land in the area in accordance with the Development Regulations:

The variance will allow the landowner to have a fully functioning septic system which complies with the environmental and health and safety requirements and rules of TCEQ, Hays County and the City of Dripping Springs. A fully functioning OSSF, which complies with the rules of TCEQ, 30 TAC Chapter 285, and Hays County OSSF Rules is more protective of the public health and environment than a holding tank and a pump and haul system.

	e hardship sought to be avoided is NOT the result of (a) the Applicant's own actions (self-imposed or self-in) and/or (b) economic or financial hardship because:
Appli	cant and the adjacent landowner are working toward the approval of a plat acceptable
to Ha	ys County Development and the City of Dripping Springs. Applicant is seeking
appro	oval to install a septic system in line with the requirements of Hays County. The
	cant wants to install a fully functioning septic system which meets all design rements.
requi	Tements.
	cribe how the variance will improve the functionality of the development on the Subject Property: cant will have a septic system which meets all technical and environmental
<u>requi</u>	rements and can continue moving forward with is with the attorneys and engineer
<u>Appli</u>	cant has retained to coordinate with Hays County Development and the City of
<u>Dripp</u>	oing Springs to ensure that all city and county requirements for the septic and the
<u>subdi</u>	vision are met.
	cribe how the variance will improve the viability or sustainability of the conservation space for the purposes ich it is set aside, if applicable:
Not A	pplicable.
	cribe how the variance will resolve a conflict between the provisions of the Development Regulations and any pplicable governmental requirements (specify the source of the other requirements):
Not A	pplicable.
	
*****	********************************
	PRE-SUBMITTAL CHECKLIST
	K EACH ITEM TO INDICATE THAT IS HAS BEEN COMPLETED. IF AN ITEM DOES NOT APPLY, ATE BY PLACING "NA" IN THE CHECK BOX.
\boxtimes	Completed Subdivision Plat Submittal Form or Application for Development Authorization. Review fee. Make checks payable to the "Hays County Treasurer" and write your Driver's License Number on the check.
	Other – List any other supplemental information submitted with this Application:
	

OWNER'S/APPLICANT'S CERTIFICATION:

I hereby certify that I have carefully read the complete application and know the same is true and correct. I hereby agree to comply with all provisions of local, State, and Federal Laws whether they are herein specified or not. As the Owner of the above property or a duly authorized Applicant, I hereby grant permission to the County to enter the premises and make all necessary inspections and to take all other actions necessary to review and act upon this Application.

STATE OF TEXAS **COUNTY OF HAYS**

Subscribed and sworn to before me this 1 day of 1000

(seal)

Notary Public, State of Texas

My Commission expires:

DARCY COLLINS Notary Public, State of Texas Comm. Expires 12-18-2021 Notary ID 3935512

AGENDA ITEM REQUEST FORM

Hays County Commissioners Court

Tuesdays at 9:00 AM

Request forms are due in Microsoft Word Format via email by 2:00 p.m. on Wednesday.

AGENDA ITEM

Discussion and possible action regarding the Emergency Cash Assistance Program (ECAP), also known as Project Recoil, including but not limited to, the appointment of Award Committee members, funding of the program, and the consideration of program guidelines.

ITEM TYPE	MEETING DATE		AMOUI	NT REQUIRED	
ACTION-MISCELLANEOUS	June 30, 2020				
LINE ITEM NUMBER					
	AUDITOR USE ONL	Υ			
AUDITOR COMMENTS:					
PURCHASING GUIDELINES FOLLOWED:	N/A AUDITOR	REVIE	W: N/A		
REQUESTED BY			SPONSOR	CO-SPONSOR	
			SHELL	N/A	
			OFILLE	IN/A	

SUMMARY

The Court approved the Small Business Emergency Cash Assistance Program (ECAP) on June 2. This item has been placed on the agenda in the event other entities wish to become donors to the ECAP and/or further action is needed. This item will also allow the appointment of members to the Award Committee as needed.

EXAMPLE ECAP FUND STRUCTURE

May 2020

OVERVIEW

The Emergency Cash Assistance Program (ECAP) Fund (the "Fund") is a grant program meant to assist those small businesses located in Hays County that are at critical risk of not being able to sustain operations due to the COVID-19 health crisis. The ECAP provides for a grant of up to Ten Thousand dollars (\$10,000) to Qualifying Businesses on a first come, first served basis.

A "Qualifying Business" is a generally a private business or not-for-profit organization having ten (10) or fewer equivalent Qualifying Employees, subject to additional criteria noted below. All valid entity types, including, but not limited to, sole proprietorships, limited liability companies, partnerships, and corporations, may apply.

A "Qualifying Employee" is any employee earning up to \$98,914.50 on an annualized basis and who does not have an ownership interest in the business of greater than ten percent (10%). Part-time employees and their wages shall be converted to full-time equivalents on the basis of the total hours worked during the months of January and February 2020 divided by 320 hours¹. Relatives of an owner shall only be deemed a Qualifying Employee if they can be documented as being a part of the business' January and February 2020 payroll. Independent contractors shall not be counted as a Qualified Employees².

Grants shall be awarded on the basis of One Thousand dollars (\$1,000) per Qualifying Employee up to a maximum of total grant per business of Ten Thousand Hundred Dollars (\$10,000). Sole-proprietors who do not have any Qualifying Employees may apply for a maximum grant of One Thousand dollars (\$1,000) provided all other Qualification Criteria are met. Owner-operator businesses operated by 2 or more family members who do not have any additional Qualifying Employees may apply for a maximum grant of Two Thousand, Five-Hundred dollars (\$2,500) provided all other Qualification Criteria are met.

Grant funds may be used for:

- Working capital (including rent, pre-existing mortgage and utilities)
- Inventory or supplies
- Furniture or fixtures
- Machinery or equipment
- Maintenance or repairs
- Payroll or Employment Benefits for Qualifying Employees³

Grant funds may NOT be used for:

• The purchase of real property

¹ 40 hours per week times eight weeks

² Independent contractors may be eligible to apply as an owner-operated business or sole proprietorship

³ Grantees may not utilize funds for payroll if they have received a Payroll Protection Program (PPP) loan through the CARES Act

- Payroll or Employment Benefits for Terminated Employees
- Payroll or Employment Benefits if the Business has received a PPP
- Personal expenses, not related to the business
- The repayment of any PPP or EIDL Loan

SPONSOR:

The ECAP Fund is initially being established by Hays County (the "Sponsor") with an initial deposit into the Fund of Five Hundred Thousand (\$500,000) dollars.

ADDITIONAL DONORS:

The Fund may be supplemented by the Sponsor or any public entity (such as a municipality within Hays County) or private entity or individual (such as a charitable organization) as approved by the Sponsor (a "Donor"). To participate in the ECAP, a Donor shall agree to the ECAP structure outlined herein without conditions, other than possible Geographic Restrictions for the award of of funds (e.g. Qualifying Businesses within the corporate limits of a municipality).

LIFE OF FUND:

It is the intention of the Fund to distribute all monies contributed to it in as expeditious a manner as possible. Once no new funds have been contributed to the Fund or awarded out of the Fund for a period of ninety (90) days, the Administrator shall wind down the fund and return any Geographically Restricted funds to the applicable Donor, any unawarded funds to the Donors and Sponsors proportionate to their contributions, and any remaining Reserve Balance to the Sponsor. Under all circumstances, the Fund shall be terminated on December 31, 2020, unless otherwise extended by the Sponsor.

COORDINATOR:

The Sponsor may appoint a Coordinator to provide technical assistance and remove administrative burden from the Sponsor and Donors. If appointed, the Coordinator should be not-for-profit organization and shall NOT charge any fee for its services, but instead provide its resources on an in-kind basis. Among other tasks, the Coordinator may assist the Sponsor in: marketing the fund to the Hays County community, selecting an Administrator for the Fund, convening the Award Committee and providing logistical support (e.g., conferencing, minutes) thereto, and serving as liaison between the Sponsor and Administrator.

ADMINISTRATOR:

The Sponsor, with the assistance of the Coordinator (if any), shall select a financial institution, community development fund, or other qualified entity with existing, secure infrastructure to process sensitive financial applications, to be the Fund "Administrator." The Administrator shall open a trust account for the sole purposes of administering the Fund at the Sponsor's bank of record. The Sponsor's Treasurer shall have full access to trust account and audit authority over the Fund. The Sponsor shall have full authority to appoint, remove, or replace the Administrator at its sole discretion.

Administrative expenses shall not exceed 3% of the total funds deposited into the Fund. The Fund shall maintain a reserve balance of no less than Two Thousand Five Hundred dollars (\$2,500) at all times until terminated.

AWARENESS:

To promote the Fund to all businesses within the County and to ensure broader awareness irrespective of membership in any business or trade organizations, the Coordinator (if any) shall be directed to market the Fund through a variety of widely available digital and print mediums in Hays County. Direct marketing expenses (e.g., advertising fees paid to third-parties, such as a newspaper, online publication, or other) shall not exceed 1% of the total funds deposited into the Fund, reimbursed to the Coordinator by the Administrator.

The Coordinator (if any) shall also work with all Chambers of Commerce within Hays County as marketing partners in spreading awareness of the Fund. The Coordinator shall also endeavor to disseminate information regarding the Fund to all business or trade organizations operating within Hays County of which the Coordinator is aware or is made aware by the Sponsor or the Award Committee.

In the event Sponsor elects not to appoint a Coordinator, Sponsor shall be responsible for any awareness campaign.

AWARD COMMITTEE:

Award determinations will be performed by a committee made up of individuals appointed by the Sponsor, the represented organizations below, and any subsequent Donor entitled to appoint an additional Award Committee member as herein described. Notwithstanding the foregoing, at no time shall the Award Committee exceed nine (9) members.

The initial nine (9) person Award Committee shall be appointed by the Sponsor:

- 1. A Sponsor-appointed representative of underserved community organization
- 2. A Sponsor-appointed active or retired⁴ Certified Public Accountant (CPA) with its principal place of business in Hays County
- 3. A representative of Workforce Solutions Rural Capital Area
- 4. A representative of the Texas State University (e.g., Small Business Development Center, McCoy School of Business, other)
- 5. A representative residing within the City of San Marcos or its ETJ
- 6. A representative residing within the City of Kyle or its ETJ
- 7. A representative residing within the City of Buda or its ETJ
- 8. A representative residing within the City of Dripping Springs or its ETJ
- 9. A representative residing within the City of Wimberley or its ETJ

A representative from within a municipality or its Extra-Territorial Jurisdiction ("ETJ") shall be appointed by the Hays County Commissioners Court unless that respective municipality is

⁴ To ensure no conflict, any appointed CPA shall recuse themselves from voting on the application of any past or present client

participating as a Donor to the ECAP Fund, in which case the City Council shall appoint that representative.

The Hays County General Counsel's Office shall have a representative present at each Award Committee meeting as a non-voting member. A representative of the Administrator shall be present at each Award Committee meeting as a non-voting member to answer any questions regarding an applicant's application.

"Representatives" shall be provided by the relevant organization or Donor and confirmed by the Sponsor. "Sponsor-appointed" representatives shall be selected through a nomination and vote process by its governing body.

In order to be granted an ECAP award, seventy-five percent (75%) of the Award Committee must vote to approve an application (the "Approval Threshold").

AWARD PROCESS:

Neither the Coordinator nor the Administrator shall have any voting participation in the Award Process.

The Administrator shall receive applications on rolling two-week submittal periods beginning the Monday following the deposit of the Sponsor's initial funds into the Fund bank account.

The Administrator shall objectively apply the Qualification Criteria and review the submitted application for completeness. The Administrator shall time stamp the date each application has been received as well as the date it has been deemed administratively complete. The date of receipt shall equal to the date it was deemed administratively complete unless the application required revision or resubmittal to be deemed administratively completely.

The Coordinator (or Sponsor, if no Coordinator is selected) shall convene the Award Committee.⁵ The Administrator shall provide a list of Qualifying Applications (QAs) received during the applicable period as well as provide a list of Disqualified Applications, if any. The Award Committee may direct the Administrator to re-assess a Disqualified Application or to work with the applicant to correct any deficiencies but shall not have the authority to wave any of the stated Qualification Criteria of the ECAP.

The Award Committee shall then consider and vote the QAs in the following order:

- Any QAs from an area where funds are available that were contributed with a
 Geographic Restriction. Awards shall be made in the order each QA was deemed
 administratively complete until all Geographically Restricted funds have been
 expended or no further applications from the Geographically Restricted area remain.
- The remaining QAs in the order each QA was deemed administratively complete until all Funds are expended, or no QAs remain

-

⁵ Award Committee may be convened virtually

The Award Committee shall not award any ECAP grant to an applicant that does not meet the Qualification Criteria. It shall otherwise have have full discretion to approve any grant application by supermajority vote of the Award Committee members present. A denied business may not appeal the decision of the Award Committee, but may re-apply for an ECAP grant in the next application period following any amendments to its application or submitted additional information. In no event shall a business be able to apply more than three (3) total times to the ECAP and may only receive one (1) ECAP award.

COMPLETE QUALIFICATION CRITERIA

All of the following criteria must be met:

- Any private sector business.
- Must have been in operation since at least January 1, 2019 with a location within Hays county⁶
- Limited to those with less than ten (10) full-time equivalent Qualifying Employees
- Must have been in good standing with the State of Texas, and have no outstanding tax liens, as of January 1, 2020
- Must be in good standing with City and County taxes, as well as all permits, and licenses as of January 1, 2020
- Businesses that have been the recipient of any federal or state assistance program such as the Payroll Protection Plan (PPP) or the SBA Economic Injury Disaster Loan Assistance program (EIDL) do not qualify for ECAP funding
- Any natural persons holding more than 10% beneficial ownership of the business must certify via an affidavit prior to grant closing they:
 - o Do not have access to unencumbered liquid assets in excess of \$100,000

REQUIRED DOCUMENTS TO ACCOMPANY APPLICATION

- Completed application To be developed by Administrator
- Copies of payroll evidence for January and February 2020
- Copies of business governance documents such a partnership or LLC agreement or similar type of documentation need to be made available to prove current ownership and the authorization to enter into this transaction
- List of Beneficial Owners owning greater than ten percent (10%)
- Submittal will include the following financial information:
 - a. Profit and Loss Statements (by month if possible) through the end of March 2020.
 - b. Use of funds statement (must be only for those items for which this money may be used. (See list of available uses for grant below)

⁶ A residence-based location may be acceptable provided applicant certifies that it offers services primarily within Hays County.

AUDIT AND REPORTING REQUIREMENTS:

The Hays County Auditor reserves the right to audit the grant process as well as the use of grant proceeds.

This program shall be conducted in compliance with all Federal, State, and Local laws and ordinances. Violations of the law in relation to this program could result in civil or criminal liability.

Disclaimer: THIS PROGRAM IS SUBJECT TO AVAILABILITY OF FUNDS AND WILL BE OFFERED ON A FIRST-COME-FIRST-SERVE BASIS TO THOSE BUSINESSES WHO MEET ALL OF THE REQUIREMENTS OF THE PROGRAM. (Use City or County nondiscrimination language)

Administrators of this Program shall NOT discriminate against any applicant for participation in the Program because of race, religion, color, sex or national origin.

No official or employee of the County, no employee or relative of the Administrators of the Program, and no person who exercises any functions or responsibilities in the review or approval of the Program shall participate in any decision which affects his or her personal pecuniary interest, nor shall any official of the County benefit, directly or indirectly, from the distribution of funds under this Agreement.

AGENDA ITEM REQUEST FORM

Hays County Commissioners Court

Tuesdays at 9:00 AM

Request forms are due in Microsoft Word Format via email by 2:00 p.m. on Wednesday.

AGENDA ITEM

Discussion and possible action to authorize the submittal of a nomination form for appointment of Walt Smith to the Texas Water Development Board's (TWDB) Regional Flood Planning Group (RFPG), Region 10, to develop Texas' first regional flood plans for this region.

ITEM TYPE	MEETING DATE		AMOUI	NT REQUIRED	
ACTION-MISCELLANEOUS	June 30, 2020				
LINE ITEM NUMBER					
	AUDITOR USE ONL	Υ			
AUDITOR COMMENTS:					
PURCHASING GUIDELINES FOLLOWED:	N/A AUDITOR I	REVII	EW: N/A		
REQUESTED BY			SPONSOR	CO-SPONSOR	
			JONES	N/A	

SUMMARY

The purpose of RFPG is to develop a flood plan including flood management strategies to reduce flood risk in the region. The developed plan will be combined with plans developed from all regions across the state for final approval and future eligibility for funding from the TWDB Flood Infrastructure Fund.



What can you do?

• Subscribe to TWDB's website to get

IIII Texas State Flood Plan

In 2019, the 86th Texas Legislature passed Senate Bill 8, which established a new regional and state flood planning process. The State Flood Plan process will follow a similar planning approach that has been successfully used for water supply planning. Regional Flood Plans will be developed and merged to create a statewide flood plan that will be updated every five years. The TWDB designated 15 Flood Planning Regions based on the primary river basins in the state. Regional Flood Planning Groups (RFPGs) will be established from representatives in a minimum of 12 stakeholder groups.

RFPG Stakeholder Representation

- Agricultural interests
- Industries
- River authorities
- Counties
- Municipalities
- Water districts
- Flood districts
- Electric generating utilities
 - Planning Group Sponsor for the committee
 - solicit input from interested parties
 - meetings
 - Designate subcommittees, if desired

Regional Flood Planning Groups (RFPGs)



- Work together with local entities on shared flood planning concerns
- Attend RFPG meetings
- Provide technical data to the RFPG
- Provide input/comments on draft materials and at public meetings
- Express your interest in becoming a political subdivision for a RFPG, responsible for serving as the RFPG sponsor and/or providing free public meeting spaces

What you should know

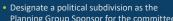
The Regional Flood Plan will identify flood management strategies that will reduce flood risk in your region.

Only projects identified in the State Flood Plan, once approved, will be eligible for funding from the TWDB Flood Infrastructure Fund.

For more information on the Texas State Flood Plan visit:

www.twdb.texas.gov/flood/planning

RFPG's Responsibilities



- Engage public and hold public meetings to
- Establish bylaws and hold regular RFPG
- Submit to TWDB technical memoranda. draft and final regional flood plan (RFP)



7. Upper Brazos

14

- 8. Lower Brazos
- 9. Upper Colorado
- 10. Lower Colorado-Lavaca
- 11. Guadalupe
- 12. San Antonio
- 13. Nueces 14. Upper Rio Grande
- 15. Lower Rio Grande

Anticipated Schedule

• Sprina

TWDB publishes final RFPG rules

July 2, 2020

Public

Water utilities

Environmental

Small businesses

interests

Deadline for submitting interest forms to TWDB for Political Subdivision consideration and nominations for RFPG membership

Summer

RFPGs establish bylaws and solicit RFPs

> Summer / Fall RFPGs select consultants

Fall / Winter TWDB approves

contracts

Consultants begin work

Summer

Draft regional flood plans due (public and TWDB review/ comment)

January 10

Final regional flood

plans due to TWDB

2024

2020

2022

2023

September 1

First State Flood

Plan due to

Legislature

Solicitation for nominations of individuals to serve as initial Regional Flood Planning Group (RFPG) members

The TWDB's Executive Administrator is seeking nominations for individuals to serve as regional flood planning group (RFPG) members within 15 designated flood planning regions (see Attachment 1). The Executive Administrator will then recommend up to 180 individuals to the Board for consideration to be the initial planning group members. The flood planning groups will be responsible for developing Texas' first regional flood plans by January 2023.

Nominations for membership are due to the TWDB no later than July 2, 2020.

The ideal candidate will have experience in and a continued strong interest in working cooperatively on public issues; be committed to and possess expertise in flood risk-related issues; be strongly affiliated with and endorsed by the interest category for which they are nominated, and be capable of playing a leadership role in a regional flood planning group. Interest group representatives will be responsible for representing a diverse group of regional stakeholders, and this representation may involve considerations that extend far beyond their own personal or professional interests or concerns.

The primary considerations for selecting nominees to the RFPG will be individuals who

- demonstrate a willingness to work toward the common goal of developing a flood plan for their region and possess the ability to broadly represent the entire regional flood planning area and fairly consider all interests in deliberations;
- demonstrate ability and willingness to attend meetings quarterly or more frequently, participate and contribute proactively, and dedicate the significant time and attention required throughout this new process, which requires adopting the first regional flood plans by January 10, 2023;
- possess the ability and temperament to potentially serve in a leadership role within the RFPG at some point;
- possess expertise/experience in and/or an understanding of flooding risks and flood planning; and
- demonstrate a commitment to public service and to the state and regional flood planning process, including the associated Guidance Principles (see Attachment 3) and the overarching intent of Senate Bill 8 for the benefit of all Texans.

The Executive Administrator will strongly consider a nominee who is strongly affiliated with and endorsed by the interest category for which they are nominated. In addition, nominees with knowledge of flood risk-related issues and who reside and/or work within the region for which they are being nominated will be given preference.

The Executive Administrator will recommend one individual for each of the 12 interest category voting positions for each flood planning region for a total of up to 180 members statewide. The RFPGs will include seven non-voting state agency members as well. After

Statewide open solicitation package for nominating individuals to serve as initial Regional Flood Planning Group (RFPG) members

the initial groups are approved by the TWDB's governing board, each RFPG will adopt bylaws and may consider adding members in these or other categories, as either voting or non-voting, to ensure adequate representation from interests in the flood planning region.

The interest categories are as follows:

- 1) Agricultural interests
- 2) Industries
- 3) River authorities
- 4) Counties
- 5) Municipalities
- 6) Water districts
- 7) Flood districts
- 8) Electric generating utilities
- 9) Public
- 10) Water utilities
- 11) Environmental interests
- 12) Small businesses

The map showing the boundaries for the 15 flood planning regions for which the Executive Administrator is soliciting members is included as Attachment 1. For additional information regarding background on the new regional and state flood planning process, responsibilities of RFPG members, and guidance principles, see Attachments 2 and 3. For more information regarding content requirements of regional flood plans, please see the final administrative rules for state and regional flood planning.

For questions regarding this solicitation, please email <u>floodplanning@twdb.texas.gov</u> or call James Bronikowski at (512) 475-0145.

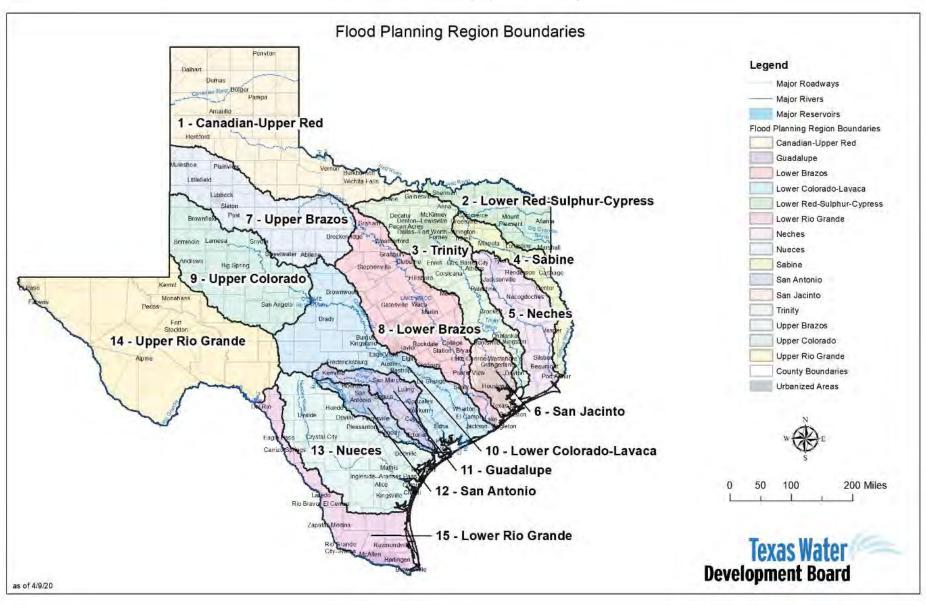
In order to expedite the TWDB's review process and ensure flood planning groups can begin work as soon as possible, please use our online form and SUBMIT NOMINATIONS HERE.

If you are unable to fill out the online form, you may email the pdf version of the <u>nomination form</u> and optional attachments to <u>floodplanning@twdb.texas.gov</u> or mail to 1700 North Congress Avenue, P.O. Box 13231, Austin, Texas 78711-3231.

The deadline for submitting nominees to the TWDB is July 2, 2020.

Disclaimer: Any information submitted is subject to the Public Information Act.

Attachment 1: Flood Planning Region Boundaries Map



Attachment 2

Background on the new regional and state flood planning process

Senate Bill 8 of the 86th Legislature, Regular Session, establishes the framework for the Texas Water Development Board (TWDB) to institute regional flood planning across the state. Texas Water Code §16.061 requires RFPGs to deliver regional flood plans to the TWDB on January 10, 2023, and every five years thereafter. The state flood plan, to be based on adopted regional plans, will be due September 1, 2024, and every five years thereafter. Further, Texas Water Code §16.062 requires the TWDB to

- 1) designate flood planning regions (see Attachment 1),
- 2) designate representatives from each flood planning region to serve as the initial regional flood planning group,
- 3) provide technical and financial support for the regional flood planning groups,
- 4) adopt guidance principles, and
- 5) adopt rules for regional and state flood planning.

In addition, Senate Bill 500 of the 86th Legislature, Regular Session, provides funding for both regional flood planning activities and flood science initiatives, including base level engineering, that will support development of the regional and state flood plans.

The <u>final regional and state flood planning rules</u> are available on the TWDB website and provide a more detailed framework for what the regional flood planning groups must consider, what each regional flood plan must address, and what the overall regional flood planning process will look like.

What are the responsibilities of RFPG members?

Planning groups will meet with varying frequency to develop their plans. They will set flood risk reduction goals, direct their technical consultant, consider public input and technical information, and make many decisions required to develop their regional flood plan. The regional flood planning process is anticipated to look and feel similar to the existing regional water supply planning process. All planning group work must be performed, and all deadlines must be met in accordance with statute, agency rules, and the grant contracts with the TWDB.

In general, voting RFPG members will need to accomplish the following:

- deliver the first regional flood plan no later than January 10, 2023
- represent their associated interest group as it exists throughout the entire region
- consider all the region-wide stakeholders when making decisions
- commit to traveling to and regularly attending their RFPG meetings

¹ However, the technical approach, processes and need for flood planning is very different from the water planning process. The most significant differences will be with regard to the region boundaries and the types of considerations and technical approaches used, since flood planning is very different from planning to provide water supplies during drought.

Statewide open solicitation package for nominating individuals to serve as initial Regional Flood Planning Group (RFPG) members

- understand and follow the flood planning framework and process, as well as review the various materials that will be considered by the RWPG along the way
- solicit and consider stakeholder input in a transparent process
- participate in directing the work of technical consultants
- make difficult decisions and recommendations regarding flood management goals and strategies and flood mitigation projects for their region
- ensure adoption of a regional flood plan that meets all requirements, including that
 no neighboring area may be negatively affected by an element of the regional flood
 plan

Similar to the regional water supply planning process, the RFPG members will not receive compensation from legislative appropriations for their time or expenses but, in certain cases, may be eligible to be reimbursed by the state for travel mileage at the state rate.

Considerations for TWDB's selection of members to serve as the initial RFPGs
The number of initial Regional Flood Planning Group (RFPG) representatives named by the TWDB to each of the initial RFPGs will be limited to 12; each voting member representing one of the 12 interest groups identified in Texas Water Code §16.062(c) and in 31 TAC 361.11(e) as follows:

- (1) **Public**, defined as those persons or entities having no economic or other direct interest in the interests represented by the remaining membership categories;
- (2) **Counties**, defined as the county governments for the 254 counties in Texas;
- (3) **Municipalities**, defined as governments of cities created or organized under the general, home-rule, or special laws of the state;
- (4) **Industries**, such as corporations, partnerships, sole proprietorships, or other legal entities that are formed for the purpose of making a profit and that are not small businesses:
- (5) **Agricultural interests**, defined as those persons or entities associated with the production or processing of plant or animal products;
- (6) **Environmental interests**, defined as those persons or groups advocating for the protection or conservation of the state's natural resources, including but not limited to soil, water, air, and living resources;
- (7) **Small businesses**, defined as corporations, partnerships, sole proprietorships, or other legal entities that are formed for the purpose of making a profit, are independently owned and operated, and have either fewer than 500 employees and or less than \$10 million in gross annual receipts;
- (8) **Electric generating utilities**, defined as any persons, corporations, cooperative corporations, or any combination thereof, meeting each of the following three criteria: own or operate for compensation equipment or facilities which produce or generate electricity; produce or generate electricity for either wholesale or retail sale to others; and are neither a municipal corporation nor a river authority; this category may include a transmission and distribution utility;
- (9) **River authorities**, defined as any districts or authorities created by the legislature that contain areas within their boundaries of one or more counties and that are governed by boards of directors appointed or designated in whole or part

by the governor, including without limitation the San Antonio River Authority and the Palo Duro River Authority;

- (10) **Flood Districts**, defined as any districts or authorities, created under authority of either Texas Constitution, Article III, §52(b)(1) and (2), or Article XVI, §59 including all Chapter 49 districts, particularly districts with flood management responsibilities, including drainage districts, levee improvement districts, but does not include river authorities;
- (11) **Water districts**, defined as any districts or authorities, created under authority of either Texas Constitution, Article III, §52(b)(1) and (2), or Article XVI, §59 including all Chapter 49 districts, particularly districts with flood management responsibilities, including municipal utility districts, freshwater supply districts, and regional water authorities, but does not include drainage districts, levee improvement districts, river authorities; and
- (12) **Water Utilities**, defined as any persons, corporations, cooperative corporations, or any combination thereof that provide water supplies for compensation except for municipalities, river authorities, or water districts.

What will be the first activities for selected members?

Once the TWDB designates the initial membership of the 12 interest groups per region, each member will be notified of their selection to serve in a RFPG. The initial members of each group will be convened by TWDB as the initial regional flood planning group at a public meeting at which the initial RFPG will, for example

- nominate and select a chair and vice-chair;
- consider adoption of group bylaws;
- determine what additional representative categories, as either voting or non-voting members, are needed to ensure adequate representation from interests in the flood planning region;
- identify a political subdivision sponsor that is willing to act on behalf of the group including to solicit grant funds from the TWDB and to procure a technical consultant to support the group;
- initiate a request by the political subdivision sponsor to apply for grant funds from the TWDB;
- initiate a procurement process for a technical consultant; and
- set its next meeting date.

Attachment 3

Regional and State Guidance Principles

The regional and state flood plans:

- (1) shall be a guide to state, regional, and local flood risk management policy.
- (2) shall be based on the best available science, data, models, and flood risk mapping.
- (3) shall focus on: identifying both current and future flood risks, including hazard, exposure, vulnerability and residual risks; selecting achievable flood mitigation goals, as determined by each RFPG for their region; and incorporating strategies and projects to reduce the identified risks accordingly.
- (4) shall, at a minimum, evaluate flood hazard exposure to life and property associated with a 0.2 percent annual chance flood event (the 500-year flood) and, in these efforts, shall not be limited to considering historic flood events.
- (5) shall, when possible and at a minimum, evaluate flood risk to life and property associated with a 1.0 percent annual chance flood event (the 100-year flood) and address, through recommended strategies and projects, the flood mitigation goals of the RFPG (per item 2 above) to address flood events associated with a 1.0 percent annual chance flood event (the 100-year flood); and, in these efforts, shall not be limited to consideration of historic flood events.
- (6) shall consider the extent to which current floodplain management, land use regulations, and economic development practices increase future flood risks to life and property and consider recommending adoption of floodplain management, land use regulations, and economic development practices to reduce future flood risk
- (7) shall consider future development within the planning region and its potential to impact the benefits of flood management strategies (and associated projects) recommended in the plan.
- (8) shall consider various types of flooding risks that pose a threat to life and property, including, but not limited to, riverine flooding, urban flooding, engineered structure failures, slow rise flooding, ponding, flash flooding, and coastal flooding, including relative sea level change and storm surge.
- (9) shall focus primarily on flood management strategies and projects with a contributing drainage area greater than or equal to 1.0 square mile except in instances of flooding of critical facilities or transportation routes or for other reasons, including levels of risk or project size, determined by the RFPG.
- (10) shall consider the potential upstream and downstream effects, including environmental, of potential flood management strategies (and associated projects) on neighboring areas. In recommending strategies, RFPGs shall ensure that no neighboring area is negatively affected by the regional flood plan.
- (11) shall include an assessment of existing, major flood mitigation infrastructure and will recommend both new strategies and projects that will further reduce risk, beyond what existing flood strategies and projects were designed to provide, and make recommendations regarding required expenditures to address deferred maintenance on or repairs to existing flood infrastructure.
- (12) shall include the estimate of costs and benefits at a level of detail sufficient for RFPGs and sponsors of flood mitigation projects to understand project benefits and, when applicable, compare the relative benefits and costs, including environmental and social benefits and costs, between feasible options.

- (13) shall provide for the orderly preparation for and response to flood conditions to protect against the loss of life and property and reduce injuries and other flood-related human suffering.
- (14) shall provide for an achievable reduction in flood risk at a reasonable cost to protect against the loss of life and property from flooding.
- (15) shall be supported by state agencies, including the TWDB, General Land Office, Texas Commission on Environmental Quality, Texas State Soil and Water Conservation Board, Texas Parks and Wildlife Department, and the Texas Department of Agriculture, working cooperatively to avoid duplication of effort and to make the best and most efficient use of state and federal resources.
- (16) shall include recommended strategies and projects that minimize residual flood risk and provide effective and economical management of flood risk to people, properties, and communities, and associated environmental benefits.
- (17) shall include strategies and projects that provide for a balance of structural and nonstructural flood mitigation measures, including projects that use nature-based features, that lead to long-term mitigation of flood risk.
- (18) shall contribute to water supply development where possible.
- (19) shall also follow all regional and state water planning guidance principles (31 TAC 358.3) in instances where recommended flood projects also include a water supply component.
- (20) shall be based on decision-making that is open to, understandable for, and accountable to the public with full dissemination of planning results except for those matters made confidential by law.
- (21) shall be based on established terms of participation that shall be equitable and shall not unduly hinder participation.
- (22) shall include flood management strategies and projects recommended by the RFPGs that are based upon identification, analysis, and comparison of all flood management strategies the RFPGs determine to be potentially feasible to meet flood mitigation and floodplain management goals.
- (23) shall consider land use and floodplain management policies and approaches that support short- and long-term flood mitigation and floodplain management goals.
- (24) shall consider natural systems and beneficial functions of floodplains, including flood peak attenuation and ecosystem services.
- (25) shall work to be consistent with the National Flood Insurance Program (NFIP) and shall not undermine participation in nor the incentives or benefits associated with the NFIP.
- (26) shall emphasize the fundamental importance of floodplain management policies that reduce flood risk.
- (27) shall encourage flood mitigation design approaches that work with, rather than against, natural patterns and conditions of floodplains.
- (28) shall not cause long-term impairment to the designated water quality as shown in the state water quality management plan as a result of a recommended flood management strategy or project.
- (29) shall be based on identifying common needs, issues, and challenges; achieving efficiencies; fostering cooperative planning with local, state, and federal partners; and resolving conflicts in a fair, equitable, and efficient manner.
- (30) shall include recommended strategies and projects that are described in sufficient detail to allow a state agency making a financial or regulatory decision to determine if a proposed action before the state agency is consistent with an approved regional flood plan.

Statewide open solicitation package for nominating individuals to serve as initial Regional Flood Planning Group (RFPG) members

- (31) shall include ongoing flood projects that are in the planning stage, have been permitted, or are under construction.
- (32) shall include legislative recommendations that are considered necessary and desirable to facilitate flood management planning and implementation to protect life and property.
- (33) shall be based on coordination of flood management planning, strategies, and mitigation projects with local, regional, state, and federal agencies projects and goals.
- (34) shall be in accordance with all existing water rights laws, including but not limited to, Texas statutes and rules, federal statutes and rules, interstate compacts, and international treaties.
- (35) shall consider protection of vulnerable populations.
- (36) shall consider benefits of flood management strategies to water quality, fish and wildlife, ecosystem function, and recreation, as appropriate.
- (37) Shall minimize adverse environmental impacts and be in accordance with adopted environmental flow standards.
- (38) Shall consider how long-term maintenance and operation of flood strategies will be conducted and funded.
- (39) Shall consider multi-use opportunities such as green space, parks, water quality, or recreation, portions of which could be funded, constructed, and or maintained by additional, third-party project participants.

AGENDA ITEM REQUEST FORM

Hays County Commissioners Court

Tuesdays at 9:00 AM

Request forms are due in Microsoft Word Format via email by 2:00 p.m. on Wednesday.

AGENDA ITEM

Discussion and possible action related to utilizing County funds, Federal or State Grants or Contributions for materials or items with a Seal or Logo other than the official Hays County Seal or Hays County Law Enforcement Shield.

ITEM TYPE	MEETING DATE		AMOU	NT REQUIRED			
ACTION-MISCELLANEOUS	June 30, 2020			N/A			
LINE ITEM NUMBER							
N/A							
	AUDITOR USE ONL	Y					
AUDITOR COMMENTS:							
PURCHASING GUIDELINES FOLLOWED:	N/A AUDITOR I	REVIEW:	N/A				
REQUESTED BY			SPONSOR	CO-SPONSOR			
Marisol Villarreal-Alor	nzo	С	lick to Select Sponsor.	N/A			

SUMMARY

On February 25, 2020 the court discussed use of seals or logos, however no action was taken. The County Auditor would like official court action related to use of county funds and/or county grants and contributions that have seals or logos in lieu of the official Hays County Seal or Hays County Law Enforcement Shield.

AGENDA ITEM REQUEST FORM

Hays County Commissioners Court Tuesdays at 9:00 AM

Request forms are due in Microsoft Word Format via email by 2:00 p.m. on Wednesday.

AGENDA ITEM

Constable Pct. 5 - \$ 89,767

Discussion and possible action to execute a Proposals with Axon Enterprise, Inc. related to the Law Enforcement In-Car Camera System and Body Worn Camera-Taser Program for all Constable Offices.

ITEM TYPE	MEETING DATE	AMOUN	T REQUIRED
ACTION-MISCELLANEOUS	June 30, 2020	\$670,360 - FY21	I-FY25 (5 year term)
LINE ITEM NUMBER			
Various			
	AUDITOR USE ONLY		
AUDITOR COMMENTS:	AUDITOR USE ONLY		
PURCHASING GUIDELINES FOLLOWED:	YES AUDITOR RE	EVIEW: MARISOL VILI	LARREAL-ALONZO
REQUESTED BY		SPONSOR	CO-SPONSOR
Constables		JONES	SMITH
SUMMARY			
Hays County Constable Offices currently would like to roll out a replacement progra upgraded equipment with enhanced featu \$670,360 for a five year agreement.	am in order to have all origir	nal equipment purchased	to date replaced with
Attachment: Axon Proposals Constable Pct. 1 - \$176,592 (includes 3 b Constable Pct. 2 - \$127,824 Constable Pct. 3 - \$153,848 Constable Pct. 4 - \$122,329	ailiff positions)		

Q-256363-43999.608RM

Issued: 06/17/2020



Quote Expiration: 09/15/2020

Account Number: 115223

Payment Terms: Net 30 Delivery Method: Fedex - Ground



Axon Enterprise, Inc. 17800 N 85th St. Scottsdale, Arizona 85255 United States Phone: (800) 978-2737

SHIP TO

Marva Pearce Hays County Constable Pct. 1 - TX 712 S. Stage Coach Trail Suite 2210 San Marcos, TX 78666 US

BILL TO

Hays County Constable Pct. 1 - TX 111 E. SAN ANTONIO ST. 104 San Marcos, TX 78666 US

SALES REPRESENTATIVE

Russ Myers Phone: 480-463-2168 Email: rmyers@axon.com Fax: 480-999-6151

PRIMARY CONTACT

Marva Pearce Phone: (512) 749-1185 Email: marva@co.hays.tx.us

i c ai i						
Item	Description	Term (Months)	Quantity	List Unit Price	Net Unit Price	Total (USD)
Axon Plans	& Packages					
85114	EVIDENCE.COM INCLUDED STORAGE (GB)-5 YEAR CONTRACT		360	0.00	0.00	0.00
20141	TASER 7 EVIDENCE.COM LICENSE		9	0.00	0.00	0.00
73420	AXON RECORDS LICENSE: 5 YEAR		9	0.00	0.00	0.00
80051	AXON AUTO TAGGING SERVICE ADD-ON: 5 YEAR		9	0.00	0.00	0.00
73655	AWARE PLUS A/V SERVICE LINE: 5 YEAR		10	0.00	0.00	0.00
85114	EVIDENCE.COM INCLUDED STORAGE (GB)-5 YEAR CONTRACT		40	0.00	0.00	0.00
20141	TASER 7 EVIDENCE.COM LICENSE		1	0.00	0.00	0.00
73420	AXON RECORDS LICENSE: 5 YEAR		1	0.00	0.00	0.00
80051	AXON AUTO TAGGING SERVICE ADD-ON: 5 YEAR		1	0.00	0.00	0.00
73655	AWARE PLUS A/V SERVICE LINE: 5 YEAR		1	0.00	0.00	0.00
20140	TASER 7 DUTY CARTRIDGE REPLENISHMENT PROGRAM		9	0.00	0.00	0.00
20140	TASER 7 DUTY CARTRIDGE REPLENISHMENT PROGRAM		1	0.00	0.00	0.00
85115	OFFICER SAFETY PLAN STANDARD CEW TRUE UP PAYMENT		7	280.00	280.00	1,960.00
87044	TASER ASSURANCE PLAN ANNUAL PMT, BODYCAM - TRUE UP PAYMENT		5	203.00	203.00	1,015.00

Item	Description	Term (Months)	Quantity	List Unit Price	Net Unit Price	Total (USD)
Hardware						
20008	TASER 7 HANDLE, YLW, HIGH VISIBILITY (GREEN LASER), CLASS 3R		9	0.00	0.00	0.00
20040	TASER 7 HANDLE WARRANTY, 4-YEAR		9	0.00	0.00	0.00
22175	TASER 7 LIVE CARTRIDGE, STANDOFF (3.5-DEGREE)		20	0.00	0.00	0.00
22176	TASER 7 LIVE CARTRIDGE, CLOSE QUARTERS (12-DEGREE)		20	0.00	0.00	0.00
73303	5 YEAR OFFICER SAFETY PLAN 7 AB3 CAMERA		9	0.00	0.00	0.00
20018	TASER 7 BATTERY PACK, TACTICAL		12	0.00	0.00	0.00
20041	TASER 7 BATTERY PACK WARRANTY, 4- YEAR		12	0.00	0.00	0.00
20160	TASER 7 HOLSTER - SAFARILAND, RH+CART CARRIER		10	0.00	0.00	0.00
22179	TASER 7 INERT CARTRIDGE, STANDOFF (3.5-DEGREE)		10	0.00	0.00	0.00
22181	TASER 7 INERT CARTRIDGE, CLOSE QUARTERS (12-DEGREE)		10	0.00	0.00	0.00
20008	TASER 7 HANDLE, YLW, HIGH VISIBILITY (GREEN LASER), CLASS 3R		1	0.00	0.00	0.00
20040	TASER 7 HANDLE WARRANTY, 4-YEAR		1	0.00	0.00	0.00
22175	TASER 7 LIVE CARTRIDGE, STANDOFF (3.5-DEGREE)		2	0.00	0.00	0.00
22176	TASER 7 LIVE CARTRIDGE, CLOSE QUARTERS (12-DEGREE)		2	0.00	0.00	0.00
73303	5 YEAR OFFICER SAFETY PLAN 7 AB3 CAMERA		1	0.00	0.00	0.00
20018	TASER 7 BATTERY PACK, TACTICAL		1	0.00	0.00	0.00
20041	TASER 7 BATTERY PACK WARRANTY, 4- YEAR		1	0.00	0.00	0.00
20160	TASER 7 HOLSTER - SAFARILAND, RH+CART CARRIER		1	0.00	0.00	0.00
73202	AXON BODY 3 - NA10		1	699.00	699.00	699.00
75015	SIGNAL SIDEARM KIT		9	0.00	0.00	0.00
73304	5 YEAR OFFICER SAFETY PLAN 7 AB3 DOCK 8 BAY		1	0.00	0.00	0.00
74200	TASER 7 6-BAY DOCK AND CORE		1	0.00	0.00	0.00
70033	WALL MOUNT BRACKET, ASSY, EVIDENCE.COM DOCK		1	0.00	0.00	0.00

Item	Description	Term (Months)	Quantity	List Unit Price	Net Unit Price	Total (USD)
Hardware (Continued)	, ,				
20042	TASER 7 DOCK & CORE WARRANTY, 4- YEAR		1	0.00	0.00	0.00
22175	TASER 7 LIVE CARTRIDGE, STANDOFF (3.5-DEGREE)		18	0.00	0.00	0.00
22176	TASER 7 LIVE CARTRIDGE, CLOSE QUARTERS (12-DEGREE)		18	0.00	0.00	0.00
22177	TASER 7 HOOK-AND-LOOP TRAINING (HALT) CARTRIDGE, STANDOFF (3		18	0.00	0.00	0.00
22178	TASER 7 HOOK-AND-LOOP TRAINING (HALT) CARTRIDGE, CLOSE QUART		18	0.00	0.00	0.00
75015	SIGNAL SIDEARM KIT		1	0.00	0.00	0.00
11534	USB-C to USB-A CABLE FOR AB3 OR FLEX 2		1	0.00	0.00	0.00
22175	TASER 7 LIVE CARTRIDGE, STANDOFF (3.5-DEGREE)		2	0.00	0.00	0.00
22176	TASER 7 LIVE CARTRIDGE, CLOSE QUARTERS (12-DEGREE)		2	0.00	0.00	0.00
22177	TASER 7 HOOK-AND-LOOP TRAINING (HALT) CARTRIDGE, STANDOFF (3		2	0.00	0.00	0.00
22178	TASER 7 HOOK-AND-LOOP TRAINING (HALT) CARTRIDGE, CLOSE QUART		2	0.00	0.00	0.00
71044	BATTERY, SIGNAL SIDEARM, CR2430 SINGLE PACK		18	0.00	0.00	0.00
71044	BATTERY, SIGNAL SIDEARM, CR2430 SINGLE PACK		2	0.00	0.00	0.00
Other						
73453	2019 - OFFICER SAFETY PLAN 7 PLUS		9	0.00	0.00	0.00
73453	2019 - OFFICER SAFETY PLAN 7 PLUS		1	0.00	0.00	0.00
73460	EVIDENCE.COM UNLIMITED PLUS DOCK TAP: 5 YEAR		9	0.00	0.00	0.00
73465	Performance Service: 5 Year		9	0.00	0.00	0.00
20147	VR EMPATHY DEVELOPMENT AUTISM SCHIZOPHRENIA ACCESS: 5 YEAR		1	0.00	0.00	0.00
20135	OCULUS GO STANDALONE VIRTUAL REALITY HEADSET		1	0.00	0.00	0.00
20146	TASER 7 ONLINE TRAINING CONTENT ACCESS: 5 YEAR		9	0.00	0.00	0.00
73460	EVIDENCE.COM UNLIMITED PLUS DOCK TAP: 5 YEAR		1	0.00	0.00	0.00
73465	Performance Service: 5 Year		1	0.00	0.00	0.00

Item	Description	Term (Months)	Quantity	List Unit Price	Net Unit Price	Total (USD)
Other (Conti	inued)					
20147	VR EMPATHY DEVELOPMENT AUTISM SCHIZOPHRENIA ACCESS: 5 YEAR		1	0.00	0.00	0.00
20135	OCULUS GO STANDALONE VIRTUAL REALITY HEADSET		1	0.00	0.00	0.00
20146	TASER 7 ONLINE TRAINING CONTENT ACCESS: 5 YEAR		1	0.00	0.00	0.00
73455	2019 - OFFICER SAFETY PLAN 7 PLUS ANNUAL PAYMENT		9	2,388.00	1,728.00	15,552.00
73470	REDACTION ASSISTANT 11-30 SWORN AGENCY-WIDE LICENSE: 5 YEAR		1	0.00	0.00	0.00
73550	CITIZEN FOR COMMUNITIES 11-30 SW AGENCY-WIDE LICENSE: 5 YEAR		1	0.00	0.00	0.00
73455	2019 - OFFICER SAFETY PLAN 7 PLUS ANNUAL PAYMENT		1	2,388.00	172.00	172.00
73470	REDACTION ASSISTANT 11-30 SWORN AGENCY-WIDE LICENSE: 5 YEAR		1	0.00	0.00	0.00
73550	CITIZEN FOR COMMUNITIES 11-30 SW AGENCY-WIDE LICENSE: 5 YEAR		1	0.00	0.00	0.00
					Subtotal	19,398.00
					Estimated Shipping	0.00
					Estimated Tax	0.00
					Total	19,398.00

Year 1 - TAP Refresh

Item	Description	Term (Months)	Quantity	List Unit Price	Net Unit Price	Total (USD)
Hardware						
73202	AXON BODY 3 - NA10		10	699.00	0.00	0.00
74210	AXON BODY 3 - 8 BAY DOCK		1	1,495.00	0.00	0.00
70033	WALL MOUNT BRACKET, ASSY, EVIDENCE.COM DOCK		1	42.00	0.00	0.00
74028	WING CLIP MOUNT, AXON RAPIDLOCK		16	0.00	0.00	0.00
11534	USB-C to USB-A CABLE FOR AB3 OR FLEX 2		10	0.00	0.00	0.00
Other					·	
71019	NORTH AMER POWER CORD FOR AB3 8-BAY, AB2 1-BAY / 6-BAY DOCK		1	0.00	0.00	0.00
					Subtotal	0.00
					Estimated Tax	0.00
					Total	0.00

Spares

Item	Description	Term (Months)	Quantity	List Unit Price	Net Unit Price	Total (USD)
Hardware						
73202	AXON BODY 3 - NA10		1	699.00	0.00	0.00
73303	5 YEAR OFFICER SAFETY PLAN 7 AB3 CAMERA		1	0.00	0.00	0.00
74028	WING CLIP MOUNT, AXON RAPIDLOCK		1	0.00	0.00	0.00
11534	USB-C to USB-A CABLE FOR AB3 OR FLEX 2		1	0.00	0.00	0.00
					Subtotal	0.00
					Estimated Tax	0.00
					Total	0.00

Item	Description	Term (Months)	Quantity	List Unit Price	Net Unit Price	Total (USD)
Hardware						
22175	TASER 7 LIVE CARTRIDGE, STANDOFF (3.5-DEGREE)		18	0.00	0.00	0.00
22176	TASER 7 LIVE CARTRIDGE, CLOSE QUARTERS (12-DEGREE)		18	0.00	0.00	0.00
22175	TASER 7 LIVE CARTRIDGE, STANDOFF (3.5-DEGREE)		2	0.00	0.00	0.00
22176	TASER 7 LIVE CARTRIDGE, CLOSE QUARTERS (12-DEGREE)		2	0.00	0.00	0.00
Other					·	
73455	2019 - OFFICER SAFETY PLAN 7 PLUS ANNUAL PAYMENT		9	2,388.00	2,388.00	21,492.00
73455	2019 - OFFICER SAFETY PLAN 7 PLUS ANNUAL PAYMENT		1	2,388.00	2,388.00	2,388.00
					Subtotal	23,880.00
					Estimated Tax	0.00
					Total	23,880.00

Year 3

Item	Description	Term (Months)	Quantity	List Unit Price	Net Unit Price	Total (USD)
Hardware						
73311	8-BAY DOCK AXON BODY CAMERA REFRESH ONE		1	0.00	0.00	0.00
22175	TASER 7 LIVE CARTRIDGE, STANDOFF (3.5-DEGREE)		18	0.00	0.00	0.00
22176	TASER 7 LIVE CARTRIDGE, CLOSE QUARTERS (12-DEGREE)		18	0.00	0.00	0.00
22177	TASER 7 HOOK-AND-LOOP TRAINING (HALT) CARTRIDGE, STANDOFF (3		18	0.00	0.00	0.00
22178	TASER 7 HOOK-AND-LOOP TRAINING (HALT) CARTRIDGE, CLOSE QUART		18	0.00	0.00	0.00
22175	TASER 7 LIVE CARTRIDGE, STANDOFF (3.5-DEGREE)		2	0.00	0.00	0.00
22176	TASER 7 LIVE CARTRIDGE, CLOSE QUARTERS (12-DEGREE)		2	0.00	0.00	0.00
22177	TASER 7 HOOK-AND-LOOP TRAINING (HALT) CARTRIDGE, STANDOFF (3		2	0.00	0.00	0.00
22178	TASER 7 HOOK-AND-LOOP TRAINING (HALT) CARTRIDGE, CLOSE QUART		2	0.00	0.00	0.00
Other						
73309	AXON BODY CAMERA REFRESH ONE		9	0.00	0.00	0.00
73309	AXON BODY CAMERA REFRESH ONE		1	0.00	0.00	0.00
73455	2019 - OFFICER SAFETY PLAN 7 PLUS ANNUAL PAYMENT		9	2,388.00	2,388.00	21,492.00
73455	2019 - OFFICER SAFETY PLAN 7 PLUS ANNUAL PAYMENT		1	2,388.00	2,388.00	2,388.00
					Subtotal	23,880.00
					Estimated Tax	0.00
					Total	23,880.00

Item	Description	Term (Months)	Quantity	List Unit Price	Net Unit Price	Total (USD)
Hardware						
22175	TASER 7 LIVE CARTRIDGE, STANDOFF (3.5-DEGREE)		18	0.00	0.00	0.00

Item	Description	Term (Months)	Quantity	List Unit Price	Net Unit Price	Total (USD)
Hardware (Continued)					
22176	TASER 7 LIVE CARTRIDGE, CLOSE QUARTERS (12-DEGREE)		18	0.00	0.00	0.00
22175	TASER 7 LIVE CARTRIDGE, STANDOFF (3.5-DEGREE)		2	0.00	0.00	0.00
22176	TASER 7 LIVE CARTRIDGE, CLOSE QUARTERS (12-DEGREE)		2	0.00	0.00	0.00
Other						
73455	2019 - OFFICER SAFETY PLAN 7 PLUS ANNUAL PAYMENT		9	2,388.00	2,388.00	21,492.00
73455	2019 - OFFICER SAFETY PLAN 7 PLUS ANNUAL PAYMENT		1	2,388.00	2,388.00	2,388.00
				Subtotal	23,880.00	
					Estimated Tax	0.00
					Total	23,880.00

Item	Description	Term (Months)	Quantity	List Unit Price	Net Unit Price	Total (USD)
Hardware						
73312	8-BAY DOCK AXON BODY CAMERA REFRESH TWO		1	0.00	0.00	0.00
22175	TASER 7 LIVE CARTRIDGE, STANDOFF (3.5-DEGREE)		18	0.00	0.00	0.00
22176	TASER 7 LIVE CARTRIDGE, CLOSE QUARTERS (12-DEGREE)		18	0.00	0.00	0.00
22175	TASER 7 LIVE CARTRIDGE, STANDOFF (3.5-DEGREE)		2	0.00	0.00	0.00
22176	TASER 7 LIVE CARTRIDGE, CLOSE QUARTERS (12-DEGREE)		2	0.00	0.00	0.00
Other						
73310	AXON BODY CAMERA REFRESH TWO		9	0.00	0.00	0.00
73310	AXON BODY CAMERA REFRESH TWO		1	0.00	0.00	0.00
73455	2019 - OFFICER SAFETY PLAN 7 PLUS ANNUAL PAYMENT		9	2,388.00	2,388.00	21,492.00

Item	Description	Term (Months)	Quantity	List Unit Price	Net Unit Price	Total (USD)
Other (Cont	inued)					
73455	2019 - OFFICER SAFETY PLAN 7 PLUS ANNUAL PAYMENT		1	2,388.00	2,388.00	2,388.00
					Subtotal	23,880.00
					Estimated Tax	0.00
					Total	23,880.00
					Grand Total	114,918.00



Discounts (USD)

Quote Expiration: 09/15/2020

List Amount	132,300.00
Discounts	17,382.00
Total	114,918.00

^{*}Total excludes applicable taxes

Summary of Payments

Payment	Amount (USD)
Year 1	19,398.00
Year 1 - TAP Refresh	0.00
Spares	0.00
Year 2	23,880.00
Year 3	23,880.00
Year 4	23,880.00
Year 5	23,880.00
Grand Total	114,918.00

Notes

BuyBoard 568-18 used for pricing and purchasing justification.

Agency has existing contract #00008750 (originated via Q-82067) and is terminating that contract upon the new license start date (10/1/2020) of this quote.

The parties agree that Axon is granting a refund of \$2,216.00 (applied to Year 1 licenses) to refund paid, but undelivered services. This discount is based on a ship date range of 9/1/2020-9/15/2020, resulting in a 10/1/2020 license date. Any change in this date and resulting license start date will result in modification of this discount value which may result in additional fees due to or from Axon.

Axon BWC hardware contained in this quote is at zero cost as a TAP refresh of contract #00008750. The parties agree that all TAP obligations of contract #00008750 have been fulfilled

Purchase of TASER 7 are governed by the TASER 7 Agreement located at https://www.axon.com/legal/sales-terms-and-conditions and not the Master Services and Purchasing Agreement referenced below.

Tax is subject to change at order processing with valid exemption.

Axon's Sales Terms and Conditions

This Quote is limited to and conditional upon your acceptance of the provisions set forth herein and the Axon Master Services and Purchasing Agreement entered into between Axon and Hays County on May 12, 2020, as well as the attached Statement of Work (SOW) for Axon Fleet and/or Axon Interview Room purchase, if applicable. Any purchase order issued in response to this Quote is subject solely to the above referenced terms and conditions. By signing below, you represent that you are lawfully able to enter into contracts. If you are signing on behalf of an entity (including but not limited to the company, municipality, or government agency for whom you work), you represent to Axon that you have legal authority to bind that entity. If you do not have this authority, please do not sign this Quote.

Signature:	Date:	
Name (Print):	Title:	
PO# (Or write N/A):		

Please sign and email to Russ Myers at rmyers@axon.com or fax to 480-999-6151

Thank you for being a valued Axon customer. For your convenience on your next order, please check out our online store buy.axon.com

The trademarks referenced above are the property of their respective owners.

Axon Internal Use Only						
		SFDC Contract#:				
		Order Type: RMA #: Address Used:				
Review 1	Review 2	SO#:				
Comments:						

Q-256387-43984.900RM

Issued: 06/02/2020



Quote Expiration: 09/15/2020

Account Number: 115223

Payment Terms: Net 30 Delivery Method: Fedex - Ground



Axon Enterprise, Inc. 17800 N 85th St. Scottsdale, Arizona 85255 United States Phone: (800) 978-2737

SHIP TO

Marva Pearce Hays County Constable Pct. 1 - TX 712 S. Stage Coach Trail Suite 2210 San Marcos, TX 78666 US

BILL TO

Hays County Constable Pct. 1 - TX 111 E. SAN ANTONIO ST. 104 San Marcos, TX 78666 US

SALES REPRESENTATIVE

Russ Myers Phone: 480-463-2168 Email: rmyers@axon.com Fax: 480-999-6151

PRIMARY CONTACT

Marva Pearce Phone: (512) 749-1185 Email: marva@co.hays.tx.us

Item	Description	Term (Months)	Quantity	List Un Price	Net Unit Price	Total (USD)
Axon Plans	& Packages					
80156	FLEET 2 UNLIMITED PACKAGE: YEAR 1 PAYMENT		8	1,548.0	0 1,142.25	9,138.00
85739	FLEET EVIDENCE.COM STORAGE, UNLIMITED		8	0.00	0.00	0.00
Hardware						
71088	AXON FLEET 2 KIT		8	0.00	0.00	0.00
80192	5 YEAR TAP, FLEET 2 KIT		8	0.00	0.00	0.00
74110	CABLE, CAT6 ETHERNET 25 FT, FLEET		8	0.00	0.00	0.00
Other						
No Router	No Router (Declined)		8	0.00	0.00	0.00
Customer Provided Server	This is a placeholder item for the WOS bundles which allows reps to indicate that a customer is providing their own server hardware.		1	0.00	0.00	0.00
WiFi Offload	I					
71039	WI-FI OFFLOAD, SOFTWARE LICENSE		1	600.00	600.00	600.00
74067	WI-FI OFFLOAD SOFTWARE MAINT, YEAR 1 PAYMENT		1	0.00	0.00	0.00
					Subtotal	9,738.00
					Estimated Shipping	0.00
					Estimated Tax	0.00
					Total	9,738.00

Year 2

Item	Description	Term (Months)	Quantity	List Unit Price	Net Unit Price	Total (USD)
Axon Plans	s & Packages					
80157	FLEET 2 UNLIMITED PACKAGE: YEAR 2 PAYMENT		8	1,548.00	1,548.00	12,384.00
85739	FLEET EVIDENCE.COM STORAGE, UNLIMITED		8	0.00	0.00	0.00
WiFi Offloa	d				·	
74068	WI-FI OFFLOAD SOFTWARE MAINT, YEAR 2 PAYMENT		1	600.00	600.00	600.00
					Subtotal	12,984.00
					Estimated Tax	0.00
					Total	12,984.00

Year 3

Item	Description	Term (Months)	Quantity	List Unit Price	Net Unit Price	Total (USD)
Axon Plans	s & Packages					
80158	FLEET 2 UNLIMITED PACKAGE: YEAR 3 PAYMENT		8	1,548.00	1,548.00	12,384.00
85739	FLEET EVIDENCE.COM STORAGE, UNLIMITED		8	0.00	0.00	0.00
WiFi Offloa	d				·	
74069	WI-FI OFFLOAD SOFTWARE MAINT, YEAR 3 PAYMENT		1	600.00	600.00	600.00
					Subtotal	12,984.00
					Estimated Tax	0.00
					Total	12,984.00

ltem	Description	Term (Months)	Quantity	List Unit Price	Net Unit Price	Total (USD)
Axon Plai	ns & Packages					
80159	FLEET 2 UNLIMITED PACKAGE: YEAR 4 PAYMENT		8	1,548.00	1,548.00	12,384.00
85739	FLEET EVIDENCE.COM STORAGE, UNLIMITED		8	0.00	0.00	0.00

Item	Description	Term (Months)	Quantity	List Unit Price	Net Unit Price	Total (USD)
WiFi Offloa	d					
74070	WI-FI OFFLOAD SOFTWARE MAINT, YEAR 4 PAYMENT		1	600.00	600.00	600.00
					Subtotal	12,984.00
					Estimated Tax	0.00
					Total	12,984.00

Year 5						
Item	Description	Term (Months)	Quantity	List Unit Price	Net Unit Price	Total (USD)
Axon Plans	s & Packages					
80160	FLEET 2 UNLIMITED PACKAGE: YEAR 5 PAYMENT		8	1,548.00	1,548.00	12,384.00
85739	FLEET EVIDENCE.COM STORAGE, UNLIMITED		8	0.00	0.00	0.00
WiFi Offloa	d					
74071	WI-FI OFFLOAD SOFTWARE MAINT, YEAR 5 PAYMENT		1	600.00	600.00	600.00
					Subtotal	12,984.00
					Estimated Tax	0.00
					Total	12,984.00
					Grand Total	61,674.00



Discounts (USD)

Quote Expiration: 09/15/2020

List Amount	64,920.00
Discounts	3,246.00
Total	61,674.00

^{*}Total excludes applicable taxes

Summary of Payments

Payment	Amount (USD)
Year 1	9,738.00
Year 2	12,984.00
Year 3	12,984.00
Year 4	12,984.00
Year 5	12,984.00
Grand Total	61,674.00

Notes						
BuyBoard 568-18 used for pricing and purchasing j	ustification.					
Tax is subject to change at order processing with v	alid exemption					
, , ,	Axon's Sales Terms and Co	onditions				
This Quote is limited to and conditional upon your acceptance of the provisions set forth herein and Axon's Master Services and Purchasing Agreemen (posted at www.axon.com/legal/sales-terms-and-conditions), as well as the attached Statement of Work (SOW) for Axon Fleet and/or Axon Interview Room purchase, if applicable. Any purchase order issued in response to this Quote is subject solely to the above referenced terms and conditions. By signing below, you represent that you are lawfully able to enter into contracts. If you are signing on behalf of an entity (including but not limited to the company, municipality, or government agency for whom you work), you represent to Axon that you have legal authority to bind that entity. If you do not have this authority, please do not sign this Quote.						
Signature:	Date:					
Name (Print):	Title:					
PO# (Or write N/A):						
Please siç	gn and email to Russ Myers at rmyers@axon.c	om or fax to 480-999-6151				
Thank you for being a valued Axon o	customer. For your convenience on your next o	rder, please check out our online store buy.axon.com				
The	trademarks referenced above are the property	of their respective owners.				
	***Axon Internal Use Only*	** T				
		SFDC Contract#:				
		Order Type: RMA #:				
Review 1	Review 2	Address Used: SO#:				
Comments:						

Q-256394-43984.893RM

Issued: 06/02/2020



Quote Expiration: 09/15/2020

Delivery Method: Fedex - Ground

Account Number: 478106

Payment Terms: Net 30

SHIP TO

Robert Eller Hays County Constable Pct. 2 5458 FM 2770 Kyle, TX 78640 US

BILL TO

Axon Enterprise, Inc.

Phone: (800) 978-2737

Scottsdale, Arizona 85255

17800 N 85th St.

United States

Hays County Constable Pct. 2 PO Box 1659 Kyle, TX 78640 US

SALES REPRESENTATIVE

Russ Myers Phone: 480-463-2168 Email: rmyers@axon.com Fax: 480-999-6151

PRIMARY CONTACT

Robert Eller Phone: (512) 878-6690 Email: robert.eller@co.hays.tx.us

Item	Description	Term (Months)	Quantity	List Unit Price	Net Unit Price	Total (USD)
Axon Plans	& Packages					
85114	EVIDENCE.COM INCLUDED STORAGE (GB)-5 YEAR CONTRACT		240	0.00	0.00	0.00
20141	TASER 7 EVIDENCE.COM LICENSE		6	0.00	0.00	0.00
73420	AXON RECORDS LICENSE: 5 YEAR		6	0.00	0.00	0.00
80051	AXON AUTO TAGGING SERVICE ADD-ON: 5 YEAR		6	0.00	0.00	0.00
73655	AWARE PLUS A/V SERVICE LINE: 5 YEAR		6	0.00	0.00	0.00
20140	TASER 7 DUTY CARTRIDGE REPLENISHMENT PROGRAM		6	0.00	0.00	0.00
Hardware						
20008	TASER 7 HANDLE, YLW, HIGH VISIBILITY (GREEN LASER), CLASS 3R		6	0.00	0.00	0.00
20040	TASER 7 HANDLE WARRANTY, 4-YEAR		6	0.00	0.00	0.00
20012	TASER 7 LIVE CARTRIDGE, STANDOFF (3.5-DEGREE)		12	0.00	0.00	0.00
20013	TASER 7 LIVE CARTRIDGE, CLOSE QUARTERS (12-DEGREE)		12	0.00	0.00	0.00
73303	5 YEAR OFFICER SAFETY PLAN 7 AB3 CAMERA		6	0.00	0.00	0.00
20018	TASER 7 BATTERY PACK, TACTICAL		7	0.00	0.00	0.00
20041	TASER 7 BATTERY PACK WARRANTY, 4- YEAR		7	0.00	0.00	0.00

Item	Description	Term (Months)	Quantity	List Unit Price	Net Unit Price	Total (USD)
Hardware (0	Continued)	, ,				
20160	TASER 7 HOLSTER - SAFARILAND, RH+CART CARRIER		6	0.00	0.00	0.00
20016	TASER 7 INERT CARTRIDGE, STANDOFF (3.5-DEGREE)		6	0.00	0.00	0.00
20017	TASER 7 INERT CARTRIDGE, CLOSE QUARTERS (12-DEGREE)		6	0.00	0.00	0.00
73202	AXON BODY 3 - NA10		6	699.00	699.00	4,194.00
75015	SIGNAL SIDEARM KIT		6	0.00	0.00	0.00
74210	AXON BODY 3 - 8 BAY DOCK		1	1,495.00	1,495.00	1,495.00
70033	WALL MOUNT BRACKET, ASSY, EVIDENCE.COM DOCK		1	42.00	42.00	42.00
73304	5 YEAR OFFICER SAFETY PLAN 7 AB3 DOCK 8 BAY		1	0.00	0.00	0.00
74200	TASER 7 6-BAY DOCK AND CORE		1	0.00	0.00	0.00
70033	WALL MOUNT BRACKET, ASSY, EVIDENCE.COM DOCK		1	0.00	0.00	0.00
20042	TASER 7 DOCK & CORE WARRANTY, 4- YEAR		1	0.00	0.00	0.00
74028	WING CLIP MOUNT, AXON RAPIDLOCK		11	0.00	0.00	0.00
11534	USB-C to USB-A CABLE FOR AB3 OR FLEX 2		6	0.00	0.00	0.00
20012	TASER 7 LIVE CARTRIDGE, STANDOFF (3.5-DEGREE)		12	0.00	0.00	0.00
20013	TASER 7 LIVE CARTRIDGE, CLOSE QUARTERS (12-DEGREE)		12	0.00	0.00	0.00
20014	TASER 7 HOOK-AND-LOOP TRAINING (HALT) CARTRIDGE, STANDOFF (3		12	0.00	0.00	0.00
20015	TASER 7 HOOK-AND-LOOP TRAINING (HALT) CARTRIDGE, CLOSE QUART		12	0.00	0.00	0.00
71044	BATTERY, SIGNAL SIDEARM, CR2430 SINGLE PACK		12	0.00	0.00	0.00
Other					·	
73453	2019 - OFFICER SAFETY PLAN 7 PLUS		6	0.00	0.00	0.00
73460	EVIDENCE.COM UNLIMITED PLUS DOCK TAP: 5 YEAR		6	0.00	0.00	0.00
73465	Performance Service: 5 Year		6	0.00	0.00	0.00
20147	VR EMPATHY DEVELOPMENT AUTISM SCHIZOPHRENIA ACCESS: 5 YEAR		1	0.00	0.00	0.00
20135	OCULUS GO STANDALONE VIRTUAL REALITY HEADSET		1	0.00	0.00	0.00

,		Term		List Unit		
Item	Description	(Months)	Quantity	Price	Net Unit Price	Total (USD)
Other (Cont	tinued)					
20146	TASER 7 ONLINE TRAINING CONTENT ACCESS: 5 YEAR		6	0.00	0.00	0.00
73455	2019 - OFFICER SAFETY PLAN 7 PLUS ANNUAL PAYMENT		6	2,388.00	1,743.25	10,459.50
73440	REDACTION ASSISTANT 1-10 SWORN AGENCY-WIDE LICENSE: 5 YEAR		1	0.00	0.00	0.00
73430	CITIZEN FOR COMMUNITIES 1-10 SW AGENCY-WIDE LICENSE: 5 YEAR		1	0.00	0.00	0.00
71019	NORTH AMER POWER CORD FOR AB3 8- BAY, AB2 1-BAY / 6-BAY DOCK		1	0.00	0.00	0.00
					Subtotal	16,190.50
				Estimated Shipping	0.00	
					Estimated Tax	0.00
					Total	16,190.50

Spares

Item	Description	Term (Months)	Quantity	List Unit Price	Net Unit Price	Total (USD)
Hardware						
73202	AXON BODY 3 - NA10		1	699.00	0.00	0.00
73303	5 YEAR OFFICER SAFETY PLAN 7 AB3 CAMERA		1	0.00	0.00	0.00
74028	WING CLIP MOUNT, AXON RAPIDLOCK		1	0.00	0.00	0.00
11534	USB-C to USB-A CABLE FOR AB3 OR FLEX 2		1	0.00	0.00	0.00
					Subtotal	0.00
					Estimated Tax	0.00
					Total	0.00

Item	Description	Term (Months)	Quantity	List Unit Price	Net Unit Price	Total (USD)
Hardware						
20012	TASER 7 LIVE CARTRIDGE, STANDOFF (3.5-DEGREE)		12	0.00	0.00	0.00
20013	TASER 7 LIVE CARTRIDGE, CLOSE QUARTERS (12-DEGREE)		12	0.00	0.00	0.00

Item	Description	Term (Months)	Quantity	List Unit Price	Net Unit Price	Total (USD)
Other						
73455	2019 - OFFICER SAFETY PLAN 7 PLUS ANNUAL PAYMENT		6	2,388.00	2,388.00	14,328.00
					Subtotal	14,328.00
					Estimated Tax	0.00
					Total	14,328.00

Year 3

Item	Description	Term (Months)	Quantity	List Unit Price	Net Unit Price	Total (USD)
Hardware						
73311	8-BAY DOCK AXON BODY CAMERA REFRESH ONE		1	0.00	0.00	0.00
20012	TASER 7 LIVE CARTRIDGE, STANDOFF (3.5-DEGREE)		12	0.00	0.00	0.00
20013	TASER 7 LIVE CARTRIDGE, CLOSE QUARTERS (12-DEGREE)		12	0.00	0.00	0.00
20014	TASER 7 HOOK-AND-LOOP TRAINING (HALT) CARTRIDGE, STANDOFF (3		12	0.00	0.00	0.00
20015	TASER 7 HOOK-AND-LOOP TRAINING (HALT) CARTRIDGE, CLOSE QUART		12	0.00	0.00	0.00
Other						
73309	AXON BODY CAMERA REFRESH ONE		6	0.00	0.00	0.00
73455	2019 - OFFICER SAFETY PLAN 7 PLUS ANNUAL PAYMENT		6	2,388.00	2,388.00	14,328.00
					Subtotal	14,328.00
					Estimated Tax	0.00
					Total	14,328.00

Item	Description	Term (Months)	Quantity	List Unit Price	Net Unit Price	Total (USD)
Hardware						
20012	TASER 7 LIVE CARTRIDGE, STANDOFF (3.5-DEGREE)		12	0.00	0.00	0.00
20013	TASER 7 LIVE CARTRIDGE, CLOSE QUARTERS (12-DEGREE)		12	0.00	0.00	0.00

Item	Description	Term (Months)	Quantity	List Unit Price	Net Unit Price	Total (USD)
Other						
73455	2019 - OFFICER SAFETY PLAN 7 PLUS ANNUAL PAYMENT		6	2,388.00	2,388.00	14,328.00
					Subtotal	14,328.00
					Estimated Tax	0.00
					Total	14,328.00

i c ai J						
Item	Description	Term (Months)	Quantity	List Unit Price	Net Unit Price	Total (USD)
Hardware						
73312	8-BAY DOCK AXON BODY CAMERA REFRESH TWO		1	0.00	0.00	0.00
20012	TASER 7 LIVE CARTRIDGE, STANDOFF (3.5-DEGREE)		12	0.00	0.00	0.00
20013	TASER 7 LIVE CARTRIDGE, CLOSE QUARTERS (12-DEGREE)		12	0.00	0.00	0.00
Other						
73310	AXON BODY CAMERA REFRESH TWO		6	0.00	0.00	0.00
73455	2019 - OFFICER SAFETY PLAN 7 PLUS ANNUAL PAYMENT		6	2,388.00	2,388.00	14,328.00
					Subtotal	14,328.00
					Estimated Tax	0.00
					Total	14,328.00
					Grand Total	73,502.50



Discounts (USD)

Quote Expiration: 09/15/2020

List Amount	78,070.00
Discounts	4,567.50
Total	73,502.50

^{*}Total excludes applicable taxes

Summary of Payments

Payment	Amount (USD)			
Year 1	16,190.50			
Spares	0.00			
Year 2	14,328.00			
Year 3	14,328.00			
Year 4	14,328.00			
Year 5	14,328.00			
Grand Total	73,502.50			

	Notes						
BuyBoard 568-18 used for pricing and purchasing justification.							
Purchase of TASER 7 are governed by the TASER Purchasing Agreement referenced below.	7 Agreement located at https://www.axon.com/legal/s	ales-terms-and-conditions and not the Master Services and					
Tax is subject to change at order processing with ve	alid exemption.						
	Axon's Sales Terms and Co	nditions					
(posted at www.axon.com/legal/sales-terms- Room purchase, if applicable. Any purchase signing below, you represent that you are law	and-conditions), as well as the attached Staten order issued in response to this Quote is subje wfully able to enter into contracts. If you are sign by for whom you work), you represent to Axon the	rein and Axon's Master Services and Purchasing Agreement ment of Work (SOW) for Axon Fleet and/or Axon Interview ext solely to the above referenced terms and conditions. By ning on behalf of an entity (including but not limited to the hat you have legal authority to bind that entity. If you do not					
Signature:	Date:						
Name (Print):	Title:						
PO# (Or write N/A):							
Please sig	gn and email to Russ Myers at rmyers@axon.co	om or fax to 480-999-6151					
Thank you for being a valued Axon o	customer. For your convenience on your next o	order, please check out our online store buy.axon.com					
	trademarks referenced above are the property o						
•	Tauchiania references aporto alle alle piep,	of their respective symbles.					
	***Axon Internal Use Only*	**					
		SFDC Contract#:					
		Order Type:					
		RMA#: Address Used:					
Review 1	Review 2	SO#:					

Comments:



Axon Enterprise, Inc. 17800 N 85th St. Scottsdale, Arizona 85255 **United States** Phone: (800) 978-2737

Q-256450-43984.893RM

Issued: 06/02/2020

Quote Expiration: 09/15/2020

Account Number: 478106

Payment Terms: Net 30 Delivery Method: Fedex - Ground

SALES REPRESENTATIVE

Russ Myers Phone: 480-463-2168 Email: rmyers@axon.com Fax: 480-999-6151

PRIMARY CONTACT

Robert Eller Phone: (512) 878-6690 Email: robert.eller@co.hays.tx.us

SHIP TO

Robert Eller Hays County Constable Pct. 2 5458 FM 2770 Kyle, TX 78640 US

BILL TO

Hays County Constable Pct. 2 PO Box 1659 Kyle, TX 78640 US

Item	Description	Term (Months)	Quantity	List Ur Price	Net Unit Price	Total (USD)
Axon Plans	& Packages					
80156	FLEET 2 UNLIMITED PACKAGE: YEAR 1 PAYMENT		7	1,548.0	00 1,139.57	7,976.99
85739	FLEET EVIDENCE.COM STORAGE, UNLIMITED		7	0.00	0.00	0.00
Hardware						
71088	AXON FLEET 2 KIT		7	0.00	0.00	0.00
80192	5 YEAR TAP, FLEET 2 KIT		7	0.00	0.00	0.00
74110	CABLE, CAT6 ETHERNET 25 FT, FLEET		7	0.00	0.00	0.00
Other						
No Router	No Router (Declined)		7	0.00	0.00	0.00
Customer Provided Server	This is a placeholder item for the WOS bundles which allows reps to indicate that a customer is providing their own server hardware.		1	0.00	0.00	0.00
WiFi Offload	1					
71039	WI-FI OFFLOAD, SOFTWARE LICENSE		1	600.00	600.00	600.00
74067	WI-FI OFFLOAD SOFTWARE MAINT, YEAR 1 PAYMENT		1	0.00	0.00	0.00
					Subtotal	8,576.99
					Estimated Shipping	0.00
					Estimated Tax	0.00
					Total	8,576.99

Year 2

Item	Description	Term (Months)	Quantity	List Unit Price	Net Unit Price	Total (USD)
Axon Plans	& Packages					
80157	FLEET 2 UNLIMITED PACKAGE: YEAR 2 PAYMENT		7	1,548.00	1,548.00	10,836.00
85739	FLEET EVIDENCE.COM STORAGE, UNLIMITED		7	0.00	0.00	0.00
WiFi Offloa	d				·	
74068	WI-FI OFFLOAD SOFTWARE MAINT, YEAR 2 PAYMENT		1	600.00	600.00	600.00
					Subtotal	11,436.00
					Estimated Tax	0.00
					Total	11,436.00

Year 3

Item	Description	Term (Months)	Quantity	List Unit Price	Net Unit Price	Total (USD)
Axon Plans	s & Packages					
80158	FLEET 2 UNLIMITED PACKAGE: YEAR 3 PAYMENT		7	1,548.00	1,548.00	10,836.00
85739	FLEET EVIDENCE.COM STORAGE, UNLIMITED		7	0.00	0.00	0.00
WiFi Offloa	d				·	
74069	WI-FI OFFLOAD SOFTWARE MAINT, YEAR 3 PAYMENT		1	600.00	600.00	600.00
					Subtotal	11,436.00
					Estimated Tax	0.00
					Total	11,436.00

Item	Description	Term (Months)	Quantity	List Unit Price	Net Unit Price	Total (USD)
Axon Plans	& Packages					
80159	FLEET 2 UNLIMITED PACKAGE: YEAR 4 PAYMENT		7	1,548.00	1,548.00	10,836.00
85739	FLEET EVIDENCE.COM STORAGE, UNLIMITED		7	0.00	0.00	0.00

Item	Description	Term (Months)	Quantity	List Unit Price	Net Unit Price	Total (USD)
WiFi Offloa	d					
74070	WI-FI OFFLOAD SOFTWARE MAINT, YEAR 4 PAYMENT		1	600.00	600.00	600.00
					Subtotal	11,436.00
				Estimated Tax	0.00	
					Total	11,436.00

Year 5						
Item	Description	Term (Months)	Quantity	List Unit Price	Net Unit Price	Total (USD)
Axon Plans	s & Packages					
80160	FLEET 2 UNLIMITED PACKAGE: YEAR 5 PAYMENT		7	1,548.00	1,548.00	10,836.00
85739	FLEET EVIDENCE.COM STORAGE, UNLIMITED		7	0.00	0.00	0.00
WiFi Offloa	d					
74071	WI-FI OFFLOAD SOFTWARE MAINT, YEAR 5 PAYMENT		1	600.00	600.00	600.00
					Subtotal	11,436.00
					Estimated Tax	0.00
					Total	11,436.00
					Grand Total	54,320.99



Discounts (USD)

Quote Expiration: 09/15/2020

Total	54,320.99
Discounts	2,859.01
List Amount	57,180.00

^{*}Total excludes applicable taxes

Summary of Payments

Payment	Amount (USD)
Year 1	8,576.99
Year 2	11,436.00
Year 3	11,436.00
Year 4	11,436.00
Year 5	11,436.00
Grand Total	54,320.99

	Notes	
BuyBoard 568-18 used for pricing and purchasing j	ustification.	
Tax is subject to change at order processing with v	alid exemption.	
•	Axon's Sales Terms and Co	onditions
(posted at www.axon.com/legal/sales-terms- Room purchase, if applicable. Any purchase signing below, you represent that you are law	and-conditions), as well as the attached Stater order issued in response to this Quote is subjudy ofully able to enter into contracts. If you are signly for whom you work), you represent to Axon	rein and Axon's Master Services and Purchasing Agreement ment of Work (SOW) for Axon Fleet and/or Axon Interview ect solely to the above referenced terms and conditions. By ining on behalf of an entity (including but not limited to the that you have legal authority to bind that entity. If you do not
Signature:	Date:	
Name (Print):	Title:	
PO# (Or write N/A):		
— Please si	gn and email to Russ Myers at rmyers@axon.c	om or fax to 480-999-6151
Thank you for being a valued Axon o	customer. For your convenience on your next o	order, please check out our online store buy.axon.com
The	trademarks referenced above are the property	of their respective owners.
	***Axon Internal Use Only	
		SFDC Contract#:
		Order Type: RMA #: Address Used:
Review 1	Review 2	SO#:
Comments:		

Q-256427-43999.630RM

Issued: 06/17/2020



Quote Expiration: 09/15/2020

Account Number: 463456

Payment Terms: Net 30 Delivery Method: Fedex - Ground

SHIP TO

Ray Helm Hays County Constable Pct. 3 200 Stillwater Rd Wimberley, TX 78676 US

BILL TO

Axon Enterprise, Inc.

Phone: (800) 978-2737

Scottsdale, Arizona 85255

17800 N 85th St.

United States

Hays County Constable Pct. 3 712 S. Stagecoach Trail Suite 1071. San Marcos, TX 78666 US

SALES REPRESENTATIVE

Russ Myers Phone: 480-463-2168 Email: rmyers@axon.com Fax: 480-999-6151

PRIMARY CONTACT Ray Helm

Phone: (512) 618-2719 Email: ray.helm@co.hays.tx.us

Item	Description	Term (Months)	Quantity	List Unit Price	Net Unit Price	Total (USD)
Axon Plans	& Packages					
85114	EVIDENCE.COM INCLUDED STORAGE (GB)-5 YEAR CONTRACT		200	0.00	0.00	0.00
20141	TASER 7 EVIDENCE.COM LICENSE		5	0.00	0.00	0.00
73420	AXON RECORDS LICENSE: 5 YEAR		5	0.00	0.00	0.00
80051	AXON AUTO TAGGING SERVICE ADD-ON: 5 YEAR		5	0.00	0.00	0.00
73655	AWARE PLUS A/V SERVICE LINE: 5 YEAR		5	0.00	0.00	0.00
85114	EVIDENCE.COM INCLUDED STORAGE (GB)-5 YEAR CONTRACT		80	0.00	0.00	0.00
20141	TASER 7 EVIDENCE.COM LICENSE		2	0.00	0.00	0.00
73420	AXON RECORDS LICENSE: 5 YEAR		2	0.00	0.00	0.00
80051	AXON AUTO TAGGING SERVICE ADD-ON: 5 YEAR		2	0.00	0.00	0.00
73655	AWARE PLUS A/V SERVICE LINE: 5 YEAR		5	0.00	0.00	0.00
20140	TASER 7 DUTY CARTRIDGE REPLENISHMENT PROGRAM		5	0.00	0.00	0.00
20140	TASER 7 DUTY CARTRIDGE REPLENISHMENT PROGRAM		2	0.00	0.00	0.00
85115	OFFICER SAFETY PLAN STANDARD CEW TRUE UP PAYMENT		5	280.00	280.00	1,400.00
Hardware						
20008	TASER 7 HANDLE, YLW, HIGH VISIBILITY (GREEN LASER), CLASS 3R		5	0.00	0.00	0.00

Item	Description	Term (Months)	Quantity	List Unit Price	Net Unit Price	Total (USD)
Hardware (C	Continued)					
20040	TASER 7 HANDLE WARRANTY, 4-YEAR		5	0.00	0.00	0.00
22175	TASER 7 LIVE CARTRIDGE, STANDOFF (3.5-DEGREE)		10	0.00	0.00	0.00
22176	TASER 7 LIVE CARTRIDGE, CLOSE QUARTERS (12-DEGREE)		10	0.00	0.00	0.00
20018	TASER 7 BATTERY PACK, TACTICAL		6	0.00	0.00	0.00
20041	TASER 7 BATTERY PACK WARRANTY, 4- YEAR		6	0.00	0.00	0.00
20160	TASER 7 HOLSTER - SAFARILAND, RH+CART CARRIER		5	0.00	0.00	0.00
22179	TASER 7 INERT CARTRIDGE, STANDOFF (3.5-DEGREE)		5	0.00	0.00	0.00
22181	TASER 7 INERT CARTRIDGE, CLOSE QUARTERS (12-DEGREE)		5	0.00	0.00	0.00
20008	TASER 7 HANDLE, YLW, HIGH VISIBILITY (GREEN LASER), CLASS 3R		2	0.00	0.00	0.00
20040	TASER 7 HANDLE WARRANTY, 4-YEAR		2	0.00	0.00	0.00
22175	TASER 7 LIVE CARTRIDGE, STANDOFF (3.5-DEGREE)		10	0.00	0.00	0.00
22176	TASER 7 LIVE CARTRIDGE, CLOSE QUARTERS (12-DEGREE)		10	0.00	0.00	0.00
73303	5 YEAR OFFICER SAFETY PLAN 7 AB3 CAMERA		2	0.00	0.00	0.00
20018	TASER 7 BATTERY PACK, TACTICAL		6	0.00	0.00	0.00
20041	TASER 7 BATTERY PACK WARRANTY, 4- YEAR		6	0.00	0.00	0.00
20160	TASER 7 HOLSTER - SAFARILAND, RH+CART CARRIER		5	0.00	0.00	0.00
22179	TASER 7 INERT CARTRIDGE, STANDOFF (3.5-DEGREE)		5	0.00	0.00	0.00
22181	TASER 7 INERT CARTRIDGE, CLOSE QUARTERS (12-DEGREE)		5	0.00	0.00	0.00
73202	AXON BODY 3 - NA10		2	699.00	699.00	1,398.00
75015	SIGNAL SIDEARM KIT		5	0.00	0.00	0.00
74200	TASER 7 6-BAY DOCK AND CORE		1	0.00	0.00	0.00
70033	WALL MOUNT BRACKET, ASSY, EVIDENCE.COM DOCK		1	0.00	0.00	0.00
20042	TASER 7 DOCK & CORE WARRANTY, 4- YEAR		1	0.00	0.00	0.00
22175	TASER 7 LIVE CARTRIDGE, STANDOFF (3.5-DEGREE)		10	0.00	0.00	0.00

ltem	Description	Term (Months)	Quantity	List Unit Price	Net Unit Price	Total (USD)
Hardware (Continued)					
22176	TASER 7 LIVE CARTRIDGE, CLOSE QUARTERS (12-DEGREE)		10	0.00	0.00	0.00
22177	TASER 7 HOOK-AND-LOOP TRAINING (HALT) CARTRIDGE, STANDOFF (3		10	0.00	0.00	0.00
22178	TASER 7 HOOK-AND-LOOP TRAINING (HALT) CARTRIDGE, CLOSE QUART		10	0.00	0.00	0.00
75015	SIGNAL SIDEARM KIT		2	0.00	0.00	0.00
74210	AXON BODY 3 - 8 BAY DOCK		1	1,495.00	1,495.00	1,495.00
70033	WALL MOUNT BRACKET, ASSY, EVIDENCE.COM DOCK		1	42.00	42.00	42.00
73304	5 YEAR OFFICER SAFETY PLAN 7 AB3 DOCK 8 BAY		1	0.00	0.00	0.00
74200	TASER 7 6-BAY DOCK AND CORE		1	0.00	0.00	0.00
70033	WALL MOUNT BRACKET, ASSY, EVIDENCE.COM DOCK		1	0.00	0.00	0.00
20042	TASER 7 DOCK & CORE WARRANTY, 4- YEAR		1	0.00	0.00	0.00
22175	TASER 7 LIVE CARTRIDGE, STANDOFF (3.5-DEGREE)		4	0.00	0.00	0.00
22176	TASER 7 LIVE CARTRIDGE, CLOSE QUARTERS (12-DEGREE)		4	0.00	0.00	0.00
22177	TASER 7 HOOK-AND-LOOP TRAINING (HALT) CARTRIDGE, STANDOFF (3		4	0.00	0.00	0.00
22178	TASER 7 HOOK-AND-LOOP TRAINING (HALT) CARTRIDGE, CLOSE QUART		4	0.00	0.00	0.00
74028	WING CLIP MOUNT, AXON RAPIDLOCK		7	0.00	0.00	0.00
11534	USB-C to USB-A CABLE FOR AB3 OR FLEX 2		2	0.00	0.00	0.00
71044	BATTERY, SIGNAL SIDEARM, CR2430 SINGLE PACK		10	0.00	0.00	0.00
71044	BATTERY, SIGNAL SIDEARM, CR2430 SINGLE PACK		4	0.00	0.00	0.00
Other					·	
73453	2019 - OFFICER SAFETY PLAN 7 PLUS		5	0.00	0.00	0.00
73453	2019 - OFFICER SAFETY PLAN 7 PLUS		2	0.00	0.00	0.00
73460	EVIDENCE.COM UNLIMITED PLUS DOCK TAP: 5 YEAR		5	0.00	0.00	0.00
73465	Performance Service: 5 Year		5	0.00	0.00	0.00
20147	VR EMPATHY DEVELOPMENT AUTISM SCHIZOPHRENIA ACCESS: 5 YEAR		1	0.00	0.00	0.00

Item	Description	Term (Months)	Quantity	List Unit Price	Net Unit Price	Total (USD)
Other (Cont	tinued)					
20135	OCULUS GO STANDALONE VIRTUAL REALITY HEADSET		1	0.00	0.00	0.00
20146	TASER 7 ONLINE TRAINING CONTENT ACCESS: 5 YEAR		5	0.00	0.00	0.00
73460	EVIDENCE.COM UNLIMITED PLUS DOCK TAP: 5 YEAR		2	0.00	0.00	0.00
73465	Performance Service: 5 Year		2	0.00	0.00	0.00
20147	VR EMPATHY DEVELOPMENT AUTISM SCHIZOPHRENIA ACCESS: 5 YEAR		1	0.00	0.00	0.00
20135	OCULUS GO STANDALONE VIRTUAL REALITY HEADSET		1	0.00	0.00	0.00
20146	TASER 7 ONLINE TRAINING CONTENT ACCESS: 5 YEAR		2	0.00	0.00	0.00
73455	2019 - OFFICER SAFETY PLAN 7 PLUS ANNUAL PAYMENT		5	2,388.00	888.37	4,441.85
73470	REDACTION ASSISTANT 11-30 SWORN AGENCY-WIDE LICENSE: 5 YEAR		1	0.00	0.00	0.00
73550	CITIZEN FOR COMMUNITIES 11-30 SW AGENCY-WIDE LICENSE: 5 YEAR		1	0.00	0.00	0.00
73455	2019 - OFFICER SAFETY PLAN 7 PLUS ANNUAL PAYMENT		2	2,388.00	2,388.00	4,776.00
73470	REDACTION ASSISTANT 11-30 SWORN AGENCY-WIDE LICENSE: 5 YEAR		1	0.00	0.00	0.00
73550	CITIZEN FOR COMMUNITIES 11-30 SW AGENCY-WIDE LICENSE: 5 YEAR		1	0.00	0.00	0.00
71019	NORTH AMER POWER CORD FOR AB3 8- BAY, AB2 1-BAY / 6-BAY DOCK		1	0.00	0.00	0.00
					Subtotal	13,552.85
					Estimated Shipping	0.00
					Estimated Tax	1,118.14
					Total	14,670.99

Year 1 - TAP Refresh

Item	Description	Term (Months)	Quantity	List Unit Price	Net Unit Price	Total (USD)
Hardware						
73303	5 YEAR OFFICER SAFETY PLAN 7 AB3 CAMERA		5	0.00	0.00	0.00
73202	AXON BODY 3 - NA10		5	699.00	0.00	0.00
74210	AXON BODY 3 - 8 BAY DOCK		1	1,495.00	0.00	0.00

Year 1 - TAP Refresh (Continued)

Item	Description	Term (Months)	Quantity	List Unit Price	Net Unit Price	Total (USD)
Hardware (0	Continued)					
70033	WALL MOUNT BRACKET, ASSY, EVIDENCE.COM DOCK		1	42.00	0.00	0.00
73304	5 YEAR OFFICER SAFETY PLAN 7 AB3 DOCK 8 BAY		1	0.00	0.00	0.00
74028	WING CLIP MOUNT, AXON RAPIDLOCK		10	0.00	0.00	0.00
11534	USB-C to USB-A CABLE FOR AB3 OR FLEX 2		5	0.00	0.00	0.00
Other						
71019	NORTH AMER POWER CORD FOR AB3 8-BAY, AB2 1-BAY / 6-BAY DOCK		1	0.00	0.00	0.00
					Subtotal	0.00
					Estimated Tax	0.00
					Total	0.00

Spares

Item	Description	Term (Months)	Quantity	List Unit Price	Net Unit Price	Total (USD)
Hardware						
73202	AXON BODY 3 - NA10		1	699.00	0.00	0.00
74028	WING CLIP MOUNT, AXON RAPIDLOCK		1	0.00	0.00	0.00
11534	USB-C to USB-A CABLE FOR AB3 OR FLEX 2		1	0.00	0.00	0.00
73303	5 YEAR OFFICER SAFETY PLAN 7 AB3 CAMERA		1	0.00	0.00	0.00
					Subtotal	0.00
					Estimated Tax	0.00
					Total	0.00

Item	Description	Term (Months)	Quantity	List Unit Price	Net Unit Price	Total (USD)
Hardware						
22175	TASER 7 LIVE CARTRIDGE, STANDOFF (3.5-DEGREE)		10	0.00	0.00	0.00
22176	TASER 7 LIVE CARTRIDGE, CLOSE QUARTERS (12-DEGREE)		10	0.00	0.00	0.00
22175	TASER 7 LIVE CARTRIDGE, STANDOFF (3.5-DEGREE)		4	0.00	0.00	0.00
22176	TASER 7 LIVE CARTRIDGE, CLOSE QUARTERS (12-DEGREE)		4	0.00	0.00	0.00

Item	Description	Term (Months)	Quantity	List Unit Price	Net Unit Price	Total (USD)
Other						
73455	2019 - OFFICER SAFETY PLAN 7 PLUS ANNUAL PAYMENT		5	2,388.00	2,388.00	11,940.00
73455	2019 - OFFICER SAFETY PLAN 7 PLUS ANNUAL PAYMENT		2	2,388.00	2,388.00	4,776.00
					Subtotal	16,716.00
					Estimated Tax	1,379.07
					Total	18,095.07

Item	Description	Term (Months)	Quantity	List Unit Price	Net Unit Price	Total (USD)
Hardware						
73311	8-BAY DOCK AXON BODY CAMERA REFRESH ONE		1	0.00	0.00	0.00
22175	TASER 7 LIVE CARTRIDGE, STANDOFF (3.5-DEGREE)		10	0.00	0.00	0.00
22176	TASER 7 LIVE CARTRIDGE, CLOSE QUARTERS (12-DEGREE)		10	0.00	0.00	0.00
22177	TASER 7 HOOK-AND-LOOP TRAINING (HALT) CARTRIDGE, STANDOFF (3		10	0.00	0.00	0.00
22178	TASER 7 HOOK-AND-LOOP TRAINING (HALT) CARTRIDGE, CLOSE QUART		10	0.00	0.00	0.00
73311	8-BAY DOCK AXON BODY CAMERA REFRESH ONE		1	0.00	0.00	0.00
22175	TASER 7 LIVE CARTRIDGE, STANDOFF (3.5-DEGREE)		4	0.00	0.00	0.00
22176	TASER 7 LIVE CARTRIDGE, CLOSE QUARTERS (12-DEGREE)		4	0.00	0.00	0.00
22177	TASER 7 HOOK-AND-LOOP TRAINING (HALT) CARTRIDGE, STANDOFF (3		4	0.00	0.00	0.00
22178	TASER 7 HOOK-AND-LOOP TRAINING (HALT) CARTRIDGE, CLOSE QUART		4	0.00	0.00	0.00
Other					'	
73309	AXON BODY CAMERA REFRESH ONE		5	0.00	0.00	0.00
73309	AXON BODY CAMERA REFRESH ONE		2	0.00	0.00	0.00
73455	2019 - OFFICER SAFETY PLAN 7 PLUS ANNUAL PAYMENT		5	2,388.00	2,388.00	11,940.00

Item	Description	Term (Months)	Quantity	List Unit Price	Net Unit Price	Total (USD)
Other (Cont	inued)					
73455	2019 - OFFICER SAFETY PLAN 7 PLUS ANNUAL PAYMENT		2	2,388.00	2,388.00	4,776.00
					Subtotal	16,716.00
					Estimated Tax	1,379.07
					Total	18,095.07

Year 4

Item	Description	Term (Months)	Quantity	List Unit Price	Net Unit Price	Total (USD)
Hardware						
22175	TASER 7 LIVE CARTRIDGE, STANDOFF (3.5-DEGREE)		10	0.00	0.00	0.00
22176	TASER 7 LIVE CARTRIDGE, CLOSE QUARTERS (12-DEGREE)		10	0.00	0.00	0.00
22175	TASER 7 LIVE CARTRIDGE, STANDOFF (3.5-DEGREE)		4	0.00	0.00	0.00
22176	TASER 7 LIVE CARTRIDGE, CLOSE QUARTERS (12-DEGREE)		4	0.00	0.00	0.00
Other					·	
73455	2019 - OFFICER SAFETY PLAN 7 PLUS ANNUAL PAYMENT		5	2,388.00	2,388.00	11,940.00
73455	2019 - OFFICER SAFETY PLAN 7 PLUS ANNUAL PAYMENT		2	2,388.00	2,388.00	4,776.00
					Subtotal	16,716.00
					Estimated Tax	1,379.07
					Total	18,095.07

Item	Description	Term (Months)	Quantity	List Unit Price	Net Unit Price	Total (USD)
Hardware						
73312	8-BAY DOCK AXON BODY CAMERA REFRESH TWO		1	0.00	0.00	0.00
22175	TASER 7 LIVE CARTRIDGE, STANDOFF (3.5-DEGREE)		10	0.00	0.00	0.00
22176	TASER 7 LIVE CARTRIDGE, CLOSE QUARTERS (12-DEGREE)		10	0.00	0.00	0.00
73312	8-BAY DOCK AXON BODY CAMERA REFRESH TWO		1	0.00	0.00	0.00
22175	TASER 7 LIVE CARTRIDGE, STANDOFF (3.5-DEGREE)		4	0.00	0.00	0.00

10410 (0	ontinaca)					
Item	Description	Term (Months)	Quantity	List Unit Price	Net Unit Price	Total (USD)
Hardware (Continued)					
22176	TASER 7 LIVE CARTRIDGE, CLOSE QUARTERS (12-DEGREE)		4	0.00	0.00	0.00
Other						
73310	AXON BODY CAMERA REFRESH TWO		5	0.00	0.00	0.00
73310	AXON BODY CAMERA REFRESH TWO		2	0.00	0.00	0.00
73455	2019 - OFFICER SAFETY PLAN 7 PLUS ANNUAL PAYMENT		5	2,388.00	2,388.00	11,940.00
73455	2019 - OFFICER SAFETY PLAN 7 PLUS ANNUAL PAYMENT		2	2,388.00	2,388.00	4,776.00
					Subtotal	16,716.00
					Estimated Tax	1,379.07
					Total	18,095.07
					Grand Total	87,051.27



Discounts (USD)

Quote Expiration: 09/15/2020

List Amount	93,646.00
Discounts	13,229.15
Total	80,416.85

^{*}Total excludes applicable taxes

Summary of Payments

Payment	Amount (USD)
Year 1	14,670.99
Year 1 - TAP Refresh	0.00
Spares	0.00
Year 2	18,095.07
Year 3	18,095.07
Year 4	18,095.07
Year 5	18,095.07
Grand Total	87,051.27

BuyBoard 568-18 used for pricing and purchasing justification.

Agency has existing contract #00008748 (originated via Q-82084) and is terminating that contract upon the new license start date (10/10/2020) of this quote.

The parties agree that Axon is granting a refund of \$990.00 (applied to Year 1 licenses) to refund paid, but undelivered services. This discount is based on a ship date range of 9/1/2020-9/15/2020, resulting in a 10/1/2020 license date. Any change in this date and resulting license start date will result in modification of this discount value which may result in additional fees due to or from Axon.

Axon BWC hardware contained in this quote is at zero cost as a TAP refresh of contract #00008748. The parties agree that all TAP obligations of contract #00008748 have been fulfilled

Purchase of TASER 7 are governed by the TASER 7 Agreement located at https://www.axon.com/legal/sales-terms-and-conditions and not the Master Services and Purchasing Agreement referenced below.

Tax is subject to change at order processing with valid exemption.

Axon's Sales Terms and Conditions

This Quote is limited to and conditional upon your acceptance of the provisions set forth herein and the Axon Master Services and Purchasing Agreement entered into between Axon and Hays County on May 12, 2020, as well as the attached Statement of Work (SOW) for Axon Fleet and/or Axon Interview Room purchase, if applicable. Any purchase order issued in response to this Quote is subject solely to the above referenced terms and conditions. By signing below, you represent that you are lawfully able to enter into contracts. If you are signing on behalf of an entity (including but not limited to the company, municipality, or government agency for whom you work), you represent to Axon that you have legal authority to bind that entity. If you do not have this authority, please do not sign this Quote.

Signature:	Date:	
Name (Print):	Title:	
PO# (Or write N/A):		

Please sign and email to Russ Myers at rmyers@axon.com or fax to 480-999-6151

Thank you for being a valued Axon customer. For your convenience on your next order, please check out our online store buy.axon.com

The trademarks referenced above are the property of their respective owners.

	***Axon Internal Use Only*	**
		SFDC Contract#: Order Type:
		RMA#: Address Used:
Review 1	Review 2	SO#:
Comments:		

Q-256442-43999.722RM

Issued: 06/17/2020



Quote Expiration: 06/30/2020

Account Number: 463456

Payment Terms: Net 30 Delivery Method: Fedex - Ground



Phone: (800) 978-2737

SHIP TO

Ray Helm Hays County Constable Pct. 3 200 Stillwater Rd Wimberley, TX 78676 US

BILL TO

Hays County Constable Pct. 3 712 S. Stagecoach Trail Suite 1071. San Marcos, TX 78666 US

SALES REPRESENTATIVE

Russ Myers Phone: 480-463-2168 Email: rmyers@axon.com Fax: 480-999-6151

PRIMARY CONTACT

Ray Helm

Phone: (512) 618-2719 Email: ray.helm@co.hays.tx.us

Item	Description	Term (Months)	Quantity	List Uni Price	Net Unit Price	Total (USD)
Axon Plans	& Packages					
80156	FLEET 2 UNLIMITED PACKAGE: YEAR 1 PAYMENT		8	1,548.0	0 1,147.36	9,178.88
85739	FLEET EVIDENCE.COM STORAGE, UNLIMITED		8	0.00	0.00	0.00
Hardware					·	
71088	AXON FLEET 2 KIT		8	0.00	0.00	0.00
80192	5 YEAR TAP, FLEET 2 KIT		8	0.00	0.00	0.00
74110	CABLE, CAT6 ETHERNET 25 FT, FLEET		8	0.00	0.00	0.00
Other						
No Router	No Router (Declined)		8	0.00	0.00	0.00
Customer Provided Server	This is a placeholder item for the WOS bundles which allows reps to indicate that a customer is providing their own server hardware.		1	0.00	0.00	0.00
WiFi Offload						
71039	WI-FI OFFLOAD, SOFTWARE LICENSE		1	600.00	600.00	600.00
74067	WI-FI OFFLOAD SOFTWARE MAINT, YEAR 1 PAYMENT		1	0.00	0.00	0.00
					Subtotal	9,778.88
					Estimated Shipping	0.00
					Estimated Tax	796.85
					Total	10,575.73

Year 2

Item	Description	Term (Months)	Quantity	List Unit Price	Net Unit Price	Total (USD)
Axon Plans	& Packages					
80157	FLEET 2 UNLIMITED PACKAGE: YEAR 2 PAYMENT		8	1,548.00	1,548.00	12,384.00
85739	FLEET EVIDENCE.COM STORAGE, UNLIMITED		8	0.00	0.00	0.00
WiFi Offloa	d				·	
74068	WI-FI OFFLOAD SOFTWARE MAINT, YEAR 2 PAYMENT		1	600.00	600.00	600.00
					Subtotal	12,984.00
					Estimated Tax	1,071.18
					Total	14,055.18

Year 3

Item	Description	Term (Months)	Quantity	List Unit Price	Net Unit Price	Total (USD)
Axon Plans	s & Packages					
80158	FLEET 2 UNLIMITED PACKAGE: YEAR 3 PAYMENT		8	1,548.00	1,548.00	12,384.00
85739	FLEET EVIDENCE.COM STORAGE, UNLIMITED		8	0.00	0.00	0.00
WiFi Offloa	d				·	
74069	WI-FI OFFLOAD SOFTWARE MAINT, YEAR 3 PAYMENT		1	600.00	600.00	600.00
					Subtotal	12,984.00
					Estimated Tax	1,071.18
					Total	14,055.18

	Item	Description	Term (Months)	Quantity	List Unit Price	Net Unit Price	Total (USD)
ı	Axon Plans	& Packages					
	80159	FLEET 2 UNLIMITED PACKAGE: YEAR 4 PAYMENT		8	1,548.00	1,548.00	12,384.00
	85739	FLEET EVIDENCE.COM STORAGE, UNLIMITED		8	0.00	0.00	0.00

Item	Description	Term (Months)	Quantity	List Unit Price	Net Unit Price	Total (USD)
WiFi Offloa	d					
74070	WI-FI OFFLOAD SOFTWARE MAINT, YEAR 4 PAYMENT		1	600.00	600.00	600.00
					Subtotal	12,984.00
					Estimated Tax	1,071.18
					Total	14,055.18

Year 5						
Item	Description	Term (Months)	Quantity	List Unit Price	Net Unit Price	Total (USD)
Axon Plans	s & Packages					
80160	FLEET 2 UNLIMITED PACKAGE: YEAR 5 PAYMENT		8	1,548.00	1,548.00	12,384.00
85739	FLEET EVIDENCE.COM STORAGE, UNLIMITED		8	0.00	0.00	0.00
WiFi Offloa	ıd					
74071	WI-FI OFFLOAD SOFTWARE MAINT, YEAR 5 PAYMENT		1	600.00	600.00	600.00
					Subtotal	12,984.00
					Estimated Tax	1,071.18
					Total	14,055.18
					Grand Total	66,796.45



Discounts (USD)

Quote Expiration: 06/30/2020

List Amount	64,920.00
Discounts	3,205.12
Total	61,714.88

^{*}Total excludes applicable taxes

Summary of Payments

Payment	Amount (USD)
Year 1	10,575.73
Year 2	14,055.18
Year 3	14,055.18
Year 4	14,055.18
Year 5	14,055.18
Grand Total	66,796.45

Notes						
BuyBoard 568-18 used for pricing and purchasing j	ustification.					
Tax is subject to change at order processing with v	alid exemption.					
	Axon's Sales Terms and Co	nditions				
Agreement entered into between Axon and I- Axon Interview Room purchase, if applicable conditions. By signing below, you represent t	lays County on May 12, 2020, as well as the a . Any purchase order issued in response to thichat you are lawfully able to enter into contracts rnment agency for whom you work), you represent	rein and the Axon Master Services and Purchasing ttached Statement of Work (SOW) for Axon Fleet and/or s Quote is subject solely to the above referenced terms and s. If you are signing on behalf of an entity (including but not sent to Axon that you have legal authority to bind that entity.				
Signature:	Date:					
Name (Print):	Title:					
PO# (Or write N/A):						
Please siç	gn and email to Russ Myers at rmyers@axon.c	om or fax to 480-999-6151				
Thank you for being a valued Axon o	customer. For your convenience on your next c	order, please check out our online store buy.axon.com				
The t	rademarks referenced above are the property	of their respective owners.				
	***Axon Internal Use Only*	**				
		SFDC Contract#:				
		Order Type: RMA#:				
Review 1	Review 2	Address Used: SO#:				
Comments:						

Q-256515-44008.814RM

Issued: 06/26/2020



Quote Expiration: 09/15/2020

Account Number: 467633

Payment Terms: Net 30 Delivery Method: Fedex - Ground



SHIP TO

Ron Hood Hays County Constable Pct. 4 195 Roger Hanks Pkwy Dripping Springs, TX 78620 US

BILL TO

Hays County Constable Pct. 4 195 Roger Hanks Pkwy Dripping Springs, TX 78620 US

SALES REPRESENTATIVE

Russ Myers Phone: 480-463-2168 Email: rmyers@axon.com Fax: 480-999-6151

PRIMARY CONTACT

Ron Hood Phone: (512) 858-7605 Email: ron.hood@co.hays.tx.us

Item	Description	Term (Months)	Quantity	List Unit Price	Net Unit Price	Total (USD)
Axon Plans	& Packages					
85114	EVIDENCE.COM INCLUDED STORAGE (GB)-5 YEAR CONTRACT		200	0.00	0.00	0.00
20141	TASER 7 EVIDENCE.COM LICENSE		5	0.00	0.00	0.00
73420	AXON RECORDS LICENSE: 5 YEAR		5	0.00	0.00	0.00
80051	AXON AUTO TAGGING SERVICE ADD-ON: 5 YEAR		5	0.00	0.00	0.00
73655	AWARE PLUS A/V SERVICE LINE: 5 YEAR		5	0.00	0.00	0.00
20140	TASER 7 DUTY CARTRIDGE REPLENISHMENT PROGRAM		5	0.00	0.00	0.00
85114	EVIDENCE.COM INCLUDED STORAGE (GB)-5 YEAR CONTRACT		40	0.00	0.00	0.00
20141	TASER 7 EVIDENCE.COM LICENSE		1	0.00	0.00	0.00
73420	AXON RECORDS LICENSE: 5 YEAR		1	0.00	0.00	0.00
80051	AXON AUTO TAGGING SERVICE ADD-ON: 5 YEAR		1	0.00	0.00	0.00
73655	AWARE PLUS A/V SERVICE LINE: 5 YEAR		1	0.00	0.00	0.00
20140	TASER 7 DUTY CARTRIDGE REPLENISHMENT PROGRAM		1	0.00	0.00	0.00
85115	OFFICER SAFETY PLAN STANDARD CEW TRUE UP PAYMENT		5	260.00	0.00	0.00
Hardware						
20008	TASER 7 HANDLE, YLW, HIGH VISIBILITY (GREEN LASER), CLASS 3R		5	0.00	0.00	0.00

Item	Description	Term (Months)	Quantity	List Unit Price	Net Unit Price	Total (USD)
Hardware (Continued)					
20040	TASER 7 HANDLE WARRANTY, 4-YEAR		5	0.00	0.00	0.00
22175	TASER 7 LIVE CARTRIDGE, STANDOFF (3.5- DEGREE)		10	0.00	0.00	0.00
22176	TASER 7 LIVE CARTRIDGE, CLOSE QUARTERS (12-DEGREE)		10	0.00	0.00	0.00
20018	TASER 7 BATTERY PACK, TACTICAL		6	0.00	0.00	0.00
20041	TASER 7 BATTERY PACK WARRANTY, 4- YEAR		6	0.00	0.00	0.00
20160	TASER 7 HOLSTER - SAFARILAND, RH+CART CARRIER		5	0.00	0.00	0.00
22179	TASER 7 INERT CARTRIDGE, STANDOFF (3.5-DEGREE)		5	0.00	0.00	0.00
22181	TASER 7 INERT CARTRIDGE, CLOSE QUARTERS (12-DEGREE)		5	0.00	0.00	0.00
75015	SIGNAL SIDEARM KIT		5	0.00	0.00	0.00
74200	TASER 7 6-BAY DOCK AND CORE		1	0.00	0.00	0.00
70033	WALL MOUNT BRACKET, ASSY, EVIDENCE.COM DOCK		1	0.00	0.00	0.00
20042	TASER 7 DOCK & CORE WARRANTY, 4- YEAR		1	0.00	0.00	0.00
22175	TASER 7 LIVE CARTRIDGE, STANDOFF (3.5-DEGREE)		10	0.00	0.00	0.00
22176	TASER 7 LIVE CARTRIDGE, CLOSE QUARTERS (12-DEGREE)		10	0.00	0.00	0.00
22177	TASER 7 HOOK-AND-LOOP TRAINING (HALT) CARTRIDGE, STANDOFF (3		10	0.00	0.00	0.00
22178	TASER 7 HOOK-AND-LOOP TRAINING (HALT) CARTRIDGE, CLOSE QUART		10	0.00	0.00	0.00
71044	BATTERY, SIGNAL SIDEARM, CR2430 SINGLE PACK		10	0.00	0.00	0.00
20008	TASER 7 HANDLE, YLW, HIGH VISIBILITY (GREEN LASER), CLASS 3R		1	0.00	0.00	0.00
20040	TASER 7 HANDLE WARRANTY, 4-YEAR		1	0.00	0.00	0.00
22175	TASER 7 LIVE CARTRIDGE, STANDOFF (3.5-DEGREE)		4	0.00	0.00	0.00
22176	TASER 7 LIVE CARTRIDGE, CLOSE QUARTERS (12-DEGREE)		4	0.00	0.00	0.00
73303	5 YEAR OFFICER SAFETY PLAN 7 AB3 CAMERA		1	0.00	0.00	0.00
20018	TASER 7 BATTERY PACK, TACTICAL		2	0.00	0.00	0.00

Item	Description	Term (Months)	Quantity	List Unit Price	Net Unit Price	Total (USD)
Hardware (Continued)					
20041	TASER 7 BATTERY PACK WARRANTY, 4- YEAR		1	0.00	0.00	0.00
20160	TASER 7 HOLSTER - SAFARILAND, RH+CART CARRIER		1	0.00	0.00	0.00
22179	TASER 7 INERT CARTRIDGE, STANDOFF (3.5-DEGREE)		1	0.00	0.00	0.00
22181	TASER 7 INERT CARTRIDGE, CLOSE QUARTERS (12-DEGREE)		1	0.00	0.00	0.00
73202	AXON BODY 3 - NA10		1	699.00	699.00	699.00
75015	SIGNAL SIDEARM KIT		1	0.00	0.00	0.00
22175	TASER 7 LIVE CARTRIDGE, STANDOFF (3.5-DEGREE)		2	0.00	0.00	0.00
22176	TASER 7 LIVE CARTRIDGE, CLOSE QUARTERS (12-DEGREE)		2	0.00	0.00	0.00
22177	TASER 7 HOOK-AND-LOOP TRAINING (HALT) CARTRIDGE, STANDOFF (3		2	0.00	0.00	0.00
22178	TASER 7 HOOK-AND-LOOP TRAINING (HALT) CARTRIDGE, CLOSE QUART		2	0.00	0.00	0.00
74028	WING CLIP MOUNT, AXON RAPIDLOCK		1	0.00	0.00	0.00
11534	USB-C to USB-A CABLE FOR AB3 OR FLEX 2		1	0.00	0.00	0.00
71044	BATTERY, SIGNAL SIDEARM, CR2430 SINGLE PACK		2	0.00	0.00	0.00
Other					<u>'</u>	
73453	2019 - OFFICER SAFETY PLAN 7 PLUS		5	0.00	0.00	0.00
73460	EVIDENCE.COM UNLIMITED PLUS DOCK TAP: 5 YEAR		5	0.00	0.00	0.00
73465	Performance Service: 5 Year		5	0.00	0.00	0.00
20147	VR EMPATHY DEVELOPMENT AUTISM SCHIZOPHRENIA ACCESS: 5 YEAR		5	0.00	0.00	0.00
20135	OCULUS GO STANDALONE VIRTUAL REALITY HEADSET		1	0.00	0.00	0.00
20146	TASER 7 ONLINE TRAINING CONTENT ACCESS: 5 YEAR		5	0.00	0.00	0.00
73455	2019 - OFFICER SAFETY PLAN 7 PLUS ANNUAL PAYMENT		5	2,388.00	1,521.71	7,608.55
73440	REDACTION ASSISTANT 1-10 SWORN AGENCY-WIDE LICENSE: 5 YEAR		1	0.00	0.00	0.00
73430	CITIZEN FOR COMMUNITIES 1-10 SW AGENCY-WIDE LICENSE: 5 YEAR		1	0.00	0.00	0.00
73453	2019 - OFFICER SAFETY PLAN 7 PLUS		1	0.00	0.00	0.00

	onunaca)					
Item	Description	Term (Months)	Quantity	List Unit Price	Net Unit Price	Total (USD)
Other (Conti	inued)					
73460	EVIDENCE.COM UNLIMITED PLUS DOCK TAP: 5 YEAR		1	0.00	0.00	0.00
73465	Performance Service: 5 Year		1	0.00	0.00	0.00
20147	VR EMPATHY DEVELOPMENT AUTISM SCHIZOPHRENIA ACCESS: 5 YEAR		1	0.00	0.00	0.00
20146	TASER 7 ONLINE TRAINING CONTENT ACCESS: 5 YEAR		1	0.00	0.00	0.00
73455	2019 - OFFICER SAFETY PLAN 7 PLUS ANNUAL PAYMENT		1	2,388.00	2,388.00	2,388.00
73440	REDACTION ASSISTANT 1-10 SWORN AGENCY-WIDE LICENSE: 5 YEAR		1	0.00	0.00	0.00
73430	CITIZEN FOR COMMUNITIES 1-10 SW AGENCY-WIDE LICENSE: 5 YEAR		1	0.00	0.00	0.00
					Subtotal	10,695.55
					Estimated Shipping	0.00
					Estimated Tax	0.00
					Total	10,695.55

Year 1 - TAP Refresh

Item	Description	Term (Months)	Quantity	List Unit Price	Net Unit Price	Total (USD)
Hardware						
73303	5 YEAR OFFICER SAFETY PLAN 7 AB3 CAMERA		5	0.00	0.00	0.00
73202	AXON BODY 3 - NA10		5	699.00	0.00	0.00
74210	AXON BODY 3 - 8 BAY DOCK		1	1,495.00	0.00	0.00
70033	WALL MOUNT BRACKET, ASSY, EVIDENCE.COM DOCK		1	42.00	0.00	0.00
73304	5 YEAR OFFICER SAFETY PLAN 7 AB3 DOCK 8 BAY		1	0.00	0.00	0.00
74028	WING CLIP MOUNT, AXON RAPIDLOCK		10	0.00	0.00	0.00
11534	USB-C to USB-A CABLE FOR AB3 OR FLEX 2		5	0.00	0.00	0.00
Other					·	
71019	NORTH AMER POWER CORD FOR AB3 8-BAY, AB2 1-BAY / 6-BAY DOCK		1	0.00	0.00	0.00
					Subtotal	0.00
					Estimated Tax	0.00
					Total	0.00

Spares

Item	Description	Term (Months)	Quantity	List Unit Price	Net Unit Price	Total (USD)
Hardware						
73202	AXON BODY 3 - NA10		1	699.00	0.00	0.00
73303	5 YEAR OFFICER SAFETY PLAN 7 AB3 CAMERA		1	0.00	0.00	0.00
74028	WING CLIP MOUNT, AXON RAPIDLOCK		1	0.00	0.00	0.00
11534	USB-C to USB-A CABLE FOR AB3 OR FLEX 2		1	0.00	0.00	0.00
					Subtotal	0.00
					Estimated Tax	0.00
					Total	0.00

Item	Description	Term (Months)	Quantity	List Unit Price	Net Unit Price	Total (USD)
Hardware						
22175	TASER 7 LIVE CARTRIDGE, STANDOFF (3.5-DEGREE)		10	0.00	0.00	0.00
22176	TASER 7 LIVE CARTRIDGE, CLOSE QUARTERS (12-DEGREE)		10	0.00	0.00	0.00
22175	TASER 7 LIVE CARTRIDGE, STANDOFF (3.5-DEGREE)		2	0.00	0.00	0.00
22176	TASER 7 LIVE CARTRIDGE, CLOSE QUARTERS (12-DEGREE)		2	0.00	0.00	0.00
Other					·	
73455	2019 - OFFICER SAFETY PLAN 7 PLUS ANNUAL PAYMENT		5	2,388.00	2,388.00	11,940.00
73455	2019 - OFFICER SAFETY PLAN 7 PLUS ANNUAL PAYMENT		1	2,388.00	2,388.00	2,388.00
					Subtotal	14,328.00
					Estimated Tax	0.00
					Total	14,328.00

Year 3

Item	Description	Term (Months)	Quantity	List Unit Price	Net Unit Price	Total (USD)
Hardware						
73311	8-BAY DOCK AXON BODY CAMERA REFRESH ONE		1	0.00	0.00	0.00
22175	TASER 7 LIVE CARTRIDGE, STANDOFF (3.5-DEGREE)		10	0.00	0.00	0.00
22176	TASER 7 LIVE CARTRIDGE, CLOSE QUARTERS (12-DEGREE)		10	0.00	0.00	0.00
22177	TASER 7 HOOK-AND-LOOP TRAINING (HALT) CARTRIDGE, STANDOFF (3		10	0.00	0.00	0.00
22178	TASER 7 HOOK-AND-LOOP TRAINING (HALT) CARTRIDGE, CLOSE QUART		10	0.00	0.00	0.00
22175	TASER 7 LIVE CARTRIDGE, STANDOFF (3.5-DEGREE)		2	0.00	0.00	0.00
22176	TASER 7 LIVE CARTRIDGE, CLOSE QUARTERS (12-DEGREE)		2	0.00	0.00	0.00
22177	TASER 7 HOOK-AND-LOOP TRAINING (HALT) CARTRIDGE, STANDOFF (3		2	0.00	0.00	0.00
22178	TASER 7 HOOK-AND-LOOP TRAINING (HALT) CARTRIDGE, CLOSE QUART		2	0.00	0.00	0.00
Other						
73309	AXON BODY CAMERA REFRESH ONE		5	0.00	0.00	0.00
73455	2019 - OFFICER SAFETY PLAN 7 PLUS ANNUAL PAYMENT		5	2,388.00	2,388.00	11,940.00
73309	AXON BODY CAMERA REFRESH ONE		1	0.00	0.00	0.00
73455	2019 - OFFICER SAFETY PLAN 7 PLUS ANNUAL PAYMENT		1	2,388.00	2,388.00	2,388.00
					Subtotal	14,328.00
					Estimated Tax	0.00
					Total	14,328.00

Item	Description	Term (Months)	Quantity	List Unit Price	Net Unit Price	Total (USD)
Hardware						
22175	TASER 7 LIVE CARTRIDGE, STANDOFF (3.5- DEGREE)		10	0.00	0.00	0.00

•	•					
Item	Description	Term (Months)	Quantity	List Unit Price	Net Unit Price	Total (USD)
Hardware (Continued)					
22176	TASER 7 LIVE CARTRIDGE, CLOSE QUARTERS (12-DEGREE)		10	0.00	0.00	0.00
22175	TASER 7 LIVE CARTRIDGE, STANDOFF (3.5-DEGREE)		2	0.00	0.00	0.00
22176	TASER 7 LIVE CARTRIDGE, CLOSE QUARTERS (12-DEGREE)		2	0.00	0.00	0.00
Other					·	
73455	2019 - OFFICER SAFETY PLAN 7 PLUS ANNUAL PAYMENT		5	2,388.00	2,388.00	11,940.00
73455	2019 - OFFICER SAFETY PLAN 7 PLUS ANNUAL PAYMENT		1	2,388.00	2,388.00	2,388.00
					Subtotal	14,328.00
					Estimated Tax	0.00
					Total	14,328.00

Item	Description	Term (Months)	Quantity	List Unit Price	Net Unit Price	Total (USD)
Hardware						
73312	8-BAY DOCK AXON BODY CAMERA REFRESH TWO		1	0.00	0.00	0.00
22175	TASER 7 LIVE CARTRIDGE, STANDOFF (3.5-DEGREE)		10	0.00	0.00	0.00
22176	TASER 7 LIVE CARTRIDGE, CLOSE QUARTERS (12-DEGREE)		10	0.00	0.00	0.00
22175	TASER 7 LIVE CARTRIDGE, STANDOFF (3.5-DEGREE)		2	0.00	0.00	0.00
22176	TASER 7 LIVE CARTRIDGE, CLOSE QUARTERS (12-DEGREE)		2	0.00	0.00	0.00
Other						
73310	AXON BODY CAMERA REFRESH TWO		5	0.00	0.00	0.00
73455	2019 - OFFICER SAFETY PLAN 7 PLUS ANNUAL PAYMENT		5	2,388.00	2,388.00	11,940.00
73310	AXON BODY CAMERA REFRESH TWO		1	0.00	0.00	0.00

Item	Description	Term	Quantity	List Unit	Net Unit Price	Total (USD)
		(Months)		Price		, ,
Other (Conf	inued)					
73455 2019 - OFFICER SAFETY PLAN 7 PLUS ANNUAL PAYMENT		1	2,388.00	2,388.00	2,388.00	
					Subtotal	14,328.00
					Estimated Tax	0.00
					Total	14,328.00
					Grand Total	68,007.55



Discounts (USD)

Quote Expiration: 09/15/2020

List Amount	79,370.00
Discounts	11,362.45
Total	68,007.55

^{*}Total excludes applicable taxes

Summary of Payments

Payment	Amount (USD)
Year 1	10,695.55
Year 1 - TAP Refresh	0.00
Spares	0.00
Year 2	14,328.00
Year 3	14,328.00
Year 4	14,328.00
Year 5	14,328.00
Grand Total	68,007.55

BuyBoard 568-18 used for pricing and purchasing justification.

Agency has existing contract #00008745 (originated via Q-68455) and is terminating that contract upon the new license start date (10/1/2020) of this quote.

The parties agree that Axon is granting a refund of \$495.00 (applied to Year 1 licenses) to refund paid, but undelivered services. This discount is based on a ship date range of 9/1/2020-9/15/2020, resulting in a 10/1/2020 license date. Any change in this date and resulting license start date will result in modification of this discount value which may result in additional fees due to or from Axon.

Axon BWC hardware contained in this quote is at zero cost as a TAP refresh of contract #00008745. The parties agree that all TAP obligations of contract #00008745 have been fulfilled

Purchase of TASER 7 are governed by the TASER 7 Agreement located at https://www.axon.com/legal/sales-terms-and-conditions and not the Master Services and Purchasing Agreement referenced below.

Tax is subject to change at order processing with valid exemption.

Axon's Sales Terms and Conditions

This Quote is limited to and conditional upon your acceptance of the provisions set forth herein and the Axon Master Services and Purchasing Agreement entered into between Axon and Hays County on May 12, 2020, as well as the attached Statement of Work (SOW) for Axon Fleet and/or Axon Interview Room purchase, if applicable. Any purchase order issued in response to this Quote is subject solely to the above referenced terms and conditions. By signing below, you represent that you are lawfully able to enter into contracts. If you are signing on behalf of an entity (including but not limited to the company, municipality, or government agency for whom you work), you represent to Axon that you have legal authority to bind that entity. If you do not have this authority, please do not sign this Quote.

Signature:	Date:	
Name (Print):	Title:	
PO# (Or write N/A):		

Please sign and email to Russ Myers at rmyers@axon.com or fax to 480-999-6151

Thank you for being a valued Axon customer. For your convenience on your next order, please check out our online store buy.axon.com

The trademarks referenced above are the property of their respective owners.

Axon Internal Use Only						
		SFDC Contract#:				
		Order Type: RMA #: Address Used:				
Review 1	Review 2	SO #:				
Comments:						



Hays County Constable Pct. 4

Dripping Springs, TX 78620

195 Roger Hanks Pkwy

Axon Enterprise, Inc. 17800 N 85th St. Scottsdale, Arizona 85255 United States

Phone: (800) 978-2737

BILL TO

Hays County Constable Pct. 4 195 Roger Hanks Pkwy Dripping Springs, TX 78620 US

Q-256536-43985.769RM

Issued: 06/03/2020

Quote Expiration: 09/15/2020

Account Number: 467633

Payment Terms: Net 30 Delivery Method: Fedex - Ground

SALES REPRESENTATIVE

Russ Myers Phone: 480-463-2168 Email: rmyers@axon.com Fax: 480-999-6151

PRIMARY CONTACT

Ron Hood Phone: (512) 858-7605 Email: ron.hood@co.hays.tx.us

Year 1

US

SHIP TO

Ron Hood

Item	Description	Term (Months)	Quantity	List Ur Price	Net Unit Price	Total (USD)
Axon Plans	& Packages					
80156	FLEET 2 UNLIMITED PACKAGE: YEAR 1 PAYMENT		7	1,548.0	00 1,139.57	7,976.99
85739	FLEET EVIDENCE.COM STORAGE, UNLIMITED		7	0.00	0.00	0.00
Hardware						
71088	AXON FLEET 2 KIT		7	0.00	0.00	0.00
80192	5 YEAR TAP, FLEET 2 KIT		7	0.00	0.00	0.00
74110	CABLE, CAT6 ETHERNET 25 FT, FLEET		7	0.00	0.00	0.00
Other						
No Router	No Router (Declined)		7	0.00	0.00	0.00
WiFi Offload	i					
71039	WI-FI OFFLOAD, SOFTWARE LICENSE		1	600.0	0 600.00	600.00
74067	WI-FI OFFLOAD SOFTWARE MAINT, YEAR 1 PAYMENT		1	0.00	0.00	0.00
					Subtotal	8,576.99
					Estimated Shipping	0.00
					Estimated Tax	0.00
					Total	8,576.99

Year 2

Item	Description	Term (Months)	Quantity	List Unit Price	Net Unit Price	Total (USD)
Axon Plans	& Packages					
80157	FLEET 2 UNLIMITED PACKAGE: YEAR 2 PAYMENT		7	1,548.00	1,548.00	10,836.00
85739	FLEET EVIDENCE.COM STORAGE, UNLIMITED		7	0.00	0.00	0.00
WiFi Offloa	d				'	
74068	WI-FI OFFLOAD SOFTWARE MAINT, YEAR 2 PAYMENT		1	600.00	600.00	600.00
					Subtotal	11,436.00
					Estimated Tax	0.00
					Total	11,436.00

Year 3

Item	Description	Term (Months)	Quantity	List Unit Price	Net Unit Price	Total (USD)
Axon Plans	s & Packages					
80158	FLEET 2 UNLIMITED PACKAGE: YEAR 3 PAYMENT		7	1,548.00	1,548.00	10,836.00
85739	FLEET EVIDENCE.COM STORAGE, UNLIMITED		7	0.00	0.00	0.00
WiFi Offloa	d				·	
74069	WI-FI OFFLOAD SOFTWARE MAINT, YEAR 3 PAYMENT		1	600.00	600.00	600.00
					Subtotal	11,436.00
					Estimated Tax	0.00
					Total	11,436.00

Item	Description	Term (Months)	Quantity	List Unit Price	Net Unit Price	Total (USD)
Axon Plans	s & Packages					
80159	FLEET 2 UNLIMITED PACKAGE: YEAR 4 PAYMENT		7	1,548.00	1,548.00	10,836.00
85739	FLEET EVIDENCE.COM STORAGE, UNLIMITED		7	0.00	0.00	0.00

Item	Description	Term (Months)	Quantity	List Unit Price	Net Unit Price	Total (USD)
WiFi Offloa	d					
74070	WI-FI OFFLOAD SOFTWARE MAINT, YEAR 4 PAYMENT		1	600.00	600.00	600.00
					Subtotal	11,436.00
					Estimated Tax	0.00
					Total	11,436.00

Year 5						
Item	Description	Term (Months)	Quantity	List Unit Price	Net Unit Price	Total (USD)
Axon Plans	s & Packages					
80160	FLEET 2 UNLIMITED PACKAGE: YEAR 5 PAYMENT		7	1,548.00	1,548.00	10,836.00
85739	FLEET EVIDENCE.COM STORAGE, UNLIMITED		7	0.00	0.00	0.00
WiFi Offloa	d				·	
74071	WI-FI OFFLOAD SOFTWARE MAINT, YEAR 5 PAYMENT		1	600.00	600.00	600.00
					Subtotal	11,436.00
					Estimated Tax	0.00
					Total	11,436.00
					Grand Total	54,320.99



Discounts (USD)

Quote Expiration: 09/15/2020

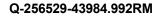
List Amount Discounts	57,180.00 2,859.01
Total	54,320.99

^{*}Total excludes applicable taxes

Summary of Payments

Payment	Amount (USD)
Year 1	8,576.99
Year 2	11,436.00
Year 3	11,436.00
Year 4	11,436.00
Year 5	11,436.00
Grand Total	54,320.99

	Notes	
BuyBoard 568-18 used for pricing and purchasing j	ustification.	
Tax is subject to change at order processing with va		
	Axon's Sales Terms and Co	onditions
(posted at www.axon.com/legal/sales-terms- Room purchase, if applicable. Any purchase signing below, you represent that you are law	and-conditions), as well as the attached Stater order issued in response to this Quote is subjected of ully able to enter into contracts. If you are signary by for whom you work), you represent to Axon to	rein and Axon's Master Services and Purchasing Agreement ment of Work (SOW) for Axon Fleet and/or Axon Interview ect solely to the above referenced terms and conditions. By ning on behalf of an entity (including but not limited to the that you have legal authority to bind that entity. If you do not
Signature:	Date:	
Name (Print):	Title:	
PO# (Or write N/A):		
Please siç	gn and email to Russ Myers at rmyers@axon.c	om or fax to 480-999-6151
Thank you for being a valued Axon o	customer. For your convenience on your next c	order, please check out our online store buy.axon.com
The t	trademarks referenced above are the property	of their respective owners.
	***Axon Internal Use Only*	
		SFDC Contract#: Order Type: RMA #: Address Used:
Review 1	Review 2	SO#:
Comments:		



Issued: 06/02/2020



Account Number: 459447 Payment Terms: Net 30

Delivery Method: Fedex - Ground



SALES REPRESENTATIVE

Russ Myers Phone: 480-463-2168 Email: rmyers@axon.com Fax: 480-999-6151

PRIMARY CONTACT

John Ellen Phone: 512-295-3030

Email: john.ellen@co.hays.tx.us

Axon Enterprise, Inc. 17800 N 85th St. Scottsdale, Arizona 85255 United States Phone: (800) 978-2737

SHIP TO John Ellen Hays County Constable Pct. 5 500 Jack C Hays Trail Buda, TX 78610

BILL TO

Hays County Constable Pct. 5 500 Jack C Hays Trail Buda, TX 78610 US

Year 1

US

Item	Description	Term (Months)	Quantity	List Unit Price	Net Unit Price	Total (USD)
Axon Plans	& Packages					
85114	EVIDENCE.COM INCLUDED STORAGE (GB)-5 YEAR CONTRACT		160	0.00	0.00	0.00
20141	TASER 7 EVIDENCE.COM LICENSE		4	0.00	0.00	0.00
73420	AXON RECORDS LICENSE: 5 YEAR		4	0.00	0.00	0.00
80051	AXON AUTO TAGGING SERVICE ADD-ON: 5 YEAR		4	0.00	0.00	0.00
73655	AWARE PLUS A/V SERVICE LINE: 5 YEAR		4	0.00	0.00	0.00
20140	TASER 7 DUTY CARTRIDGE REPLENISHMENT PROGRAM		4	0.00	0.00	0.00
Hardware					·	
20008	TASER 7 HANDLE, YLW, HIGH VISIBILITY (GREEN LASER), CLASS 3R		4	0.00	0.00	0.00
20040	TASER 7 HANDLE WARRANTY, 4-YEAR		4	0.00	0.00	0.00
20012	TASER 7 LIVE CARTRIDGE, STANDOFF (3.5-DEGREE)		8	0.00	0.00	0.00
20013	TASER 7 LIVE CARTRIDGE, CLOSE QUARTERS (12-DEGREE)		8	0.00	0.00	0.00
73303	5 YEAR OFFICER SAFETY PLAN 7 AB3 CAMERA		4	0.00	0.00	0.00
20018	TASER 7 BATTERY PACK, TACTICAL		4	0.00	0.00	0.00
20041	TASER 7 BATTERY PACK WARRANTY, 4- YEAR		4	0.00	0.00	0.00

Item	Description	Term (Months)	Quantity	List Unit Price	Net Unit Price	Total (USD)
Hardware (Continued)					
20160	TASER 7 HOLSTER - SAFARILAND, RH+CART CARRIER		4	0.00	0.00	0.00
20016	TASER 7 INERT CARTRIDGE, STANDOFF (3.5-DEGREE)		4	0.00	0.00	0.00
20017	TASER 7 INERT CARTRIDGE, CLOSE QUARTERS (12-DEGREE)		4	0.00	0.00	0.00
73202	AXON BODY 3 - NA10		4	699.00	699.00	2,796.00
75015	SIGNAL SIDEARM KIT		4	0.00	0.00	0.00
74210	AXON BODY 3 - 8 BAY DOCK		1	1,495.00	1,495.00	1,495.00
70033	WALL MOUNT BRACKET, ASSY, EVIDENCE.COM DOCK		1	42.00	42.00	42.00
73304	5 YEAR OFFICER SAFETY PLAN 7 AB3 DOCK 8 BAY		1	0.00	0.00	0.00
74200	TASER 7 6-BAY DOCK AND CORE		1	0.00	0.00	0.00
70033	WALL MOUNT BRACKET, ASSY, EVIDENCE.COM DOCK		1	0.00	0.00	0.00
20042	TASER 7 DOCK & CORE WARRANTY, 4- YEAR		1	0.00	0.00	0.00
20012	TASER 7 LIVE CARTRIDGE, STANDOFF (3.5-DEGREE)		8	0.00	0.00	0.00
20013	TASER 7 LIVE CARTRIDGE, CLOSE QUARTERS (12-DEGREE)		8	0.00	0.00	0.00
20014	TASER 7 HOOK-AND-LOOP TRAINING (HALT) CARTRIDGE, STANDOFF (3		8	0.00	0.00	0.00
20015	TASER 7 HOOK-AND-LOOP TRAINING (HALT) CARTRIDGE, CLOSE QUART		8	0.00	0.00	0.00
74028	WING CLIP MOUNT, AXON RAPIDLOCK		9	0.00	0.00	0.00
11534	USB-C to USB-A CABLE FOR AB3 OR FLEX 2		4	0.00	0.00	0.00
71044	BATTERY, SIGNAL SIDEARM, CR2430 SINGLE PACK		8	0.00	0.00	0.00
Other						
73453	2019 - OFFICER SAFETY PLAN 7 PLUS		4	0.00	0.00	0.00
73460	EVIDENCE.COM UNLIMITED PLUS DOCK TAP: 5 YEAR		4	0.00	0.00	0.00
73465	Performance Service: 5 Year		4	0.00	0.00	0.00
20147	VR EMPATHY DEVELOPMENT AUTISM SCHIZOPHRENIA ACCESS: 5 YEAR		1	0.00	0.00	0.00
20135	OCULUS GO STANDALONE VIRTUAL REALITY HEADSET		1	0.00	0.00	0.00

Item	Description	Term (Months)	Quantity	List Unit Price	Net Unit Price	Total (USD)
Other (Cont	inued)					
20146	TASER 7 ONLINE TRAINING CONTENT ACCESS: 5 YEAR		4	0.00	0.00	0.00
73455	2019 - OFFICER SAFETY PLAN 7 PLUS ANNUAL PAYMENT		4	2,388.00	1,902.85	7,611.40
73440	REDACTION ASSISTANT 1-10 SWORN AGENCY-WIDE LICENSE: 5 YEAR		1	0.00	0.00	0.00
73430	CITIZEN FOR COMMUNITIES 1-10 SW AGENCY-WIDE LICENSE: 5 YEAR		1	0.00	0.00	0.00
71019	NORTH AMER POWER CORD FOR AB3 8-BAY, AB2 1-BAY / 6-BAY DOCK		1	0.00	0.00	0.00
					Subtotal	11,944.40
					Estimated Shipping	0.00
					Estimated Tax	0.00
					Total	11,944.40

Spares

Item	Description	Term (Months)	Quantity	List Unit Price	Net Unit Price	Total (USD)
Hardware						
73202	AXON BODY 3 - NA10		1	699.00	0.00	0.00
73303	5 YEAR OFFICER SAFETY PLAN 7 AB3 CAMERA		1	0.00	0.00	0.00
74028	WING CLIP MOUNT, AXON RAPIDLOCK		1	0.00	0.00	0.00
11534	USB-C to USB-A CABLE FOR AB3 OR FLEX 2		1	0.00	0.00	0.00
					Subtotal	0.00
					Estimated Tax	0.00
					Total	0.00

Item	Description	Term (Months)	Quantity	List Unit Price	Net Unit Price	Total (USD)
Hardware						
20012	TASER 7 LIVE CARTRIDGE, STANDOFF (3.5-DEGREE)		8	0.00	0.00	0.00
20013	TASER 7 LIVE CARTRIDGE, CLOSE QUARTERS (12-DEGREE)		8	0.00	0.00	0.00

Item	Description	Term (Months)	Quantity	List Unit Price	Net Unit Price	Total (USD)
Other						
73455	2019 - OFFICER SAFETY PLAN 7 PLUS ANNUAL PAYMENT		4	2,388.00	2,388.00	9,552.00
					Subtotal	9,552.00
					Estimated Tax	0.00
					Total	9,552.00

Year 3

Item	Description	Term (Months)	Quantity	List Unit Price	Net Unit Price	Total (USD)
Hardware						
73311	8-BAY DOCK AXON BODY CAMERA REFRESH ONE		1	0.00	0.00	0.00
20012	TASER 7 LIVE CARTRIDGE, STANDOFF (3.5-DEGREE)		8	0.00	0.00	0.00
20013	TASER 7 LIVE CARTRIDGE, CLOSE QUARTERS (12-DEGREE)		8	0.00	0.00	0.00
20014	TASER 7 HOOK-AND-LOOP TRAINING (HALT) CARTRIDGE, STANDOFF (3		8	0.00	0.00	0.00
20015	TASER 7 HOOK-AND-LOOP TRAINING (HALT) CARTRIDGE, CLOSE QUART		8	0.00	0.00	0.00
Other						
73309	AXON BODY CAMERA REFRESH ONE		4	0.00	0.00	0.00
73455	2019 - OFFICER SAFETY PLAN 7 PLUS ANNUAL PAYMENT		4	2,388.00	2,388.00	9,552.00
					Subtotal	9,552.00
					Estimated Tax	0.00
					Total	9,552.00

Item	Description	Term (Months)	Quantity	List Unit Price	Net Unit Price	Total (USD)
Hardware						
20012	TASER 7 LIVE CARTRIDGE, STANDOFF (3.5-DEGREE)		8	0.00	0.00	0.00
20013	TASER 7 LIVE CARTRIDGE, CLOSE QUARTERS (12-DEGREE)		8	0.00	0.00	0.00

Item	Description	Term (Months)	Quantity	List Unit Price	Net Unit Price	Total (USD)
Other						
73455	2019 - OFFICER SAFETY PLAN 7 PLUS ANNUAL PAYMENT		4	2,388.00	2,388.00	9,552.00
					Subtotal	9,552.00
					Estimated Tax	0.00
					Total	9,552.00

Item	Description	Term (Months)	Quantity	List Unit Price	Net Unit Price	Total (USD)
Hardware		(incitatio)				
73312	8-BAY DOCK AXON BODY CAMERA REFRESH TWO		1	0.00	0.00	0.00
20012	TASER 7 LIVE CARTRIDGE, STANDOFF (3.5-DEGREE)		8	0.00	0.00	0.00
20013	TASER 7 LIVE CARTRIDGE, CLOSE QUARTERS (12-DEGREE)		8	0.00	0.00	0.00
Other						
73310	AXON BODY CAMERA REFRESH TWO		4	0.00	0.00	0.00
73455	2019 - OFFICER SAFETY PLAN 7 PLUS ANNUAL PAYMENT		4	2,388.00	2,388.00	9,552.00
					Subtotal	9,552.00
					Estimated Tax	0.00
					Total	9,552.00
					Grand Total	50,152.40



Discounts (USD)

Quote Expiration: 09/30/2020

List Amount	52,792.00
Discounts	2,639.60
Total	50,152.40

^{*}Total excludes applicable taxes

Summary of Payments

Payment	Amount (USD)
Year 1	11,944.40
Spares	0.00
Year 2	9,552.00
Year 3	9,552.00
Year 4	9,552.00
Year 5	9,552.00
Grand Total	50,152.40

Notes Notes Notes Notes Notes Notes Notes Notes						
BuyBoard 568-18 used for pricing and	BuyBoard 568-18 used for pricing and purchasing justification.					
Purchase of TASER 7 are governed by the TASER 7 Agreement located at https://www.axon.com/legal/sales-terms-and-conditions and not the Master Services and Purchasing Agreement referenced below.						
Tax is subject to change at order proce	essing with valid exemption.					
	Axon's Sales Terr	ns and Conditions				
(posted at www.axon.com/legal/sa Room purchase, if applicable. Any signing below, you represent that	ales-terms-and-conditions), as well as the a y purchase order issued in response to this you are lawfully able to enter into contracts ment agency for whom you work), you repre	ons set forth herein and Axon's Master Services and Purchasing Agreement attached Statement of Work (SOW) for Axon Fleet and/or Axon Interview Quote is subject solely to the above referenced terms and conditions. By s. If you are signing on behalf of an entity (including but not limited to the essent to Axon that you have legal authority to bind that entity. If you do not				
Signature:		Date:				
Name (Print):		Title:				
PO# (Or write N/A):						
	Please sign and email to Russ Myers at rr	myers@axon.com or fax to 480-999-6151				
Thank you for being a val	lued Axon customer. For your convenience	on your next order, please check out our online store <u>buy.axon.com</u>				
, ,	-					
	The trademarks referenced above an	e the property of their respective owners.				
	***Axon Intern					
	Axon Intern	SFDC Contract#:				
		Order Type: RMA #:				
Review 1	Review 2	Address Used: SO#:				

Review 2

Review 1

Comments:



Hays County Constable Pct. 5

500 Jack C Hays Trail

Buda, TX 78610

Axon Enterprise, Inc. 17800 N 85th St. Scottsdale, Arizona 85255 United States Phone: (800) 978-2737

BILL TO

Hays County Constable Pct. 5 500 Jack C Hays Trail Buda, TX 78610 US

Q-256544-43985.003RM

Issued: 06/02/2020

Quote Expiration: 09/15/2020

Account Number: 459447

Payment Terms: Net 30 Delivery Method: Fedex - Ground

SALES REPRESENTATIVE

Russ Myers Phone: 480-463-2168 Email: rmyers@axon.com Fax: 480-999-6151

PRIMARY CONTACT John Ellen

Phone: 512-295-3030 Email: john.ellen@co.hays.tx.us

Year 1

US

SHIP TO

John Ellen

Item	Description	Term (Months)	Quantity	List Un Price	Net Unit Price	Total (USD)
Axon Plans	& Packages					
80156	FLEET 2 UNLIMITED PACKAGE: YEAR 1 PAYMENT		5	1,548.0	0 1,131.00	5,655.00
85739	FLEET EVIDENCE.COM STORAGE, UNLIMITED		5	0.00	0.00	0.00
Hardware						
71088	AXON FLEET 2 KIT		5	0.00	0.00	0.00
80192	5 YEAR TAP, FLEET 2 KIT		5	0.00	0.00	0.00
74110	CABLE, CAT6 ETHERNET 25 FT, FLEET		5	0.00	0.00	0.00
Other						
No Router	No Router (Declined)		5	0.00	0.00	0.00
Customer Provided Server	This is a placeholder item for the WOS bundles which allows reps to indicate that a customer is providing their own server hardware.		1	0.00	0.00	0.00
WiFi Offload						
71039	WI-FI OFFLOAD, SOFTWARE LICENSE		1	600.00	600.00	600.00
74067	WI-FI OFFLOAD SOFTWARE MAINT, YEAR 1 PAYMENT		1	0.00	0.00	0.00
					Subtotal	6,255.00
					Estimated Shipping	0.00
					Estimated Tax	0.00
					Total	6,255.00

Year 2

Item	Description	Term (Months)	Quantity	List Unit Price	Net Unit Price	Total (USD)
Axon Plans	& Packages					
80157	FLEET 2 UNLIMITED PACKAGE: YEAR 2 PAYMENT		5	1,548.00	1,548.00	7,740.00
85739	FLEET EVIDENCE.COM STORAGE, UNLIMITED		5	0.00	0.00	0.00
WiFi Offloa	d				·	
74068	WI-FI OFFLOAD SOFTWARE MAINT, YEAR 2 PAYMENT		1	600.00	600.00	600.00
					Subtotal	8,340.00
					Estimated Tax	0.00
					Total	8,340.00

Year 3

Item	Description	Term (Months)	Quantity	List Unit Price	Net Unit Price	Total (USD)
Axon Plans	s & Packages					
80158	FLEET 2 UNLIMITED PACKAGE: YEAR 3 PAYMENT		5	1,548.00	1,548.00	7,740.00
85739	FLEET EVIDENCE.COM STORAGE, UNLIMITED		5	0.00	0.00	0.00
WiFi Offloa	d				·	
74069	WI-FI OFFLOAD SOFTWARE MAINT, YEAR 3 PAYMENT		1	600.00	600.00	600.00
					Subtotal	8,340.00
					Estimated Tax	0.00
					Total	8,340.00

	Item	Description	Term (Months)	Quantity	List Unit Price	Net Unit Price	Total (USD)
1	Axon Plans	& Packages					
	80159	FLEET 2 UNLIMITED PACKAGE: YEAR 4 PAYMENT		5	1,548.00	1,548.00	7,740.00
	85739	FLEET EVIDENCE.COM STORAGE, UNLIMITED		5	0.00	0.00	0.00

Item	Description	Term (Months)	Quantity	List Unit Price	Net Unit Price	Total (USD)
WiFi Offloa	d					
74070	WI-FI OFFLOAD SOFTWARE MAINT, YEAR 4 PAYMENT		1	600.00	600.00	600.00
					Subtotal	8,340.00
					Estimated Tax	0.00
					Total	8,340.00

rear 5						
Item	Description	Term (Months)	Quantity	List Unit Price	Net Unit Price	Total (USD)
Axon Plans	& Packages					
80160	FLEET 2 UNLIMITED PACKAGE: YEAR 5 PAYMENT		5	1,548.00	1,548.00	7,740.00
85739	FLEET EVIDENCE.COM STORAGE, UNLIMITED		5	0.00	0.00	0.00
WiFi Offloa	d				·	
74071	WI-FI OFFLOAD SOFTWARE MAINT, YEAR 5 PAYMENT		1	600.00	600.00	600.00
					Subtotal	8,340.00
					Estimated Tax	0.00
					Total	8,340.00
					Grand Total	39,615.00



Discounts (USD)

Quote Expiration: 09/15/2020

List Amount	41,700.00
Discounts	2,085.00
Total	39,615.00

^{*}Total excludes applicable taxes

Summary of Payments

Payment	Amount (USD)
Year 1	6,255.00
Year 2	8,340.00
Year 3	8,340.00
Year 4	8,340.00
Year 5	8,340.00
Grand Total	39,615.00

Notes					
BuyBoard 568-18 used for pricing and purchasing j	ustification.				
Tax is subject to change at order processing with v	alid exemption				
, , ,	Axon's Sales Terms and Co	onditions			
This Quote is limited to and conditional upon your acceptance of the provisions set forth herein and Axon's Master Services and Purchasing Agreement (posted at www.axon.com/legal/sales-terms-and-conditions), as well as the attached Statement of Work (SOW) for Axon Fleet and/or Axon Interview Room purchase, if applicable. Any purchase order issued in response to this Quote is subject solely to the above referenced terms and conditions. By signing below, you represent that you are lawfully able to enter into contracts. If you are signing on behalf of an entity (including but not limited to the company, municipality, or government agency for whom you work), you represent to Axon that you have legal authority to bind that entity. If you do not have this authority, please do not sign this Quote.					
Signature:	Date:				
Name (Print):	Title:				
PO# (Or write N/A):					
Please siç	gn and email to Russ Myers at rmyers@axon.c	om or fax to 480-999-6151			
Thank you for being a valued Axon o	customer. For your convenience on your next o	rder, please check out our online store buy.axon.com			
The	trademarks referenced above are the property	of their respective owners.			
	***Axon Internal Use Only*				
		SFDC Contract#:			
		Order Type: RMA #:			
Review 1	Review 2	Address Used: SO#:			
Comments:					

AGENDA ITEM REQUEST FORM

Hays County Commissioners Court Tuesdays at 9:00 AM

Request forms are due in Microsoft Word Format via email by 2:00 p.m. on Wednesday.

AGENDA ITEM

Executive Session pursuant to Sections 551.071 and 551.074 of the Texas Government Code: consultation with counsel and deliberation regarding all individual positions in the Hays County Office of Emergency Services. Possible discussion and/or action may follow in open Court.

ITEM TYPE	MEETING DATE	AMOUN	Γ REQUIRED
EXECUTIVE SESSION	June 30, 2020		
LINE ITEM NUMBER			
	AUDITOR USE ONLY		
AUDITOR COMMENTS:			
PURCHASING GUIDELINES FOLLOWED:	N/A AUDITOR RE	VIEW: N/A	
REQUESTED BY		SPONSOR	CO-SPONSOR
		SHELL	N/A
SUMMARY			
Summary to be provided in Executive Se	ssion.		

AGENDA ITEM REQUEST FORM

Hays County Commissioners Court Tuesdays at 9:00 AM

Request forms are due in Microsoft Word Format via email by 2:00 p.m. on Wednesday.

AGENDA ITEM

Executive Session pursuant to Sections 551.071, 551.074, and 551.076 of the Texas Government Code: consultation with counsel and deliberation regarding the security of the Hays County historic courthouse and each individual position within the Constables Office for Precinct 1 as it relates to such security. Possible discussion and/or action may follow in open Court.

ITEM TYPE	MEETING DATE	AMOU	INT REQUIRED
EXECUTIVE SESSION	June 30, 2020		
LINE ITEM NUMBER			
	AUDITOR USE ON	LY	
AUDITOR COMMENTS:			
PURCHASING GUIDELINES FOLLOWED:	N/A AUDITOR	REVIEW: N/A	
REQUESTED BY		SPONSOR	CO-SPONSOR
		BECERRA	N/A
SUMMARY			
Additional information will be provided in	Executive Session.		